# ATLAS OF WORLD HISTORY

# **CONCISE EDITION**


GENERAL EDITOR, PATRICK K. O'BRIEN

POCHES

MONGOLIA

INSTITUTE OF HISTORICAL RESEARCH, UNIVERSITY OF LONDON

riauric treas







# ATLASOF WORLD HISTORY



**GENERAL EDITOR, PATRICK K. O'BRIEN** INSTITUTE OF HISTORICAL RESEARCH, UNIVERSITY OF LONDON

#### Philip's Atlas of World History

First published in 2002 by Philip's an imprint of Octopus Publishing Group 2–4 Heron Quays London E14 4JP

Second edition 2005

Reprinted with revisions 2007

ISBN-13 978 0 540 08867 6 ISBN-10 0 540 08867 6

Copyright © 2002-2007 Philip's

A catalogue record for this book is available from the British Library

All rights reserved. Apart from any fair dealing for the purpose of private study, research, criticism or review, as permitted under the Copyright Designs and Patents Act, 1988, no part of this publication may be reproduced, stored in a retrieval system, or transmitted in any form or by any means, electronic, electrical, chemical, mechanical, optical, photocopying, recording, or otherwise, without prior written permission. All enquiries should be addressed to the Publisher.

COMMISSIONING EDITOR Jane Edmonds

Editors	Christian Humphries Jannet King Petra Kopp Martha Leyton Richard Widdows
EDITORIAL ASSISTANT	Louise Jennett
PICTURE RESEARCH	Sarah Moule
PRODUCTION	Katherine Knowler Sally Banner

CARTOGRAPHY BY Philip's Map Studio

ADDITIONAL CARTOGRAPHY BY Cosmographics, Watford

DESIGNED BY Design Revolution, Brighton

ADDITIONAL ARTWORK BY Full Circle Design

Printed and bound in Hong Kong

Details of other Philip's titles and services can be found on our website at www.philips-maps.co.uk



# CONTRIBUTORS

GENERAL CONSULTANT EDITOR Patrick K. O'Brien FBA Centennial Professor of Economic History London School of Economics Convenor of the Programme in Global History Institute of Historical Research University of London

CONSULTANT EDITOR: THE ANCIENT WORLD Jane McIntosh University of Cambridge

CONSULTANT EDITOR: THE MEDIEVAL WORLD Peter Heather Reader in Early Medieval History University College London University of London

CONSULTANT EDITOR: THE EARLY MODERN WORLD David Ormrod Senior Lecturer in Economic and Social History University of Kent at Canterbury

CONSULTANT EDITOR: THE AGE OF REVOLUTIONS Roland Quinault Reader in History University of North London

CONSULTANT EDITOR: THE TWENTIETH CENTURY Pat Thane Professor of Contemporary History University of Sussex

Reuven Amitai Senior Lecturer and Department Head Department of Islamic and Middle Eastern Studies Hebrew University of Jerusalem

Lito Apostolakou Visiting Research Fellow Centre for Hellenic Studies King's College University of London

Dudley Baines Reader in Economic History London School of Economics University of London

Ray Barrell Senior Research Fellow National Institute of Economic and Social Research (NIESR), London

Antony Best Lecturer in International History London School of Economics University of London

David Birmingham Professor of Modern History University of Kent at Canterbury

Ian Brown Professor of the Economic History of South East Asia School of Oriental and African Studies University of London

Larry Butler Lecturer in Modern History University of Luton Peter Carey Laithwaite Fellow and Tutor in Modern History Trinity College University of Oxford

Evguenia Davidova Research Associate Institute of History Bulgarian Academy of Sciences, Sofia

Kent G. Deng Lecturer in Economic History London School of Economics University of London

Saul Dubow Reader in History University of Sussex

Ben Fowkes Senior Lecturer in History University of North London

Ulrike Freitag Lecturer in History School of Oriental and African Studies University of London

Stephen Houston University Professor of Anthropology Brigham Young University

Janet E. Hunter Saji Senior Lecturer in Japanese Economic and Social History London School of Economics University of London

Robert Iliffe Lecturer in the History of Science Imperial College of Science, Technology and Medicine University of London

Timothy Insoll Lecturer in Archaeology University of Manchester

Liz James Lecturer in Art History University of Sussex

Simon Kaner Senior Archaeologist Cambridge County Council

Zdenek Kavan Lecturer in International Relations University of Sussex

Thomas Lorman School of Slavonic and European Studies University of London

Rachel MacLean British Academy Post-Doctoral Research Fellow in Archaeology University of Cambridge

Patricia Mercer Senior Lecturer in History University of North London

Nicola Miller Lecturer in Latin American History University College London University of London

David Morgan Senior Lecturer in History University College London University of London Jean Morrin Lecturer in History University of North London

R. C. Nash Lecturer in Economic and Social History University of Manchester

Colin Nicolson Senior Lecturer in History University of North London

Phillips O'Brien Lecturer in Modern History University of Glasgow

David Potter Senior Lecturer in History University of Kent at Canterbury

Max-Stephan Schulze Lecturer in Economic History London School of Economics University of London

Ian Selby Research Fellow St Edmund's College University of Cambridge

Caroline Steele Lecturer in Iliad Program, Dartmouth College Research Associate State University of New York at Binghamton

Diura Thoden van Velzen English Heritage

Jessica B. Thurlow University of Sussex

Luke Treadwell University Lecturer in Islamic Numismatics Oriental Institute University of Oxford

Nick von Tunzelmann Professor of the Economics of Science and Technology Science and Technology Policy Research Unit University of Sussex

Emily Umberger Associate Professor of Art History Arisona State University

Gabrielle Ward-Smith University of Toronto

David Washbrook Reader in Modern South Asian History Professorial Fellow of St Antonys College University of Oxford

Mark Whittow Lecturer in Modern History Fellow of St Peter's College University of Oxford

Beryl J. Williams Reader in History University of Sussex

Richard Wiltshire Senior Lecturer in Geography School of Oriental and African Studies University of London

Neville Wylie Lecturer in Modern History Acting Director of the Scottish Centre for War Studies University of Glasgow

# **CONTENTS**

#### 10 FOREWORD 30 THE FIRST CIVILIZATIONS: 12 1 Old Kingdom Egypt 2 Bronze-working in China THE ANCIENT 1200 BC-AD 700 WORLD 1 The Olmec c. 1200-300 BC 1 Colonization of the world 1.8 million years ago to 10,000 BC 2 The spread of farming c. 10,000-3000 BC 3 Civilizations c. 3000-1700 BC 1400 BC-AD 1000 4 Civilizations c. 500-200 BC 2 Nazca and Moche 375 BC-AD 650 5 The world AD 200-500 4 Irrigation systems in the 16 THE HUMAN REVOLUTION: Andean region 5 MILLION YEARS AGO TO 10,000 BC 1 Early hominids 36 THE MEDITERRANEAN AND 2 The spread of hominids THE GULF REGION 2000-1000 BC 3 Colonization of the globe 1 Empires and trade in the 2nd millennium BC 2 Middle and New Kingdom Egypt 18 FROM HUNTING TO FARMING: 2055-1069 ASIA 12,000 BC-AD 500 3 Invasions and migrations in the 1 Hunter-gatherers in Asia 2 The birth of farming in the Fertile Crescent 3 Farmers of West and South Asia 4 The spread of farming in East Asia 2 Phoenicia, Philistia, Israel and Judah 3 The Phoenicians c. 800 BC 20 FROM HUNTING TO FARMING: 4 Assyrian, Neo-Babylonian and EUROPE 8000-200 BC 1 The spread of farming in Europe 7000-3500 вс 40 CLASSICAL GREECE 750-400 BC 2 The age of copper 3500-2000 BC 1 Vegetation and agriculture 3 Bronze Age Europe 2500-800 BC 2 Colonization and trade 750-550 BC 4 Celtic Europe 800–200 BC 3 The Persian Wars 492-479 BC 4 The Peloponnesian War 431-404 BC 22 FROM HUNTING TO FARMING: AFRICA 10,000 BC-AD 500 1 Postglacial hunter-gathers in the WORLD 600-30 BC 10th-6th millennia BC 2 Farming in the 7th-1st millennia BC 2 The growth of Macedonia 3 Trade and industry in the 3 The Hellenistic world 1st millennium BC 4 The spread of Bantu speakers 24 FROM HUNTING TO FARMING: 1500 BC-AD 600 THE AMERICAS 12,000-1000 BC 1 World religions to AD 600 1 Colonization of the Americas 2 The spread of Buddhism to AD 600 2 Hunter-gatherers and early farmers in 3 The Holy Land North America from 8000 BC 3 Farming in Mesoamerica 7000–1200 BC to AD 600 4 Farming in South America from 6500 BC 26 FROM HUNTING TO FARMING: 1 Kingdoms and empires 400 BC-AD 500 AUSTRALIA AND THE PACIFIC 2 Invaders and settlers 10,000 BC-AD 1000 3 Town and country 1 Colonization of the Pacific 4 Trade and religion 2 Adapting to Australia **3 Easter Island** 48 FIRST EMPIRES IN CHINA 1100 BC-AD 220 4 New Zealand 350-221 BC 28 THE FIRST CIVILIZATIONS: 2 The Han Empire 206 BC-AD 220 MESOPOTAMIA AND THE INDUS REGION

- 4000-1800 BC
- 1 Mesopotamia in the Early Dynastic Period c. 2900 BC
- 2 The city of Warka
- The city of Mohenjo-Daro
- 3 International trade in the 4th and 3rd millennia BC
- 4 The Indus civilization

- EGYPT 3500-2180 BC AND CHINA 1700-1050 BC

  - 3 Shang China e. 1700-1050 BC
- 32 CIVILIZATIONS IN MESOAMERICA

  - 2 Classic highland civilizations c. AD 1-700
  - 3 Patterns of urbanization
  - 4 Early Classic Maya c. AD 200-550
- 34 CULTURES IN SOUTH AMERICA
  - 1 Pre-Chavin and Chavin 1400–200 BC

  - 3 Tiwanaku and Huari AD 400-1000
- - Mediterranean c. 1200 BC
- 38 EMPIRES AND TRADERS 1200-600 BC
  - 1 The Assyrian Empire 911-824 BC

  - Median Empires 750-550 BC

- 42 THE ACHAEMENID AND HELLENISTIC
  - 1 The expansion of the Achaemenid Empire

  - 4 The successor kingdoms
- 44 THE BIRTH OF WORLD RELIGIONS

  - 4 The origins and spread of Christianity
- 46 FIRST EMPIRES IN INDIA 600 BC-AD 500
- 1 The emergence of unified China

  - 3 The city of Chang'an
  - 4 Agriculture and commerce

  - 1st century BC
- 50 PEOPLES OF CENTRAL ASIA 6000 bc-ad 500 1 Southwestern Central Asia с. 6000-2000 вс
  - 2 Central Asia c. 2000-1000 BC

- 3 Spread of Indo-European languages
- 4 Nomad confederacies 800 BC-AD 100
- 5 Nomads in the 4th and 5th centuries AD
- 52 EURASIAN TRADE 150 BC-AD 500 1 Trading networks 150 BC-AD 500 2 Southeast Asia 150 BC-AD 500
- 54 THE ROMAN EMPIRE 500 BC-AD 400 1 The Roman Empire AD 106
  - 2 The defence of the empire AD 100-300
  - 3 Trade in the Roman Empire
- 56 BARBARIAN INVASIONS OF THE **ROMAN EMPIRE 100-500** 1 Germanic tribes in the 1st century AD

  - 2 Barbarians beyond the frontier 100-350
  - 3 Invasions and migrations 375-450
  - 4 Successor kingdoms c. 500

58

THE **MEDIEVAL** WORLD

1 Food production in the 15th century

2 States, empires and cultural regions e. 1200

- 62 RELIGIONS OF THE MEDIEVAL WORLD 600-1500
  - 1 World religions 750-1450
  - 2 The Christian world c. 700-1050
  - 3 Religions in Asia c. 1500
- 64 KINGDOMS OF SOUTHEAST ASIA 500-1500 1 Kingdoms in mainland Southeast Asia 500-800
  - 2 Kingdoms and empires 800-1200
  - 3 Kingdoms, sultanates and trade 1200–1450
- 66 THE BYZANTINE EMPIRE 527-1025 1 Boundaries and campaigns
  - of conquest 527-1025
  - 2 The themes c. 1025
  - 3 Religion and trade
  - 4 Constantinople c. 1025
- 68 THE SPREAD OF ISLAM 630-1000
- 1 The Islamic conquests to 750
  - 2 Territories controlled by Abbasid caliph in the 9th century
  - 3 The early Abbasid city of Baghdad

  - 4 Central Islamic lands in the 10th century
- 70 THE FIRST SLAVIC STATES 400-1000 1 The spread of Slavic culture 300-660 2 State formation c. 800-1000
  - 3 Trade c. 700-1000
  - 4 Slavic states c. 1000

2 Tang China 618-907

4 Korea and Japan 750-900

74 FRANKISH KINGDOMS 200-900

3 Korea e. 600

successors

72 EAST ASIA IN THE TANG PERIOD 618-907 1 East and Central Asia 618-907

1 The growth of Frankish kingdoms

3 The Carolingian Renaissance

2 The empire of Charlemagne and his

4 The 9th-century Frankish economy

350-1000
1 Hunnic campaigns in the 5th century
2 The Avars in the 6th century
3 The western steppe c. 895
4 The Magyars 896-955

76 PEOPLES OF THE EUROPEAN STEPPE

- 78 THE VIKINGS 800-1100
  - 1 Voyages of exploration
  - 2 Viking trade and raids
  - 3 Conquest and settlement 865-92
  - 4 Conquest and settlement 892–911
  - 5 The kingdom of Denmark in the 11th century

80 STATES AND TRADE IN WEST AFRICA 500-1500

- 1 States in West Africa 500-1500
- 2 Vegetation zones in West Africa
- 3 Principal trade commodities
- and trade routes 800-1500
- 82 STATES AND TRADE IN EAST AFRICA 500–1500
  - 1 States and trading communities
  - 2 Trade routes and commodities
  - 3 Great Zimbabwe
- 84 CIVILIZATIONS IN MESOAMERICA AND SOUTH AMERICA 500–1500
  - 1 Sican and Chimu cultures 850–1475
  - 2 Late Classic Maya 550–900
  - 3 Post-Classic Yucatán and highland
  - Mexico c. 900–1500 4 Western Mesoamerica 500–1475

86 EAST ASIA 907-1600

- 1 China under the Northern Song c. 1000 2 East Asia in 1150
- 3 Korea under the Koryo dynasty 936–1392
- 4 Korea and Japan 1400–1600
- 88 THE MUSLIM WORLD 1000-1400
  - 1 The Muslim world 1022
  - 2 The Seljuk Empire 1092
  - 3 The Muslim world 1200
  - 4 India under the Sultanate of Delhi
  - 1211-1398
  - 5 The Muslim world 1308
- 90 THE HOLY ROMAN EMPIRE 962–1356 1 The Holy Roman Empire c. 950–1360 2 Switzerland 1291–1529 3 German expansion to c. 1360
  - .
- 92 FRANCE, SPAIN AND ENGLAND 900–1300 1 The kingdoms of France and Burgundy c. 1050
  - 2 Spain 1157
  - 3 Spain and the western Mediterranean 1300
  - 4 English lands 1295
  - 5 The kingdoms of France and Arles 1265
- 94 THE WORLD OF THE CRUSADERS 1095–1291
  - 1 The First Crusade 1095-99
  - 2 The Crusader States 1140
  - 3 The Crusader States 1186
  - 4 The Third Crusade 1189–92
  - 5 The Fifth Crusade 1217–21
- 96 THE DECLINE OF THE BYZANTINE AND RISE OF THE OTTOMAN EMPIRES 1025–1500 1 The Byzantine Empire 1025–1096
  - 2 The Balkans and Anatolia after the fall of Constantinople 1204

- 3 The Byzantine Empire: restoration and decline 1340–60
- 4 The growth of the Ottoman Empire 1307–1481
- 98 THE MONGOL EMPIRE 1206-1405
  - 1 The Mongol conquests 1207–79
  - 2 Mongol campaigns in eastern Europe
  - 3 The successor khanates
  - 4 Area subjugated by Timur-leng 1360–1405
- 100 THE ECONOMY OF EUROPE 950–1300 1 The rise of specialist production in western Europe from 950
  - 2 Rural growth: the Chartres region of France
  - 3 Urban growth across Europe
  - 4 Mediterranean trade in the 12th and 13th centuries
- 102 URBAN COMMUNITIES IN WESTERN
  - EUROPE 1000-1500
  - 1 The urban population of Europe c. 1300
  - 2 Northern and central Italy c. 1500
  - 3 The Low Countries c. 1500
- 104 CRISIS IN EUROPE AND ASIA 1330-52
  - 1 Eurasian trade routes in the 14th century
  - 2 The spread of the Black Death in Europe
- 106 EUROPE 1350-1500
  - 1 Europe c. 1400
  - 2 The Hundred Years' War 1337-1453
  - 3 The Church during the Great Schism
  - 1378-1417
  - 4 The economy after the Black Death
- 108 CULTURES IN NORTH AMERICA 500-1500
  - 1 The Pueblo Peoples
  - 2 Chaco Canyon
  - 3 Moundbuilders of the Mississippi
  - 4 Native American peoples c.1500
  - 5 Movements of Native American peoples 14th to 18th centuries
- 110 THE INCA AND AZTEC EMPIRES  $1400\mathchar`-1540$ 
  - 1 The Inca Empire

112

- 2 Plan of Inca Cuzco
- 3 The provinces of the Aztec Empire c.1520

### 3 THE EARLY MODERN WORLD

1 Eurasian land empires c. 1700

- 2 European world trade 1500
- 3 World trading empires 1770
- 116 THE EUROPEAN DISCOVERY OF THE WORLD 1450--1600
  - 1 Voyages of exploration 1485--1600
  - 2 Routes across the Pacific
- 118 EUROPEANS IN ASIA 1500–1790
  - 1 The Portuguese in Asia c.1580
  - 2 European activity in Asia c.1650
  - 3 Principal commodities in Asian trade 1600–1750
- 120 SPAIN AND THE AMERICAS 1492–1550 1 The Caribbean 1492–1550

- 2 Central and southern North America 1519–1550
- 3 Cortés' expedition to Tenochtitlan
- 4 South America 1526–50
- 122 THE COLONIZATION OF CENTRAL AND SOUTH AMERICA 1500–1780
  - 1 Mexico, Central America and eastern Caribbean 1520–1750 2 Spanish and Portuguese South

3 Administrative divisions of Spanish

and Portuguese America 1780

124 THE COLONIZATION OF NORTH AMERICA

1 Colonization of the North American

2 Colonization of the Caribbean 1625-1763

AND THE CARIBBEAN 1600-1763

3 The Seven Years' War 1756-63

126 SLAVE ECONOMIES OF THE WESTERN

1 The transatlantic slave trade

2 Slave economies of the western

1 The distribution of population in

130 THE RISE OF EUROPEAN COMMERCIAL

1 European empires and trade

2 World silver flows 1650-1750

1 European urbanization 1500

2 European urbanization 1600 3 European urbanization 1700

4 European urbanization 1800

134 THE DEVELOPMENT OF SCIENCE AND

1 Centres of learning c. 1770

2 Scientific and technological innovations 1650–1735

Slave Coasts 1500-1800

136 AFRICA 1500-1800

1500-1800

Ming period

5 The growth of London 1600-1700

**TECHNOLOGY IN EUROPE 1500–1770** 

1 Peoples, kingdoms and economic activity

2 Towns and trade centres of the Gold and

138 MING AND MANCHU QING CHINA 1368-1800

1 Trade and production centres in the

3 Ming and Manchu Qing imperial borders

1 Major domains and regions in the late

3 Urbanization in the late Tokugawa period

1 The growth of the Ottoman Empire to 1683

3 Trade routes in the 16th and 17th centuries

2 The making of the Ottoman-Safavid

2 Major transport routes in the late

142 THE OTTOMAN AND SAFAVID EMPIRES

2 Voyages of Zheng He 1405-33

140 TOKUGAWA JAPAN 1603-1867

Tokugawa period

Tokugawa period

frontier 1514-1639

1500-1683

132 EUROPEAN URBANIZATION 1500-1800

2 The Atlantic economies 1650-1750

128 THE GROWTH OF THE ATLANTIC ECONOMIES

America 1525-1750

mainland to 1750

**HEMISPHERE 1500-1880** 

hemisphere

Europe c. 1650

EMPIRES 1600-1800

1620-1775

# CONTENTS CONTINUED

- 144 INDIA UNDER THE MUGHALS 1526-1765 1 Mughal conquests 1506-1605
  - 2 Trade and manufacturing

  - 3 Expansion and encroachments 1605-1707 4 An empire in decline

146 EUROPEAN STATES 1500-1600

- 1 Europe e. 1560
- 2 France in the 16th century
- 3 Italy 1500-59
- 148 THE EXPANSION OF RUSSIA 1462-1795
  - 1 The expansion of Muscovy
  - 2 The growth of the Russian Empire
  - 3 Russian development in the west 1598-1795
- 150 SWEDEN, POLAND AND THE BALTIC 1500-1795 1 Swedish expansion in the 16th and
  - 17th centuries 2 Swedish military ativity c. 1620-1710
  - 3 Sweden in 1721
  - 4 The Commonwealth of Poland-Lithuania 1462-1672
  - 5 Partitions of Poland 1772-95
- 152 THE HABSBURG EMPIRE 1490-1700
  - 1 The Habsburg Empire 1556-1618
  - 2 The Burgundian inheritance
  - 3 The Habsburgs in central Europe 1618-1700
- 154 THE REFORMATION AND COUNTER
  - **REFORMATION IN EUROPE 1517–1648**
  - 1 The Protestant and Catholic Reformation
  - 2 The Reformation in Switzerland
  - 3 The Reformation and religious conflict in France
- **156 REVOLUTION AND STABILITY IN EUROPE** 1600-1785
  - 1 Wars and revolts in Europe 1618-1680
  - 2 The acquisitions of Louis XIV 1643-1715
  - 3 The expansion of Prussia 1618-1795
- **158 THE DEVELOPMENT OF WARFARE IN EUROPE** 1450-1750
  - 1 Major fortifications and battles 1450-1750 2 The Thirty Years War 1618-48



- 1 Political systems 1914
- 2 Major European conflicts 1770-1913
- 3 Major military conflicts outside Europe 1770-1913
- 164 THE AMERICAN REVOLUTION 1775-83
  - 1 The colonial economy c. 1770
  - 2 British North America 1763-75
  - 3 The American War of Independence 1775-83
- 166 REVOLUTIONARY FRANCE AND NAPOLEONIC EUROPE 1789-1815
  - 1 Revolutionary France 1789-94
  - 2 Napoleonic Europe 1796-1815
  - 3 European coalitions 1793-1815
- 168 THE INDUSTRIAL REVOLUTION IN BRITAIN 1750-1850
  - 1 Resources and development in England 1750

- 2 The cotton textile industry in Lancashire 1850
- 3 Industry in Britain 1850
- 170 THE INDUSTRIALIZATION OF EUROPE 1830-1914 1 The growth of industry and railways
  - 2 The level of industrialization 1860 3 The level of industrialization 1913
- **172** REVOLUTION AND REACTION IN EUROPE 1815-49
  - 1 Treaty settlements in Europe 1814-15
  - 2 Civil unrest in Europe 1819-1831
  - 3 Centres of revolution 1848-49
- 174 THE HABSBURG EMPIRE: EXPANSION AND DECLINE 1700-1918
  - 1 Territorial expansion and contraction 1700-1814
  - 2 Habsburg territories 1814-1914
  - 3 Nationalities in Austria–Hungary 1900
  - 4 Revolution in the Austrian Empire 1848-49
- 176 THE UNIFICATION OF ITALY AND OF
  - GERMANY 1815-71
  - 1 Italy after the Congress of Vienna 1815
  - 2 The unification of Italy
  - 3 The German Confederation, Austrian Empire, Prussia and Denmark 1815
  - 4 Germany from confederation to empire
- **178 THE DECLINE OF THE OTTOMAN EMPIRE** 1683-1923
  - 1 The decline of the Ottoman Empire 1683-1923
  - 2 Retreat in the Balkans 1699-1739
  - 3 Retreat in the Caucasus 1826-78
  - 4 The birth of the Republic of Turkey 1920-23
- 180 RUSSIAN TERRITORIAL AND ECONOMIC
  - EXPANSION 1795-1914 1 The territorial expansion of the
  - Russian Empire 1795-1914
  - 2 The economic development of European Russia 1800-1914
  - 3 The years of revolution 1905-7
- 182 THE WESTWARD EXPANSION OF THE
  - **UNITED STATES 1783–1910** 1 Territorial expansion from 1783

  - 2 Stages of settlement
  - 3 Routes of exploration and settlement
  - 4 Treatment of the Native Americans
- 184 THE AMERICAN CIVIL WAR 1861-65 1 The slave population and cotton production 2 The legal position of slavery 1861 3 The Civil War
- **186 THE INDUSTRIAL GROWTH OF THE UNITED STATES 1790–1900** 1 Railroads and canals 1860
  - 2 Industrial development 1890
  - 3 Population and urbanization 1900
- 188 THE DEVELOPMENT OF CANADA 1763-1914
  - 1 Settlement in eastern Canada before 1825
  - 2 Westward expansion to 1911
  - 3 Political development since 1867
- 190 INDEPENDENCE IN LATIN AMERICA
  - AND THE CARIBBEAN 1780-1830
  - 1 Latin America and the Caribbean 1800
  - 2 Liberation campaigns of Bolívar and San Martín
  - 3 Latin America and the Caribbean 1830

**192 LATIN AMERICA AND THE CARIBBEAN** 

3 Central America and the Caribbean

2 Expansion of the empire 1805-58

4 Agriculture and railways 1850-1925

2 The High Colonial Age 1870-1914

198 LATE MANCHU QING CHINA 1800-1911

1 Wars against China 1840-95

1 The growth of British dominion 1756–1805

1 Autonomous states and colonies 1792-1860

2 Foreign spheres of influence and treaty ports

200 THE MODERNIZATION OF JAPAN 1867-1937

1 Urbanization, industrialization and

2 Growth of the railway network

3 Acquisitions overseas 1870-1933

202 THE DEVELOPMENT OF AUSTRALIA AND

2 Economic development of Australia

3 Economic development of New Zealand

1 Principal African and European trading

1 Africa on the eve of the First World War

2 The South African (Boer) War 1899-1902

1 World population growth and urbanization

2 Major population movements 1500-1914

TWENTIETH

CENTURY

2 The spread of Islam and Christianity

206 THE PARTITION OF AFRICA 1880-1939

3 Colonial economic development

208 WORLD TRADE AND EMPIRES 1870–1914

2 International investment 1914

THE

210 WORLD POPULATION GROWTH AND

URBANIZATION 1800-1914

1700-1900

1 Wars 1914-45

1871-1914

2 Wars since 1945

3 Major trading blocs 1998

1 European Alliances 1882

2 European Alliances 1914

3 The Balkan Wars 1912-13

216 THE BUILD-UP TO THE FIRST WORLD WAR

212

1 Empires and patterns of world trade

1 Exploration of Australia and New Zealand

POST-INDEPENDENCE 1830–1914 1 South America 1830–1914

194 THE BRITISH IN INDIA 1608-1920

3 The empire 1858-1914

196 SOUTHEAST ASIA IN THE AGE OF

IMPERIALISM 1790-1914

3 The Taiping Rebellion

4 The 1911 Revolution

modern prefectures

NEW ZEALAND SINCE 1790

1606-1874

204 AFRICA 1800-80

routes c. 1840

3 European exploration

1860-1900

2 Mexico 1824-67

1830-1910

 The First World War in Europe and the Middle East
 The Western Front
 Trench warfare: Battle of the Somme
 OUTCOMES OF THE FIRST WORLD WAR 1918–29
 Europe in 1914
 Treaty settlements in Europe 1919–23
 The division of the Ottoman Empire

218 THE FIRST WORLD WAR 1914-18

- 4 Post-war alliances
- 222 THE RUSSIAN REVOLUTION 1917–39
  - 1 Revolution and civil war in Russia 2 Revolutionary activity in Europe
  - 1919–23
  - 3 The Soviet Union 1928–39

224 THE REPUBLIC OF CHINA 1911-49

- 1 Communist retrenchment 1934–36
- 2 Civil war 1945-49
- 3 Industrial development 1895-1949

226 LATIN AMERICA 1914-45

- 1 Increasing urban population 1920–50 2 US influence in Mexico, Central
- America and the Caribbean
- 3 Latin America in the First World War
- 4 Latin America in the Second World War

228 THE GREAT DEPRESSION 1929-33

- 1 The effect of the Depression in North America
- 2 The effect of the Depression in Europe
- 3 Decline in exports from countries trading mainly in primary products 1928–29 to 1932–33
- 4 Countries on the gold standard 1929–34
- 230 THE RISE OF FASCISM 1921-39
  - 1 Expansion of the Italian Empire 1922-39
  - 2 Expansion of Nazi Germany 1933-39
  - 3 The Spanish Civil War 1936–39
  - 4 Right-wing dictatorships 1919-39
- 232 THE SECOND WORLD WAR IN EUROPE 1939–45
  - 1 Military campaigns in Europe 1939-45
  - 2 Germany's "New Order" in Europe November 1942

  - 3 Central Europe 1945

#### 234 THE WAR IN ASIA 1931-45

- 1 The Japanese in China 1931–45
- 2 The Japanese offensive 1941-42
- 3 The Allied offensive 1942-45
- 236 THE SOVIET UNION AND EASTERN EUROPE 1945–89
  - 1 Communist Eastern Europe 1945-89
  - 2 The Union of Soviet Socialist Republics in the 1970s
  - 3 The economy of the Soviet Union and Eastern Europe 1948–89

238 WESTERN EUROPE SINCE 1945

- 1 The economic effect of the Second World War
- 2 The economic integration of Western Europe
- 3 Employment in industry and services 1950 and 1991

- 240 THE UNITED STATES SINCE 1900
- 1 Population changes 1900–96
  - 2 Distribution of non-white population 1900 3 Distribution of non-white population and
  - civil rights demonstrations from 1955
- 242 THE ROLE OF THE UNITED STATES IN THE WORLD SINCE 1945
  - 1 US security commitments post-1945 2 US overseas trading commitments
  - 2 05 overseas trading co 1930s–1990s
- 244 THE COLD WAR 1947-91
  - 1 Cold War conflicts
  - 2 The Korean War 1950–53
  - 3 The Cuban Missile Crisis 1962
- 246 THE BREAKDOWN OF EMPIRES SINCE 1945 1 Colonies and mandates 1939
  - 2 Decolonization 1945–98
  - 3 Commonwealth of Nations
  - 4 Decolonization in the Caribbean
- 248 SOUTH ASIA SINCE 1920
  - 1 Administrative structure of India in the 1930s
  - 2 The partition of India 19473 Disputed territory and separatist movements
- 250 SOUTHEAST ASIA SINCE 1920
  - 1 The end of Western rule
  - 2 The Vietnam War 1959-75
  - 3 Trade and urbanization
- 252 JAPAN SINCE 1945
  - 1 Changes in distribution of population since 1960
  - 2 Distribution of manufacturing output since 1960
  - 3 Japanese investment and trade in East Asia
- 254 THE PEOPLE'S REPUBLIC OF CHINA SINCE
  - 1949
  - 1 Population distribution in 1976
  - 2 Land productivity and major industrial
  - centres in the 1980s
  - 3 Open cities and Special Economic Zones
- 256 AFRICA SINCE 1939
  - 1 Independent Africa
  - 2 Multiparty democracy
  - 3 South Africa under apartheid
  - 4 South Africa after apartheid
- 258 LATIN AMERICA SINCE 1945
  - 1 Main exports in the 1990s
    - 2 US intervention in Latin America since 1945
    - 3 Ethnic composition
- 260 THE MIDDLE EAST SINCE 1945
- 1 The Middle East and surrounding region since 1945
  - 2 The Palestine conflict
  - 3 The Arab-Israeli Wars 1967 and 1973
  - 4 Wars in the Gulf 1980-88 and 1990-91

262 THE FORMER REPUBLICS OF THE

- SOVIET UNION SINCE 1989
- 1 The break-up of the Soviet Union since 1991 2 Caucasus region 1988–98
- 3 The August rebellion 1991

- 264 EASTERN EUROPE SINCE 1989
  1 The transition from communism to democracy 1989–96
  2 Economic development 1990–97
  - 3 Former Yugoslavia 1991–99
- 266 UNITED NATIONS PEACEKEEPING SINCE 1945 1 UN membership and peacekeeping

2 Religious and ethnic conflicts 1917-98

operations

268 HUMAN RIGHTS SINCE 1914

2 The division of Cyprus 1974 3 The UN in Bosnia 1994

1 The spread of democracy

3 The division of Ireland 1922

270 THE POSITION OF WOMEN SINCE 1914

1 Women and the right to vote

2 Women in employment 1990s

272 THE WORLD ECONOMY SINCE 1945

274 CHANGES IN POPULATION SINCE 1945

276 PATTERNS OF HEALTH AND ILL-HEALTH

3 Infant mortality rates 1990-95

278 STANDARDS OF LIVING SINCE 1945

2 Human Development Index

3 Literacy and education 1995

1 Distribution of wealth

280 THE CHANGING ENVIRONMENT

2 Threat to the Ganges delta

3 Deforestation in the 20th century

5 Water pollution since the 1960s

1 Car ownership and production

2 Passenger kilometres (miles) flown 1994

282 TRANSPORT AND COMMUNICATION

3 Computer ownership

4 Acid deposition and urban pollution

**SINCE 1945** 

1990s

SINCE 1945

**308 BIBLIOGRAPHY** 

**312** ACKNOWLEDGEMENTS

284 INDEX

coastlines

1 Expenditure on health as percentage of

2 Expenditure on health as percentage of

4 Food consumption and major famines

1 Carbon dioxide emissions and threatened

1 Population increase 1950-97

2 Urbanization of the world

3 Human migration 1918-98

**SINCE 1945** 

GNP 1960-65

GNP 1990-95

since the 1940s

2 The oil crisis 1973-74

3 Openness to trade 1980

3 Girls in secondary education 1998

4 Women elected to the US Congress

1 The richest 20 countries 1950/1970/1990

# FOREWORD

There could be no more opportune time than the start of the third millennium AD to produce an entirely new atlas of world history. Not only does this symbolic (if arbitrary) moment provoke a mood of public retrospection, but the pace of global change itself demands a greater awareness of "whole world" history. More than 20 years have passed since a major new atlas of this kind was published in the English language. In that period there has been an explosion of new research into the histories of regions outside Europe and North America, and a growing awareness of how parochial our traditional approach to history has been. In this changed environment, the demand for an un-biased overview of world history has steadily grown in schools and colleges, and among the general reading public.

Several developments within the study of academic history promote the seriousness with which histories of the world are now taken. First the accumulation of knowledge about the past of different nations has engendered excessive specialization. The sheer volume of publications and data about details of the past stimulates demand from students, scholars and a wider public for guidelines, meaning and "big pictures" that world history, with its unconfined time frame and wider geographical focus, is positioned to meet.

Secondly the broadening of traditional history's central concerns (with states, warfare and diplomacy) in order to take account of modern concerns with, for example, ecology, evolutionary biology, botany, the health and wealth of populations, human rights, gender, family systems and private life, points the study of history towards comparisons between Western and non-Western cultures and histories.

Thirdly young people now arrive at universities with portfolios of know-ledge and aroused curiosities about a variety of cultures. They are less likely than their predecessors to study national let alone regional and parochial histories. Schools and universities need to provide access to the kind of historical understanding that will satisfy their interests. To nourish the cosmopolitan sensibility required for the next millennium, history needs to be widened and repositioned to bring the subject into fruitful exchange with geography and the social sciences. Barriers between archaeology, ancient, classical, medieval, early modern, contemporary and other "packages" of traditional but now anachronistic histories are being dismantled.

Unsurprisingly, the implications of "globalization" for hitherto separ-ated communities, disconnected economies and distinctive cultures have been analysed by social scientists. They serve governments who are uneasily aware that their powers to control economies and societies nominally under their jurisdiction are being eroded, both by radical improvements in the technologies for the transportation of goods and people around the world and by the vastly more efficient communications systems that diffuse commercial intelligence, political messages and cultural information between widely separated populations.

#### A NEW PERSPECTIVE ON WORLD HISTORY

As the world changes at an accelerated pace, for problem after problem and subject after subject, national frameworks for political action and academic enquiry are recognized as unsatisfactory. Historians are being asked for a deeper perspective on the technological, political and economic forces that are now transforming traditional frameworks for human behaviour, and reshaping personal identities around the world. Philip's *Atlas of World History* has been designed, constructed and written by a team of professional historians not only for the general reader but to help teachers of history in schools and universities to communicate that perspective to their pupils and students.

World histories cannot be taught or read without a clear comprehension of the chronologies and regional parameters within which different empires, states and peoples have evolved through time. A modern historical atlas is the ideal mode of presentation for ready reference and for the easy acquisition of basic facts upon which courses in world history can be built, delivered and studied. Such atlases unify history with geography. They "encapsulate" knowledge by illuminating the significance of locations for seminal events in world history. For example a glance at maps on pages 78 and 116-7 will immediately reveal why explorers and ships from western Europe were more likely (before the advent of steam-powered ships) to reach the Americas than sailors from China or India. More than any other factor it was probably a matter of distance and the prevailing winds on the Atlantic that precluded Asian voyages to the Americas.

Historical atlases should be accurate, accessible and display the unfurling chronology of world history in memorable maps and captions. The team of historians, cartographers and editors who collaborated in the construction of Philip's *Atlas of World History* set out to produce a popular work of reference that could be adopted for university and school courses in world history. In the United States and Canada such courses are already commonplace and the subject is now spreading in Britain, Europe, Japan and China. New textbooks appear regularly. American journals dealing with world history publish debates of how histories designed to cover long chronologies and unconfined geographies might be as rigorous and as intellectually compelling as more orthodox histories dealing with individuals, parishes, towns, regions, countries and single continents. The editors attempted to become familiar with as many course outlines as possible.

Their plans for the atlas were informed by the ongoing, contemporary debate (largely North American) about the scale, scope and nature of world history. For example, they were aware that most "model" textbooks in world history are usually constructed around the grand themes of "connections" and "comparisons" across continents and civilizations, and that a scientifically informed appreciation of environmental, evolutionary and biological constraints on all human activity are regarded as basic to any understanding of world history.

Through its carefully designed system of cross-referencing, this atlas promotes the appreciation of "connections", "contacts" and "encounters" promoted through trade, transportation, conquest, colonization, disease and botanical exchanges and the diffusion of major religious beliefs. It also aims to facilitate "comparisons" across space and through time of the major forces at work in world history, including warfare, revolutions, state formation, religious conversion, industrial development, scientific and technological discoveries, demographic change, urbanization and migration. Histories or atlases of the world are potentially limitless in their geographical and chronological coverage. Publications in the field are inevitably selective and as William McNeill opined: "Knowing what to leave out is the hallmark of scholarship in world history".

#### HISTORY IN ITS BROADEST CONTEXT

As I write this foreword conflict escalates in the Middle East. The crisis in the Middle East features in Part 5: "The Twentieth Century", but in the atlas it is also set in the context not just of our times, but of the whole span of history. The atlas opens with "The Human Revolution: 5 million years ago to 10,000 BC" placed within an innovative opening section dealing largely with archaeological evidence for the evolution of tools and other artefacts, as well as the transition from hunting to farming in all the continents except Antarctica from around 10,000 BC.

This first section also covers connections and comparisons across the first civilizations in Mesopotamia, the Indus Valley, Egypt, China and Mesoamerica and South America as well as those later and more familiar empires of Greece, India, China and Rome. Yet the editors have also ensured that small countries (such as Korea), important but often forgotten traders and explorers (such as the Vikings), and the nomadic peoples of Central Asia, the Americas and Africa have found their place in this comprehensive atlas of world history.

Furthermore, coverage of the world wars of the 20th century, the Great Depression, the rise of communism and fascism, decolonization and the end of the Cold War and the events of the 1990s makes the atlas into a distinctive work of first references for courses in current affairs and contemporary history. Facts, brief analyses and illuminating maps of such seminal events in world history as the transition to settled agriculture, the inventions of writing and printing, the birth of religions, the Roman Empire, Song China, the discovery of the Americas, the Scientific, French and Industrial Revolutions, the foundation of the Soviet Union and of communist China are all carefully chronicled and represented on colourful maps drawn using the latest cartographic technology. Although any general atlas of world history will, and should, give prominence to such traditional, historical themes as the rise and decline of empires, states and civilizations, a serious effort has been made wherever possible in the atlas to accord proper emphasis to the communal concerns of humankind, including religion, economic welfare, trade, technology, health, the status of women and human rights.

The Philip's Atlas can be used easily to find out about a significant event (The American Revolution), the history of defined places and populations (India under the Mughals 1526–1765), religious transitions (The Reformation and Counter Reformation in Europe 1517-1648), or social movements on a world scale (World Population Growth and Urbanization 1800-1914). Nevertheless the atlas has also been designed in the context of a remarkable revival in world history, which is now underway, and which represents an exciting alternative to histories narrowly focused on the experience of national communities. World history offers chronologies, perspectives and geographical parameters which aim to attenuate the excesses of ethnicity, chauvinism and condescension. The length and breadth of an atlas of world history covering all continents, and a chronology going back twelve millennia, can work to separate the provincial from the universal, the episodic from the persistent. It can expose the decline as well as the rise of societies, nations, cultures and civilizations. In so far as this atlas succeeds in these goals, and thus contributes to the widespread aspiration for an education in world history, it can also help nurture a cosmopolitan sensibility for the new millennium.

#### Patrick K. O'Brien FBA

Institute of Historical Research, University of London

# THE ANCIENT WORLD

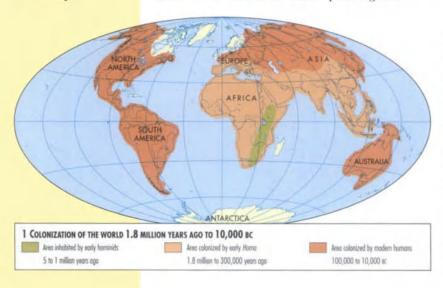
The first humans evolved in Africa around two million years ago. By 9000 BC their descendants had spread to most parts of the globe and in some areas were beginning to practise agriculture. From around 4000 BC the first civilizations developed, initially in the Near East and India and subsequently in China, Mesoamerica and South America. In the centuries that followed, to AD 500, many states and empires rose and fell.

Some five to eight million years ago, a species of small African primates began walking upright. While there are many theories about the advantages conferred by moving on two legs rather than four, there is general agreement that the success of the hominid line (humans and their ancestors) is due in part to the adoption of this new method of locomotion. Between five and one million years ago, hominid species proliferated in East Africa and southern Africa, giving rise by 1.8 million years ago to the new genus, *Homo*, to which we ourselves belong (*map 1*).

The development by Homo of stone tools - and, we may presume, tools that have not survived, made of other materials such as bone and wood was a major advance in human evolution, allowing our ancestors to engage in activities for which they lacked the physical capabilities. This ability to develop technology to overcome our physical limitations has enabled us to develop from a small and restricted population of African apes to a species that dominates every continent except Antarctica and has even reached the moon. Between 1.8 million and 300,000 years ago, members of our genus colonized much of temperate Europe and Asia as well as tropical areas, aided by their ability to use fire and create shelter. By 9000 BC the only parts of the globe which modern humans - Homo sapiens - had not reached were some remote islands and circumpolar regions.



▲ With the development of agriculture and settled communities there was a growing need for storage. Pottery began to be made on a wide scale in order to meet this need, but it also served as a vehicle for human artistic activity. This Maya cylindrical pottery vessel depicts players in a ballgame that was an important ritual activity throughout the ancient civilizations of Mesoamerica. A standard but as yet undeciphered text in the complex Maya hieroglyphic writing runs round the top of the vessel.



#### FROM HUNTING TO FARMING

In 10,000 BC the world was inhabited solely by groups who lived by hunting and gathering wild foods. Within the succeeding 8,000 years, however, much of the world was transformed (*map 2*). People in many parts of the world began to produce their own food, domesticating and selectively breeding plants and animals. Farming supported larger and more settled communities, allowing the accumulation of stored food surpluses – albeit with the counterpoised risks involved in clearing areas of plants and animals that had formerly been a source of back-up food in lean years. Agricultural communities expanded in many regions, for example colonizing Europe and South Asia, and in doing so radically changed the landscape.

▼ The world was not colonized in a single movement; there were at least two major episodes. In the first, between 1.8 million and 300,000 years ago, early Homo spread from Africa as far as China and western Europe. In the second, the descendants of early Homo were replaced by representatives of modern humans, Homo sapiens, who reached Australia by 60,000 and the Americas by 14,000 years ago. During the whole of this period the migration of humans was greatly affected by a number of ice ages, when sea levels fell to reveal land "bridges" that in later years became submerged.



▲ Rock paintings, such as these "X-ray style" figures from Nourlangie in Australia's Northern Territory, provide a fascinating record of the everyday world of hunter-gatherers. They also give some insight into the rich spiritual and mythological life of the people who created them.

#### FIRST CIVILIZATIONS

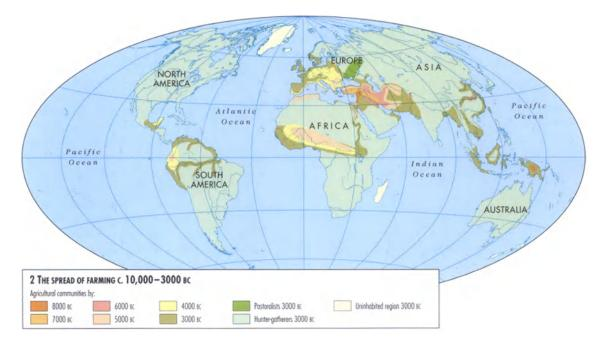
As the millennia passed there was continuing innovation in agricultural techniques and tools, with the domestication of more plants and animals and the improvement by selective breeding of those already being exploited. These developments increased productivity and allowed the colonization of new areas. Specialist pastoral groups moved into previously uninhabited, inhospitable desert regions. Swamps were drained in Mesoamerica and South America and highly productive raised fields were constructed in their place. Irrigation techniques allowed the cultivation of river valleys in otherwise arid regions, such as Mesopotamia and Egypt.

High agricultural productivity supported high population densities, and towns and cities grew up, often with monumental public architecture. However, there were also limitations in these regions, such as an unreliable climate or river regime, or a scarcity of important raw materials (such as stone), and there was often conflict between neighbouring groups. Religious or secular leaders who could organize food storage and redistribution, craft production, trade, defence and social order became increasingly powerful. These factors led to the emergence of the first civilizations in many parts of the world between around 4000 and 200 BC (maps 3 and 4 overleaf). A surplus of agricultural produce was used in these civilizations to support a growing number of specialists who were not engaged in food production: craftsmen, traders, priests and rulers, as well as full-time warriors – although the majority of soldiers were normally farmers.

Specialists in some societies included scribes. The development of writing proved a major advance, enabling vast quantities of human knowledge and experience to be recorded, shared and passed on. Nevertheless, in most societies literacy was confined to an elite – priests, rulers and the scribes they employed – who used it as a means of religious, political or economic control. In most parts of the world, the belief that there should be universal access to knowledge recorded in writing is a recent phenomenon.

#### **RITUAL AND RELIGION**

Although without written records it is impossible to reconstruct details of the belief systems of past societies, evidence of religious beliefs and ritual activities abounds, particularly in works of art, monumental structures and grave offerings.



 Farming developed in many parts of the world from around 10,000 BC. Differences in the locally available plants and animals and in local conditions gave rise to much variation between regions. Domestic animals, for example, played an important part in Old World agriculture, whereas farmers in Mesoamerica and North America relied heavily on wild animals and crops such as beans for protein. A settled lifestyle usually depended on the practice of agriculture. However, in some areas, such as the Pacific coast of North America, an abundant supply of wild resources allowed settled communities to develop without agriculture.

Ritual and religion were a powerful spur to the creation of monumental architecture by literate urban societies such as the Egyptians, Greeks and Romans, but also in smaller societies dependent on agriculture, such as the prehistoric inhabitants of Europe who built the megalithic tombs, or the moundbuilders of North America. Monuments also reflected other factors, such as a desire for prestige or to affirm territorial rights. Although such building activity implied the ability to mobilize large numbers of people, this did not necessarily require hierarchical social control; it could be achieved within the framework of a community led by elders or priests.







▲ Scenes from the life and "former lives" of Buddha (c. 563—483 &c) are among those decorating the *stupa* at Amaravati in southern India. The *stupa* dates mostly from the 2nd century AD, by which time several major religions — Hinduism, Zoroastrianism, Judaism, Buddhism and Christianity – had developed and begun to spread through Asia and Europe.

Concern with the proper disposal of the dead was displayed from Neanderthal times, more than 50,000 years ago. In the burial or other treatment of the body regarded as appropriate (such as cremation or exposure), the dead were often accompanied by grave offerings. These could range from food or small items of personal dress, to large numbers of sacrificed relatives or retainers as in tombs dating from the 3rd millennium BC in Egypt and the 2nd millennium BC in Shang China. The offerings might be related to life after death, for which the deceased needed to be equipped, but also frequently reflected aspects of the dead person's social position in life.

> < New regions became caught up in the expansion of states: Korea and parts of Central Asia fell to the Chinese Han Empire, Europe was swept up by the Roman Empire, and the North American southwest came under the cultural influence of Mesoamerican states. Elsewhere, however, farmers, herders and hunter-gatherers continued their traditional lifestyle, affected to varying degrees by their civilized neighbours, who regarded them as "barbarians". Such "barbarians" could turn the tide of empires: Central Asian nomads were the periodic scourge of West, South and East Asia for thousands of years, and Germanic confederacies, with Central Asians, brought down the Western Roman Empire in the middle of the 1st millennium AD.

Intensive and highly productive agriculture gave rise to civilized societies in Mesopotamia, Egypt and northern India in the 4th and 3rd millennia sc and in China by 1700 sc.

Between 1200 and 500 sc civilized societies were established in the Americas. By this time the early states of Eurasia and Africa had declined and been replaced by others, such as the Persian Empire, Minoan and Mycenaean Greece and the Zhou state in China.



14


Grave offerings often provide valuable clues about past social organization. They also point to the important part played by artisans in the development of civilized communities, in particular producing prestige items for use by the elite and manufactured goods to be traded in exchange for vital raw materials. In developed agricultural societies, craft production was unlikely to be a fulltime pursuit for more than a handful of individuals, but this did not prevent high standards being reached in many communities.

Unlike pottery, which was made by the majority of settled communities, and stone, used for tools worldwide from very early times, metalworking did not develop in all parts of the globe, due in part to the distribution of ores. Initially metal artefacts tended to be prestige objects, used to demonstrate individual or community status, but metal was soon used for producing tools as well. The development of techniques for working iron, in particular, was a major breakthrough, given the abundance and widespread distribution of iron ore.

#### STATES AND EMPIRES

By about 500 BC ironworking was well established in Europe, West and South Asia, and in parts of East Asia and Africa. States had developed in most of these regions at least a thousand years before, but for a variety of reasons the focal areas of these entities had changed over the course of time (map 4). The formerly fertile lower reaches of the Euphrates, eradle of the Mesopotamian civilization, had suffered salination, and so the focus had shifted north to the competing Assyrian and Babylonian empires. In India the primary civilization had emerged along the Indus river system; after its fall, the focus of power and prosperity shifted to the Ganges Valley, which by the 3rd century BC was the centre of the Mauryan Empire.

Europe was also developing native states, and by the 1st century AD much of Europe and adjacent



regions of Asia and Africa were united through military conquest by the Romans. The rise and expansion of the far-reaching Roman Empire was paralleled in the east by that of the equally vast Chinese Han Empire ( $map \ 5$ ).

Military conquest was not, however, the only means by which large areas were united. The Andean region, for example, was dominated in the 1st millennium BC by the Chavin culture, seemingly related to a widely shared religious cult centred on a shrine at Chavin de Huantar. A complex interplay of political, economic, religious and social factors determined the pattern of the rise and fall of states.

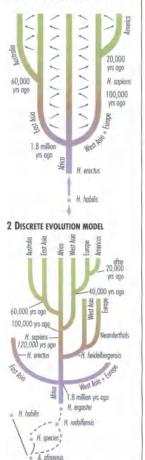
On the fringes of the human world, pioneers continued to colonize new areas, developing ways of life to enable them to settle in the circumpolar regions and the deserts of Arabia and to venture huge distances across uncharted waters to settle on the most remote Pacific islands. By AD 500 the Antarctic was the only continent still unpeopled. The civilizations of the ancient world provided a milieu in which the sciences and technology thrived. The Babylonians, Indians and Greeks, for example, developed mathematics and astronomical knowledge to a high level, while the Chinese pioneered advances in a number of fields, among them metallurgy and mining technology. The Romans were also skilled innovators, particularly in engineering, where in the public domain they built magnificent roads and aqueducts, such as the Pont du Gard in France, pictured here.

♥ The burials of important people were often lavishly furnished with spectacular works of craftsmanship. The body of Princess Dou Wan of the Han kingdom of Zhongshan in China was buried in the 2nd century BC in this suit made of jade plaques bound together with gold thread. In Chinese belief, jade was linked to immortality, and suits such as this were intended to preserve the body of the deceased.



# **THE HUMAN REVOLUTION:** 5 MILLION YEARS AGO TO 10,000 BC

**1** CONTINUOUS GENE FLOW MODEL



▲ Some experts believe that modern humans evolved from the early hominids in parallel in Africa, Asia and Europe (1). However, it is more generally accepted that they originated in Africa and then spread at the expense of other hominid species (2).

#### colonized by hominids was South America, probably between 14,000 and

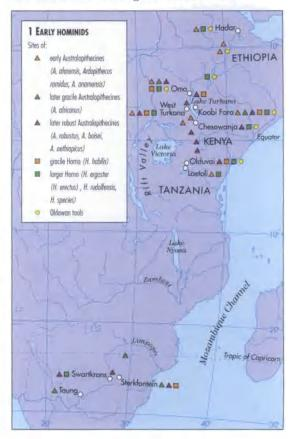
races of the earliest ancestors of humans, the Australopithecines, have been found in Africa, dating from between five and two million years ago when the forests had given way in places to more open savanna (map 1). A line of footprints discovered at Laetoli is vivid evidence that these now extinct early hominids (human ancestors belonging to the genera Australopithecus and Homo) walked upright. Hominid fossils from this remote period are rare, since the creatures themselves were not numerous. The remains that have been found probably belong to different species: some, such as A. robustus and A. boisei, lived on plant material; others, such as the smaller A. africanus, ate a more varied diet. By two million years ago the hominids included Homo habilis, small creatures whose diet probably included kills scavenged from carnivores. Unlike their Australopithecine cousins, H. habilis had begun to manufacture stone tools (called "Oldowan" after the key site of Olduvai), roughly chipped to form a serviceable edge for slicing through hide, digging and other activities which these small hominids could not perform with their inadequate teeth and nails. These developments, along with physical adaptation, were crucial in the amazing success of humans compared with other animal species.

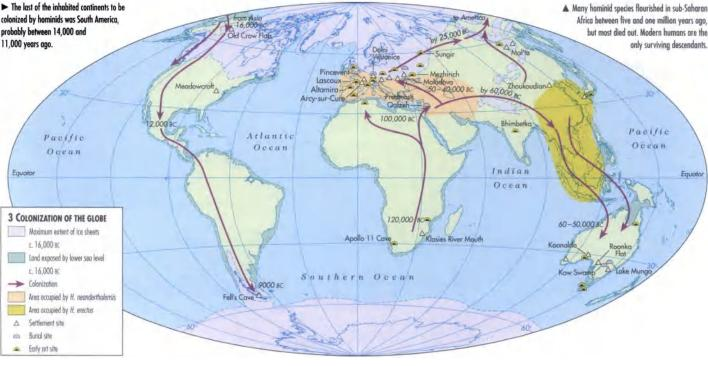
#### THE MOVE INTO TEMPERATE REGIONS

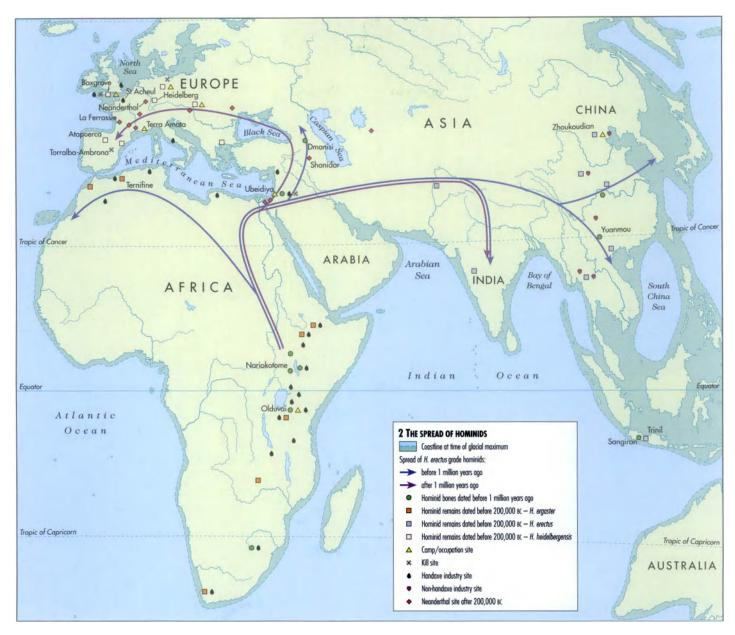
By 1.8 million years ago this success was already becoming apparent in the rapid spread of hominids well outside their original tropical home, into temperate regions as far afield as East Asia (map 2). This move was made possible by a number of developments. Hominids began to make new and more efficient tools, including the multipurpose handaxe, which extended their physical capabilities. A substantial increase in body size allowed representatives of Homo to compete more successfully with other scavengers, and by 500,000 years ago our ancestors were hunting as well as scavenging, using wooden spears and probably fire. Fire was also important in providing warmth, light and protection against predators, and for cooking food, thus making it easier to chew and digest. To cope with the temperate climate, hominids used caves and rock shelters such as those found at the famous Chinese site of Zhoukoudian.

There had been a gradual cooling of the global climate, with ice sheets developing in the Arctic by 2.4 million years ago. Around 900,000 years ago this process had accelerated, giving rise to a pattern of short ice ages approximately every

100,000 years. These ice ages were interspersed with short phases of temperatures similar to or higher than those of today, and much longer periods of intermediate temperatures. The pattern of ice advance and retreat had a major effect not only on the distribution of hominids and other mammals but also on the preservation of their fossils, so the picture that we have today is at best partial. During warm periods, hominids penetrated as far north as southern England; in cooler periods, sea levels fell and many coastal areas that are now submerged became habitable.







#### THE EMERGENCE OF MODERN HUMANS

Around 100,000 years ago two hominid species were living in the eastern Mediterranean region. One was the Asian representative of the Neanderthals (*H. neanderthalensis*) – descended from *H. heidelbergensis* – who inhabited Europe and West Asia from some time after 200,000 BC; the other was an early form of *Homo sapiens* (modern humans) who had first appeared some 20,000 years earlier in southern Africa. By 40,000 BC modern humans were to be found throughout the previously inhabited world – Africa, Asia and Europe – and in Australia (*map 3*).

Opinions are divided as to how this came about. One school of thought holds that the descendants of the first hominids to colonize these various regions had evolved in parallel (*diagram 1*); there was continuous gene flow between adjacent regions, spreading adaptations and changes throughout the hominid world but with regional differences also present, as in the modern races. This view sees the emergence of modern humans as a global phenomenon.

The alternative and more generally accepted view is that the original colonists developed into different regional species (*diagram 2*). Modern humans emerged in Africa and were able to spread at the expense of other hominids, progressively colonizing West Asia by 100,000 BC, East Asia and Australia by 60,000 BC and Europe by 40,000 BC. Whether they interbred with the hominids they displaced or simply extinguished them is unclear, but almost certainly *Homo sapiens* was the only surviving hominid by about 30,000 BC.

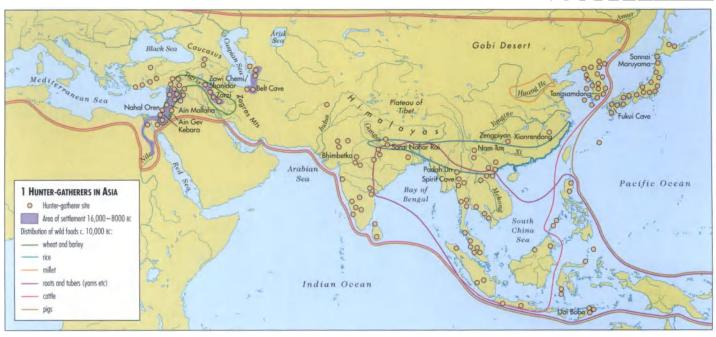
From Asia modern humans moved into the Americas, crossing the Bering Strait during an ice age when the land bridge of Beringia was exposed, and migrating southwards later. The date of this colonization is still hotly debated, but the earliest incontrovertible evidence of humans in the Americas south of the glaciated area comes after the ice sheets began to retreat – about 14,000 years ago.

#### **CULTURAL DEVELOPMENT**

Early modern humans and their Neanderthal contemporaries used similar tools and seem to have been culturally related. However, although Neanderthals and even earlier hominids may have communicated with sounds to some extent, *H. sapiens* was the first hominid to be able to communicate in a fully developed spoken language. This was a critical development, making possible detailed planning and discussion of group activities and interactions and, more importantly, allowing the knowledge acquired through individual experience to be shared and transmitted from generation to generation.

From about 100,000 years ago many aspects of human consciousness and aesthetic sense began to evolve, as evidenced by the finely shaped and consciously planned stone tools of both Neanderthals and modern humans, and by the beginning of burial. The emergence of human consciousness becomes ever more apparent in the art that dates from about 35,000 BC, and very probably earlier in Australia. Archaeologists have found exquisite figurines depicting both humans and animals, as well as magnificent animal and abstract paintings and engravings on the walls of caves and rock shelters. The most famous of these finds are in southern France and adjacent Spain, but early art has been found all over the world, with fine concentrations in Australia, Africa and Russia. ▲ Until recently the immediate descendants of *Homo habilis* were all classified as *Homo erectus*, but it now seems more probable that there were a number of roughly contemporary hominid species: *H. ergaster* in Africa, *H. erectus* in East Asia and *H. heidelbergens* is in Europe. The paucity of hominid fossils makes their classification extremely difficult, and there are major and frequent changes in the interpretation of the limited evidence.

## FROM HUNTING TO FARMING: ASIA 12,000 BC-AD 500

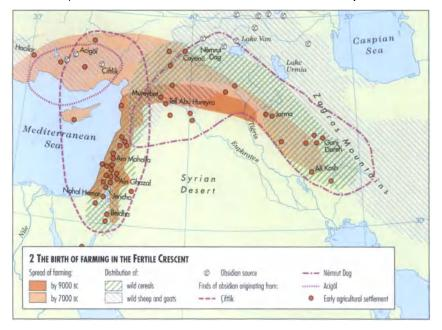


▲ Animal bones are much more likely to be preserved than plant remains, so the archaeologist's picture of past subsistence probably underestimates the importance of plant foods. This is particularly true of tubers, roots, leafy vegetables and fruits, which must have provided the bulk of the diet in areas such as Southeast Asia. We have a clearer picture of the development of early agriculture in areas such as China and West Asia, where cereals (rice, millet, wheat and barley) and pulses (beans, peas and the like) were the principal food plants.

▼ Living in sedentary settlements made it possible to store cereals and other plant foods, including nuts, to provide some insurance against lean seasons or years. It also enabled people to accumulate possessions that today provide valuable evidence of their way of life. The providence from many parts of the world indicates that during the final millennia of the last glacial age – between around 16,000 and 12,000 years ago – the range of foods eaten by humans broadened considerably. In the "Fertile Crescent" of West Asia (the arc of land comprising the Levant, Mesopotamia and the Zagros region) wild wheat and barley provided an abundant annual harvest that enabled hunter-gatherers to dwell year-round in permanent settlements such as Kebara (map 1). Nuts and other wild foods, particularly gazelle, were also important here.

Around 12,000 BC the global temperature began to rise, causing many changes. Sea levels rose, flooding many coastal regions; this deprived some areas of vital resources but in others, such as Japan and Southeast Asia, it created new opportunities for fishing and gathering shellfish. Changes occurred in regional vegetation, with associated changes in fauna. Throughout Asia, particularly in the southeast, plant foods became increasingly important.

In the Levant wild cereals at first spread to cover a much larger area, increasing the opportunities for sedentary communities to develop. A cold, dry interlude around 9000 to 8000 BC caused a decline in the availability of wild cereals



and the abandonment of many of these settlements, but communities in well-watered areas began to plant and cultivate the cereals they had formerly gathered from the wild (map 2). By 8000 BC, when conditions again became more favourable, these first farming communities had grown in size and number and they began to spread into other suitable areas. Initially these new economies combined cultivated cereals with wild animals, but around 7000 BC domesticated sheep and goats began to replace gazelle and other wild game as the main source of meat.

Subsequent millennia saw the rapid spread of farming communities into adjacent areas of West Asia (map 3). They appeared over much of Anatolia and northern Mesopotamia by about 7000 BC, largely confined to areas where rain-fed agriculture was possible. Agricultural communities also emerged around the southeastern shores of the Caspian Sea, and at Mehrgarh on the western edge of the Indus plains. Pottery, which began to be made in the Zagros region around this time, came into widespread use in the following centuries, and copper also began to be traded and worked. Cattle, domesticated from the aurochs (Bos primigenius) in the west and from native Indian cattle (Bos namadicus) in South Asia, were now also important. In Anatolia cattle seem to have played a part in religion as well as in the economy: for example, rooms in the massive settlement at Çatal Höyük in Anatolia were decorated with paintings of enormous cattle and had clay cattle-heads with real horns moulded onto the walls.

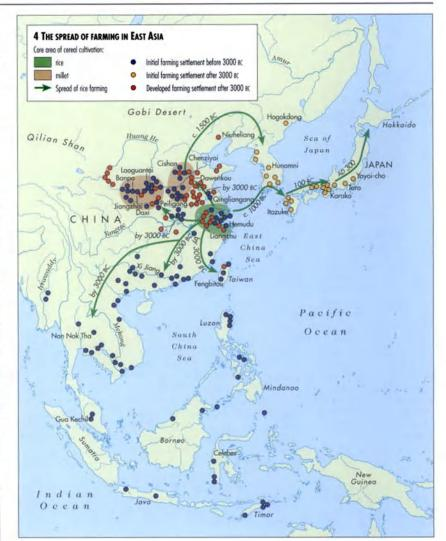
#### **DIVERSIFICATION OF AGRICULTURE**

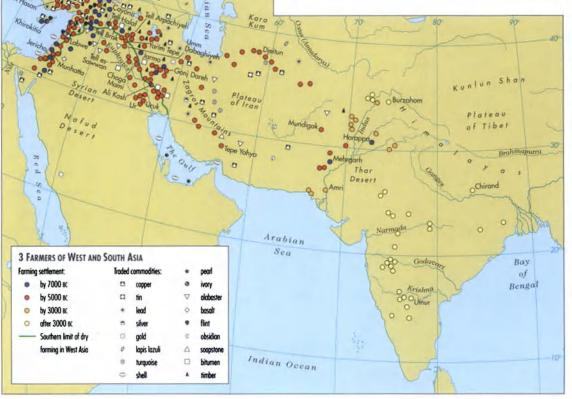
By 5000 BC the development of more sophisticated agricultural techniques, such as irrigation and water control, had enabled farming communities to spread into southern Mesopotamia, much of the Iranian Plateau and the Indo-Iranian borderlands. It was not until the 4th millennium BC, however, that farmers growing wheat and keeping sheep, goats and cattle moved into the adjacent Indus Valley and thence southward into peninsular India. The development of rice and millet cultivation by the Indus civilization (*pages 28–29*) led to a further spread of agriculture into the Ganges Valley and the south of India.

Eastern India also saw the introduction of rice cultivation from Southeast Asia, while sites in the northeast may owe their development of agriculture to contact with northern China. In the latter region farming probably began around 7000 BC and was well established by 5000 BC (map 4). In two areas in the Huang He Basin, at sites such as Cishan and Banpo, communities emerged whose economies depended on cultivated millet, along with fruits and vegetables, chickens and pigs, while further south, in the delta of the Yangtze River, wet rice cultivation began. Hemudu is the best known of these early rice-farming communities: here waterlogging has preserved finely constructed wooden houses and a range of bone tools used in cultivation, as well as carbonized rice husks and the remains of other water-loving plant foods such as lotus. Here also was found the first evidence of lacquerware: a redlacquered wooden bowl. Although water buffalo and pigs were kept in this southern region, both hunted game and fish continued to play an important role in the economy.

By 3000 BC wet rice agriculture was becoming established in southern China, northern Thailand and Taiwan, and millet cultivation in northern China. Communities in the northwest also grew wheat and barley, introduced from the agricultural communities of West or Central Asia. In Southeast Asia tubers and fruits had probably been intensively exploited for millennia. By 3000 BC wet rice was also grown in this region and buffalo, pigs and chickens were raised, but wild resources remained important.

The inhabitants of Korea and Japan continued to rely on their abundant wild sources of food, including fish, shellfish, deer, nuts and tubers. Often they were able to live in permanent settlements. The world's earliest known pottery had been made in Japan in the late glacial period: a range of elaborately decorated pottery vessels and figurines was produced in the later hunter-gatherer settlements of the archipelago. Trade between communities circulated desirable materials such as jadeite and obsidian (volcanic glass). Around 1500 BC crops (in particular rice) and metallurgical techniques began spreading from China into these regions, reaching Korea via Manchuria and thence being taken to Japan. By AD 300 rice farming was established throughout the region with the exception of the northernmost island, Hokkaido, home of the Ainu people, where the traditional hunter-gatherer way of life continued into recent times.





▲ Banpo, a typical early Chinese farming settlement, contained dwellings, storage pits and animal pens, a communal hall, a cemetery and kilns in which finely decorated pottery was fired. The villagers were probably already keeping silkworms although most textiles were made of hemp By around 3000 BC settlements were often fortified with tamped earth walls, implying intercommunity warfare. Clear signs of developing social stratification appear at this time - for example, elite burials containing prestige goods of bronze and imported materials such as jade, made by an emerging class of specialist craftsmen. Following the introduction of metallurgy from China during the 1st millennium BC, Korea and Japan also developed a sophisticated bronze industry.


◄ By 4000 ac farming communities established in many areas of Asia were linked by trade. Areas of high agricultural productivity, such as southern Mesopotamia, were dependent on trade to obtain the basic raw materials lacking in the alluvial environment, such as wood and stone. They were, however, able to support full-time craft specialists producing goods for export, particularly textiles and fine pottery, as well as surfuls agricultural produce.

# FROM HUNTING TO FARMING: EUROPE 8000–200 BC



▲ From the 6th century BC some Celtic chiefdoms began to benefit from trade with the Greeks and Etruscans, their increasing wealth being reflected in massive hillforts and splendidly furnished graves. Metal ores and other raw materials – goods previously circulated within Europe – were now syphoned off by the Mediterranean world in exchange for luxuries, especially wine and related artefacts, such as Greek pottery and Etruscan bronze flagons. These in turn provided inspiration for native Celtic craftsmer. this flagon came from a rich grave at Basse-Yutz, in northeastern France.

► By 7000 ac farming communities were spreading from Anatolia into southeast Europe, bringing wheat, barley, sheep and goats. Pigs and cattle, indigenous to Europe, were kept, and wild plants and animals were also exploited by these early farmers. Farming also spread into neighbouring areas and by 4000 ac was widespread across the continent, although the numbers of farmers were relatively small. The greater part of Europe was still sparsely inhabited forest, only gradually being cleared for farming settlement over succeeding millennia.



The postglacial conditions of the period 8000–4000 BC offered new opportunities to the hunter-gatherers of Europe. Activity concentrated on coasts, lake margins and rivers, where both aquatic and land plants and animals could be exploited; the ecologically less diverse forest interiors were generally avoided. Initially groups tended to move around on a seasonal basis, but later more permanent communities were established, with temporary special-purpose outstations. Dogs, domesticated from wolves, were kept to aid hunting. Some groups managed their woodlands by judicious use of fire to encourage hazel and other useful plants.

#### EUROPE'S FIRST FARMERS

From around 7000 BC farming communities began to appear in Europe (map 1). Early farmers in the southeast built villages of small square houses and made pottery, tools of polished stone and highly prized obsidian, as well as ornaments of spondylus shell obtained by trade. Once established, many of the sites in the southeast endured for thousands of years, gradually forming tells (mounds of settlement debris). By 5000 BC some communities were also using simple techniques to work copper.

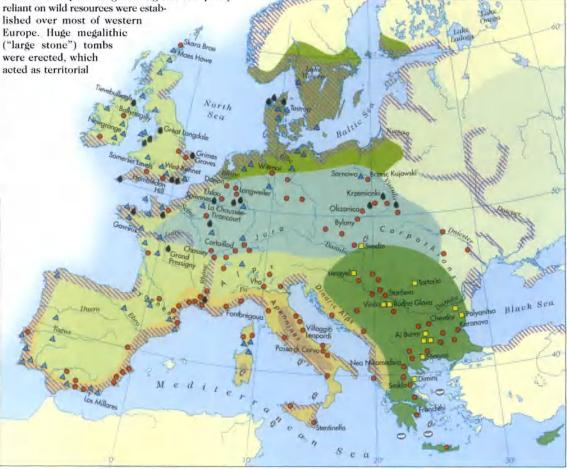
Between 5500 and 4500 BC pioneering farming groups rapidly spread across central Europe, settling predominantly on the easily worked loess (wind-deposited) river valley soils. They kept cattle, raised crops and lived in large timber-framed long houses which often also sheltered their animals. At first these groups were culturally homogeneous, but after about 4500 BC regional groups developed and farming settlements increased in number, spreading out from the river valleys.

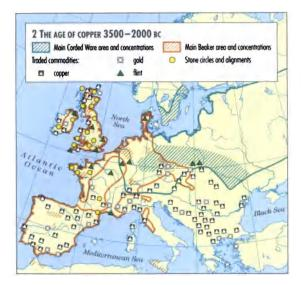
The hunter-gatherers in the central and western Mediterranean came into contact with early farmers colonizing southern parts of Italy. They acquired pottery-making skills and domestic sheep and goats from these colonists, and later they also began to raise some crops. By 3500 BC communities practising farming but still partly markers affirming community ties to ancestral lands. These tombs took many forms over the centuries and were associated with a variety of rites, generally housing the bones of many individuals, usually without grave goods.

#### THE USE OF METALS

By 3500 BC a new economic pattern had developed as innovations emanating from West Asia spread through Europe via farming communities in the southeast and the east, on the fringes of the steppe. These included the use of animals for traction, transport and milk, woolly sheep, wheeled vehicles and the plough. Plough agriculture allowed new areas and less easily worked soils to be cultivated, and there was a general increase in animal husbandry; specialist herders also appeared (map 2). Trade, already well established, now grew in importance, carrying fine flint and hard stone for axes over long distances in a series of short steps between communities. Major social changes were reflected by a significant shift in the treatment of the dead: in many regions communal burial in monumental tombs gave way to individual burials with personal grave goods, often under a barrow. New types of monuments erected in western areas suggest a change in religious practices, with a new emphasis on astronomical matters.

From around 2500 BC copper was alloyed with tin to form bronze. The need for tin, a rare and sparsely distributed metal, provided a stimulus to the further development of international trade in prestige materials (map 3). These were particularly used as grave goods and votive offerings, emphasizing the status achieved by their owners. Chiefs were now buried under massive barrows with splendid gold and bronze grave offerings, while lesser members of society were interred under barrows in substantial cemeteries. Command of metal ore sources gave certain communities pre-eminence, while others derived their importance from a key position at the nodes of trade routes. The Carpathian





▲ By 3000 BC copper and gold metallurgy were practised across most of Europe. These metals were used to make prestige goods that enhanced the status of high-ranking individuals. Drinking vessels for alcohol were also status symbols — Corded Ware in eastern and northern Europe and, later, Beakers in central and western Europe.

region enjoyed particular prosperity around this time; Scandinavia, which lacked indigenous metal ores, nevertheless now became involved in international trade, and by the late 2nd millennium developed a major bronze industry based on metal imported in exchange for furs and amber. Agriculture and livestock also brought wealth to favoured areas, and there was a major expansion of farming onto light soils formerly under forest. Substantial field systems mark the organization of the agrarian landscape in at least some regions. By the start of the 1st millennium, however, many of the more marginal areas for agriculture had become scoured or exhausted and were abandoned.

#### WARFARE AND RELIGION

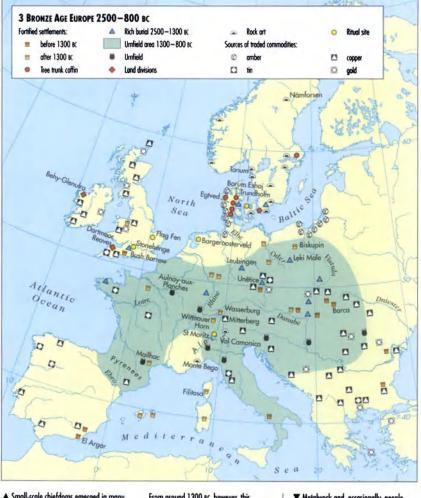
By the late 2nd millennium warfare was becoming a more serious business. Often settlements were located in defensible positions and fortified. (In previous centuries fortified centres had been far fewer and more scattered.) However, until the late centuries BC armed conflict between individual leaders or raids by small groups remained the established pattern, rather than large-scale fighting.

A greater range of weapons was now in use, especially spears and swords, their forms changing frequently in response to technical improvements and fashion. Bronze was in abundant supply and made into tools for everyday use by itinerant smiths. Iron came into use from around 1000 BC and by 600 BC it had largely replaced bronze for tools and everyday weapons, freeing it for use in elaborate jewellery and ceremonial armour and weaponry.

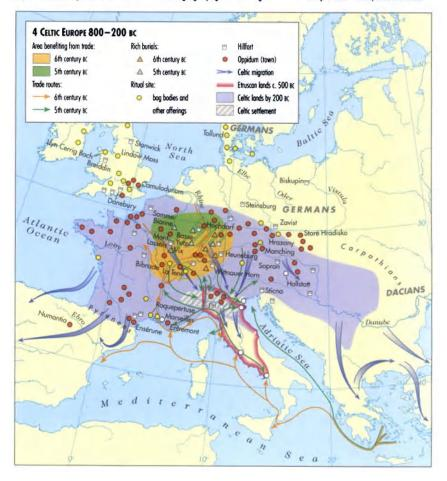
Major changes occurred in burial practices and religious rites. In most areas burial, often under large mounds, was replaced by cremation, the ashes being interred in urns within flat graves (urnfields). Funerary rites became more varied in the Iron Age and many graves – particularly in wealthy areas – contained lavish goods, as in the cemetery at Hallstatt in western Austria, which profited from the trade in salt from local mines. Substantial religious monuments were no longer built, religion now focusing on natural locations such as rivers and lakes.

#### **Celtic Europe**

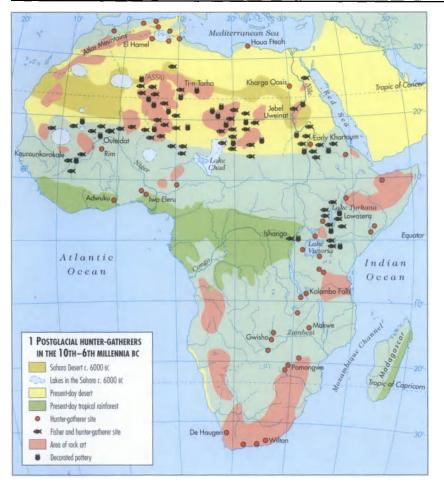
During the 1st millennium BC much of France, Germany and the Alpine region came to be dominated by the Celtic peoples (map 4), who also settled in parts of Britain, Spain northern Italy and Anatolia. By the 3rd century BC towns (known to the Romans as oppida) were emerging in many parts of Europe, reflecting both increased prosperity and more complex and larger-scale political organization. In the west this development was short-lived as Europe west of the Rhine progressively fell to Roman expansion. In the east and north, however, Germanic and other peoples continued the life of peasant agriculture, trade, localized industry and warfare that had characterized much of the continent for many centuries.



▲ Small-scale chiefdoms emerged in many parts of Europe during the 2nd millennium BC, but their leaders' power was limited. From around 1300 BC, however, this situation began to change, culminating in the larger groupings of the Iron Age.  Metalwork and, occasionally, people were sacrificed by the Celts at their sacred European sites – rivers, lakes and woods.



# FROM HUNTING TO FARMING: AFRICA 10,000 BC-AD 500

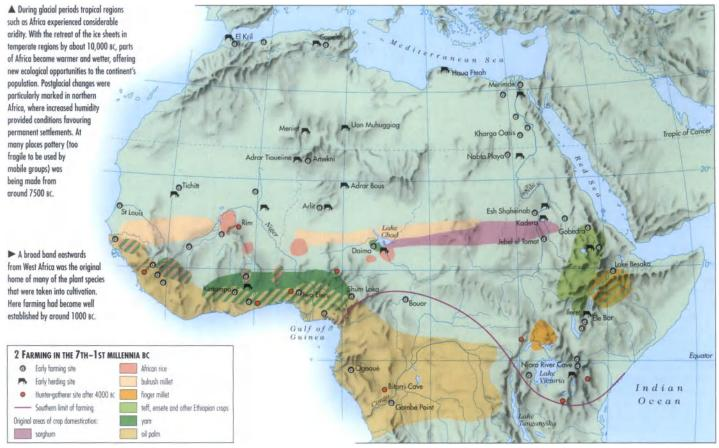


By 10,000 BC most of Africa was inhabited by huntergatherer groups (map 1). Although generally only their stone tools survive, the majority of their artefacts would have been made of perishable materials such as wood, leather and plant fibres. At Gwisho in Zambia a large find of organic objects, including wooden bows and arrows, bark containers, and leather bags and clothes, provides us with some insight into what is normally lost. Further information on the lives of African hunter-gatherers comes from their rich rock art, known in many areas of the continent but particularly in the Sahara and in southern Africa. This not only depicts aspects of everyday life, such as housing and clothing, but it also gives a picture of archaeologically intangible activities such as dancing and traditional beliefs.

With the retreat of the ice sheets around this time conditions became both warmer and wetter, creating new opportunities for hunter-gatherer communities. Rising sea levels encouraged the utilization of coastal resources, such as shellfish in southern Africa. Many groups moved between the coast and inland sites, exploiting seasonally available food resources, and people also began to hunt smaller game in the forests that were spreading into former savanna regions. In the Sahara belt, largely uninhabited during the arid glacial period, extensive areas of grassland now developed and the existing restricted bodies of water expanded into great lakes, swamps and rivers. These became favoured areas of occupation, often supporting large permanent settlements whose inhabitants derived much of their livelihood from fish, aquatic mammals (such as hippos), waterfowl and water plants, as well as locally hunted game. Similar lakeside or riverine communities developed in other parts of the continent, for example around Lake Turkana in East Africa.

#### EARLY FARMING IN AFRICA

Some communities began to manage their resources more closely: they weeded, watered and tended preferred plants, and perhaps planted them, and they herded local animals, particularly cattle but also species such as eland and giraffe



 $(map\ 2)$ . In the Nile Valley, nut-grass tubers had been intensively exploited since glacial times, and by 11,000 BC cereals such as sorghum and probably barley were also managed. Sheep and goats, and some crop plants such as wheat, were introduced, probably from West Asia. By about 5000 BC many communities in northern Africa were raising indigenous crop plants such as sorghum and keeping domestic cattle, sheep and goats, though they also continued to hunt and fish and to gather wild plant foods. Dependence on agriculture intensified, domestic resources grew in importance, and the number of farming communities increased.

From around 4000 BC, however, the Sahara region became increasingly dry; lakes and rivers shrank and the desert expanded, reducing the areas attractive for settlement. Many farmers moved southwards into West Africa. Although harder to document than cereal agriculture, the cultivation of tubers such as yams and of tree crops such as oil palm nuts probably began around this time. Local bulrush millet was cultivated and African rice, also indigenous to this region, may well have been grown, although at present the earliest evidence for its cultivation is from Jenne-jeno around the 1st century BC. By around 3000 BC farming communities also began to appear in northern parts of East Africa.

#### THE SPREAD OF METALWORKING

Around 500 BC metalworking began in parts of West Africa (map 3). Carthaginians and Greeks had by this time established colonies on the North African coast (pages 40–41). They were familiar with the working of bronze, iron and gold and were involved in trade across the Sahara, and this may have been the means by which knowledge of metallurgy reached sub-Saharan Africa. Sites with early evidence of copperworking, notably Akjoujt, have also yielded objects imported from North Africa. Egypt, Nubia and Ethiopia were now working metals and may also have been a source of technological expertise. Alternatively, the working of gold and iron may have been indigenous developments: the impressive terracotta heads and figurines from Nok were produced by people well versed in smelting and using iron.

Although iron tools were very useful for forest clearance, agriculture, woodworking and other everyday activities, the spread of ironworking was at first extremely patchy. While some areas in both East and West Africa were working iron as early as the Nok culture around 500 BC, other adjacent regions did not begin to do so until the early or middle centuries of the first millennium AD (*pages 80–81*). In some cases, however, such as the equatorial forests of the Congo Basin, the absence of early evidence of metallurgy is likely to reflect the poor preservation of iron objects: ironworking was probably well established there by the late centuries BC.

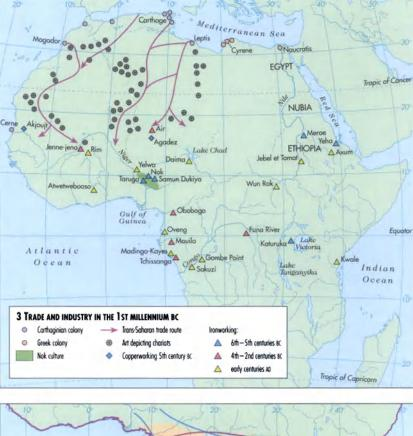
#### EARLY FARMING IN SOUTHERN AFRICA

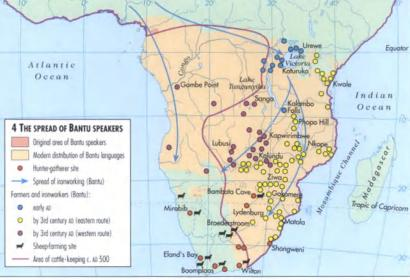
The early centuries AD saw the spread into much of the rest of Africa of ironworking, along with pottery, permanent settlements, domestic animals and agriculture (map 4). By the 2nd century the eastern settlers had reached northern Tanzania, from where they quickly spread through the coastal lowlands and inland regions of southeastern Africa, reaching Natal by the 3rd century. Depending on local conditions and their own antecedents, groups established different patterns of existence within the broad agricultural framework: those on the southeastern coast, for example, derived much of their protein from marine resources such as shellfish rather than from their few domestic animals; other groups included specialist pastoralists and broadly

Archaeological data and linguistic evidence combine to indicate that a number of radical innovations — including agriculture, herding, metalworking and permanent settlement — were introduced to the southern half of the continent by the spread of people from the north who spoke Bantu languages. Originating in part of southern West Africa (now eastern Nigeria and Cameroon), Bantu languages progressively spread southwards along two main routes, in the east and west. The areas these farmers penetrated were inhabited by hunter-gatherer communities, speaking Khoisan languages in the south and probably in other areas. based mixed farmers growing cereals that included sorghum and millet, plus other plants such as cowpeas, beans, squashes and probably yams.

The interrelations of these settlers with the native hunter-gatherer groups were varied. Some hunter-gatherers in areas suitable for agriculture were totally displaced by the newcomers; others established mutually beneficial relations, adopting aspects of the intrusive culture, such as pottery or domestic animals; some groups raided the new farming communities to lift cattle, sheep or goats. The southwest was unsuited to the cultivation of the introduced crops, but hunter-gatherers there began to herd domestic sheep.

By the late 1st millennium AD iron tools had largely replaced stone tools throughout most of Africa. In some areas – the Copperbelt in Zambia and Zaire, for example – copper was being made into ornaments such as bangles, though gold would not be worked in the southern half of the continent before the close of the millennium. ▼ The Greek historian Herodotus reported attempts by Persian and Phoenician sailors to circumnavigate Africa in the early 1st millennium BC. The Carthaginians also penetrated southwards by sea, establishing outposts as far south as Mogador and probably reaching Cerne (Herne Island). Paintings of chariots characteristic of the 1st millennium BC have been found in the Sahara. Although these do not mark the actual routes taken by traders across the desert, they do provide evidence of their presence. Trans-Saharan trade was facilitated in the late centuries BC by the introduction of camels for transport.





# FROM HUNTING TO FARMING: THE AMERICAS 12,000–1000 BC

Ontroversy surrounds the date of human colonization of the Americas (map 1). During glacial periods when sea levels fell, the Bering Strait became dry land (Beringia), allowing humans living in Siberia to move across into the northernmost part of the Americas. However, substantial ice sheets would then have prevented further overland penetration of the continent. Only subsequently, when the ice sheets melted, could further advances occur – although it is conceivable that migration into the Americas took place by sea, down the Pacific coast.

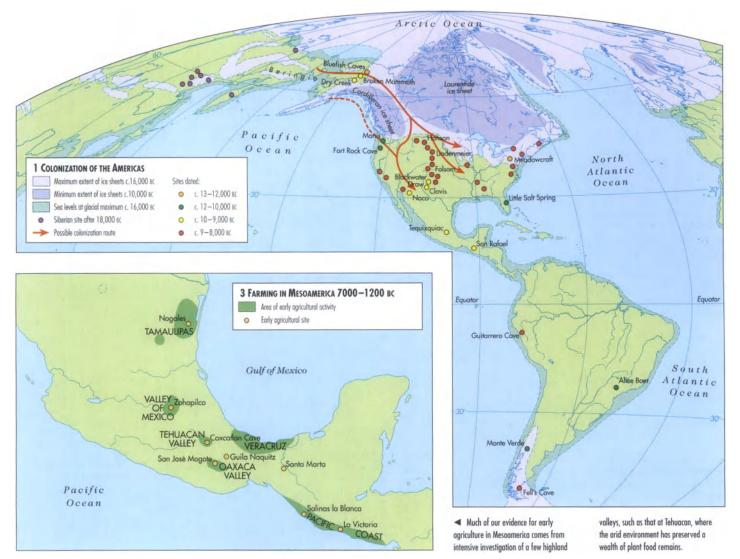
Several glacial cycles occurred following the emergence of modern humans (*pages 16–17*), during which, at least hypothetically, such a migration could have taken place. Nevertheless, despite (as yet unsubstantiated) claims for early dates, humans probably reached the far north of the Americas about 16,000 BC, during the most recent glacial episode, and spread south when the ice sheets retreated around 12,000 BC. Not only do the earliest incontrovertibly dated sites belong to the period 12–10,000 BC, but biological and linguistic evidence also supports an arrival at this time. In addition, the adjacent regions of Asia from which colonists must have come seem not to have been inhabited until around 18,000 BC.

The colonization of the Americas after 10,000 BC was extremely rapid, taking place within a thousand years. The first Americans were mainly big-game hunters, although occasional finds of plant material show that they had a varied diet. Their prey were mostly large herbivores: bison and mammoths in the north, giant sloths and mastodons further south, as well as horses, camels and others. By about 7000 BC many of these animals had become extinct (except the bison, which became much smaller in size). Humans probably played some part in these extinctions, although changes in climate and environment are also likely factors.

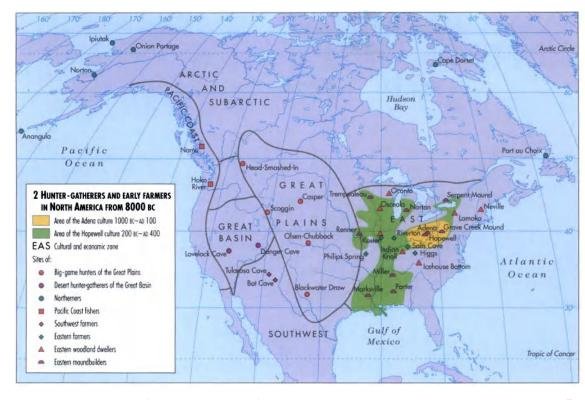
#### HUNTER-GATHERERS AND EARLY FARMERS

After 8000 BC bison hunting became the main subsistence base of the inhabitants of the Great Plains of North America (map 2). Hunting was generally an individual activity, but occasionally groups of hunters and their families combined in a great drive to stampede bison over a cliff or into a natural corral, so that huge numbers could be slaughtered at once. Elsewhere in North America, a great range of regional variations developed on the theme of hunting and gathering, and in many areas these ways of life survived until the appearance of European settlers in recent centuries.

The people of the Arctic regions led a harsh existence. Their inventiveness enabled them to develop equipment such as the igloo and the kayak to withstand the intense cold of winter and of the Arctic seas, and to hunt large blubber-rich sea mammals such as whales and seals. Other northern groups relied more on land mammals, notably caribou. The inhabitants of the Pacific Coast region grew prosperous on their annual catch of salmon and other marine and riverine resources. They acquired slaves, constructed spectacular wooden structures and gave magnificent feasts. In the deserts of the southwest, seasonal migration enabled people to obtain a diversity of plant, animal and aquatic foodstuffs at different times of the year, while the wooded environment of the east also



▼ The antiquity of the first Americans is still a controversial issue. A few sites, such as Meadowcroft in North America and Monte Verde in South America, are sometimes claimed to have been occupied well before 12,000 ac. However, undisputed evidence of people at these and other sites dates from 12,000 a conwards, with Fell'S Cave in the extreme southern itip of the continent being occupied by 9000 ac.



provided a diverse range of such foods. In areas of abundance, some eastern groups were able to settle in camps for much of the year, burying their dead in large cemeteries.

These woodland folk also developed long-distance trade networks, exchanging such prized commodities as copper, marine shells and fine-quality stone for tool-making. Later, groups in the Ohio Valley and adjacent areas (the Adena and Hopewell cultures) elaborated their exchange networks and raised substantial mounds over their dead. By about 2500–2000 BC some groups in the eastern region were cultivating local plants, such as sunflowers and squashes. In the southwest similar developments were encouraged by the introduction around 1000 BC from Mesoamerica of maize, a high-yielding crop which did not reach the eastern communities until around AD 800 (pages 108–9).

#### **DEVELOPMENTS IN MESOAMERICA**


After 7000 BC hunter-gatherer bands in highland valleys of Mesoamerica supplemented the foodstuffs they obtained through seasonal migration by sowing and tending a number of local plants such as squashes and chillies (map 3). By 5000 BC they were also cultivating plants acquired from other regions of Mesoamerica. Among these was maize, at first an insignificant plant with cobs barely 3 cm (1.2 in) long. However, genetic changes progressively increased the size of the cobs, and by 2000-1500 BC maize had become the staple of Mesoamerican agriculture, supplemented by beans and other vegetables. Villages in the highlands could now depend entirely on agriculture for their plant foods and were occupied all year round. As there were no suitable herd animals for domestication, hunting remained important into colonial times; the only domestic animals eaten were dogs, ducks and turkeys (introduced from North America). Lowland regions of Mesoamerica followed a somewhat different pattern: coastal and riverine locations provided abundant wild foods throughout the year, making year-round occupation possible at an early date. Agriculture, adopted in these regions later than in the highlands, provided high yields, particularly in the Veracruz region where the Olmec culture emerged around 1200 BC (pages 32-33).

#### EARLY FARMING IN SOUTH AMERICA

Preserved organic remains from arid caves in the Andes provide evidence that plants were cultivated in South America by around 6500 BC (map 4). Along with local varietics like potatoes, these included plants (such as beans and chillies) native to the jungle lowlands to the east. It is therefore likely that South American agriculture began in the Amazon Basin, although humid conditions in this area precluded the preservation of ancient plant remains. Pottery and other equipment used to process manioc (cassava) offer indirect evidence that this important American staple food was grown in South America by 2000 BC.

By this time village communities were established throughout the Andean region and had developed strategies to exploit a variety of local resources. The coast provided exceptionally rich fisheries, while inland crops were cultivated using irrigation, with cotton particularly important. The lower slopes of the Andes were also cultivated, with erops such as potatoes at higher altitudes, while the llamas and alpacas of the high pastures provided meat and wool.

Apart from residential villages, often furnished with substantial cemeteries, early South Americans also built religious centres with monumental structures. By 1200 BC the Chavin cult, centred on the great religious monuments of Chavin de Huantar and marked by characteristic art, architecture and iconography, had united peoples along much of the Peruvian coast (pages 34–35).



✓ From about 6500 ac agriculture in South America included not only the cultivation of plants native to the local area but also crops from other regions. Maize was probably introduced from Mesoamerica: it appeared in Ecuadorian farming villages and in the Andean highlands around 5000 ac, then spread from 800 into the Amazon Basin, where it supported rapid population growth.



## FROM HUNTING TO FARMING: AUSTRALIA AND THE PACIFIC 10,000 BC-AD 1000



▲ Among the stones which the early Maori settlers of New Zealand became skilled in carving was jade, from which this pendant is made.

▼ The rapid spread of the Asian peoples who colonized the Pacific islands after about 1500 & is something of an enigma. Their motivation cannot have been solely an expanding population's need to find new territories to settle, since only small founding populations remained – well below the numbers that the islands could have supported. They carried with them all the plants and animals they required in order to establish orticultural communities, but marine resources also played an important role in their economies. The Pacific was one of the last regions on Earth to be colonized by people. Modern humans spread into Southeast Asia and from there crossed the sea to New Guinea and Australia (which formed a single landmass at that time) by about 60,000 BC. A few of the islands adjacent to New Guinea were also settled before 30,000 BC, but expansion into the rest of the Pacific only began around 1500 BC and was not completed until AD 1000 (map 1).

#### THE FIRST COLONIZATION OF AUSTRALIA

The early inhabitants of Australia were confined initially to the coast and inland river valleys, spreading to colonize the south by 40,000 BC (map 2). They gathered a variety of wild resources and hunted the local fauna, which at that time included a number of large species such as a giant kangaroo, *Procoptodon*. Between 25,000 and 15,000 these huge creatures became extinct: humans may have been partly to blame, although increasing aridity was probably also responsible. By 23,000 BC ground-stone tools were being made – the earliest known in the world – and by 13,000 BC people had learnt to process the toxic but highly nutritious cycad nuts to remove their poison. The harsh desert interior of Australia was colonized by groups who adapted their lifestyle to cope with this challenging environment.

By 3000 BC further major changes had taken place. New tools were now in use, including the boomerang (invented by 8000 BC) and small, fine stone tools suited to a variety of tasks, of which wood-working was of prime importance. The dingo, a semi-wild dog, had been introduced into Australia, perhaps brought in by a new wave of immigrants from Southeast Asia. Dingoes outcompeted the native predators such as the thylacine (Tasmanian tiger), a carnivorous marsupial which became extinct.

Although they never adopted farming Australia's aborigines exercised considerable control over the wild resources at their disposal, clearing the bush by firesetting in order to encourage new growth and attract or drive game, and replanting certain preferred plant species. New Guinea's first inhabitants were also hunters and gatherers, but by 7000 BC some communities here had begun cultivating local plants like sugar cane, yam, taro and banana, and keeping pigs (map 1). At Kuk, in the highlands, there is evidence at this early date for a network of drainage channels to allow erops to be grown in swampland.

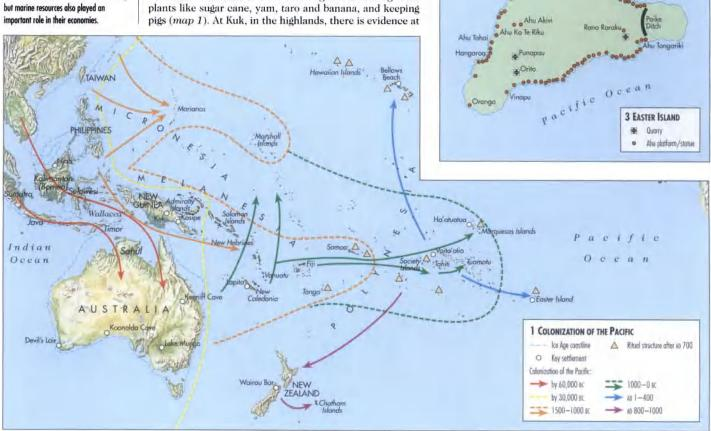
#### MIGRATION AFTER 1500 BC

Farming communities were also developing in East and Southeast Asia; around 1500 BC a new wave of colonists began to spread out from this area, moving from the mainland into Taiwan and the Philippines, then into the islands of Southeast Asia and from here into the Pacific. By 1000 BC they had reached the Marianas in the north and, much further afield, Tonga and Samoa in Polynesia to the east. The movement of these people can be traced from the distribution of their distinctive pottery, known as Lapita ware, a red-slipped ware decorated with elaborate stamped designs. They also used obsidian (volcanic glass) and shell for making tools, and brought with them a range of Southeast Asian domestic animals, including dogs and chickens.

By this time the colonists had become skilled navigators, sailing in double canoes or outriggers large enough to accommodate livestock as well as people, and capable of tacking into the wind. The uniformity of their artefacts shows that contacts were maintained throughout the area, with return as well as outward journeys. The Polynesians used the stars, ocean currents, winds and other natural phenomena as navigational guides, and they made ocean charts of palm sticks with the islands marked by cowrie shells.

▼ The inhabitants of the eastern Polynesian islands erected stone platforms and courts with stone monoliths. These were shrines (marae) which were used for prayer and for human and animol sacrifice to the gods, as were the unique stone monuments – huge stone platforms (ahu) and colossal stone heads (moai) – of Easter Island. No Easter Island statues were erected after AD 1600 and by 1863 all existing ones had been deliberately toppled (to be re-erected from the 1950s), a development that reflects social upheaval related to deforestation and consequent pressure on resources.

Viu Te Pita Kura





 The complex social and cultural life of Australia's Aboriginal inhabitants is reflected in painted and engraved art (which appeared almost as early as the first settlement of Australia), in burials with an array of grave goods, in a variety of ritual sites, and in the Aborigines' rich oral traditions. Links between communities based on kinship were enhanced by longdistance trade: commodities such as coastal shells were taken into the interior while roughed-out stone axes from quarries in the interior moved in the opposite direction.

▼ The culture of the early Maari settlers in New Zealand differed from that of other Polynesians in the emphasis it placed on long-distance trade. Among the items traded were various types of stone used for making tools and weapons, including greenstone for wardubs and amulets, and materials such as obsidian (volcanic glass), argillite (white clay rock) and shells.

Bay of Island

Mount Came

#### THE COLONIZATION OF EASTERN POLYNESIA

This wave of colonization came to a standstill around 1000 BC in western Polynesia. Groups from the colonized regions spread north and east to complete the settlement of Micronesia from that time, but it was not until about 200 BC that a new surge of eastward colonization took place, establishing populations on the more scattered islands of eastern Polynesia, including the Society Islands, Tahiti and the Marquesas. These people evolved a distinctive culture which differed from that developed by groups in the areas already settled – areas that were still open to influence from Southeast Asia. By now the Polynesians had almost entirely abandoned pottery: eastern Polynesians began making distinctive new types of stone adze, shell fish-hooks and jewellery. They also built stone religious monuments.

The best known and most striking of these were the Easter Island statues. Easter Island and Hawaii were settled in a further colonizing movement by around AD 400. Nearly 2,000 kilometres (1,250 miles) from Piteairn, its nearest neighbour, Easter Island was probably never revisited after its initial settlement. The resulting isolation allowed its people to develop a unique form of general Polynesian culture, notable for its mysterious stone heads (*map 3*).

#### NEW ZEALAND'S FIRST SETTLERS

Between AD 800 and 1000 a final wave of Polynesian voyagers colonized New Zealand (map 4) and the Chatham Islands to the east. Here new challenges and opportunities awaited them.

New Zealand is unique in the Pacific in enjoying a temperate climate; most of the tropical plants cultivated by Polynesians elsewhere in the Pacific could not grow here, although sweet potatoes (introduced into Polynesia from South America) flourished. In compensation there were rich marine resources and a wide range of edible plants indigenous to the islands – of which one, the root of the bracket fern, became an important cultivated plant on North Island.

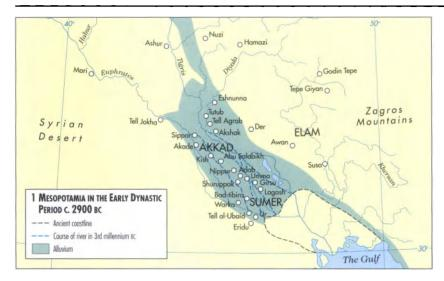
There was also a large population of huge flightless birds (moa), which had evolved in great diversity due to the absence of mammals and predators. Reverting to their distantly ancestral hunter-gatherer way of life, the new settlers (early Maori) hunted these birds to extinction within 500 years, aided by the dogs and rats they had introduced. The native flora also became depleted. As South Island was unsuited to agriculture its population declined, and on North Island increased reliance on horticulture went hand in hand with growing warfare between the communities, accompanied by the building of fortified settlements, trophy head-hunting and cannibalism.



South

0

# THE FIRST CIVILIZATIONS: MESOPOTAMIA AND THE INDUS REGION 4000–1800 BC



▲ The unstable physical environment of Mesopotamia caused many radical changes in the pattern of settlement. Sediments from the Tigris and Euphrates filled in the head of the Gulf, isolating ancient ports. Moreover, the courses of the rivers also changed, taking precious river water away from settlements. Since rainfall was inadequate to sustain crops, these settlements were usually soon abandoned.

Early Mesopotamian cities varied in size and importance, from 10-hectare (25-acre) Abu Salabikh to Warka (Uruk), which covered over 400 hectares (1,000 acres) and had a population of 40-50,000 people. Warka's 9-kilometre (6-mile) city wall enclosed temples, palaces and houses, sometimes grouped into specialized craft quarters, as well as open spaces for gardens, burials and waste disposal. Indus cities, by contrast, generally comprised a large planned residential area and a raised citadel with public buildings and, probably, accommodation for the rulers. In the largest, Mohenjo-daro, the lower town contained both spacious private houses and industrial areas hosting the full range of Indus crafts.

#### **2 URBAN DEVELOPMENT**

gricultural communities had emerged in many parts of the world by the 4th millennium BC. In some areas high productivity supported high population densities and the emergence of cities, necessitating more complex social organization and giving rise to more elaborate public architecture. These developments encouraged trade in essential and luxury goods as well as craft and other occupational specialization. Such "civilized" communities appeared first in Mesopotamia, around 4000 BC.

#### Mesopotamia

By 4500 BC the advent of irrigation agriculture had enabled the settlement of the dry southern Mesopotamian alluvium (map 1). A social world comprising groups of agriculturalist kinsfolk living in hamlets, villages or towns evolved, to be transformed around 600 years later into one of specialists living in complex and hierarchical social arrangements in an urban milieu. Religion played an important part in this process: while religious structures are recognizable in the earlier archaeological record, palaces and other large secular buildings appear only later in the 4th millennium. Religious complexes became larger and increasingly elaborate throughout the period.

A number of urban centres emerged, of which one in particular stands out – ancient Warka (map 2A), also called Uruk. The city had at least two very large religious precincts – Eanna and Kullaba. In the Eanna Precinct the earliest written records, dating from around 3100 BC, have been found: tablets of clay or gypsum inscribed with ideographic characters. These first texts were economic in nature, comprising lists and amounts of goods and payments. By 2900 BC there were also other important urban centres in southern Mesopotamia – city-states ruled by individual kings who negotiated shifting economic and political alliances among themselves and with polities outside Mesopotamia. The wealth and power of the Early Dynastic rulers can be seen in the elaborate burials in the Royal Cemetery of Ur, some including human sacrifices as well as objects of gold, silver and lapis lazuli.

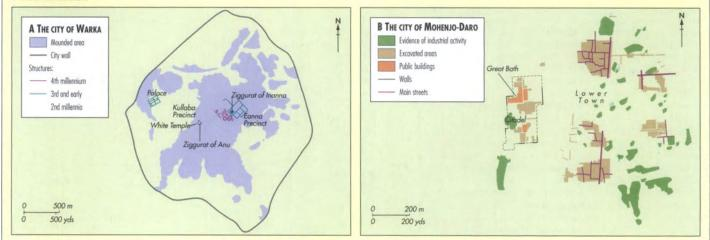
#### SUMER AND AKKAD

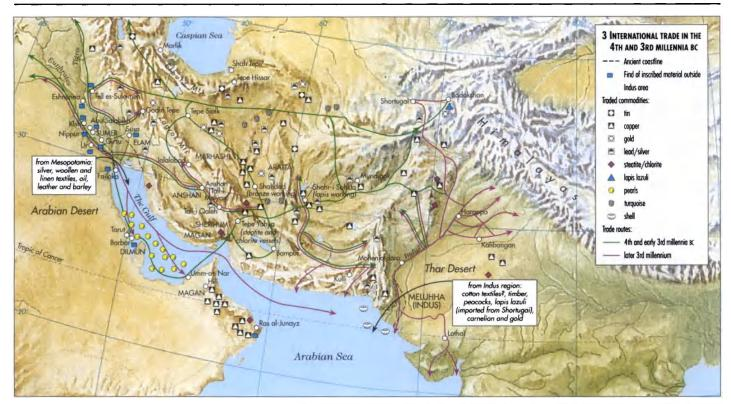
From the fragmented historical record of this period it is apparent that the region was becoming divided between the lands of Akkad (from Abu Salabikh to the edge of the northern Mesopotamian plains) and of Sumer (from Nippur south to Eridu). Sumer and Akkad were not political entities but regions whose people spoke two different languages while sharing a common material culture. Around 2350 BC Sargon I, a charismatic and powerful Akkadian ruler, subjugated all Sumer and Akkad, also conquering lands to the northwest as far as Turkey and the Mediterranean, and to the east as far as Susa. His was perhaps the first empire to outlast the life of its founder, but by 2200 BC it had collapsed and was followed by a period of Sumerian revival.

At the close of the 3rd millennium BC Ur, long an important Sumerian city, came to dominate the region. The Third Dynasty of Ur ruled the cities of Sumer and Akkad and east beyond the Zagros Mountains, establishing a system of governors and tax collectors that formed the skeleton for the complex bureaucracy needed to control a large population. However, this last Sumerian flowering had lasted only 120 years when Ur was sacked in 2004 BC by the Elamites.

#### **INTERNATIONAL TRADE**

The literate Sumerians provide an invaluable source of information on contemporary cultures, from whom they obtained essential raw materials such as metals, wood and minerals, and luxuries including lapis lazuli. The most distant of their direct trading partners was the Indus region, known to them as Meluhha, the source of ivory, carnelian beads and gold; closer lay Magan, a major source of copper, and Dilmun (Bahrain), long known to the Sumerians as the source of "sweet water" and "fish-eyes" (pearls) (map 3). Dilmun acted as an entrepot in this trade, but there were also Meluhhan merchants resident in some Sumerian cities. Sumer exported textiles, oil and barley to its trading partners, but the Indus people were probably most interested in receiving silver obtained by Sumer from further west. It is likely that Magan was an intermediary for trade along the Arabian coast with Africa, the source of several types of millet introduced into India at this time. The Indus people also had writing, but the surviving texts - brief inscriptions on seals and copper tablets - have yet to be deciphered, and probably contain little beyond names and titles





▲ In the 4th and early 3rd millennia & Sumerians traded with towns across the Iranian Plateau. By the later 3rd millennium BC, however, they were trading directly with the Indus region by sea, and trade in lapis lazuli had become an Indus monopoly. Indus settlements in what is now desert point to a time when a network of rivers flowed parallel to the Indus, augmenting the area available for agriculture. The area at the mouth of these rivers was important in both local and international trade.

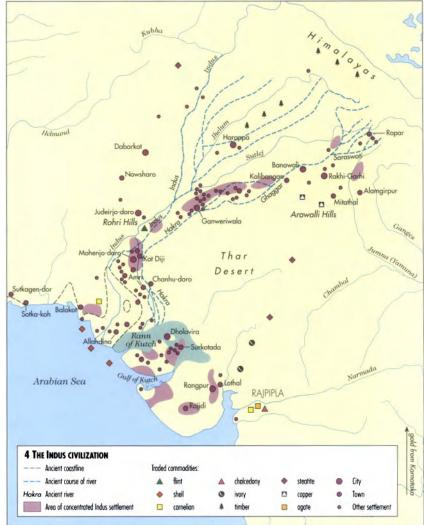
#### THE INDUS REGION

In the Indus region, colonized by farmers in the later 4th millennium BC, many settlements were replaced by planned towns and cities around 2600 BC (map 4). Within their overall similarity of plan there was considerable local variation, particularly in the layout of the citadel, probably reflecting heterogeneity in religious and cultural practices. For example, the citadel at Mohenjo-daro was dominated by a Great Bath, suggesting ritual bathing, important in later Indian religion (map 2B). In contrast, those of Kalibangan and Lothal had pits where sacrificial material was burnt.


Despite some regional variation, uniformity was a keynote of the Indus civilization. Throughout the Indus realms high-quality goods such as pottery, flint blades and copper objects, shell and stone beads and bangles, and steatite seals were manufactured from the best materials available, such as flint from the Rohri Hills. Although the Indus people owed much of their prosperity to the rich agricultural potential of their river valleys, a significant proportion of the population were mobile pastoralists, their flocks and herds grazing in the adjacent forests and grassy uplands; it is probable they acted as carriers in the internal trade networks that ensured the distribution of goods.

Outside the heartland of the civilization, mobile huntergatherers provided the means by which the Indus people obtained goods and materials (such as ivory, carnelian and gold) from other regions of the subcontinent, in exchange for cultivated grain, domestic animals and manufactured goods such as copper fish-hooks. The fishers of the Arawalli Hills also participated in this network, trading their locally mined copper.

Around 1800 BC the Indus civilization went into decline. A probable cause was the drying up of some of the rivers, but other factors may have included disease, changes in agricultural practices, and perhaps the depredations of Indo-Aryan nomads on the Indus periphery.



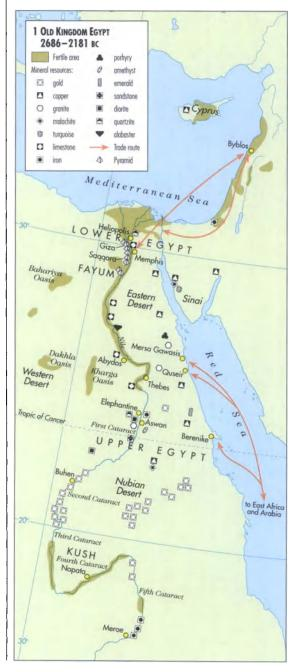
# THE FIRST CIVILIZATIONS: EGYPT 3500–2180 bc AND CHINA 1700–1050 bc



▲ Ancient Egypt became the world's first large, centrally ruled state. It was headed by a divine king (pharaoh) who was known as the son of Ra, the sun god. According to some experts, pyramids represented the staircase along which the pharaoh would return to the heavens after his death. The most famous pyramids are those at Giza, angled at a perfect 52°. Close by is Khafre's Sphinx, 73 metres (240 feet) in length and carved from a limestone outrop. Originally it was plastered and brightly painted, the bearded face wearing a spectacular headdress sporting a cobra motif.

➤ "Gift of the Nile" was the name given by the Greek historian Herodotus (c.. 485-425 ac) to the country where Ancient Egyptian civilization flourished without rival for over 2,000 years. While the Nile Valley provided fertile soils, the surrounding deserts yielded the precious metals and building stone used in ambitious artistic and architectural endeavours such as the pyramids. These won such acclaim in Ancient Greece that they became known as one of the "Seven Wonders of the World". The first civilizations emerged in areas where high agricultural productivity was possible, supporting dense populations. In the Old World they appeared along the rivers in Mesopotamia, northern India, Egypt and northern China. Craft specialization developed, trade flourished, writing began and rulers were often given elaborate burials. However, each civilization also had unique features rooted in its own cultural background and environment.

Life in Ancient Egypt evolved around the Nile, which provided a regular water supply and fertile soils and thus, by contrast with the surrounding desert regions, made agricultural production possible. Navigation on the river was easy, as boats could travel northwards with the current or sail southwards on the northerly winds. From the 5th millennium BC farming communities along the Nile gradually began to merge into a cultural, political and economic unit. This process of unification was encouraged by trading contacts and the need to control the floodwaters of the Nile. To reap the benefits of the yearly inundation of the river, communities had to work together to build dams, flood basins and irrigation channels over large areas. In around 3000 BC this co-operation resulted



in the establishment of a single kingdom and the First Dynasty: according to tradition, in 3100 BC King Menes united the delta region (Lower Egypt) and the river valley (Upper Egypt) and founded a capital at Memphis.

#### THE EARLY DYNASTIC AND OLD KINGDOM PERIODS

The period of the first Egyptian dynasties was one of great cultural and economic significance, when hieroglyphic script was developed and administrative centres established. During the succeeding period of the Old Kingdom (2686-2181 BC), Egyptian culture flourished and the great pyramids were built as spectacular royal tombs (map 1). The first was the step pyramid constructed for Pharaoh (or King) Djoser (2667-2648 BC) at Saqqara: over 60 metres (200 feet) high, it was the largest stone building of its time. The first true pyramids, with sloping sides, were constructed at Giza, and the largest, built for Pharaoh Khufu (2589–2566 BC), reached a height of nearly 150 metres (500 feet). Eventually the rule of the Old Kingdom dynasties collapsed, possibly because of the expanding power of the provincial governors, or perhaps because scarce rainfall led to famine and unrest. Central government would be restored with new dynasties during the Middle Kingdom (2055-1650 BC) and the New Kingdom (1550-1069 BC) periods (pages 36-37).

#### THE GROWTH OF EGYPTIAN TRADE

In search of building materials, gold and luxury items, the pharaohs established a wide trade network. During the Old Kingdom period links were forged with many areas of West Asia, including Byblos on the Lebanese coast, predominantly in a search for timber, and expeditions were sent to mine turquoise, copper and malachite in the Sinai Desert. The Eastern Desert yielded copper and stone and gave access to the harbours on the Red Sea, from where trade with East Africa and Arabia was conducted. While these trading missions were mainly peaceful, the area to the south of the First Cataract along the Nile became a prime target for expansion. This land, called Nubia or Kush, offered large quantities of gold as well as connections with the African hinterland, which was an important source of spices, ebony, ivory and other luxury goods. During the Old Kingdom period, a mining settlement was established at Buhen - the first step in a process of southward expansion which would peak in the 15th century BC.

Arts and crafts flourished in Ancient Egypt, particularly in the service of religion and in providing for the dead. Religion also played a major role in northern China, where ancestors were given the greatest respect and were consulted by divination using oracle bones prior to important events such as hunting trips, childbirth and military campaigns.

#### THE RISE OF THE SHANG CIVILIZATION

Around 1700 BC the Shang civilization emerged as a powerful new state in the northern plains of China. It is known from later historical sources, from magnificent archaeological remains of cities and great tombs, and from written inscriptions carved on oracle bones and cast on splendid ritual bronze vessels. Bronze-working was important to Shang culture and to many other peoples in China, and several different traditions can be recognized (map 2). However, it is the use of writing that sets the Shang civilization apart: although ideographic pictograms were used as potters' marks as early as the 3rd millennium BC, the Shang inscriptions provide the first evidence of the development of a literate civilization in China.

During the latter half of the 2nd millennium BC the Shang dynasty conquered and controlled large parts of northern China (*map 3*). The first Shang king, Tang, achieved dominance by defeating 11 other peoples and then winning over 36 more by his fair rule and moral leadership.

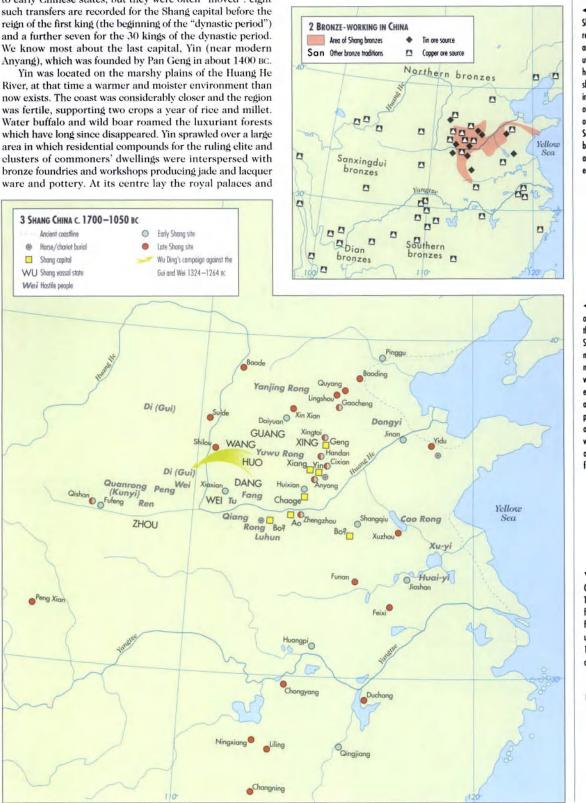
Shang rule reached its greatest extent under Wu Ding, one of Tang's successors, who was renowned for his wisdom and led a series of successful military campaigns. Wu Ding was supported in his campaigns by his consort Fu Hao, who herself led armies into battle against the hostile Fang people. The secret of Shang military success was the use of war chariots, which were so prized that they were sometimes included in burials. Fu Hao's sumptuous tomb is the richest known Shang burial, containing over 400 bronze treasures, 2,000 cowrie shells and more than 500 jade artefacts. Most of the other great tombs, however, were looted in antiquity.

#### **ROYAL CHINESE CITIES**

Walled towns or cities ruled by royal lineages were central to early Chinese states, but they were often "moved": eight such transfers are recorded for the Shang capital before the reign of the first king (the beginning of the "dynastic period") and a further seven for the 30 kings of the dynastic period. We know most about the last capital, Yin (near modern

River, at that time a warmer and moister environment than now exists. The coast was considerably closer and the region was fertile, supporting two crops a year of rice and millet. Water buffalo and wild boar roamed the luxuriant forests which have long since disappeared. Yin sprawled over a large area in which residential compounds for the ruling elite and clusters of commoners' dwellings were interspersed with bronze foundries and workshops producing jade and lacquer ware and pottery. At its centre lay the royal palaces and ancestor temples set atop platforms of pounded earth, and a royal cemetery where kings lay in magnificent shaft graves.

We know little about the later Shang rulers, except for the debaucheries of the last king, the tyrannical Chou. Such were Chou's excesses and tortures that the Shang people welcomed his defeat at the hands of the Zhou in the Battle of Chaoge, traditionally dated 1122 BC but probably closer to 1050 BC. The Zhou were to become China's longest-ruling dynasty, governing the region until 256 BC (pages 48-49).



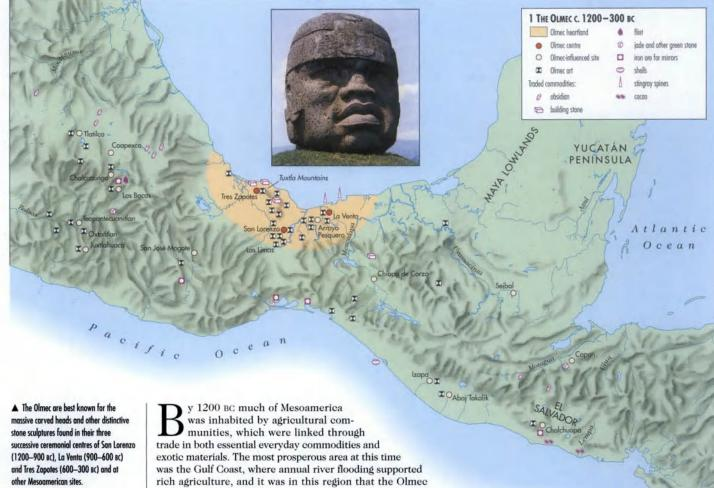
The immediate predecessors of the Shang began working in bronze - a craft reaching great heights under both the Shang and their neighbours. Cast bronze vessels, used to serve food and drink in ceremonies honouring ancestors, followed the traditional shapes previously made in pottery, often intricately decorated and featuring the face of a monster known as taotie. The discovery of many fine bronzes at Sanxingdui in Sechuan proves the existence of excellent bronze-working traditions outside the Shang area. Working in bronze probably began earlier in Southeast Asia and south China

The Shang state was the most important of China's early states - and the only one that was literate. From the oracle bones the Shang employed to foretell the outcome of military campaigns, we know the names of many fang (alien states) with whom they were in conflict at various times. Defeated enemies were often sacrificed to gods or ancestors. Shang kings maintained a small personal bodyguard but could raise armies of up to 5,000 men from their provinces in wartime. These were mainly foot soldiers armed with halberds, supporting an elite force of chariotry.

Many bronze vessels produced in Shang Ching were decorated with animal motifs. The lid of this gong (lidded jar) is in the form of an imaginary animal combining features of birds and tigers. Gongs were used during the time of Fu Hao around 1200 BC, but were soon replaced by animal-shaped jars.



## CIVILIZATIONS IN MESOAMERICA 1200 BC-AD 700

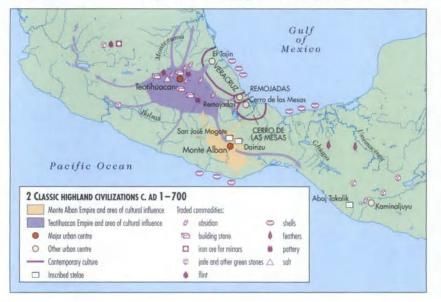


▼ Teotihuacan influenced and probably dominated much of the extensive area with which it traded, including the Maya city of Kaminaljuyu. It is unclear to what extent this dominance was achieved and maintained by military force: although Teotihuacan art rarely shows its people as warriors, this is how they appear in the art of their powerful neighbours, the Maya and Monte Alban

culture emerged (map 1). While some scholars believe that the Olmec dominated

Mesoamerica, controlling the settlements in which their distinctive artefacts have been found, others see the Olmec as the religious leaders of the time, with their successive ceremonial centres acting as places of pilgrimage. Another school of thought views the Olmec as the most visible and most easily identified of a number of contemporary regional cultures that were mutually influential.

Much that is characteristic of later Mesoamerican civilization is already evident in the Olmec culture. The dangerous animals (in particular the jaguar) and the natural



phenomena (such as rain) which feature prominently in Olmec art reappear in various guises in later religious art. The concern with the movements of sun, moon and stars that underlies much Mesoamerican religion is apparent in the astronomically aligned layout of the Olmec ceremonial centres, where the first temple pyramids and plazas, as well as caches of precious offerings to the gods, have been found. The characteristic colossal carved heads, which may be portraits of Olmec rulers, wear helmets for the ritual ballgame, a dangerous sport with religious significance that was part of most Mesoamerican cultures and often involved the sacrifice of members of the losing team.

Personal blood sacrifice, practised in later Mesoamerican religions, also appears to have been a feature of Olmec life, as stingray spines and other objects used to draw blood have been found at Olmec sites. These items were widely traded as were both jade, which had great ritual importance, and obsidian (volcanic rock glass), used to make exceptionally sharp tools but also fine ritual or status objects. The widespread distribution of these materials reflects not only their religious significance throughout Mesoamerica but also their role as indicators of status in communities where social hierarchies were beginning to emerge. Prestigious Olmec pottery and figurines (including the characteristic "were-jaguar" babies) served the same purpose.

#### THE TEOTIHUACAN AND MONTE ALBAN EMPIRES

By about 300 BC the Olmec had lost their pre-eminent position and other civilizations were developing in the highland zone, particularly the Teotihuacan Empire in the Basin of Mexico and the Monte Alban Empire of the Zapotec people in the Oaxaca Valley (map 2). This was the beginning of

what is known as the Classic Period, which lasted until around AD 900. Agricultural productivity now greatly increased in this region as irrigation techniques using wells and canals were developed to supplement rain-fed farming. Raised fields may also have been cultivated.

Like the Olmec, all these civilizations were heavily involved in trade. The city of Teotihuacan  $(map \ 3A)$ , founded before 300 BC, was well placed to control widespread trading networks. It contained over 600 workshops manufacturing goods for local use and for export - objects of obsidian (400 workshops), basalt (a building stone), shell and other materials, as well as distinctive pottery.

The city of Monte Alban was founded around 500 BC. Like Teotihuacan, it was the ceremonial and political centre of its state, but in contrast it was not the centre for regional craft production. Evidence shows that initially the Monte Alban state grew by military conquest, but by AD 300 its expansion had been checked by that of the Teotihuacan Empire, although the people of Monte Alban seem to have been on friendly terms with their neighbour.

Ballcourts and depictions of sacrificial victims at Monte Alban show the continuation in the highland zone of the religious practices of Olmec times. Also continued was the use of written symbols (glyphs) to record dates and related information. Concern with the movements of heavenly bodies and the related calendar had led to the development of glyphs by the Olmec; by 500 BC the people of the Oaxaca Valley were recording dates and names on their carved stone slabs (stelae). However, the only region where a complete writing system developed in the Classic Period was the Maya lowlands (map 4).

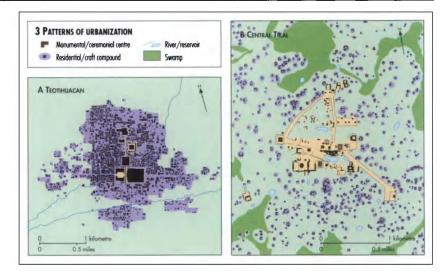
#### THE EARLY MAYA CIVILIZATION

The Maya writing system was extremely complex, with many variations in the form of individual glyphs and in the way in which a word could be expressed. It was also used to record an extremely elaborate calendric system, involving interlocking and independent cycles of time, including the 52-year repeating cycle used throughout Mesoamerica and the Maya Long Count, a cycle beginning in 3114 BC according to our present-day dating system. These depended both on a detailed knowledge of astronomical patterns and on sophisticated mathematics, including the concept of zero.

Although the Maya script is still not fully deciphered, scholars are now able to read many inscriptions on carved stelae, temple stairs and lintels and have pieced together the dynastic history of many of the Maya kingdoms. (Unlike the two highland empires, the Maya were not politically unified, although they were united culturally.) Maya inscriptions record the descent of each ruler from a founding ancestor, his performance of appropriate ritual activities on dates of significance in the astronomical religious calendar, and his victories over neighbouring rulers. Although wars of conquest did occur at this time - Uaxactun's takeover by Tikal (map 3B) in AD 378 is the prime example – the main motive for warfare was to capture high-ranking individuals to be used as sacrificial victims.

Blood sacrifice was of central importance in Maya and other Mesoamerican religions, based on the belief that human blood both nourished divine beings and opened a pathway through which humans could communicate with the spirit world. While personal sacrifices could be made by any member of Maya society, it was largely the responsibility of each king to ensure the well-being of his state through the provision of sacrificial victims and by letting his own blood. Members of the king's family were appointed as provincial governors of lesser centres within the kingdom, and they also acted in other official capacities including that of scribe.

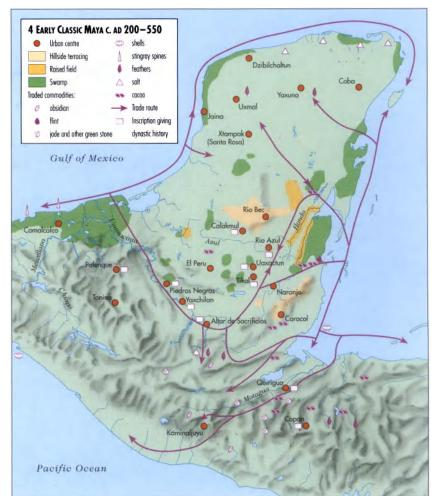
The 7th century saw the demise of Teotihuacan and Monte Alban and the rise of other highland states, while in the Maya region important changes had already occurred (pages 84-85). The pattern of existence that had emerged in Olmec times continued, however, as the template for the Mesoamerican way of life up to the time of the European conquest in the 16th century.



▲ The cities of Teotihuacan and Tikal highlight the contrasting patterns of life in the highland and lowland civilizations. Tikal, in the Maya lowlands, covered more than 120 square kilometres (47 square miles) with an estimated population of

50,000, while Teotihuacan in the highlands housed two to four times as many people in a sixth of the area. House compounds in Mava cities were interspersed with doorstep aardens and raised fields in swamp areas. and a great variety of crops were grown in

both. By contrast the agricultural lands supporting Teotihuacan lay outside the city, in the Basin of Mexico. Highland and lowland cities alike, bowever, focused on a ceremonial centre containing temples and the residences and burial places of the elite.

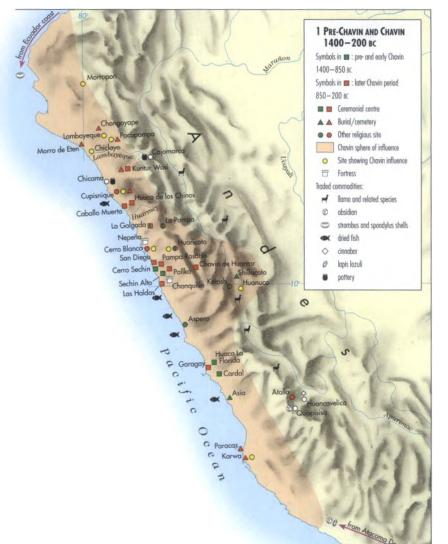


A Recent discoveries have shown that the Mava employed intensive farmina techniques, including hillside terracing to counteract erosion, and canals dug along rivers and in baios (seasonal swamps) for

drainage, water storage and probably fishfarming and communications. Highly productive raised fields were constructed between arids of canals - although the known extent of these fields is likely to

represent only a fraction of what once existed. As in other Mesoamerican civilizations, trade played an important role in Mava life, providing materials for daily living, religious rituals and status symbols.

# CULTURES IN SOUTH AMERICA 1400 bc-ad 1000



▲ Spondylus and strombus shells, widely regarded as food for the gods, featured prominently in Chavin and later Andean art. Imported from the coast of Ecuador they were an important commodity in the exchange networks that ensured the distribution of foodstuffs and other raw materials (such as obsidian, or volcanic glass) and manufactured goods (notably pottery and textiles) between the different regions of the Andean zone during the Chavin period. Chavin de Huantar probably owed its pre-eminent position to its location at the centre of trade routes running both north-south and east-west. In some areas roads were built to facilitate trade and communications, and these networks (and the commodities they carried) changed little in later periods.

y the late 2nd millennium BC a patchwork of interrelated farming settlements existed throughout the DAndean region, from coasts and lowland valleys to high pastures. In addition to residential villages, the Andean people were constructing religious centres which took various forms (map 1). Those in coastal regions were characteristically built in the shape of a U, with terraced mounds laid out along three sides of a rectangular plaza, and a pyramid often stood on the central mound. Some of these temple complexes - notably Cerro Sechin, where graphic carvings of victims survive - give evidence of human sacrifice as a part of the rites performed. Thus they foreshadow the practices of later Andean cultures, which included a widespread trophy head cult (for example among the Nazca) and warfare to obtain captives for sacrifice (particularly evident among the Moche).

#### Chavin de Huantar

Around 850 BC a similar U-shaped ceremonial centre was constructed in the mountains at Chavin de Huantar. Housing the shrine of an oracular fanged deity set within labyrinthine passages, Chavin de Huantar became a place of pilgrimage, the centre of a cult that was widespread in its influence, as demonstrated by the distribution of artefacts in the characteristic Chavin style. Carvings decorating the temple mounds focused on religious themes, as did designs on pottery, jewellery and other objects. Chief among these was the Chavin deity, which continued to be worshipped down the ages in various forms, such as the Staff God of Tiwanaku. Other supernatural creatures included jaguars, caymans and composite beasts; shamans were also depicted and they were believed to be able to transform themselves into exotic birds and animals.

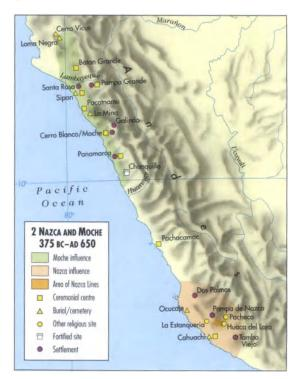
Traded objects, such as goldwork, were included as grave goods in the elaborate burials of the Chavin elite. These burials were often placed in shaft tombs within the platforms of the Chavin ceremonial centres, another practice that endured down the ages – for example in the magnificent burials found in the few unlooted Moche *huacas* (sacred pyramids) such as that at Sipan.

#### THE PARACAS AND NAZCA CULTURES

The distinctive Paracas culture emerged in Chavin times, around 600 BC. Their craftsmanship survived in an extensive cemetery (map 1) containing numerous mummies of elite individuals wrapped in beautifully embroidered cotton textiles and accompanied by fine pottery, goldwork and other offerings. By around 375 BC the Paracas culture had developed into the Nazca culture (maps 2 and 4B), also renowned for its textiles and fine polychrome pottery. Some vessels were designed in the form of trophy heads, and real heads – pierced for suspension on a rope – have been recovered from Nazca cemeteries, in particular that at the chief Nazca ceremonial centre of Cahuachi.

Unlike Chavin de Huantar and the ceremonial centres of other Andean civilizations, Cahuachi seems not to have functioned as a town, though it was probably a place occupied briefly by thousands of pilgrims during religious ceremonies and festivals. In its neighbourhood are the enigmatic Nazca Lines, designs on a gigantic scale which were created by removing stones to expose the light desert soil beneath and depict animals, birds and geometric shapes familiar from the Nazca pottery. Their form can only be appreciated from the air, so they are thought to have been intended for the gods to view and to have been used in the performance of religious activities.

▼ The Moche culture was centred on the site of Moche, in northwest Peru. Its adobe pyramids, among the largest in the New World, contained temples and rich tombs later desecrated by other Andean peoples and the Spanish. Through time, the Moche spread to most of the northern coast of Peru, from the Huarmey Valley in the south, and, in the latest phase, to the Lambayeque Valley in the north. Further south, the Nazca culture is well represented by large cemeteries and substantial religious structures of mudbrick. The culture is best known, however, for the Nazca Lines.



**3 TIWANAKU AND HUARI** 

Tiwanaku state

Ceremonial centre

Other religious site

Site of uncertain type

AD 400-1000

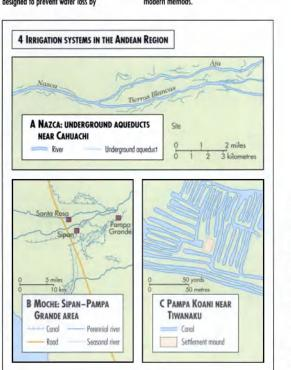
Huari Empire

0

Settlement

0

✓ Irrigation played an important role in South American agriculture, and water control was well developed during the Chavin period (1200–200 sc), when a series of canals was skilfully used to provide awe-inspiring sound effects in the great ceremonial centre of Chavin de Huantar. Later civilizations in the Andean region employed a variety of different techniques appropriate to local conditions. The Mache supplemented perennial and seasonal watercourses by creating a network of canals (B). To the south, in the Nazca region, underground aqueducts designed to prevent water loss by evaporation (A) were probably constructed after AD 600 when the region fell to the Huari, who also built sophisticated hillside irrigation terraces. The Tiwanaku state undertook a largescale programme of swamp drainage and canal construction in the Pompa Koani region of Lake Titicaca to establish a complex network of fertile raised fields (C). Some of these irrigation systems (such as the Nazca underground aqueducts) have survived into modern times; others have recently been revived and are proving far more successful than modern methods.




#### THE MOCHE CULTURE

Partially contemporary with the Nazca culture, which flourished until around AD 600, was the Moche culture of c. AD 1–650, maps 2 and 4B). Their ceramics, painted with exceptionally fine calligraphy, reveal a ceremonial life focused on mountain worship, royal mortuary cults, warfare and the dismemberment of captives. The recent discovery of an unlooted pyramid (huaca) at Sipan, containing the burials of two Moche lords, has given us a vivid picture of Moche burial practices. Accompanied by a number of sacrificed men, women and dogs, these lords were lavishly robed in garments decorated with gold and silver, copper and feathers; they were provided with rich grave goods in the same materials, along with spondylus and strombus shells.

Details of these burials are familiar from decoration on the painted or moulded pottery. Moche ceramics also included some of the first (and only) portrait effigies in the Americas, all cast from moulds and often into the stirruphandled vessels common to Peru. Although heavy in religious imagery, these ceramics are unusually narrative for South American art, leading some scholars to postulate influence from other areas such as Mesoamerica.

#### THE CITIES OF HUARI AND TIWANAKU

Around AD 650 the Moche culture was eclipsed by new art styles emanating from Huari, near Ayacucho in the southern highlands of Peru (*map 3*). More distant still lay a city of comparable complexity, Tiwanaku, near Lake Titicaca. Although both cities had emerged c. 400, the connection



between them remains enigmatic. Most archaeologists believe that they were not so much dual capitals of one empire (an older theory) as antagonistic polities, one – Huari – oriented to the north, the other – Tiwanaku – to the high timberless plains known as the *altiplano*.

acific

While recent political instability in the region of Huari has made it difficult to study, Tiwanaku has been intensively investigated, unveiling elaborate raised fields ( $map \ 4C$ ). Whether the fields around Lake Titicaca were systematically organized and harvested by the Tiwanaku state continues to be controversial. Field research in the Moquegua Valley indicates late Tiwanaku expansion into a number of enclaves, with maize in particular being cultivated. Also subject to Huari influence, this valley was important as the source of many prized materials which included lapis lazuli, turquoise, obsidian (volcanic glass) and copper.



 The Nazca pottery vessel (*left*) depicting a seated warrior holding a trophy head is representative of the cult of trophy heads which was widespread in South America. The container with a funerary effigy (*right*) is characteristic of the Chavin style.

# THE MEDITERRANEAN AND THE GULF REGION 2000–1000 BC



▲ Nefertiti – the subject of this bust carved by the royal sculptor Thutmose – was the powerful wife of the heretical pharaoh Akhenaten (r. 1352–36 sc). Ascending the throne as Amenhotep IV, the king changed his name when he introduced the monotheistic worship of Aten, the sun god. He founded a new captiol, Akhetaten (modern Amarna), but this, like his religion, was abandoned after his death.

▼ During the New Kingdom period a flow of goods such as gold, timber and ivory from Egypt reached Phoenicia, Cyprus, Crete and, further afield, the interiors of the Near East. In return Asiatic products such as copper and tin - and, before 1450, pottery from Crete - were imported into Egypt. While the Egyptian and Hittite empires played key roles in the extensive Mediterranean trade networks of the 2nd millennium BC, behind the coast there were other powerful states - those of the Assyrians, Babylonians (the Kassite kingdom), Hurrians (the kingdom of Mitanni) and Elamites. Much of their nic power derived from control of important overland routes - as well as those in the Gulf.

The eastern Mediterranean became extremely affluent during the Bronze Age. This prosperity was largely based on a booming international trade in which the Egyptians and later the Hittites played key roles (map 1). During the period of the Middle Kingdom (2055–1650 BC), Egypt experienced stability under a central government led by dynasties from Thebes. Dominion over Nubia, which had been lost during the political disintegration of the First Intermediate Period (2181–2055 BC), was restored, guaranteeing access to products from the African heartland. Royal missions were sent to re-establish diplomatic contacts with Syria and Palestine, a move that further encouraged trade in the eastern Mediterranean.

#### THE MINOAN AND MYCENAEAN CIVILIZATIONS

From approximately 2000 BC the Minoan eivilization flourished on the island of Crete, centred around palaces such as Knossos, Phaistos and Mallia, and the island developed its own script. Initially pietographs resembling the Hittite signary and Egyptian hieroglyphs were used, but around 1700 BC a linear script was invented, the so-called "Linear A".

Around 1450 BC most Minoan palaces were destroyed by fire. This was once considered to be linked to the massive volcanic eruption on the nearby island of Thíra (Santorini), but the eruption is now thought to have taken place around 1628 BC. One possibility is that the destruction was due to occupation by mainland Greeks, the so-called Mycenaeans, who extended the already far-flung trading networks of the Minoans and adapted the Minoan script to suit their language, an early form of Greek. This "Linear B" script can be read, unlike the still undeciphered Linear A. Tablets written in this new script were found on the mainland and on Crete. While the Mycenaean culture showed great affinity with that of Minoan Crete, it also displayed a far more warlike character: Mycenaean palaces were reinforced with enormous fortifications and the theme of warfare dominated their wall paintings.

#### KINGDOMS AND CITY-STATES OF MESOPOTAMIA

The mighty states of the Assyrians, Babylonians, Hurrians and Elamites flourished by controlling hinterland connections (map 1). In southern Mesopotamia (Babylonia) foreign trade was increasingly in the hands of private individuals, in contrast to earlier periods when trade was controlled by temples or the government. Luxury items such as gold, lapis lazuli, ivory and pearls were exchanged for Mesopotamian textiles, sesame oil and resin.

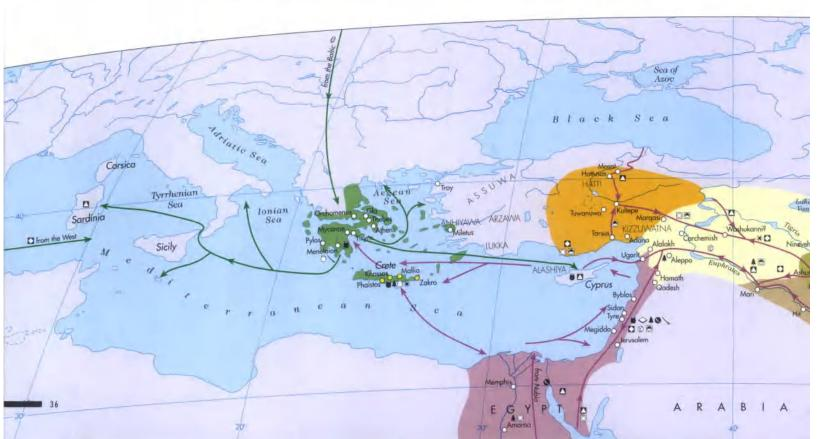
At the beginning of the 2nd millennium there was a struggle for ascendancy and control among the southern cities, in which Isin and Larsa were early players. Later the city of Babylon under King Hammurabi (r. 1792–50 BC) conquered most of the cities of southern Mesopotamia and up the Euphrates to Mari. Although this empire was relatively shortlived, it transformed southern Mesopotamia into a single state. Hammurabi is most famous for his Law Code which, although not the earliest known in Mesopotamia, is the first for which we have the complete text.

While these changes were occurring in the south, in northern Mesopotamia the inhabitants of the core Assyrian eity of Ashur were creating trading networks with cities in Anatolia up to 800 kilometres (500 miles) away, where they established trading outposts to exchange Assyrian textiles and "annakum" (probably tin) for silver and gold.

#### HITTITE EXPANSION AND CONTRACTION

To the north and east of Mesopotamia there were, by the mid-2nd millennium BC, numerous small Hurrian (sometimes called Mitannian) principalities, while the Hittites controlled much of Anatolia. Texts written in the wedgeshaped characters of the cuneiform script tell us there were other kingdoms in Anatolia such as Arzawa, Assuwa, Ahhiyawa and Lukka, but their exact location is uncertain.

In 1595 BC the Hittites under King Mursili defeated Babylon. Soon afterwards, however, the Hittites were beset by internal dissension and revolts, and lost much of their extended territory until they were left controlling only central Anatolia. For about a century very little is known about events in Mesopotamia and Anatolia. In 1480 BC the Hurrian kingdoms were united by King Parrattarna as the kingdom of Mitanni, and by 1415 BC the Kassites, a people who had been slowly moving into Babylonia, had established dominance in the area. The Hittites once again controlled much of the Anatolian plateau and were heavily involved in Mediterranean trade, receiving commodities such as copper, gold and grain as tribute from the cities under their influence or control. At the same time they were spreading southwards into the Levant, an area where the Egyptians under the New Kingdom dynasties were also expanding.



#### NEW KINGDOM EGYPT

Egyptian unity had once again been destroyed when the Hyksos, an Asiatic tribe, seized part of the country around 1650 BC. Their rule lasted for about 100 years until Ahmose (r. 1550–25 BC) drove them out and established the New Kingdom (1550–1069 BC), a period of great cultural flowering (map 2). This was also the time of the greatest Egyptian expansion, predominantly geared towards securing resources from Nubia and West Asia. Thutmose I (r. 1504–1492 BC) campaigned as far as the Euphrates River, and Thutmose III (r. 1479–25 BC) reclaimed Syria, thus extending the empire to Carchemish. He also established Egyptian control over Nubia up to the Fourth Cataract.

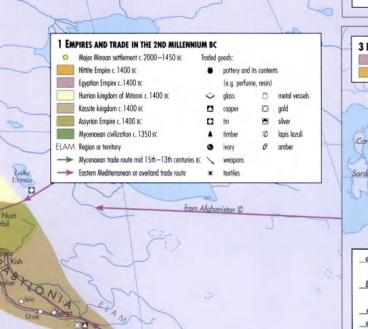
Egyptian domination over Palestine and Syria once again lapsed until Sety I (r. 1294–79 BC) recovered Palestine. He initiated a period of fierce competition with the Hittites for control of the Levant, which came to a head at the Battle of Qadesh in 1275 BC. Although the Egyptians claimed victory the Hittites probably gained the upper hand, as the area around and south of Damascus came under Hittite influence.

Soon after this battle the resurgent Assyrians under King Adad-nirari I (r. 1305–1274  $_{\rm BC}$ ) captured the Mitannian capital of Washukanni (whose location is still unknown) and, with the collapse of the Mitanni kingdom, established themselves as a power equal to Egypt. In response the Hittites formed a pact of non-aggression with the Egyptians that led to a period of stability in the region.

#### THE "SEA PEOPLES"

Early in the 12th century BC large movements of peoples around the eastern Mediterranean coincided with the social and economic collapse of many of the Late Bronze Age kingdoms (*map 3*). A wave of destruction was wrought by tribes known collectively as the "Sea Peoples": cities on the Syrian coast and Cyprus were sacked, along with Hittite settlements and Mycenaean palaces, and the Hittite Empire and Mycenaean civilization both came to an end.

The Assyrians were not directly affected by these upheavals and continued to expand. They invaded Babylon as well as the Levant, where they took advantage of the collapse of the Hittite Empire. However, by the close of the 2nd millennium Assyrian dominance was also fading and the kingdom of Elam to the east now became the most powerful player in the region.

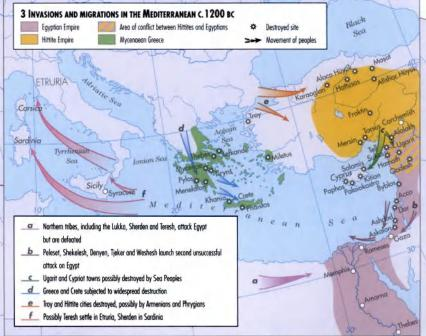




✓ While the Old Kingdom period is known as the "Age of the Pyramids", the New Kingdom was the era of the vast temples and lavishly painted tambs of pharaohs and nobles in the Valley of the Kings and the adjacent areas around Thebes. The Valley of the Kings alone hosted 62 rock-cut tambs, of which the most famous is that of Tutankhamun. His grave was the only one which archaeologists found largely intact and it contained, besides his mummy, an astounding wealth of grave goods including dismantled chariots, beds, masks, games and musical instruments.

▼ The movements of the "Sea Peoples" - bands who roamed the Mediterranean during the 13th century ac - have been reconstructed on the basis of few written sources and little archaeological evidence. In Egypt two attacks by these tribes have been documented. Merenptah

(r. 1213-1203 BC) withstood an attack on the Nile delta by a united force of Libyans and the Sea Peoples. They returned during the reign of Rameses III (1184-53 BC). attacking by land and sea. They were defeated, but later some settled peacefully in Egypt, others in Palestine. Egyptian pharaohs triumphantly recorded their victories over the Sea Peoples, exaggerating the threat posed by groups whom at other times they often employed as mercenaries. It has been assumed that the razed cities elsewhere in the Mediterranean were caused by the same Sea Peoples, although internal unrest and earthquakes were probably among other factors involved.



20

60

## EMPIRES AND TRADERS 1200–600 BC

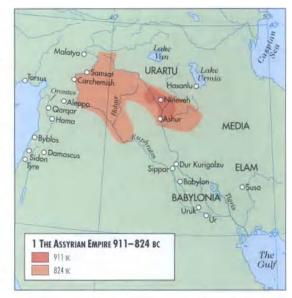
rom approximately 1200 to 900 BC West Asia was in an economic and political downswing. Both the archaeological and textual evidence indicates that there was no longer the vast wealth that had supported the lavish royal lifestyles and military campaigns of the Late Bronze Age. Although major cities remained occupied, the empires of the Egyptians, Hurrians, Hittites, Elamites and Assyrians no longer held sway over the region. However, beginning in 911 BC, Adad-nirari II (r. 911-891 BC) started to re-establish central authority in Assyria (map 1). After securing Assyria he sacked but did not conquer Babylon and subsequently conducted a successful series of campaigns in the Habur region. Expansion of the Assyrian Empire continued throughout much of the 9th century BC, and with their mighty armies the Assyrians were to dominate West Asia almost continuously for 200 years until their defeat by the Medes and Babylonians in 612 BC.

#### ASSYRIAN EXPANSION

The Assyrians did not have a policy of uniform military conquest and incorporation; instead they established a pattern of conquest that entailed first receiving gifts from independent rulers, who were considered as "clients". If the client state subsequently failed to provide "gifts" (tribute), the Assyrians treated this as an act of rebellion and conquered the state. A local ruler was then appointed, or the country was annexed and ruled by a provincial governor. This method of domination and control channelled all the tributes of clients and booty of conquered countries into the heartland of Assyria. Thus the Assyrians not only acquired an extensive empire but also great wealth, enabling their rulers to build fabulous palaces, establish several new capitals and commission works of art ranging from exquisite ivory carvings to monumental stone reliefs.

#### ISRAEL AND JUDAH

The Levant was one of the main areas to suffer the effects of Assyrian expansion. The Israelites had settled in Palestine, their traditional "promised land", around 1250 BC (map 2). A little later, around 1200 BC, the Philistines occupied the adjacent area of Philistia. Increasing pressure from this and other neighbouring tribes forced the Israelites to unite under one king during the 11th century BC. The first, Saul, was defeated by the Philistines, but his successor David



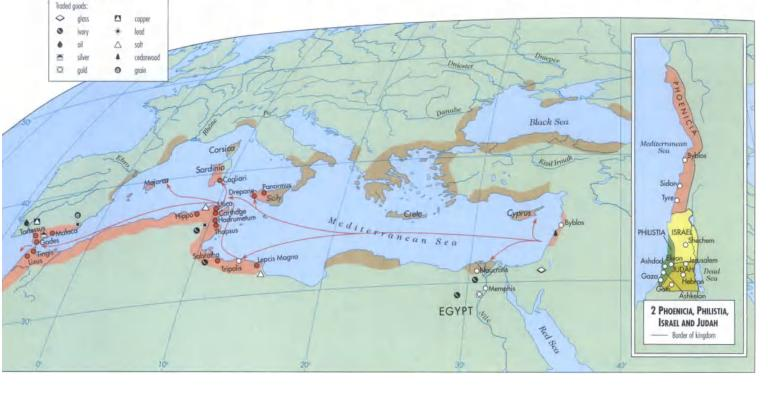
#### ▲ The Assyrians controlled their empire by installing local rulers or provincial governors and a system of tribute. From the late 9th

century onwards they sometimes enslaved and resettled thousands of conquered people in areas far from their homelands.

(r. 1006–966 BC) expanded the kingdom and chose Jerusalem as its religious and political centre. Under David and his son Solomon (r. 966–26 BC) the kingdom prospered, becoming an international power and a centre of culture and trade. Tensions between the northern and the southern tribes mounted, however, and after Solomon's death the kingdom was divided into two parts, Israel and Judah.

#### THE AGE OF THE PHOENICIANS

To the north Phoenicia had become a major trading empire after the collapse of the Mycenaean civilization around 1200 BC (pages 36–37). Phoenicia consisted of autonomous city-states such as Byblos, Sidon and Tyre, which established new trade routes and from the end of the 9th century BC founded colonies in North Africa, Spain and Sardinia (map 3). Carthage was a wealthy Phoenician



▼ The Phoenicians emerged as a major sea-trading nation in the 1st millennium BC. In addition to cedar from their mountains and purple dye made from local shellfish, they traded copper from Cyprus and other raw materials obtained from their colonies in the western Mediterranean and further afield. Their fine craft products - including alassware and ornaments carved from the ivory of Syrian elephants - were also highly sought after. To the south the Phoenician homeland bordered on the newly founded states of the Israelites and the Philistines the latter descended from one group of the "Sea Peoples" who had caused such upheaval in the Mediterranean during the late 2nd millennium BC.

**3 THE PHOENICIANS C. 800 BC** 

Area of Greek settlement

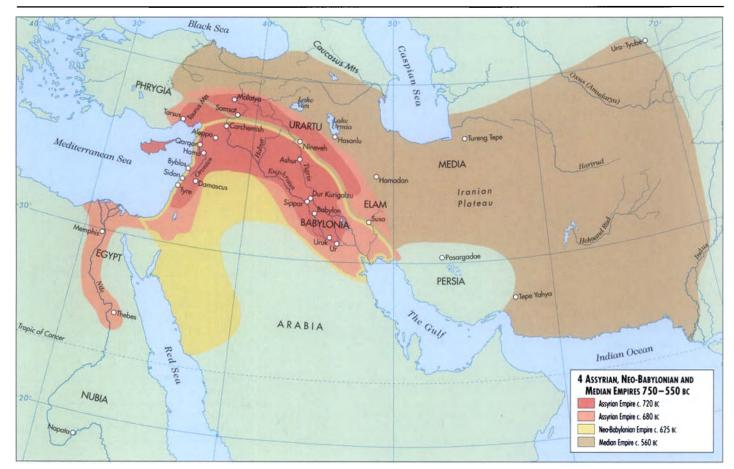
Phoenician colony

Phoenician trade route

0

.

Area of Phaenician settlement



trading centre and gradually established its own empire. Phoenician interest in the western Mediterranean led to clashes with Greeks in southern France and Corsica, while the Carthaginians later engaged in a power struggle with the Romans that ended with their city's destruction in 146 BC.

#### EGYPT AND ASSYRIA

After the central government of the Egyptian New Kingdom collapsed around 1069 BC, the country was ruled by two competing dynasties based in the Nile delta and Thebes. Nubia, parts of which had been colonized by Egypt from Old Kingdom times (*pages 30–31*), now became independent (*map 4*). A family of local lords established itself as a powerful dynasty, governing from Napata. When the rulers based in the delta threatened Thebes, the priest of the state god Amun sought the protection of the Nubian king Piy (r. 746–716 BC), granting him the title Pharaoh of Egypt. Piy conquered Thebes and went northwards to put down opposition by the delta rulers. His successor completed the conquest of Egypt, reversing centuries of Egyptian domination of Nubia. The start of the Nubian dynasty marks the beginning of the so-called Later Period (747–332 BC).

In the early 8th century the powerful Assyrians suffered a period of weakness, which allowed the kingdoms of other peoples to thrive, among them the Urartians in eastern Anatolia and the Chaldeans in southern Mesopotamia (Babylonia). However, by the middle of the century the Assyrians were once again expanding, for the first time campaigning north of the Euphrates – where they conquered a number of city-states which had formed after the collapse of the Hittite Empire 600 years earlier.

The process continued under Sargon II (r. 721-705 BC), who expanded the boundaries of the empire beyond those of the 9th century BC (map 4). By 701 BC the Assyrians had annexed Phoenicia, Israel and Judah, and in the 7th century BC they turned their attention to Babylon, where they were confronted by a powerful culture that would successfully hold its own against the Assyrian might. Although eventually defeating the Babylonians and their Elamite allies in 694 BC, Assyria always considered Babylon special because of its history, its culture and the power of its ancient gods. Thus Babylon was ruled by a member of the Assyrian royal family as co-king rather than as governor.

In 671 BC the Assyrians launched an attack against the Egyptians and, after initial setbacks, secured domination of the country. However, they never completely controlled it and, after a number of additional campaigns, they withdrew to leave friendly "client kings" in place. During this period Egyptian culture flourished, with Greek Classical and Hellenistic influences becoming increasingly prominent. The Nubians, meanwhile, retreated southwards.

#### THE NEO-BABYLONIAN EMPIRE

In 626 BC, after 60 years of stability and growth under Assyrian co-kings, a Chaldean who took the royal name of Nabopolassar seized power in Babylonia and established what is known as the Chaldean or Neo-Babylonian Empire. Ten years of civil war between the Babylonians and the Assyrians followed, but by 616 BC Nabopolassar was strong enough to take his armies north, where he defeated the Assyrians and their Egyptian allies. In 615 BC the Medes, who originated from the area around Hamadan, sacked the Assyrian capital Ashur. In 612 BC the combined forces of the Medes and Babylonians besieged and sacked Nineveh, effectively bringing the Assyrian Empire to an end.

Soon afterwards Nabopolassar was succeeded by his son, the biblical conqueror Nebuchadnezzar, and the Medes began their extensive conquest of the Iranian Plateau. They were eventually defeated around 550 BC by the Persian leader Cyrus, who went on to conquer Babylon in 539 BC. The fall of Nineveh in 612 BC can be seen as a turning point between the millennia that saw the old empires of Egypt, the Hittites, Babylon and Assyria rise, fall and rise again, and the arrival of new players on the world stage: these were the Persians and the Greeks, who also went on to establish extremely powerful entities that finally clashed. ▲ In the early 8th century BC waning Assyrian power allowed neighbouring kingdoms to prosper. The Urartians, centred in eastern Anatolia around Lake Van, greatly expanded their territory, notably to the south. They had adopted a number of ideas from the Assyrians — including the use of cuneiform writing — but they had their own distinctive culture and were skilled in working both bronze and iron.

In Babylonia the Chaldeans, an Amorite tribe, became prominent. The languishing Gulf trade revived under their auspices, and the resulting wealth and stability enabled Babylonian cultural life to continue, assuring the survival of Mesopotamian literary and scientific traditions.

Assyrian power grew once again in the late 8th century BC, and after gaining control of Babylonia and the Levant the empire was soon in conflict with Egypt. Assyria made a partially successful attack on Egypt in 671 BC, returning in 663 BC and attacking Memphis, prompting the Nubian ruler Taharqo to flee south to Thebes. Within just 40 years, however, Assyria itself was attacked and subdued by the Babylonians, who continued to rule in Mesopotamia until 539 BC, when Babylon fell to Cyrus of Persia.

## **CLASSICAL GREECE** 750-400 вс



▲ Greek art and architecture had a profound effect on the Romans. This Roman marble copy of Athena, goddess of war and wisdom, was based on a statue by the Greek sculptor Myron in the 5th century BC. The original would have been made of bronze using the "lost-wax" technique, a method that enabled the Greeks to portray the most lifelike of figures.

 During the 8th and 7th centuries BC the Greeks came to play a pivotal role in the growing Mediterranean trade. However, their ambitions also led to confrontations with rival merchant forces, notably the Phoenicians.



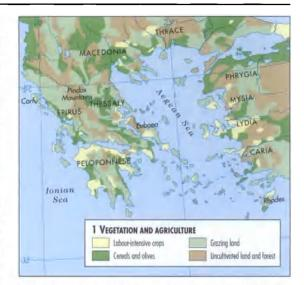
ore than 700 years after the fall of Mycenae (pages 36-37), a new civilization flourished in Greece. The cultural and political life of Greece, and particularly of Athens, in the 5th century BC was to have a profound impact on Western civilization. In Athens the principles of democracy were established and scientific and philosophical reasoning taken to unprecedented heights. The Athenian literary tradition - exemplified by the tragedies of Sophocles and the comedies of Aristophanes - formed a central part of its legacy. Also in Athens, architecture and forms of art such as sculpture and vase painting took on the Classical styles that still influence the Western sense of aesthetics.

The Greek landscape is dominated by the sea and by mountains, which cover 80 per cent of the mainland and reach heights of over 2,000 metres (6,000 feet) (map 1). Authors such as Plato glorified a past when the countryside was lush and densely wooded, but by the 1st millennium BC poor soil and the scarce rainfall during the summer months limited the possibilities for growing crops. Modern botanical and geological studies reveal a remarkable stability in the Greek countryside during the last 3-4,000 years, until the recent industrialization of agriculture. Today's farmers grow labour-intensive crops such as apricots and grapes in the valleys along the coast, cultivate cereals and olives on the less fertile mountain slopes, and use the mountain pastures as grazing land. It is likely that the ancient rural population of Greece practised a similar mixed agriculture, supplemented with marine resources.

#### THE GREEK CITY-STATES

Whereas the many islands in the Aegean Sea provide secure points for navigation and promote maritime traffic, crosscountry communication is hindered by the mountains, which leave many areas isolated. In these mountain pockets independent, self-governing city-states, or poleis, developed during the 8th century BC. Their focal point was usually an urban centre positioned on a defensible rock: the acropolis (literally the "high town"). This functioned as the political, administrative and religious centre for the surrounding countryside. Some city-states expanded their influence and came to dominate; others remained on a more equal footing with neighbouring cities, with whom they acted as a federal unit in matters such as foreign policy. During the 8th century BC a sense of a Greek identity emerged, primarily based on language and religion - and expressed in the pan-Hellenic (all-Greek) festivals such as the Olympic Games and the shared oracles at Delphi and Dodona.

From around 750 BC food shortages, political unrest and trade interests prompted the Greeks to venture out and



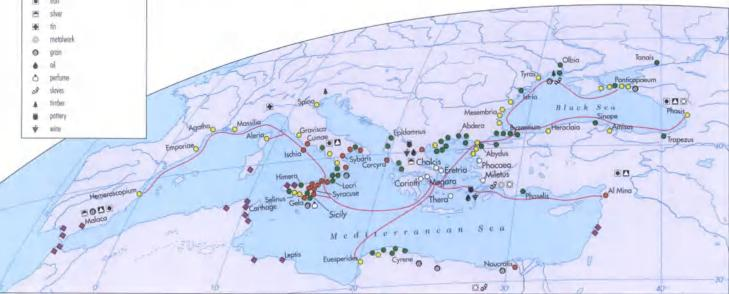
▲ Geography and natural resources set the parameters for the political and cultural development of Classical Greece. Often separated from each other by mountains,

the city-states evolved independently, many of them relying on travel by sea. A lack of high-quality agricultural land further encouraged expansion overseas.

establish new city-states well away from home (map 2). These colonies retained the culture and religion of the mother cities, yet in a political sense functioned independently. The earliest colonies in Syria (Al Mina) and Italy (Ischia), founded by Eretria and Chalcis, were primarily trading posts, but the quest for arable land probably played a key role in the colonization of Sicily and the Black Sea area, mostly by Chalcis, Corinth and Miletus. While these trade connections and colonies were of great cultural significance, promoting an exchange between the eastern and western Mediterranean areas, they also led to major conflicts, for example with the Phoenicians (pages 38-39).

#### WAR WITH PERSIA

In the east the expansion of Persia's Achaemenid Empire (pages 42-43) led to confrontations with the Greek cities of Asia Minor (map 3). With the support of Athens and Eretria these cities rebelled against the Persian king Darius I in 499 BC, and the rebellions were not finally suppressed until 493 BC. Darius then demanded the submission of all the mainland Greek cities, but Athens and Sparta refused. In 492 BC Darius sent out a punitive mission, which backfired




after most of the Persian fleet was lost in storms around Mount Athos. When Eretria was sacked in 490 BC Greece was divided on how to respond, but the Athenians and a small Plataean force took the initiative and defeated the Persians at Marathon that year. Infuriated, Darius's successor Xerxes prepared an even larger invasion, to which many of the Greek city-states responded by mounting their first united force, led by Sparta. The Athenian leader Themistocles interpreted the oracular pronouncement that they should rely on Athens's wooden walls to mean strengthening their navy, and he enlarged the fleet to 180 ships.

The first confrontation took place in 480 BC at Thermopylae, where the Spartan King Leonidas held out bravely but was defeated. After inflicting considerable losses on the Persian navy at Artemisium in 480 BC, the Athenians withdrew to the Bay of Salamis. They knew they could not defeat the Persians on land and so left their city to the enemy, who burned Athens to the ground. The huge Persian fleet followed the Athenian navy to Salamis but was unable to manoeuvre within the narrow straits there and was obliterated in 480 BC. The following year, at Plataea, the Persian land army suffered a similar fate at the hands of the Spartans, and the Greeks dealt the Persian troops had taken refuge. The small and independent Greek city-states had managed to defeat the greatest empire at that time.

#### ATHENS AND SPARTA

Athens gained tremendous prestige through its contributions to the victory over the Persians and, when Sparta declined, seemed the obvious leader of an anti-Persian pact. Although the main aims of this confederacy, the Delian League, were protection against the Persians and seeking compensation for the incurred losses, the Athenians soon used the alliance to build an empire. They imposed heavy tributes on their allies and punished revolts mercilessly. In 454 BC the Delian League's treasury was moved to Athens and funds were overtly channelled into the city's coffers. A grand building scheme was launched to restore the city, crowned by the construction of the Parthenon (477–438 BC) and the Erechtheum (421–406 BC). This was Athens's Golden Age, much of it masterminded by Pericles.

Sparta and other Greek cities watched the growth of Athens with suspicion. Not only did they fear Athens's military power, but they were also wary of democracy, Athens's radical contribution to political innovation. This rule of the people (women, slaves and foreigners excepted) was perceived as posing a direct threat to Sparta's ruling upper classes and, after mounting tension, war broke out in 431 BC (*map 4*). It was a costly conflict: Attica's countryside was sacked annually and the population, withdrawn within the city's walls, suffered famine and plague that killed a quarter of its number, including Pericles. The Peloponnesian War lasted 27 years, ending with Athens's downfall in 404 BC.



▲ The Greeks exported their political and social ideas alongside their art, and various colonies around the northern shores of the Mediterranean are still littered with temples, theatres, gymnasia and *agoras*, or marketplaces. The remains of this late 5th-century temple are at Segesta in Sicily — a focal point for Greek trade. Its columns are in the simple Doric style, first of the three major orders of Classical architecture; the progressively more complex and ornate lonic and Corinthian styles followed later.



▲ The Persian kings Darius I and Xerxes planned three invasions in their attempts to subdue mainland Greece. While the first failed in 492 µc, the second and third (490 and 480 µc) posed such a serious threat that Greece responded as a united force. ▼ The unity displayed by Greece during the Persian Wars was short-lived. Athenian imperialist policy led to war with Sparta and its Peloponnesian allies – described by the historian Thucydides as the most appalling of all the Greek wars in losses and suffering.



## THE ACHAEMENID AND HELLENISTIC WORLD 600–30 BC

ollowing the fall of the Assyrian capital, Nineveh, in 612 BC, the former Assyrian Empire was divided between the Babylonians and the Medes, with a small corner of the extensive new Median territory occupied by a dependent related Indo-Iranian tribe, the Persians. In 550 BC the Persian King Cyrus, of the Achaemenid family, rose against his overlord and occupied the Median territory. Learning of this, King Croesus of Lydia (a country rich in goldmines) saw an opportunity to enlarge his empire to the east. He consulted the Delphic oracle, which prophesied that he would destroy a great kingdom and, confident of his success, Croesus faced Cyrus at Hattusas. The battle ended in stalemate, however, and Croesus retreated to Sardis, followed by Cyrus, who besieged the city until Croesus's surrender in 547 BC - when Croesus realized that the kingdom whose destruction the oracle had referred to was his own.

The Persian Achaemenid Empire  $(map \ 1)$  now encompassed the Lydian territory, including the Greek cities on the coast of Asia Minor which Croesus had annexed in 585 BC. In 539 BC Cyrus also conquered Babylon. He was said to have been a just ruler who allowed his subjects religious freedom and did not impose excessively harsh taxes.

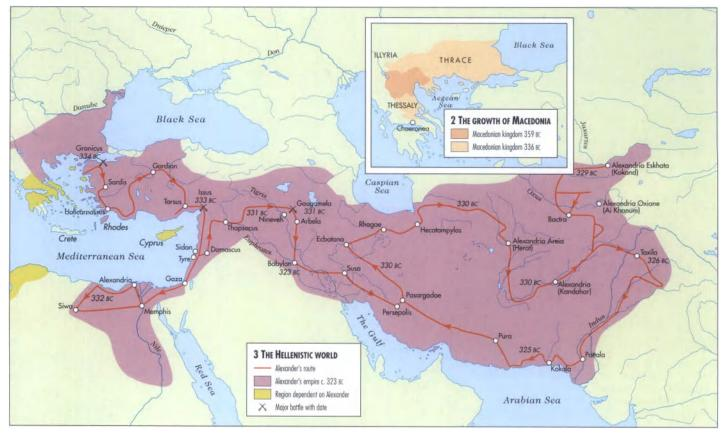
#### THE PERSIAN SATRAPIES

In 530 BC Cyrus was killed on campaign and was succeeded by his son Cambyses, whose greatest military feat was the annexation of Egypt in 525 BC. After Cambyses and his brother mysteriously died, Darius I (a cousin of Achaemenid descent) came to the throne in 521 BC. Rather than accepting the existing administrative structures as his predecessors had done, Darius organized the empire into 20 provinces or "satrapies", each ruled by one of his relatives. To ensure efficient government he created a road network and installed a regular system of taxation based on the gold Daric coin.

Darius added the Indus province to the empire and brought Thrace under Persian rule in 512 BC, but his attack on the Scythians in the Danube area was unsuccessful. Darius suffered another setback in 499 BC, when Cyprus

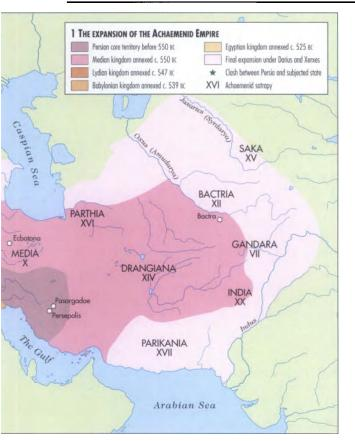


▲ Persian rule combined an empire-wide legal and administrative system with an acceptance of local customs, practices and religions. Trade prospered under the Achaemenids, facilitated by the efficient road network, a standardized system of weights and measures, and the innovative use of coinage. Sophisticated irrigation works using underground watercourses and canals increased agricultural productivity.



was master of a tiny kingdom, yet he transformed the Macedonian army into a formidable fighting machine - increasing the numbers of aristocratic cavalry, introducing the heavy infantry phalanx armed with sarissas (long pikes), and mounting sieges of unprecedented efficiency. By his death in 336 BC Macedonia was a major power, dominating Greece and threatening the Persian Achaemenid Empire. His son Alexander, charismatic leader and military genius, inherited Philip's ambitions as well as his army, and he conquered not only the Persian Empire but also lands well beyond. However, his attempts to weld his vast conquests into a unified empire under combined Macedonian and local rulers ended with his early death in Babylon at the age of 32.

▼ On his succession in 359 BC Philip II



and the Greek city-states on the coast of Asia Minor revolted. Although Cyprus was swiftly brought back under Persian rule, the Greek rebellion persisted until 493 BC. The missions sent by Darius and his successor Xerxes to punish the mainland Greeks for their support ended in Persian defeats in 490, 480 and 479 BC (pages 40–41). The rest of the empire remained intact until it was conquered by Alexander the Great.

#### MACEDONIAN EXPANSION

When Darius invaded Thrace, Macedonia had little choice but to become a Persian vassal, and it remained a marginal state on the international political scene until Philip II ascended the Macedonian throne in 359 BC. Philip forged a professional army, unified Macedonia and, having gained control of Thessaly, expanded into Illyria and Thrace, bringing important harbours and goldmines into the empire.

His expansion  $(map\ 2)$  met with hostility from Athens and Thebes, whose military power had greatly diminished during the Peloponnesian War. After his victory over a combined Theban-Athenian army at Chaeronea in 338 EC, Philip was the undisputed master of Greece until his assassination in 336 EC – just as he was preparing to invade Persia. His 20-year-old son Alexander III succeeded him, and after crushing opposition to his reign in Macedonia he joined the remainder of his father's army in Persian territory. Having defeated the army of the Persian satraps at Granicus in 334 EC, Alexander faced Darius III (r. 335–330 EC) at Issus in 333 EC. On a narrow coastal plain he dealt the Persians a devastating defeat and captured Darius's family.

He then conquered Syria, Egypt and Mesopotamia before confronting Darius again in 331 BC on the plains of the Tigris near Arbela. After a long battle, Darius fled and Alexander moved on to sack Persepolis in retribution for the destruction of Athens in the Persian Wars some 150 years earlier.

In the east, Alexander's self-proclaimed status as King of Asia was threatened by rebel satraps. However, in 327 BC he crushed remaining opposition in eastern Iran and Afghanistan, before invading northern India. His ambition had now shifted to expanding beyond the boundaries of the



former Persian Empire, and he crossed the River Indus in 326 BC; he hoped to proceed to the River Ganges, regarded as the eastern limit of the inhabited world, but was stopped by mutiny in his tired army. Instead he subdued the tribes along the River Indus and returned to Babylon, where he died in 323 BC of fever, exhaustion or possibly poison.

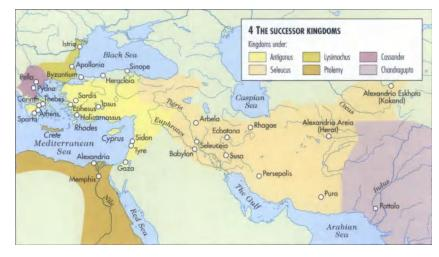
Alexander the Great had forged an empire which stretched from Greece to the River Indus (map 3) and which merged Greek and Oriental cultures. Greek became the common language, and Greek gods were venerated side by side with local deities. Both Macedonians and Persians ruled as satraps, and Alexander encouraged his generals to marry Persian women, as he himself had done. He founded 70 new cities, many called Alexandria, which acted as military but also cultural centres of the new cosmopolitan society. Alexander's success was rooted in his prowess as a military leader, a role in which he displayed great personal courage, and in elever propaganda, such as the construction of a myth proclaiming his divinity – a belief which he himself seemed to share.

#### ALEXANDER'S SUCCESSORS

After Alexander's death a long power struggle ensued between his generals, the so-called "War of the Diadochi" (successors). The main contenders were Antigonus of Phrygia, Seleucus of Babylonia, Ptolemy of Egypt, and Antipatros, in charge of Macedonia and Greece. Macedonia, generally regarded as the seat of legitimate rule, became the centre of continuous conflict. After the murder of Alexander's son by Cassander, son of Antipatros, the various successors all proclaimed themselves kings between 306 and 303 BC (map 4).

While this marked the definite end of Alexander's empire, the war was not yet over: after renewed hostilities three kingdoms (later called the Hellenistic Kingdoms) were securely established by 275 BC. The Antigonids ruled in Macedonia, the Seleucids in Syria and the Ptolemies in Egypt, but their reigns ended when the Romans captured their territories (in 148, 64 and 30 BC respectively). Meanwhile the successors of Chandragupta – who, after Alexander's death, had founded the Mauryan Empire and taken control of the Punjab region – remained in power until approximately 186 BC (pages 46-47). ◄ Alexander's army met the Persian forces of Darius III at Issus in 333 BC — and scored a victory that both heralded his conquest of southwest Asia and signalled the beginning of the end for the 220-year-old Achaemenid dynasty, rulers of the first Persian empire. This graphic detail, modelled on a 4thcentury BC Hellenistic painting commissioned by Alexander's own generals — is taken from the mosaic at the House of the Faun in Pompeii. It was created in the late 2nd or early 1st century BC — clear evidence of Alexander's enduring reputation among the Romans.

▼ Throughout the lands of Alexander's short-lived empire, Greek culture blossomed under Hellenistic rule, usually enriched by indigenous cultures; even in India, at the very limit of Alexander's conquests, it had a lasting effect. Developments in astronomy, medicine, mathematics and engineering took place alongside patronage of the arts, the building of libraries and the encouragement of education. With the Roman Empire acting as intermediary, these achievements laid the basis for a later European civilization.

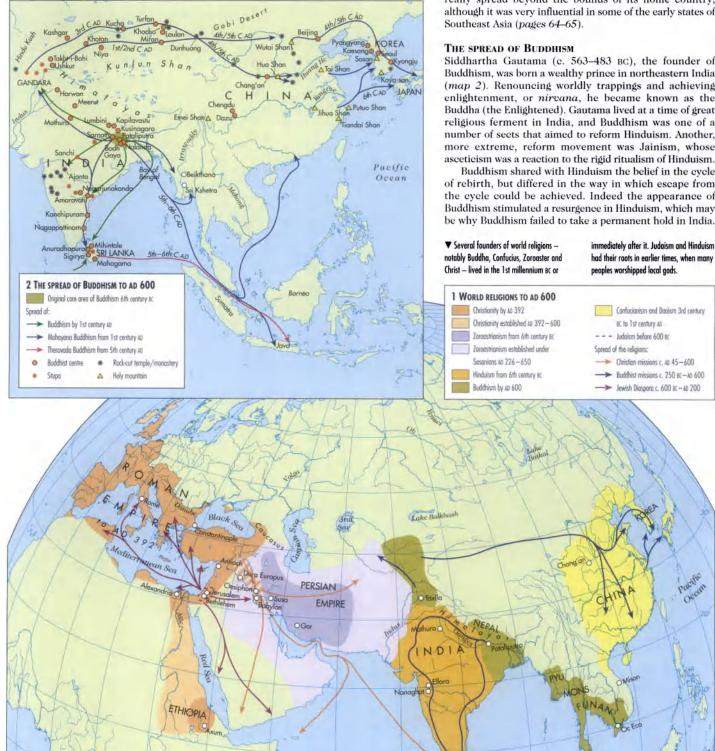


## THE BIRTH OF WORLD RELIGIONS 1500 BC-AD 600

The 1st century AD witnessed a schism in Buddhism: the resultant Mahayana Buddhism offered universal salvation and spread through Central Asia and China, while the more conservative Theravada Buddhism became influential in Southeast Asia.

y 600 AD a series of major religions had spread throughout Eurasia (map 1). Distinguished from Dother, more local beliefs by a focus on holy writings, or scriptures, most of them continue to flourish today.

The oldest religion is Hinduism. Its sacred writings, the Vedas, were first compiled by seers and priests, or rishis, and were based on myths, legends and hymns passed down from antiquity. Many of the beliefs and rituals of Hinduism had their origins in the sacrificial cults introduced to India



by the Indo-Aryans from around 1500 BC, while others were indigenous and can be traced back to the Indus civilization (pages 28-29); indeed it derives its name from the river.

Central to Hinduism are a belief in the transmigration of souls, the worship of many deities (who eventually came to be seen as aspects of one god), the religious sanction of strict social stratification, the caste system, and the ability to assimilate rather than exclude different religious beliefs. Unlike most of the later major religions, Hinduism never really spread beyond the bounds of its home country, although it was very influential in some of the early states of

Siddhartha Gautama (c. 563-483 BC), the founder of Buddhism, was born a wealthy prince in northeastern India (map 2). Renouncing worldly trappings and achieving enlightenment, or nirvana, he became known as the Buddha (the Enlightened). Gautama lived at a time of great religious ferment in India, and Buddhism was one of a number of sects that aimed to reform Hinduism. Another, more extreme, reform movement was Jainism, whose asceticism was a reaction to the rigid ritualism of Hinduism.

Buddhism shared with Hinduism the belief in the cycle of rebirth, but differed in the way in which escape from the cycle could be achieved. Indeed the appearance of Buddhism stimulated a resurgence in Hinduism, which may be why Buddhism failed to take a permanent hold in India.

> SRI LANKA 0 C

Indian

Confucianism and Daoism 3rd century

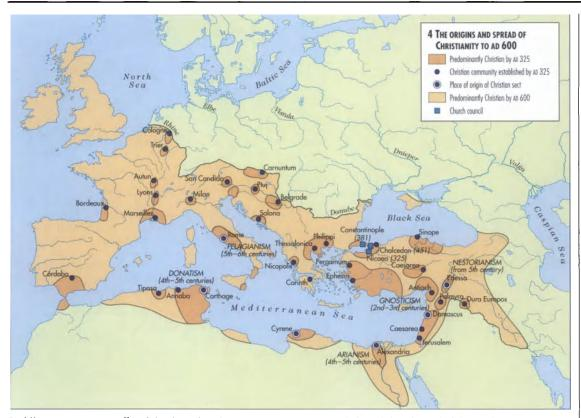
BC to 1st century AD

- Judaism before 600 sc

Christian missions c. 40 45-600

➤ Buddhist missions c. 250 BC-AD 600

Jewish Diaspora c. 600 ac - 10 200



 Early Christians were often persecuted by the Romans, who saw them as a threat to the stability of the empire because they refused to acknowledge the divinity of the Roman emperor. By AD 64 Nero used Christians as victims in the imperial arenas. and in the early 4th century Diocletian organized campaigns against them. However, Diocletian's successor Constantine legalized Christianity, and at the first "Ecumenical Council" (held at Nicaea in 325) he brought church and state together. Constantine had converted to Christianity after a key victory over his rivals in 312, a victory he ascribed to the power invested in him as the servant of the Highest Divinity, which he equated with the Christian god. Many sects emerged during this early spread of Christianity, and councils were periodically held to discuss the doctrinal disagreements raised – with some sects declared heretical as a result

Buddhism was given official backing by the Mauryan Emperor Ashoka (r. 272–231 BC), and Buddhist monuments, such as the great stupa at Sanchi, were built. Over the following centuries Buddhism – with its emphasis on overcoming suffering and breaking out of the endless cycle of rebirth through discipline, meditation, good works and the banishing of desire – spread throughout much of Asia, reaching Japan in the 6th century AD. Great Buddhist centres, based around religious communities, developed.

#### **CONFUCIANISM AND DAOISM**

Two philosophical traditions were dominant in China when Buddhist monks arrived there in the 4th century AD. Confucianism, named after the author of the Classics, Kongzi, or Confucius (551–479 BC), propounded a set of morals encouraging a way of life ruled by the principles of order, hierarchy and respect. Confucius worked for much of his career as an administrator in one of the Warring States (*pages 48–49*), and his ideas subsequently greatly influenced political philosophy in China and many other parts of East Asia.

The other tradition, Daoism, or "the Way", called for people to find ways of being in harmony with the world. It was based on the teachings of the philosopher Lao-tze, written down in the *Dao De Jing* (probably in the 3rd century BC). In its combination of cosmology and the sanctification of nature, certain mountains were considered especially sacred and became the focus of worship.

#### ZOROASTRIANISM AND JUDAISM

In West Asia a new religion developed out of the ancient Indo-Iranian belief systems during the 1st millennium BC. Zarathrustra, known to the Greek world as Zoroaster, lived in Persia, probably during the 10th century BC, though some date him from 628 to 551 BC. Zoroastrianism, the religion named after him, had a major impact on the development on many other religious traditions, including Judaism and Christianity. Its scriptures, the *Avesta*, set out the Zoroastrian belief that life is a constant struggle between good and evil. Zoroaster rejected the pantheism of the Indo-Iranian religions and proclaimed one of the ancient deities, Ahura Mazda (the "Wise Lord") as the one supreme god. Zoroaster believed that the end of the world was imminent, and that only the righteous would survive the great conflagration to share in the new creation.

Following the death of Zoroaster his teachings spread throughout the Persian Achaemenid Empire of 550–330 BC (*pages 42–43*) until the conquests of Alexander displaced Zoroastrianism with Hellenistic beliefs. Renewed interest in Zoroastrianism developed towards the end of the Parthian Empire (238 BC–AD 224), and it was taken up as the official religion of the Sasanian Empire, where it flourished until the arrival of Islam in the 7th century.

Zoroastrianism had considerable influence on the development of Judaism (map 3), which had originated with the people of Abraham – nomad groups living in the northern Arabian Desert in the 2nd millennium BC. Jewish tradition holds that these Hebrew people spent time in slavery in pharaonic Egypt before leaving under the leadership of Moses around 1250 BC. They settled in Canaan and fought with the local inhabitants, particularly the Philistines, until peace was achieved under King David around 1000 BC.

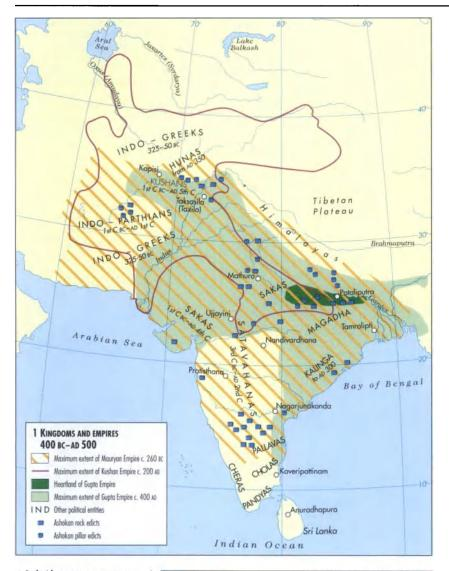
Jewish communities were established in Egypt in the 2nd century BC, in Italy from the 1st century AD, in Spain by AD 200 and in Germany by AD 300. The teachings of Judaism form the Old Testament of the Bible; in addition, Jewish law is recorded in the *Talmud*, the first codification being the *Mishnah*, written down about AD 200.

#### THE RISE OF CHRISTIANITY

Named after its founding figure, Jesus Christ (c. 4 BC-AD 29), Christianity (map 4) developed from Judaie roots. Christians believe in one God and that Jesus, born in Bethlehem, is the Son of God – the Messiah whose arrival on Earth had long been promised in the Jewish tradition. Jesus's radical teachings and disregard for the establishment led to his death by crucifixion, an event Christians believe he overcame in the Resurrection. In the first few centuries AD, Christianity flourished in many parts of the Roman world, and Christ's teachings (written down in the New Testament) spread by apostolic figures such as Paul of Tarsus. By 600 it had travelled from its origins in the eastern Mediterranean as far as the western shores of the Caspian Sea in the east and the British Isles in the northwest. ▼ After the death of David's son Solomon in 926 BC, the Jewish lands were divided into the kingdoms of Israel and Judah, which then had a turbulent history of division and conquest by Assyria, Babylonia and, lastly, by Rome. Between AD 66 and 73 rebellion against Roman rule broke out, but the empire reconquered Jerusalem in 70, destroying the Jewish temple. Following a long siege at Masada the last of the rebels were crushed in 73, and after a second revolt was brutally put down (132–35) many Jews left Judah (called Judaea by the Romans).

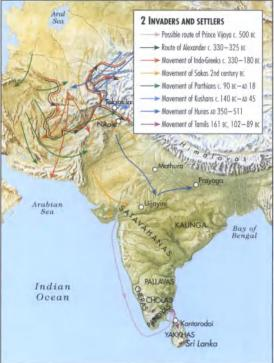


## FIRST EMPIRES IN INDIA 600 BC-AD 500



▲ By the 6th century BC prosperous states in the Ganges Valley were competing for dominance, expanding not only by military conquest but also through dynastic marriages and political alliances – a trend that set the pattern for the rise and fall of states in subsequent centuries. Strong rulers such as the early Mauryas and the Guptas succeeded in uniting large areas to form empires, but weak successors were unable to hold them together.

► Despite their diverse origins and different political histories, the invaders of the subcontinent followed a common pattern. Each group introduced new cultural elements — seen, for example, in art styles influenced by the Hellenistic world — but far more marked was their "Indianization". Most of them readily adopted Indian culture, settling in towns such as Taksasila (Taxila) or Mathura, converting to Buddhism or other Indian religions, patronizing art and architecture, profitting from South Asia's flourishing international trade, and on the whole becoming socially assimilated.



During the 2nd millennium BC Indo-Aryan nomads were the first of many groups from Iran or Central Asia to invade the Indian subcontinent. Initially they spread only into the Ganges Valley, but according to legend (given support by recent archaeological work), around 500 BC a group led by Prince Vijaya also gained control of Sri Lanka. In 530 BC the Persians conquered the northwest, but the area subsequently fell to Alexander the Great (*pages* 42–43) and the Indo-Greek kingdoms that emerged after his death dominated the region for several centuries. However, neither Persians nor Greeks ever penetrated deeper into the subcontinent, due to the strength of native dynasties.

#### KINGDOMS AND EMPIRES

By 500 BC kingdoms existed throughout the Ganges region. Chief among these was Magadha, favourably located for control both of riverborne trade and of the sources of raw materials such as iron. Magadha gradually expanded at the expense of its neighbours and before 297 BC its king, Chandragupta Maurya, ruled most of north India (map 1). His grandson Ashoka (r. 272–231 BC) further extended the empire, conquering Kalinga in 261 BC, and only the extreme south retained its independence. Pillar and rock edicts mark the extent of Mauryan political authority: these proclaimed Ashoka's ethical code of social responsibility and toleration. It was an age of peace and prosperity.

The political unity of the Mauryan Empire did not long survive Ashoka's death in about 231 EC. Numerous independent kingdoms emerged, such as the Satavahana realms in western India, but none was strong enough to resist the waves of foreign invaders (map 2). The Sakas, arriving from Central Asia around 130 BC, gradually gained control of much of the north and west. They were succeeded by the Parthians from the Iranian Plateau and the Central Asian Kushans, who loosely united the Ganges Valley and the northwest until the mid-3rd century AD. From the 5th century AD onwards, the north was prey to attacks by the ferocious Hunas (White Huns) who swept in from the east.

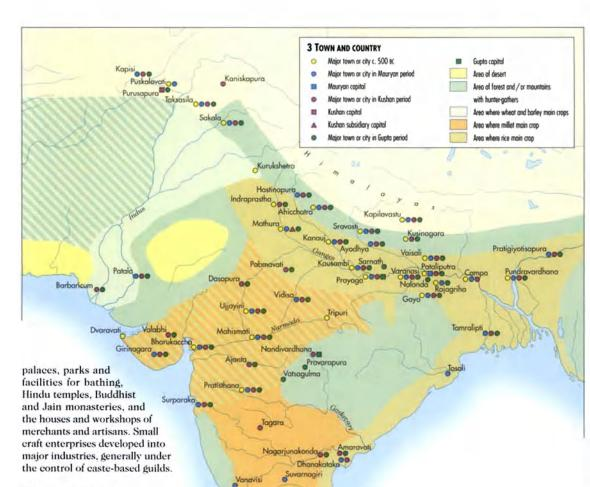
By the time they reached the Ganges Valley or the Deccan, the force of foreign invasions was spent, and Sri Lanka and the south were generally spared. Instead they suffered periodic attacks by native groups such as the Mauryans, Tamils and Guptas. In the 4th century AD the Guptas, who ruled a small kingdom in the Ganges region, began to expand, gaining control of adjacent regions through military conquest, diplomacy and dynastic marriages. Unlike the earlier Mauryan Empire, however, they established only indirect political authority over much of this area, local rulers usually acting under their suzerainty.

#### RURAL AND URBAN DEVELOPMENT

Much of the subcontinent, such as the jungle regions, was unsuited to agriculture and was inhabited by huntergatherers. In addition to the wild produce they collected for their own needs they obtained materials for settled farmers, such as honey, venison and lac (used for lacquer), exchanging these for cultivated foodstuffs and manufactured goods.

Throughout this period the majority of South Asians dwelt in villages. Rice was the main staple in the east and Sri Lanka, millet in the south and wheat in the north; animals, particularly cattle, were kept. By around 500 BC irrigation works such as canals, dams and tanks were being constructed to increase agricultural productivity. Rulers – particularly the Mauryas, who exercised strong centralized control over their realms – also encouraged the cultivation of wasteland, often by the forced resettlement of groups of low-caste cultivators. In Sri Lanka sophisticated hydraulic engineering developed from around 300 BC, using sluice pits and long canals. Land taxes and levies on produce provided the main income for states throughout the period, although trade also yielded considerable revenues.

Many towns and cities developed as centres of trade and industry, and they flourished even during periods of weak political control (map 3). Many, especially in the west and south, were ports for seaborne trade. They contained



Kancipuran

ecipattina

Modoral

Uraiyur

urodhar

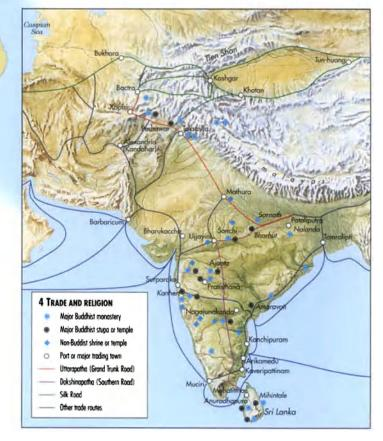
#### TRADE AND RELIGION

By the early centuries AD regular seaborne trade linked southern India and Sri Lanka with countries to both east and west  $(map \ 4)$ . The Romans traded gold in exchange for gemstones, textiles and spices; to the east, Indians and Sri Lankans obtained gold, tin and spices from the kingdoms of Southeast Asia  $(pages \ 52-53)$ . In addition, Southeast Asia acted as an entrepot between China and India. China also traded overland along the Silk Road, which skirted the deserts of Central Asia. From north India Chinese goods, particularly silks, were carried through Persia or by sea to Alexandria, Rome's principal port for trade using the Indian Ocean.

These land and sea routes also carried Indian religions to the lands of the east. In the mid-1st millennium BC a number of new religions appeared, notably Buddhism and Jainism (pages 44-45). They rejected Brahminical Hindu orthodoxy, including the caste system, and were enthusiastically adopted by the lower castes, merchants and craftsmen. Buddhism rapidly became the dominant religion in north India, later spreading into the south. Ashoka sent a Buddhist mission to Sri Lanka, where King Devanampiya Tissa became an ardent convert, establishing a Buddhist realm which has endured until today. Simple complexes of monastic cells grew by the early centuries AD into substantial monasteries, usually richly endowed by royalty, merchants and guilds. Located on the outskirts of towns and along the great highways, they supported Buddhist monks and nuns, accommodated travellers, provided education and could raise venture capital.

Under the Guptas (c. 320–550) there was a major revival of Hinduism, which had continued in some areas and was now enhanced by features adopted from the breakaway religions, particularly *bhakti* (personal devotion to deities or saints). Buddhism gradually withered away in the country of its birth but remained vigorous in Sri Lanka, China, Japan, Tibet and Southeast Asia. Hinduism was also introduced to the latter region, and a patchwork of Buddhist and Hindu states developed there (pages 62–63). ◄ Many towns and cities were established under the Mauryas, though they developed somewhat later in the south, where irrigation agriculture had begun only around 300 sc. Political authority went hand-inhand with town dwelling: when the Ikshvaku broke away from the weakened Satavahana Empire in the 3rd century AD, for example, one of their first acts was to establish Vijayapuri ("city of victory", now modern Nagarjunakonda) on the banks of the Krishna River.

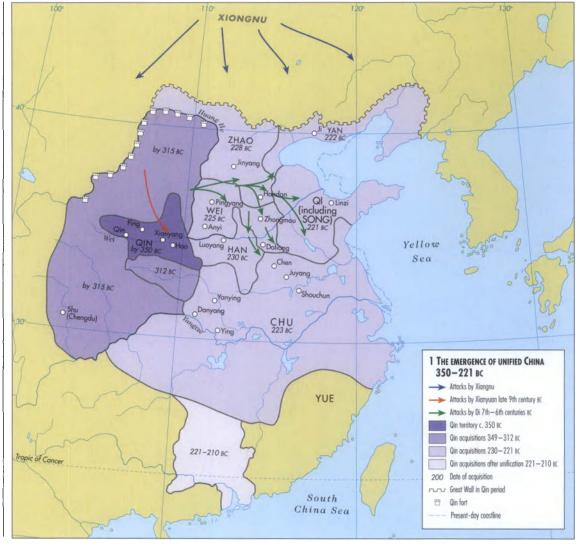
▼ Trade and religion developed together, with Buddhism being carried eastwards from India to the Far East and Southeast Asia by merchants. By the 5th century AD Chinese pilgrims were visiting the Indian subcontinent to study original documents – and to worship and offer gifts at shrines such as that of the Buddha's tooth on the island of Sri Lanka.

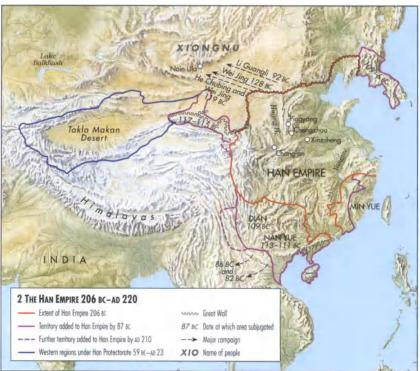


## FIRST EMPIRES IN CHINA 1100 BC-AD 220

► In the 8th century BC regional entities began to assert their independence from the Zhou state, fighting among themselves for dominance as well as fending off attacks from barbarian neighbours. By the late 5th century power was concentrated in seven principal states - Han, Wei, Zhao, Qin, Chu, Yan and Qi. They all built enormous walls to protect their borders, fortified their cities and even their villages, and constructed roads and canals to expedite the movement of troops and supplies. As military technology and the science of warfare flourished, the organization, weaponry and ferocity of the Qin army combined to give them superiority over the other Warring States, and in 221 BC the Qin united the whole area to form the first Chinese empire.

▼ The conquests in Central Asia of the Han emperor Wu Di and his embassies to the west opened up a major trade route linking East and West. Merchant caravans took Chinese goods (especially silk) as far as the Roman Empire in exchange for Western luxury goods. Well-preserved documents from northwestern China and along this "Silk Road" record the everyday life in garrison towns.



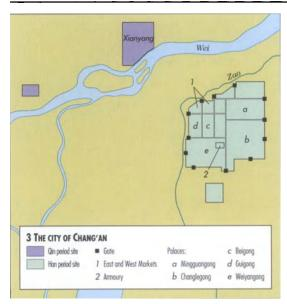


In the period between the victory of the Zhou king Wu over the Shang in the mid-11th century BC and the downfall of the last Han emperor, Xian Di, in AD 220, China underwent a series of political, economic and philosophical transformations that were to lay the foundations for Chinese government and society until the 20th century.

#### THE FIRST CHINESE DYNASTIES

The Zhou, possibly descended from nomads, established their royal capital at Hao in their ancestral heartland in the Wei River valley. For 250 years Zhou rulers held sway over a unified domain, their rule legitimated by the Mandate of Heaven – the divine right to rule China – which they claimed to have inherited from the Shang. Long inscriptions on fine bronze vessels record their achievements. By 770 BC, however, the empire had begun to fragment, and under pressure from barbarian tribes to the northwest the Zhou capital was moved east to Luoyang. Despite the continued claim of Zhou kings to the Mandate of Heaven, real power slipped away to a multitude of regional states.

By 403 BC seven major "Warring States" were competing for control of China (map 1). Through a series of tactical victories beginning in 280 BC, and under King Zheng from 246 BC, the state of Qin achieved supremacy by 221 BC. Zheng had reformed Qin, replacing the old kinship-based government with an efficient bureaucratic state. Proclaiming himself Shi Huang Di, "the First Emperor", he established his new capital at Xianyang. Despite an early death in 210 BC, he left a legacy that paved the way for Liu Bang, the founder of the Han dynasty four years later, to



▲ Chang'an, the capital of the Han from 206 BC to AD 23, had a population of about 250,000. Famed for its towers, it boasted wide boulevards, immense walls and gates, religious buildings, palaces and royal pleasure gardens. Its great markets were at the centre of a network of trading emporia that stretched across the empire.

build the Han Empire (map 2). Liu Bang and his descendants ruled China from 206 BC to AD 220, with a brief interruption during Wang Mang's Xin dynasty (AD 6–23).

#### **MOVEMENTS OF POPULATION**

By AD 2, the date of the first national census, China had a recorded population of 57 million. This huge number was often mobilized for warfare or vast public works, and in the reign of Wu Di (141–87 BC), the "Martial Emperor" who greatly expanded the territories of the empire, some two million people were resettled in colonies in the north and northwest. However, the later part of the Han dynasty saw a major movement of population southwards – a process that was precipitated by a major shift in the course of the Huang He River between AD 2 and 11 that left much of north China, traditionally the centre of power, depopulated.

#### THE ART OF WAR IN EARLY CHINA

These mass population movements occurred in a country unified through major developments in the art of war. Under the warlords of the Warring States, both individual gallantry and mass brutality were displayed, and armies became professional. From the 6th century BC new weapons, notably iron swords and armour, had replaced the traditional bronze halberds. Cavalry outmanoeuvred chariots on the battlefield and the new cities became targets for siege warfare. The Zhao stronghold of Jinyang was besieged for a year before the attackers turned on each other in a classic piece of Warring States treachery. From the 5th century BC the states built pounded-earth walls along their frontiers.

While earlier rulers either mounted expeditions against the nomadic "barbarian non-Chinese" or were harassed by them, the Qin and Han were aggressively expansionist. To keep the nomads out of his new empire, Shi Huang Di joined the sections of walled defences earlier states had built, thus creating the Great Wall. The Xiongnu, among the most aggressive of the Central Asian peoples (pages 50-51, 52-53), were particularly troublesome for the early Chinese empires, and the Han emperor Wu Di's constant search for allies against them created new links with the middle of the continent. The nomads often had to be bought off as much as driven away by force, as shown by the Chinese treasures from the tomb of the Xiongnu chief at Noin Ula. Under the Han, military expansion was backed up by a programme of colonization, and commanderies were set up in areas as farflung as modern Korea and Vietnam.

#### TOWN AND COUNTRY LIVING

A truly urban civilization developed in this period, with walled cities becoming the focus of trade, as in the case of Chang'an (map 3). Many modern Chinese cities are built on foundations laid in the Zhou period, and the earliest Chinese coins, miniature bronze knives and spades come from Zhou cities. Coinage was standardized by the First Emperor and the multitude of local mints was finally brought under central control in 119 BC.

The empire depended on the production of a wide range of goods and services, and in particular stable agriculture (map 4). Agricultural productivity was increased by government reforms and the use of more efficient tools, especially new ploughs made of iron. The importance of iron was recognized through the introduction, again in 119 BC, of state monopolies over its production, along with control of the production of salt and alcohol.

#### POLITICS AND THE END OF THE HAN EMPIRE

In the period of the Warring States, a political philosophy developed that recognized the uplifting nature of public life, but also viewed politics as ultimately corrupting. Clashes resonate throughout the history of the early Chinese empires between, on the one hand, the authoritarian politics of many of the rulers and, on the other, the high ideals of Confucius (551-479 BC) - perhaps the most influential of all Chinese philosophers - and his Reformist successors, which placed emphasis on virtue and fair government. Unlike their Shang predecessors, rulers were bound more by codes of human conduct than the demands of the spirits. Laws were first codified in the state of Wei under the rule of Duke Wen (r. 424–387 BC). Although much criticized, these formed the model for the Han law code. It was, however, peasant revolts inspired by messianic beliefs, often drawing on Daoism, that disrupted and weakened the Han Empire towards the end of its life. Movements such as the revolt of the Yellow Turbans in 184 AD, punished by the slaughter of over 500,000 people, left the empire open to the ambitions of powerful independent generals who divided up its territories between them.



▲ The massive mausoleum of Shi Huang Di, "the First Emperor", located at the Qin capital of Xianyang (later Chang'an under the Han dynasty), took 700,000 conscripted labourers 35 years to build. The life-size terracotta soldiers pictured here were among the 7,500 that guarded the vast burial pits surrounding the elaborate tomb.

♥ While rice, millet and wheat were the staples of Han agriculture, supplemented by vegetables, many areas also produced other commodities such as timber or fruit. Hemp was grown to make clothing for the majority, while silk supplied the elite. Iron was produced from the 6th century 8c and was used for the majority of tools and weapons. Salt production was another major industry, obtained from the sea in coastal regions but elsewhere mined from brine deposits often found deep underground.



## PEOPLES OF CENTRAL ASIA 6000 bc-ad 500

▼ Between 1500 and 800 BC copper- and bronze-working were taken up and refined across the Central Asian steppe – at the same time as a new way of life appeared, linking European Russia with the western borders of China (map 2). Horses and wheeled transport allowed people to exploit areas where pasture was too sparse to support herds in one place all the year round. Encouraged partly by changes in climate and vegetation, people took up a nomadic existence, moving with their herds, These animals, formerly kept for meat, were now mainly reared for milk which was made into a variety of foods, including cheese, yoghurt and fermented drinks.

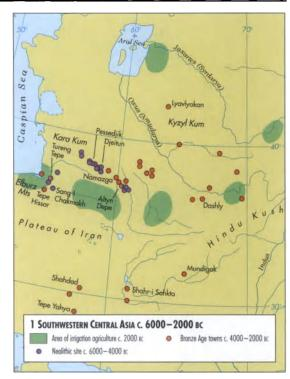
Among the nomads were groups speaking Indo-European languages (map 3). They probably included Tocharian speakers in the Tarim Basin, where there have been finds of desiccated nummies of individuals with a strongly European appearance which date from this period. In West Asia, texts that include Indo-European terms identify other Indo-European-speaking groups, including the leaders of the non-Indo-Europeanspeaking Mitanni.

entral Asia is a vast arid zone of steppe grasslands, looming mountains and inhospitable deserts. On its southwestern mountain fringes an agricultural way of life developed as early as the 6th millennium BC at sites like Djeitun, and some of these communities later developed into towns and cities (map 1). For example, Altyn Depe was first occupied in the 6th millennium, was enclosed by a wall in the 4th millennium, and by the 3rd millennium covered an area of nearly 30 hectares (74 acres) with craft production areas, elite compounds, fine burials and large platforms reminiscent of the great Mesopotamian siggurats (pages 28-29). Agriculture in this region depended on a precarious irrigation system that collapsed around 2000 BC. However, later inhabitants such as the Persians (later 1st millennium BC) and Sasanians (from the 3rd century AD) devised more complex underground irrigation canals (qanats) which again brought prosperity to the region.

Up to the 5th millennium BC settlements were scattered along the rivers of Central Asia. These often consisted of partially subterranean houses and were home to small groups of hunter-gatherers who caught fish and a variety of game and collected plant foods. Later these hunter-gatherer communities began to adopt pottery and aspects of food production from the agricultural or pastoral groups with whom they came into contact (map 2).

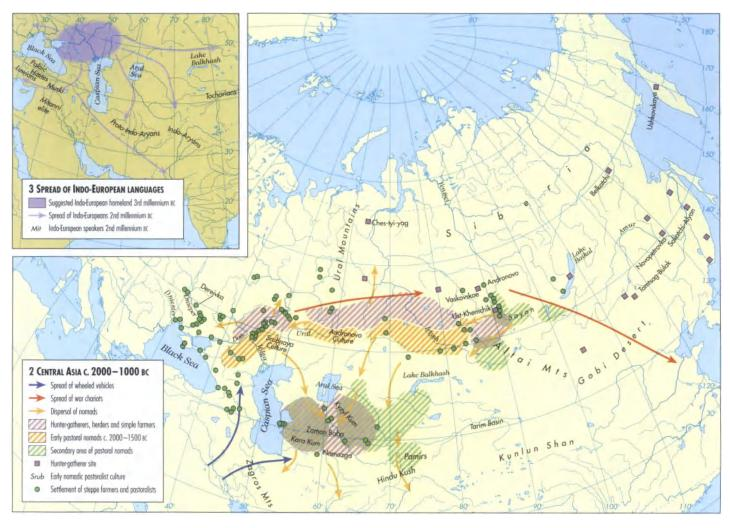
#### SETTLEMENT AND PASTORALISM

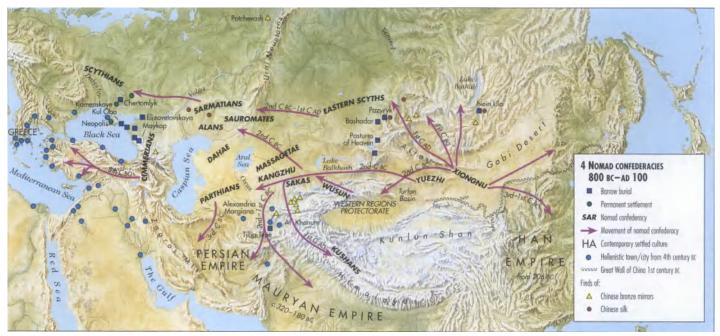
By 4500 BC small permanent communities had appeared in favoured regions of Central Asia on the margins of Europe and West Asia, growing crops and, more particularly, herding livestock. Some of these were among the first to domesticate the horse, initially for meat. Their successors used wheeled vehicles: indeed four-wheeled wagons appeared in burials in



▲ Southern Turkmenia was one of the regions in which agricultural communities had developed by 6000 Bc. Part of the

urban revolution, the later towns and cities of Turkmenia were centres of technological excellence and trading entrepots.





southern Russia in the 4th millennium BC, and by 2000 BC the chariot dominated battlefields from Mesopotamia to China. The introduction of the spoked wheel (replacing the heavy solid wheel) made these vehicles much more manoeuvrable. Horse-riding was first adopted around 2000 BC by peoples dwelling north of the Caspian Sea. By 1000 BC full nomadic pastoralism had developed, from which emerged the horse-riding warriors who were to become the scourge of the Classical world.

While the origins of Indo-European speakers are still a matter of heated debate, many scholars would now place them among the groups dwelling between the Black Sea and Caspian Sea in the 4th and 3rd millennia BC. These are archaeologically identified as the Srubnaya and Andronovo cultures and their predecessors. During the 2nd millennium BC groups speaking Indo-European languages can be identified in adjacent areas (map 3). By the beginning of the 1st millennium AD Indo-European languages were spoken in Europe as well as much of West Asia, Iran, South Asia and parts of Central Asia.

By the 1st millennium BC a fusion of nomadic and sedentary cultures gave rise to several kingdoms in southwestern Central Asia, which by the mid-6th century BC were largely under Persian control. The Achaemenid kings of the Persian Empire built roads, fortified cities and developed irrigation systems, and the influence of Persian culture was felt deep into Central Asia. Persian rule came to an end with the campaigns of Alexander the Great, and Hellenistic systems of administration and culture spread throughout the region (*pages 42–43*). The Graeco-Bactrian kings were the first to establish links across Central Asia with China.

#### THE NOMAD CONFEDERACIES

In the later centuries BC a series of powerful confederacies emerged among the nomad peoples. Historical accounts of these nomad societies and the threat they posed to the Classical civilizations have been left behind by Greek, Roman, Chinese and other authors, who named great tribal confederacies, including the Xiongnu and Yuezhi in the east, and the Scythians, Sakas, Cimmerians and Sarmatians further west (map 4). These nomad groups buried their elite in great mounds such as those at Noin Ula, Pazyryk and Kul Oba. Horses, central to the nomadic way of life, often played a major role in burial rituals, sacrificed to accompany their owners, along with much gold and silver and lavishly decorated textiles, some of which have been marvellously preserved in the frozen conditions of the tundra. Such rich burials are described by the Greek historian Herodotus, whose accounts closely match the archaeological finds. These nomads wore highly decorated clothes and ornamented their bodies with tattoos. Hemp was not only used for textiles but was also smoked, as evidenced by remains of smoking paraphernalia. Stringed instruments also found in the tombs attest a love of music and song.

The Xiongnu formed one of the greatest of the nomad confederacies. Originating on the Mongolian plateau, they conquered and ruled the oasis cities of the Turfan Basin in the 2nd century BC. While they sometimes harried the borders of the Chinese Empire, on other occasions they enjoyed good trading relationships with China (*pages 52–53*), as can be seen in the presence of exquisite Chinese silks and other manufactured treasures, such as bronzes and lacquer, in the burial of a Xiongnu chief at Noin Ula. Xiongnu expansion drove other nomad groups further west, including the Yuezhi, who settled on the Oxus (Amudarya) River. One branch of the Yuezhi, the Kushans, later established an empire in northern India (*pages 46–47*).

The Xiongnu and other nomad peoples developed a distinctive culture, marked particularly by a splendid tradition of zoomorphic art. Other shared practices included binding children's heads in infancy to produce an elongated shape. They also developed major innovations in equestrian and military equipment, such as the composite bow or the scalearmour which made Sarmatian cavalry such formidable opponents of the Romans. Similarly the Huns, mounted steppe warriors armed with powerful reflex bows, wrought havoe in 5th-century Europe and northern India (*map 5*).

 Image: Contract of the contract

▲ From the 1st millennium BC substantial population movements took place in the steppe region. Groups often spilled over into adjacent settled lands, in some cases laying waste settled communities before being driven off, as with the 8th-century incursions of the Cimmerians into West Asia. Sometimes the invaders settled and became incorporated into the civilization of the lands they overran — the Sakas and Kushans in South Asia, for example, China successfully resisted many normad incursions - partly by erecting massive defences that culminated in the Great Wall — though its western provinces fell for a period to the might of the Xionanu nomads.

▼ The Huns moved through Central Asia during the 4th century AD, as evidenced by finds of their typical large bronze cauldrons, bows and artificially deformed skulls. One branch entered Europe in the 5th century, briefly wreaking havoc under the charismatic leadership of Attila, while the Hephtalites (Hunas or White Huns) overran the Sasonian Empire and laid waste the cities of northern India, where they established a short-lived empire.

## EURASIAN TRADE 150 bc-ad 500

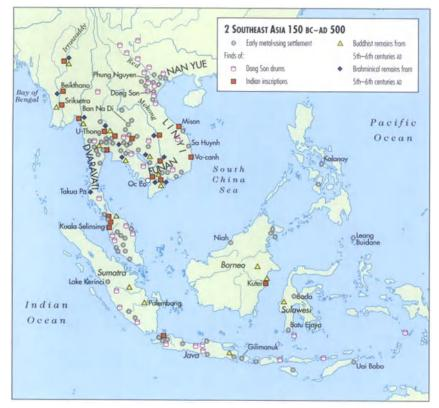
▼ Bronze-working cultures had developed in mainland Southeast Asia during the 3rd millennium BC, and by 500 BC the bronze objects that were produced included the famous Dong Son drums. The drums were placed in elite burials and probably had a ritual significance. Made using a "lost wax" casting technique, they were widely distributed and reached the islands of Southeast Asia, where metalluray was also being practised. By the 2nd century BC the area was linked to both India and China by seg routes which were used by Hindu Brahmin priests and Buddhist missionaries as well as merchants. As a result, new ideas of astronomy, art, science, medicine, government and religion were spread, and Buddhist and Hindu states were established in the region. One of the greatest was Funan, reputedly founded in the 2nd century BC by the Brahmin Kaundinya and reaching its peak in the 3rd century AD. The remains of a major Funan trading city have been excavated at Oc Eo.

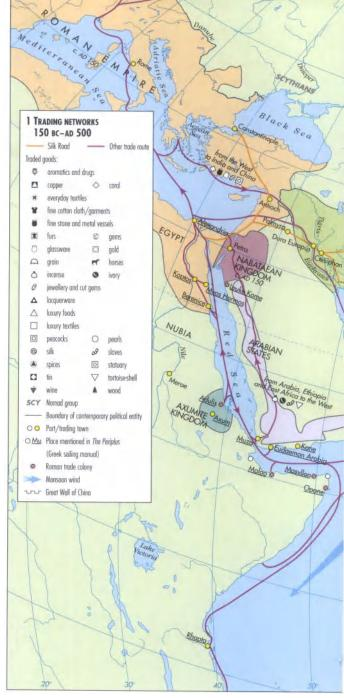
In the early 2nd century BC the Xiongnu nomads drove their Yuezhi neighbours westwards, in the process making the Yuezhi king's skull into a drinking cup. In 138 BC the Han Chinese emperor Wudi sent Zhang Qian to the Yuezhi, hoping to make common cause with them against their mutual Xiongnu enemies. After enormous difficulties and numerous adventures, Zhang Qian reached the Yuezhi in the Oxus Valley – and although he failed to persuade them to renew their conflict with the Xiongnu, he took back to China detailed accounts of the lands he visited and the new opportunities for trade that they offered.

Over the following century Han China established trade routes through Central Asia which, despite passing through some of the most inhospitable terrain in Eurasia, soon provided access to West and South Asia and indirectly to the Roman world (map 1). For a time the Chinese controlled this "Silk Road" through Central Asia, establishing the Western Regions Protectorate with garrisons in the caravan towns, but the area was always menaced and often controlled by barbarian groups such as the Wusun and, especially, the Xiongnu. During the first three centuries AD the western portion was ruled by the Kushans, who had established an empire in northern India (pages 46-47).

Dependent largely on the hardy Bactrian camel, the Silk Road trade took Chinese silks (a prized commodity in the Roman Empire) and other luxuries to India and thence to the markets of the West. In exchange, many Roman manufactured goods found their way to China, along with the highly valued "heavenly horses" of Ferghana, gems from India, and grapes, saffron, beans and pomegranates from Central Asia. Ideas travelled, too: by the 1st century AD Buddhism was spreading from its Indian home to the oasis towns of the Silk Road, later becoming established in China, Korea and Japan (pages 44–45).

A number of possible routes linked China and the West, their course channelled by lofty mountains and freezing deserts, but political and military factors were also important in determining which routes were in use at any time. The oasis towns along the Silk Road rose and fell in prosperity with the fluctuating importance of the various routes. The collapse of the Han Empire in the 3rd century AD, the decline of the Kushans and the break-up of the Roman





Empire all had their impact on the Silk Road, though links between East and West continued – for example, taking Chinese pilgrims to visit the Buddhist holy places in India.

#### SOUTHEAST ASIA

By the 2nd century BC sea routes linking India with China via Southeast Asia were also in common use. While Indian literature makes only vague references to trade with Southeast Asia, finds of Indian beads and Western objects in the region – such as Roman coins and cut gems – and of Southeast Asian tin in south Indian sites, attest to the region's contacts with India. The seaborne trade grew in the early centuries AD, a period when urban centres and states were appearing in much of Southeast Asia (*map 2*).

Riverborne trade linked China and mainland Southeast Asia during the 1st millennium BC, and sea traffic developed during the period of the Han Empire. In 111 BC Han armies conquered the formerly independent state of Nan Yue, establishing colonies and, from AD 40, directly administering the province. At this time the area to its south was probably home to a number of small independent chiefdoms united in opposition to Chinese territorial aggression. Chinese interest in Southeast Asian trade burgeoned after the fall of the Han in AD 220, when the Chinese elite fled south, and trade with the West along the Silk Road was largely replaced by maritime trade via Southeast Asia to India.



#### TRADE ACROSS THE INDIAN OCEAN

Trade links had been operating around the coasts of the Indian Ocean from the later 3rd millennium BC. Regular seaborne trade took place in the Gulf, Sumerians trading directly with the Indus civilization, along with the coastal inhabitants of Oman and Makran and the seafaring traders of Bahrain. Land or coast-hugging sea routes also brought African plants and Arabian incense to India and the lands of the Gulf (*pages 28–29*). Egypt was economically and politically involved with Nubia to its south along the River Nile (*pages 30-31*), and seaborne expeditions through the Red Sea were mounted by Egypt to bring back exotic materials from the Land of Punt, probably situated in Ethiopia.

In subsequent centuries the rise and fall of Mediterranean, western Asiatic and Indian Ocean states and cultures brought a variety of participants into this network, including Persians, Phoenicians and Greeks. By the 1st millennium BC both Arabians and Indians were familiar with, and exploiting, the monsoon winds to cross the Indian Ocean instead of laboriously following the coast. These winds carried them east in the summer, down the Red Sea and across to India, while the northeast monsoon in the autumn carried vessels westward from India and down the African coast. It was not until the final centuries BC, however, that the Greeks and Romans also became acquainted with the monsoon winds. The volume of Roman traffic in the Indian Ocean greatly increased during the reign of Emperor Augustus (27 BC–AD 14), with perhaps over 100 ships setting out from the Red Sea in a single year.

A Greek sailing manual of around 60 AD, *The Periplus* of the Erythraean Sea (Indian Ocean), has provided a wealth of information on trade in this area. Alexandria was the starting point for most east- and southbound trade: here the bulk of cargoes were assembled and shipped down the Nile as far as Koptos, where they were taken by camel to either Myos Hormos or Berenice on the Red Sea. Some expeditions travelled south as far as Rhapta on the coast of East Africa, obtaining ivory, tortoise-shell and incense – a round trip of two years because of the timing of the winds.

Others made the more dangerous ocean crossing to India, where they exchanged gold, wine, manufactured goods and raw materials for gems, fine Indian cotton textiles and garments, Chinese silks, spices, aromatics and drugs. On the return journey they would stop at Kane and Muza to obtain frankincense and myrrh, reaching Alexandria within a year of departure. Arab and Indian merchants also still plied these routes. Unlike the Romans (whose trade was in low-bulk, high-value commodities, carried directly between their source and the Roman world), other Indian Ocean traders dealt in everyday commodities such as grain, foodstuffs and ordinary textiles and might trade in any port.

A variety of routes linked the countries of Asia, East Africa and the Mediterranean. Long-established routes through the Gulf and across the Iranian Plateau flourished during the 1st millennium BC under the Achaemenids and their Hellenistic successors. From the 2nd century BC the newly established Chinese trade route across Central Asia linked with these existing routes, while Arabs and Indians operated sea trade across the Indian Ocean, and desert caravans carried incense from southern Arabia via the Nabataean state to Rome. By the 1st century AD hostility between the Parthian and Roman empires had closed the overland route through Persia, and the Romans became directly involved in Indian Ocean trade. Chinese goods reached India via the Silk Road and indirectly by sea via Southeast Asia; from here they were taken by Roman shipping across the Indian Ocean, along with Indian goods. The Axumite kingdom benefited from this shift, becoming a major producer of incense, while the Arab states that had operated the overland caravans declined.

## THE ROMAN EMPIRE 500 bc-ad 400



▲ Skilful political manoeuvring helped Octavian (Augustus) to secure victory over his rivals in the struggle to succeed his uncle Julius Caesar. Augustus used his position of supreme power well, enacting a raft of important legal, economic, social and administrative reforms, reviving traditional religious beliefs, encouraging the arts, and constructing and restoring many public buildings in Rome.

The Roman Empire was the first state to bring unity to much of Europe. From the cold hills of southern Scotland to the deserts of North Africa, Rome introduced a common culture, language and script, a political system that gave equal rights to all citizens, a prosperous urban way of life backed by flourishing trade and gariculture, and technical expertise that created roads, bridges, underfloor heating, public baths and impressive public buildings, some of which survive today. Roman culture also spread to lands beyond the imperial frontier, influencing among others the Germanic barbarians who later overran the empire but who would eventually perpetuate many of its traditions and institutions, notably through the medium of the Christian Church. The classical world was the cradle of European civilization: if Greece shaped Europe's culture, Rome laid its practical foundations. Throughout Rome's mighty empire, science was applied for utilitarian ends, from underfloor heating to watermills, aqueducts and an impressive road network. Rome bequeathed to posterity its efficient administration, codified laws, widespread literacy and a universally understood language. It also adopted and spread Christianity, for which it provided the institutional base.

The city of Rome developed in the 7th and 6th centuries BC from a number of settlements spread over seven low, flattopped hills. Ruled by kings until about 500 BC, it then became a republic governed by two annually-elected consuls and an advisory body, the Senate. Around the same time Rome defeated the tribes in the surrounding area and gradually expanded through Italy: in the Latin War (498–493 BC) it crushed a rebellion of the Latin tribes, incorporating them in a pro-Roman League, and by the 3rd century BC it had overrun the Greek-influenced civilization of the Etruscans, famous for their fine pottery.

Vietory over the Samnites in 290 BC led to a confrontation with the Greek colonies in southern Italy, whose defeat in 275 BC gave Rome control of the entire Italian peninsula. To strengthen its grip on the conquered territory, colonies were founded and settled by both Roman citizens and Latin allies. Swift access to these colonies was provided by an extensive road network, created from the late 4th century BC and greatly extended during the 2nd century BC.

#### **EXPANSION BEYOND ITALY**

The first confrontation outside Italy was against the Carthaginians, who saw their commercial interests in Sicily threatened by Rome's expansion. During the three Punic Wars (264–241, 218–201, 149–146 BC) Rome seized territory formerly held by the Carthaginians (Sardinia, Corsica, Spain and the tip of northern Africa), but also suffered its worst defeats. In 218 BC the Carthaginian general Hannibal crossed the Alps and obliterated the Roman army at Lake Trasimene (217 BC) and at Cannae (216 BC). To withstand the Carthaginians, Rome had constructed its first fleet around 260 BC and became a maritime power with control over a Mediterranean empire that incorporated the former Hellenistic kingdom of Macedonia (pages 42-43) from 148 BC and Pergamum from 133 BC. As a result, Greek culture began to exert a powerful influence on Roman life and art.

The newly acquired provinces  $(map \ 1)$  created the opportunity for individuals to make a fortune and forge a loyal army. One of these new powerful commanders, Pompey (106–48 BC), conquered Syria, Cilicia, Bithynia and Pontus, while Julius Caesar (100–44 BC) annexed Gaul and expanded the African province.

TARRACONENT

MAURETANIA CAESARIET

Caesar's influence had grown to such an extent that the Senate saw its position threatened and ordered him to disband his army in 49 BC.

Caesar disobeyed and crossed the Rubicon River – in defiance of the law that forbade a general to lead his army out of the province to which he was posted – and ruled Rome as a dictator until he was assassinated in 44 BC. Caesar's adoptive son Octavian (63 BC–AD 14) officially restored the Senate's powers, nominally taking up the position of *princeps* (first citizen) while gradually increasing his authority. In 27 BC he was awarded the title "Augustus" ("revered one"), and this date is usually taken as the start of the imperial period.

Augustus's reign brought a period of peace and stability, the so-called *Pax Romana*, which would last until AD 180. His main military efforts were aimed at creating a fixed and easily defensible border for his empire (map 2). Augustus conquered the entire area up to the River Danube, which, together with the River Rhine, formed his northern border. In the east the frontier was less well defined and was controlled more by political means, such as alliances with neighbouring kingdoms.

Augustus also annexed Egypt, Judaea and Galatia and reorganized the legions left by his predecessors, keeping a firm grip on those provinces that required a military presence by awarding them the status of imperial province. The emperor himself appointed the governors for these provinces, while the Senate selected the governors for the others. Augustus also reorganized the navy: he based his two main fleets at Misenum and Ravenna to patrol the Mediterranean against pirates, while smaller fleets were stationed within the maritime provinces to guard the borders.

#### **ROMAN TRADE**

Jorbs

SARDINI

Trade flourished under Augustus's rule. The military infrastructure such as sheltered harbours, lighthouses and roads greatly benefited commercial activity, and the presence of Roman soldiers in faraway provinces further encouraged long-distance trade (map 3). Gradually, however, the provinces became economically independent: they started to export their own products and eventually, during the 3rd century, began to deprive Rome of its export markets.

 1 THE ROMAN EMPIRE AD 106

 Imperial frontier AB 106

 Romon expansion to 201 ac

 Ramon expansion 201–100 ac

 Romon expansion 100 – 44 ac

 Romon expansion 100 – 44 ac

 Romon expansion 140 – 44 ac

 Romon expansion 44 ac – 40 14

 Romon expansion A0 14 – 96

 Romon expansion A0 14 – 96

 Romon expansion A0 96–106

 GAL

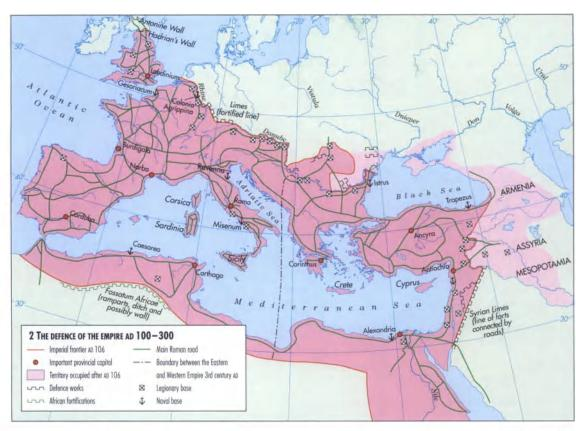
 GAL

 Romon province

 Agri

 Romon provincial capital

CYRENAICA



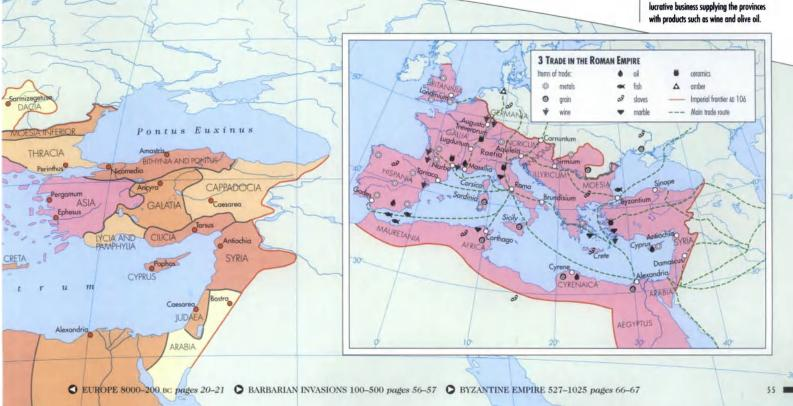
#### ◄ Unlike his acquisitive predecessor Trajan, Emperor Hadrian concentrated on reinforcing the previous Roman limes, or frontiers. He strengthened the Agri Decumates limes between the Rhine and the Danube with a wooden palisade and numerous forts and is thought to have started work on a mudbrick wall and ditch which was to become the African frontier, the fossatum Africae. He built the first stone wall to secure the British frontier – a second was later constructed by Antoninus (r. 138–161) – and also reinforced Trajan's work on the Syrian limes, a policy later continued by Diocletion.

#### THE EMPIRE AFTER AUGUSTUS

Some of Augustus's successors attempted to enlarge the empire, others to consolidate existing territory. Whereas Tiberius (r. AD 14–37) refrained from any expansion, Claudius (r. 41–54) annexed Mauretania, Thrace, Lycia and parts of Britain, while Vespasian (r. 69–79) conquered the "Agri Decumates" region. Under Trajan (r. 98–117) the empire reached its maximum extent, including Arabia and Dacia by 106. Trajan subsequently subjugated Armenia, Assyria and Mesopotamia, but these conquests were soon abandoned by Hadrian (r. 117–138).

Under Diocletian (r. 284-305) the empire was divided into Eastern and Western parts, each ruled by an "Augustus", while the provinces were replaced by a massive new bureaucracy and the army was greatly extended. However, the resignation of Diocletian in 305 was followed by chaos – out of which, in 312, Constantine (r. 306–337) emerged victorious in the West. In 324 he reunited the empire and made Christianity the official religion, and in 330 he established a new capital at Constantinople. Following his death in 337 the empire was divided and reunited several times before it was permanently split in 395. The sacking of Rome by the Visigoths in 410 (pages 56–57) signalled the end of the Western Empire; to the east, the empire was to continue in the guise of the Byzantine Empire until 1453.

▼ During the reign of Augustus trade became Rome's lifeline. To feed its rapidly expanding urban population, it depended on the import of corn — first from Sicily, later from Africa and Egypt — and to suit the tastes of Rome's "nouveaux riches" luxury goods were imported from even further afield — silk from China, hair for wigs from Germany, ivory from Africa. However, the traffic was two-way: during the 1st century AD, for example, Rome developed a lucrative business supplying the provinces with products such as wine and olive oil.



## BARBARIAN INVASIONS OF THE ROMAN EMPIRE 100–500



▲ Roman legionaries were first called upon ro defend the empire against a serious threat from the Germanic tribes in the 2nd century AD — the date of this Roman stone relief.

▼ From the pages of *Germania* by the Roman historian Cornelius Tacitus (55–120) there emerges a clear picture of the Germanic world of the first century AD, comprising a multiplicity of small political units, with any larger structures being little more than temporary tribal confederations. By the 350s, however, long-term processes of social and economic change (largely the product of extensive contacts with the Roman Empire) had created a smaller number of much more powerful groupings. Of these the Gotones (Goths), then based in Poland, would have the biggest impact on Rome and its European dominions. Throughout its history the Roman Empire suffered frequent small-scale raids along its European frontier, but major invasions were rare. In the early 1st century AD a defensive alliance to resist Roman aggression had been formed under the leadership of Arminius, a chieftain of the Cherusci – one of a host of minor political units that comprised the Germanic world at this time (map 1).

However, the first large-scale invasion of the Roman Empire did not occur until the 160s, when the movement of Gothic and other Germanic groups from northern Poland towards the Black Sea led to the Marcomannic War. Recent archaeological investigations have revealed the spread of the so-called Wielbark Culture south and east from northern Poland at precisely this period (map 2). Another time of turmoil followed in the mid-3rd century, associated with Goths, Herules and others in the east and Franks and Alemanni in the west. Archaeologically, the eastward moves are mirrored in the creation and spread of the Goth-dominated Cernjachov Culture in the later 3rd century. None of this, however, amounts to a picture of constant pressure on the Roman Empire.

Relations between the empire and the peoples beyond its borders, whom the Romans regarded as uncivilized "barbarians", were not all confined to skirmishing and warfare. Numerous individual Germans served in Roman armies, while Roman diplomatic subsidies supported favoured Germanic rulers. Some important trading routes also operated, such as the famous amber route to the Baltic (*pages 38–39*), and there was a steady flow of materials (timber, grain, livestock) and labour across the border.

These new sources of wealth – and in particular the struggle to control them – resulted in the social, economic and political transformation of the Germanic world. By the 4th century the many small-scale political units, which had relatively egalitarian social structures, had evolved into fewer, larger and more powerful associations that were dominated by a social elite increasingly based on inherited wealth. The main groups were the Saxons, Franks and Alemanni on the Rhine, the Burgundians and Quadi on the



middle Danube, and the Goths on the lower Danube (*map* 2). None had the power to stand up to the empire on their own, but neither was Roman domination of them total, the Alemanni even seeking to annex Roman territory in the 350s and dictate diplomatic terms.

#### THE ARRIVAL OF THE HUNS

The prevailing balance of power was transformed some time around 350 by the arrival on the fringes of Europe of the Huns, a nomadic group from the steppe to the east (map 3). By 376 the Hunnic invasions had made life intolerable for many Goths and they had started to move westwards. Three groups came to Rome's Danube frontier to seek asylum: one group was admitted by treaty, a second forced its way in, and the third, led by Athanaric, sought a new home in Transylvania. Goodwill was lacking on both sides, however, and the two admitted groups became embroiled in six years of warfare with the Roman Empire.

A huge Gothic victory won at Hadrianople in 378 convinced the Roman state of the need to recognize the Goths' right to an autonomous existence – a compromise confirmed by peace in 382. In the meantime the Goths under the leadership of Athanaric had in turn forced Sarmatians onto Roman soil, Taifali barbarians had crossed the Danube to be defeated in 377, and numerous groups of Alans had begun to move west, some being recruited into the Roman army in the early 380s. In 395 the Huns made their first direct attack on the empire, advancing from the area northeast of the Black Sea (where the majority were still based) through the Caucasus into Asia Minor.

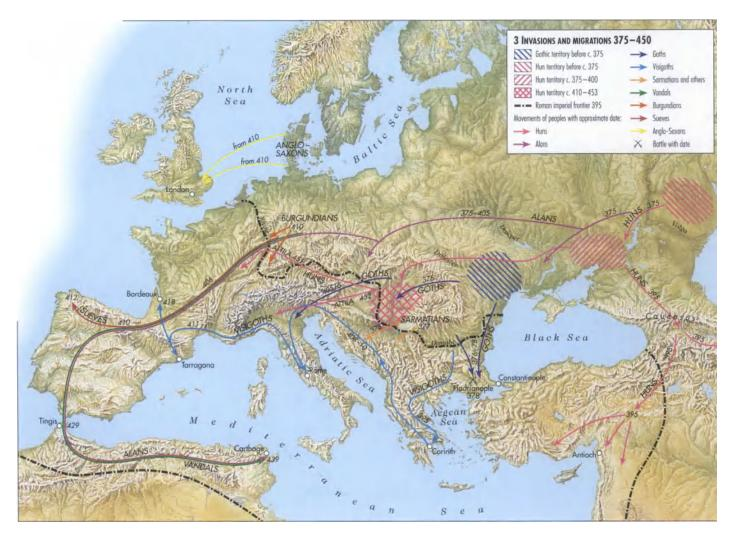
The division of the Roman Empire into the Western and Eastern Empires in 395 (pages 54–55) was soon followed by further invasions (map 3). In 405–6 Goths under the leadership of Radagaisus invaded Italy, and while he was defeated and killed in the summer of 406, many of his followers survived to be sold into slavery or incorporated into the Roman army. At the end of 406 another large group of invaders – mainly Vandals, Alans and Sueves – crossed the Rhine. It is likely that, as with the invaders of the 370s, they were fleeing from the Huns, who by around 420 were established in modern Hungary, the subsequent centre of Hunnic power (pages 76–77).

#### THE COLLAPSE OF THE WESTERN EMPIRE

By around 410 numerous outsiders were established within the Roman Empire in western Europe. The Vandals, Alans and Sueves had pillaged their way to Spain (map 3), and



▲ The Romans regarded all peoples outside their empire as inferior, referring to them as "barbarians". There were two main groups: first, the largely Germanicspeaking settled agriculturalists of central and eastern Europe; second, the nomadic steppe peoples belonging to various linguistic and ethnic groupings who periodically disturbed the eastern fringes of continental Europe.



the Goths, who had crossed the empire's frontier in 376, had moved to Italy under the leadership of Alaric. Here they were reinforced by the former followers of Radagaisus to create the Visigoths. They sacked Rome in August 410, but by 420 the Romans had forced them to accept settlement in Aquitaine on compromise terms. Rome had also counterattacked in Spain, where one of the two Vandal groups and many Alans were destroyed, before the death of Emperor Honorius in 423 led to ten years of internal political strife which crippled the empire's capacity for action. During this period the Vandals and Alans, now united under Geiseric, seized the rich lands of North Africa, while eastern Britain fell decisively under the sway of Anglo-Saxon invaders.

The losses in Britain, Aquitaine, Spain and North Africa fundamentally eroded the power of the Western Empire. Essentially, it maintained itself by taxing agricultural production, so that losses of land meant losses of revenue. Tax-raising in northern Gaul was periodically disrupted by Franks and others. By 440 the Western Empire had lost too much of its tax base to survive. It was propped up for a generation, however, through a combination of prestige (after 400 years it took time for the empire's contemporaries to realize that it was indeed at an end), support from the Eastern Empire, and temporary cohesion fuelled by fear of the Huns, whose empire reached its peak under Attila in the 440s.

The collapse of Hunnic power in the 450s, however, heralded Roman imperial collapse. New kingdoms quickly emerged around the Visigoths in southwestern Gaul and Spain, and the Burgundians in the Rhône Valley, where they had been resettled by the Romans in the 430s after being mauled by the Huns. At the same time the Franks, no longer controlled by the Romans, united to create a kingdom either side of the Rhine (*pages* 74–75). The end of the Huns also freed more groups to take part in the shareout of land (map 4). Lombards and Gepids took territories in the middle Danube, and Theoderic the Amal united Gothic renegades from the Hunnic Empire with other Goths serving in the Eastern Roman army. This new force, the Ostrogoths, had conquered the whole of Italy by 493.



▲ In the 5th century a combination of fear of the Huns (especially for the Visigoths, Vandals, Alans, Sueves and Burgundians) and opportunism (notably for the Anglo-Saxons, Franks and Ostrogoths), prompted a series of militarity powerful outsiders to carve out kingdoms from the territory of the waning Western Roman Empire. To protect their estates, the basis of their wealth, many local Roman landowners decided to come to terms with the invaders, with the result that the successor kingdoms all acquired some important vestiges of Roman institutions and culture.

◄ The frontiers that replaced the divisions of the Western Roman Empire by 500 were far from fixed. For example, in the 6th century the Frankish kingdom grew apace, the Ostrogoths were destroyed by the Byzantine emperor Justinian, and the rise of the Avars prompted the Lombards to invade northern Italy in 568.

## THE MEDIEVAL WORLD

Humans already occupied much of the globe by the year 500. Over the next thousand years the spread of intensive food production enabled their numbers to continue rising and a growing area to become more densely occupied. As a result, states and empires and other complex forms of socio-economic organization developed in almost every continent. Foremost in terms of wealth, population and technological achievement was China.



A number of intensive methods of cultivation had been developed before 500. However, the medieval period witnessed the spread of such methods over an ever-expanding area, dramatically increasing outputs in parts of Africa by the 8th century, in eastern Europe by the turn of the millennium, and in some regions of North America throughout the centuries up to 1500 (map 1). Depending on the environment, different crops were involved: sorghum and millet in Africa, wheat in Europe, and maize, beans and squash amongst others in North America.



At the same time new intensive farming regimes were developed which tackled the problem of sustaining soil fertility in the face of continuous use. In medieval Europe an unprecedented level of central planning evolved, based on the manor. This made possible economies of scale in the use of expensive items (such as draught animals and iron tools) and the implementation of a new strategy for raising production while maintaining fertility – the three-year rotation system. Wheat was grown in one year, beans and other legumes to restore nitrogen to the soil were grown in the next, and the land was allowed to lie fallow in the third.

On the basis of such advances, populations often grew dramatically. In England, for example, the figure of just over one million in about 500 nearly quadrupled to over four million before the Black Death (bubonic plague) took its dreadful toll across Europe in 1347–52, while China's population under the dynasties of the Tang (618–907) and Song (960–1279) increased from just over 50 million in the mid-8th century to over 100 million in the late 13th century.

Food production and populations did not always increase, however. Where a figure seems to have reached its optimum under a precise set of environmental conditions, a period of depletion often followed. In Mesoamerica, for example, the

► Between 500 and 1500 intensive forms of agriculture developed in many parts of the world, but the vast grasslands of the Eurasian steppe continued to be populated by horse-breeding pastoralist nomads and seminomads. Riding eastwards and westwards from Central Asia, they frequently raided the lands of permanently settled peoples who increasingly used the plough to cultivate their fields.

► The West African citykingdom of Benin — renowned partly for the brass heads of which this is an example developed from the 13th century as an important centre of trade. It was at the southern end of a network of trade routes across the Sahara, some of which had existed for many centuries but did not become important until the 9th century when Muslim merchants in North Africa began to travel southwards. "Maya Collapse" of the 9th century, when the population dropped dramatically from almost five million in the Yucatán Peninsula alone, can at least partly be attributed to degradation of the land caused by intensive agriculture coupled with a reduction in rainfall. In western Europe it is possible that the impact of the Black Death – which reduced the population by between a quarter and a half – may have been intensified because numbers had in places already passed the point of sustainability for the agriculture of the time.


#### THE SPREAD OF WORLD RELIGIONS

The Black Death was seen by the Christian population of Europe as God's punishment for their sins. Christianity won an increasing number of adherents in Europe during the medieval period, while Buddhism spread to East and Southeast Asia. In India, the land of Buddhism's birth, Hinduism revived, particularly in the south.

In the 630s the new religion of Islam emerged in the Arabian Peninsula and through military conquest rapidly took hold of the Middle East, North Africa and parts of Europe. It reached the limits of its westward expansion in 732, when a Muslim army was defeated at Poitiers in central France. However, over the following centuries the states and empires of Islam frequently inflicted defeats on Christendom. At the end of the 13th century the Mamluks of Egypt and Syria completed their recapture of the Holy Land (Palestine) from the Latin Church and in 1453 the Ottoman Turks finally succeeded in capturing Constantinople capital of the Orthodox Church. Islam also eclipsed Zoroastrianism in southwest Asia, pushed Hinduism back in India from the 1190s, and spread into Central Asia through the conversion of the Mongols from the late 13th century.

#### **TOWNS AND TRADE**

In the ancient world much effort was devoted to building and adorning cultural and ceremonial capitals such as Babylon, Athens, Rome and Constantinople. The medieval period too saw the construction and expansion of such cities. In China, Chang'an was adopted by the Tang dynasty as their capital and was developed to cover an area of 77 square kilometres (30 square miles), with a population of about one million in the 7th century. With Baghdad, the Muslim Abbasids founded what was to become probably the world's largest city in the early 9th century, with an area of 90 square kilometres (35 square miles). The Muslims also oversaw the development of some of Europe's largest cities at this time - notably Córdoba and Seville in Spain and Palermo in Sicily. It was not until the 12th century that the towns of Latin Christendom really began to grow, the larger among them - such as Paris and Cologne - building magnificent churches, town halls and palaces.

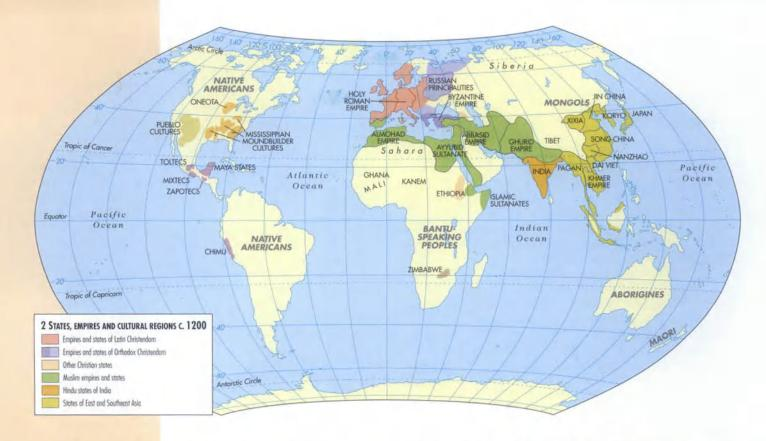


By 1500 only a tiny proportion of the world's population lived in large cities. In Europe, for example, just three million out of an estimated total of 80 million lived in cities with over 10,000 inhabitants. The characteristic form of medieval urbanism everywhere was the modest market town, evolved as a service centre for the local agricultural economy. It was a place where surplus crops could be exchanged for other foodstuffs and goods, making it possible to grow a wider range of crops suited to local soils. It was also home to a variety of specialist craftsmen, whose various wares (tools, leather goods, ceramics, and so on) were made for sale to the rural population.

Throughout the medieval period agriculture was the occupation of the vast majority of people. From the 10th century it was made more productive in Europe partly by the introduction of the three-year rotation system and improvements in the design of the plough. However, the pattern of life continued much as it always had, dictated by the seasons. This 15th-century illustration of ploughing the fields and sowing the winter arain in October is taken from a Book of Hours (Les Três Riches Heures du Duc de Berry), which was produced by the Franco-Flemish Limbourg brothers. Like many medieval calendars, the book illustrates the changing occupations of the months, from sowing to harvesting.

♥ China's cities were among the most impressive of the medieval world. A busy street scene is depicted in this 12th-century illustration of Kaifeng, capital of the Song dynasty between 960 and 1126. Attacks from the north by the Jurchen then led to the adoption of the more southern Hangzhou as the Song capital. With its estimated population of one and a half million, Hangzhou became a symbol of a golden age in China's history.





▲ States and empires continued to rise and fall in the medieval period. Many of those in Eurasia in 1200 were to be overwhelmed by the destructive conquests of the Mongols in the13th century.

▼ The Byzantine Emperor Justinian I (r. 527–65) attempted to recreate the Roman Empire of the 4th century, before it was divided into Eastern and Western parts. Among his conquests were Italy, where he adopted the city of Ravenna as the imperial capital and did much to adorn it. This 6th-century mosaic in the Church of San Vitale shows the Empress Theodora with her attendants. The development of market towns was a clear sign of growing sophistication in rural economies, where specialization and exchange (developed in many parts of Asia, Europe, Mesoamerica and South America well before 500) replaced selfsufficiency as the basis of agricultural production. During the medieval period they spread across Europe and came to play an important role in the economies of both West and East Africa.

Some towns also serviced regional and longdistance trade based largely on linking contrasting ecological zones and dealing in items that were perceived as luxuries – notably metals, clothing materials and spices. From the later 8th century the Viking merchants of Scandinavia linked the fur-producing forests of subarctic regions with the wealthy cities of the Middle East, while from the 9th century a growing trans-Saharan trade moved gold, ivory and slaves between West Africa and the Muslim north African coast. Trade in a variety of



items, including metalwork, stones and cacao, continued to flourish in Mesoamerica, as did the movement of silks and spices along the highways of Central Asia until the nomadic Mongol hordes created havoc there in the 13th century.

#### STATES AND EMPIRES

Much of the new food surplus was now used to support people performing a range of specialist functions, many of which were not directly concerned with traditional forms of economic activity. The number of religious specialists grew as Christianity joined Buddhism in generating numerous monastic communities. Most specialists, however, were associated with the spread of states and empires (map 2). A class of literate bureaucrats – devising and administering laws and gathering taxes – became a feature of the majority of medieval states. Long established in parts of Asia, such people became central to the functioning of many European states from the 12th century.

Another specialist, even more widespread, was the warrior. The Chinese Song Empire was sustained by huge armies, supported by taxes raised from a dependent rural populace, while in Japan the *samurai* became a socially dominant military aristocracy in the first half of the 2nd millennium. The great empires of Mesoamerica and South America were similarly built around large bodies of specialist warriors. In Europe an elite knightly class developed from the late 11th century, eclipsing the more widely spread military obligations of earlier centuries. For 200 years these knights provided the backbone of the crusader armies that set out to recover and protect the Holy Land from the Muslims.

Medieval state structures took many forms. Some were extremely loose associations, such as the merchant communities of Viking Russia. While these did support a king, his rights were very limited and he and his fellow merchant oligarchs did little more than exact relatively small amounts of tribute from largely autonomous Slav subjects.

The feudal states of western Europe, by contrast, supported an oligarchic landowning elite who exercised tight controls over their peasantry. The kings, however, again had restricted powers; it was only the development of royal bureaucracies after about 1200 that allowed them to exploit their kingdoms' taxable resources more effectively.

The vast Chinese empires were organized on yet another basis, with an oligarchy of bureaucratic families competing for power and influence through a governmental system which they entered via civil service examinations. Some Mesoamerican states, such as those of the Maya, also had literate bureaucracies, while in the 15th century even the non-literate Incas in South America used their *quipus* (knotted strings) for the record-keeping vital to any dominant imperial power.

The history of medieval empires and states was never confined to armies, bureaucracies and dominant elites. Nearly all displayed progress in art, music, architecture, literature and education. Elites everywhere patronized the arts and sponsored entertainments, as surviving examples from imperial China, Moorish Spain, early Renaissance Italy and many other places testify.

Sometimes these cultural spin-offs marked advances in themselves. In the 8th century, for example, the monasteries of Carolingian Europe produced a cursive form of writing that accelerated manuscript production for the remainder of the medieval period, and in early 15th-century Korea the world's first system of moveable metal type for book printing was introduced.

#### **BROADENING HORIZONS**

During the prehistoric period humans had become widely dispersed as they had colonized the globe. Nevertheless, many groups had maintained contacts with their neighbours, exchanging ideas and materials. The development of civilizations from the 4th millennium BC saw the establishment of direct political and trade links between geographically distant regions. Such links increased very noticeably during the medieval period, in line with advances in nautical technology.

At the turn of the millennium Viking adventurers combined the sail power and hull strength of their ships to forge the first tenuous links across the Atlantic to America. More substantial connections were developed by Muslim traders who in their dhows exploited cyclical winds and currents to expand the triangular trade that had existed since the 1st century AD between the Red Sea, East Africa and India. Beyond India the trade network extended as far east as China, from where in the early 15th century expeditions sailed to Southeast Asia and Africa. Their ships were five times the size of the Portuguese caravels in which the northwest coast of Africa was explored from 1415.

While ocean travel would produce maritime empires outside the Mediterranean only after 1500, land empires continued to ebb and flow in the medieval period, with some covering vast areas. Successive Chinese dynasties controlled states often larger than modern China. In the 7th century the power of the Western Turks ran from the borders of China to the fringes of eastern Europe, and in the 13th century the nomadic Mongols conquered a vast area of Eurasia to create the largest land empire the world has ever seen.

Political, economic and cultural ties between states all burgeoned in the medieval period, accelerating the process of making the world a "smaller" place. However, as well as generating new wealth and cultural stimulation, interaction across Eurasia brought the plague to Europe – to particularly devastating effect in the 14th century. The medieval world was a place in which empires were established and sustained by bloodshed, great art often flourished because of unequal distributions of wealth, and the triumph of Christianity and Islam came at the cost of widespread persecution.



▲ In common with the other world religions, Islam generated its own style of art and craftsmanship — of which this 14th-century mosque lamp is an example. Geometric and floral patterns adorned the walls of mosques and secular buildings, as well as pottery, glass and metalwork.

✓ Ankgor Wat, built in the 12th century, is perhaps the most impressive of the Hindu and Buddhist temple complexes that survive among the ruins of Angkor in Cambodia. Angkor was the capital of the Khmer Empire, which emerged in the 9th century and dominated mainland Southeast Asia for over 400 years.



### **RELIGIONS OF THE MEDIEVAL WORLD** 600–1500



▲ The magnificent temple complex of Borobudur in central Java was built between 750 and 850 as an expression of devotion to Mahayana Buddhism. This carving adorns one of the temple walls.

▼ The rise of Islam from the 630s cut a swathe across the Christian Mediterranean world. By way of compensation, missionary Christianity spread ever further into northern and eastern Europe, while minority Christian regions survived in Central Asia, the Middle East and northeast Africa. Meanwhile Buddhism, marginalized in the subcontinent of its birth, extended ever further north and east, into Tibet, China, Southeast Asia, Korea and, finally, Japan. In Southeast Asia it faced in turn a challenge from Hinduism and then from Islam. In the period 600–1500 AD all the great world religions extended their sway. Buddhism, Christianity and Islam were ultimately the most successful (map 1), but the older tenets of Judaism and Brahmanical Hinduism still found converts. Other ancient systems were threatened: Hellenism, the sophisticated neo-Classical philosophy of the Mediterranean world, survived only in a subordinate role, while localized "pagan" traditions and preliterate belief systems often disappeared when challenged persistently by a missionary religion such as Buddhism or Christianity – particularly if it enjoyed the backing of a government.

#### THE IMPACT OF ISLAM

Islam emerged in the 7th century as a mass movement of devout converts to the Koranic revelation (pages 68-69), men who employed warfare to help win adherents from Christianity, Judaism, Hinduism, Buddhism and the older localized faiths. It fractured the cultural unity of the Christianized Roman Mediterranean and totally eclipsed Zoroastrianism in Persia. Islamic secular culture absorbed Classical, Zoroastrian and Hindu traditions as well as those of the Arabian Desert. However, the global expansion of the Islamic world (Dar al-Islam) brought subdivision and even schism. The Islamic sunna (code of law) was variously interpreted, often regionally, by four separate law schools. Shiite partisans of dynastic leadership split right away from the consensual Sunni tradition and developed their own conventions. By the time Islam reached the Danube in Europe, the Niger in West Africa and the Moluccas in Southeast Asia in the 15th century, it was far from cohesive.

#### THE CHANGING FACE OF CHRISTIANITY

Although Christian minorities held on in Egypt, the Middle East and Central Asia (map 2), "Christendom" became increasingly identified with Europe, where both the Western (Latin) and the Eastern (Greek or Orthodox) traditions compensated for their losses to Islam by vigorous and some-

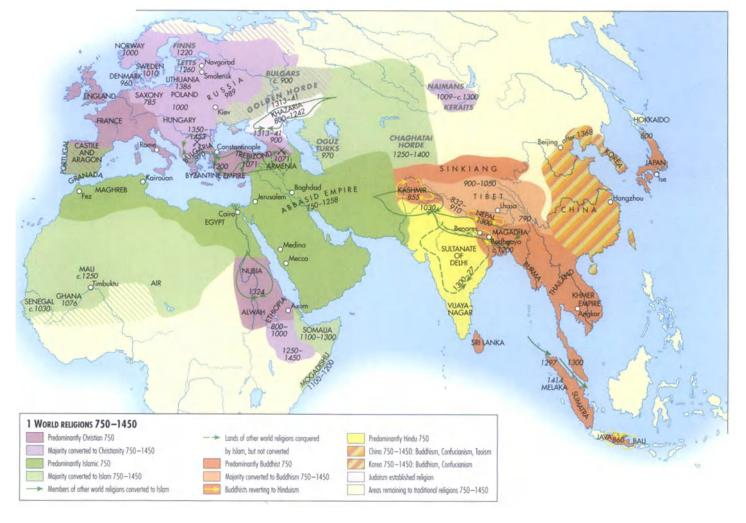
times competitive missionary activity. Latin Christianity won over Germanic-speaking peoples and their central European neighbours, while large areas of the Balkans and eastern Europe were converted to Orthodoxy. After centuries of intermittent disagreement between the Latin and Greek Churches, the Great Schism of 1054 finally brought about the divide between Catholicism and Orthodoxy.

The crusades of 1095–1291 to the Holy Land were essentially counter-productive (*pages 94–95*). They put Muslims forever on their guard against Latin Christendom and may have added to the pressure on communities of oriental Christians to convert to Islam. Militant Latin Christendom was more successful in the Baltic region and the Iberian Peninsula, where the later medieval period saw the political reconquest of all Moorish territory. By 1500 Spain had become a launchpad for transatlantic ventures and the transmission of Christianity to the New World.

#### THE SPREAD OF BUDDHISM OUTSIDE INDIA

Buddhism lost its western lands to Islam and it never regained any large-scale presence in India, the subcontinent of its birth, where the mainstream Hindu tradition predominated alongside what remained of the Jain faith. Buddhist numbers were increasingly concentrated in lands to the east and north and, paradoxically, Buddhist strength was at its greatest where there was ideological power-sharing with other faiths – the case in both China and Japan (map 3).

In China the secular philosophy of Confucianism was revitalized during the Tang dynasty of the 7th to 9th centuries, retaining its classical status and control of the education system. It offered moral and intellectual guidelines for a life of public service, virtuous prosperity and happiness to members of the scholar gentry, including the "mandarins" of the Chinese civil service. Buddhism remained – like the indigenous Chinese philosophy or "way" of the Dao (Tao) – as an alternative, culturally sanctioned code, appealing to those who could never hope to



achieve the Confucian scholarly ideal or who found its secular priorities unsatisfying.

In Japan Buddhism had been adopted from China by the 6th century. It became remarkably pervasive and was intellectually and spiritually creative, bringing literacy to the whole country – but it never ousted Kami (Shinto), a traditionalist compendium of reverence for nature, land and state which remained intrinsic to Japanese cultural identity.

#### ORGANIZATIONAL AND CULTURAL PARALLELS

Despite profound divergences in creed and world outlook, the major medieval faiths had organizational and cultural parallels. All had "professional" adherents who adopted a consciously devout, disciplined or even ascetic way of life. While the reclusive tradition of withdrawal to the wilderness pervaded a range of religious cultures, hermits and wandering "holy men" were never as influential as members of disciplined religious orders and brotherhoods. The Sangha (monastic order) was central to the life of the Buddhist world and included nuns; the Persian Sufi movement was vital to the spread of Islam among the ordinary people; the great Benedictine houses of western Europe preserved a cultural and political inheritance through centuries of feudal disorder - as did, in a similar political context, the great Buddhist houses of medieval Japan. However, when mendicancy appeared in the West, with the establishment in the 13th century of wealthy orders of friars, it was very different from the contemplative and ascetic mendicancy of the East.

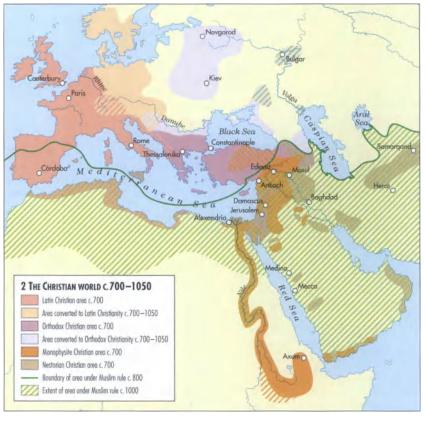
Medieval religions offered practical services to state and society. In many countries the educated clergy were the only people able to write and therefore worked as official scribes. Churches, mosques and temples operated a broadcasting system and communications network, and pilgrims and travellers could expect hospitality from religious foundations. Members of many religious communities were adept at acquiring communal or institutional (as distinct from personal) wealth. They could operate as financiers and at the same time expand their sphere of influence; thus Hindu temples were the banks of South India and 15th-century Portuguese overseas enterprise was funded by the crusading Order of Christ.

Much of the ritual year was defined by medieval religion and, where communal prayer was an obligation, the hours of the day. The spires, domes and towers of religious architecture dominated the skylines of major cities. Yet remote regions retained old beliefs and customs: there were fringe areas in Mesopotamia where sects clung to the traditions of the temples as late as the 11th century, and the 14thcentury traveller Ibn Battutah found West African Muslims, even some of those who had made the pilgrimage to Mecca (the *hajj*), amazingly relaxed in their religious observance.

#### CHALLENGES TO THE ESTABLISHED RELIGIONS

Challenges to the established religions came from within rather than from residual "old beliefs". The Buddhist world, for example, saw the development of eccentric and magical practices on the margins of the Tantric tradition, while early Islam experienced a succession of breakaway movements from the mainstream Sunni community - Kharijite, Ibadhi and a range of Shiite alternatives. In the Christian world many "heresies" countered established orthodoxy. Medieval religious culture was not necessarily intolerant: pilgrimage. a universal form of devotion, could be a mind-broadening experience, and different religions were sometimes capable of coexistence and even co-operation. For example, in the 13th century, at the height of the Christian reconquest of Moorish territory in Spain, Santa Maria La Blanca in Toledo functioned peaceably as the mosque on Fridays, the synagogue on Saturdays and the church on Sundays.

The Buddhist canonical divide between the Mahayana and Theravada traditions continued to follow Asia's cultural and ethnic faultlines. Wherever it took root in Southeast Asia, such as Annan (Vietnam), the Mahayana tradition was widely regarded as "Chinese" Buddhism, while recognition of the Theravada tradition was associated with independence from the influence of Chinese culture.



▲ The last three centuries of the first millennium AD saw the steady development of a deep and lasting cultural divide — between an Eastern, Greek-rooted Orthodox tradition and a Western, Latin-based Catholic culture. Both lost both lands and devotees to Islam in the Near East and North Africa, but resilient Christian communities continued to survive in these areas under Muslim rule.



# KINGDOMS OF SOUTHEAST ASIA 500–1500

▼ Angkorean power reached its greatest height during the reign of Jayavarman VII (r. 1181-c. 1218). His capital was Angkor, at the centre of which was Bayon, a huge pyramidical temple and one of more than 900 Buddhist temples built by Khmer rulers from the 9th century onwards. While the Angkhorean mandala dominated the mainland of Southeast Asia for four centuries, the empire of Srivijaya gradually agined control of many of the ports and polities scattered along the coasts of the archipelago. Although not the closest of these polities to the sources of major trade commodities - such as camphor. sandalwood, pepper, cloves and nutmeg -Srivijaya did have the advantage of possessing a rich agricultural hinterland.

n the 6th century Southeast Asia was a region in which warfare was endemic and the borders of political entities, known as mandalas, expanded and contracted with the power of their overlords. The influence of India was evident in the widespread practice of Hinduism and Buddhism (pages 44-45). Also evident was the influence of China, which under the Han dynasty had first begun to administer the area of Nam Viet (in what is now northern Vietnam) in 40 AD (map 1). In 679 the Chinese Tang government set up a protectorate-general in the area and the Chinese commanderies - in particular, that in Chiao-Chih became important trade centres. There were, however, many rebellions, and in 938 independence from China was secured and the Dai Viet kingdom established. To the south of Nam Viet was Champa, where fishing, trade and piracy were more important economic activities than agriculture.

#### THE KHMER KINGDOMS

In about 550 the capital of the great Hindu kingdom of Funan, Vyadhapura, was conquered by King Bhavavarman of Chen-la. Regarded as the first state of the Khmers – one





#### ▲ By the 6th century Champa included areas that had previously been part of Nam Viet to the north and the great Hindu

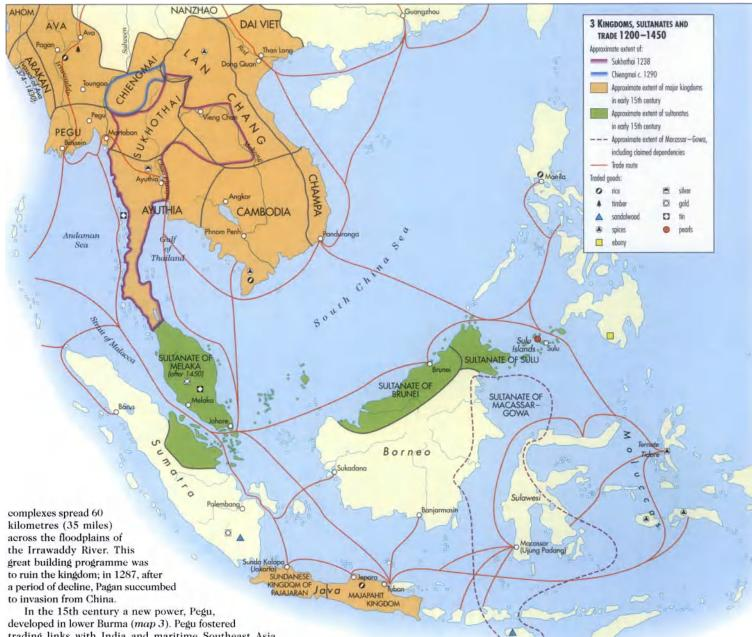
kingdom of Funan to the south. Funan was finally conquered in 550 by Chen-la, a kingdom that had once been its vassal.

of the many ethnic groups in the region – Chen-la had by the 7th century expanded its power throughout much of mainland Southeast Asia. In 802 the Khmer king Jayavarman II established the Angkorean mandala, the forerunner of modern Cambodia, which was to dominate central mainland Southeast Asia until the 13th century (map 2). His new capital at Hariharalaya was on the great inland sea of Tonlé Sap – the key to the floodwaters of the Mekong that were essential for the intensive rice irrigation schemes on which Angkor depended.

#### THAI AND BURMESE KINGDOMS

The hold of the Khmers over central mainland Southeast Asia was to be broken by the Thais. In the middle of the 7th century the Thais had formed the kingdom of Nanzhao in southwestern China. Perhaps partly due to pressure from the Chinese, they had moved south along the river valleys into Southeast Asia, conquering the Buddhist kingdom of Pyu in the middle of the 8th century. Around 860 a Thai polity in the area of modern Thailand was founded with its capital at Sukhothai (map 2). It was the first of three Thai kingdoms to emerge on the Chao Phraya River, displacing earlier Hindu kingdoms such as Dvaravati. The invasion of southwest China by Mongol forces under Qubilai Khan in 1253-54 pushed more Thais south - probably from the region of Nanzhao - and the Thai kingdom centred at Chiengmai was founded around 1275, followed further south by Ayuthia in 1350 (map 3).

The Burmese kingdom of Pagan was established shortly after Angkor emerged in Cambodia in the 9th century  $(map\ 2)$ . In 1044 Anawratha ascended the throne and did much to extend the realm of the Pagan kings, the greatest of whom was Kyanzittha (r. 1082–1112). These kings built one of the most elaborate and extensive Buddhist monuments in the world in their capital at Pagan, where vast temple



developed in lower Burma (map 3). Pegu fostered trading links with India and maritime Southeast Asia through its seaports, which included Martaban. It was also often in conflict with the inland agricultural state of Ava, which craved access to the ports controlled by Pegu. Despite occasional support from Ming China, the rulers of Ava were constantly harassed by the Shan hill peoples, culminating in the assassination of the king in 1426, and as a result Ava eventually gave up its ambitions regarding Pegu.

#### THE EMPIRE OF SRIVIJAYA

Throughout the Malaysian Peninsula and much of island Southeast Asia, maritime empires flourished. The empire of Srivijaya (c. 670–1025) (map 2), with its centre near the modern port of Palembang in Sumatra, was based on control of the resources of the forests and seas of the Indonesian archipelago. The city blossomed, its wealth reflected in ceremonial centres such as those described by the 7th-century Chinese traveller I Ching, where 1,000 priests served gold and silver Buddhas with lotus-shaped bowls.

In central Java, kingdoms had developed by the 6th century in which some of the greatest monuments of the ancient world were to be constructed (map 2). The Sailendras, one of the central Javanese royal lineages, supported Mahayana Buddhism, a patronage that found its greatest expression in the magnificent temple complex of

Borobudur, built between 750 and 850. As

well as being devout the Sailendras were aggressive warriors, and they mounted a series of seaborne expeditions against kingdoms on the mainland: Chiao-Chih in 767, Champa in 774 and Chen-la of Water in around 800. They kept control of Chen-la of Water until it was taken over by the Khmer Empire. They also held sway over large areas of Sumatra. However, after 860 control over Java moved from the Sailendras to Hindu lineages, including the builders of the great Hindu complex at Prambanan.

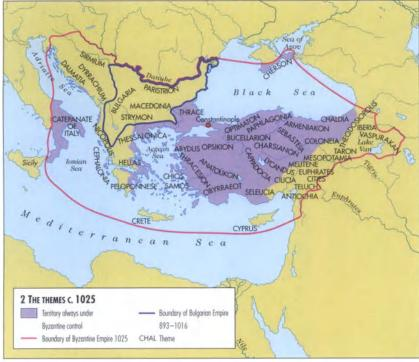
In the 11th century a new power emerged in east Java, and control of the international trade routes began to slip away from Srivijaya. In 1025 this process was hastened when the Srivijayan capital was sacked by Chola invaders from south India. Airlangga (c. 991–1049) was one of the most important of the rulers of this east Javanese realm, which came to dominate and grow wealthy on the burgeoning international trade in spices. Following Airlangga's death in 1049 the realm was divided in two, with Singharasi to the east and Kediri to the west. In the mid-13th century the rulers of Singhasari took over Kediri to lay the foundations of the great maritime empire of Majapahit, which controlled the region until the 15th century. ▲ The trade routes that had facilitated the spread of Hinduism and Buddhism to Southeast Asia also encouraged the spread of Islam. It reached the northern tip of Sumatra in the 13th century; by the 15th century it had reached Malaya and Java. A number of Muslim states were created at the expense of the faltering Majapahit kingdom, including one based on Melaka, a thriving commercial port which by the end of the 15th century controlled the Strait of Malacca. In 1511 Melaka fell to the Portuguese, thus ushering in an era during which Europeans wreaked great change on the Muslim, Buddhist and Hindu kingdoms and empires of Southeast Asia.

# THE BYZANTINE EMPIRE 527–1025

Throughout their history the Byzantines described themselves as Romans, and saw their empire as the continuation, without break, of the Roman Empire. Consequently, to give a starting date for the Byzantine Empire is a matter of debate among historians. The date of 527, when Justinian became emperor and launched a farreaching campaign of conquest, is one of several options. Others include 330, when the Roman emperor Constantine the Great moved his capital to the city of Byzantium, naming it Constantinople, and 410, when Rome was sacked. Yet another is 476, when the Western Empire virtually ceased to exist, leaving Constantinople and the Eastern Empire as the last bastion of Christian civilization.

#### FLUCTUATING BORDERS

The history of the empire is one of constantly fluctuating borders as successive emperors campaigned, with varying degrees of success, against Persians and Arabs to the east, and Avars, Slavs, Bulgars and Russians to the north and west (map 1). Two of the most successful conquering emperors were Justinian (in power from 527 to 565) and Basil II (coemperor from 960 and in sole authority from 985 to 1025). Justinian looked to the west to regain the old empire of Rome, and he and his general Belisarius conquered North Africa and Italy, while struggling to hold the eastern frontier. However, the resources of the empire were not sufficient to retain this ground, and during the 7th century most of these territorial gains were lost. The rise of Islam offered a new enemy with whom the empire was to be in



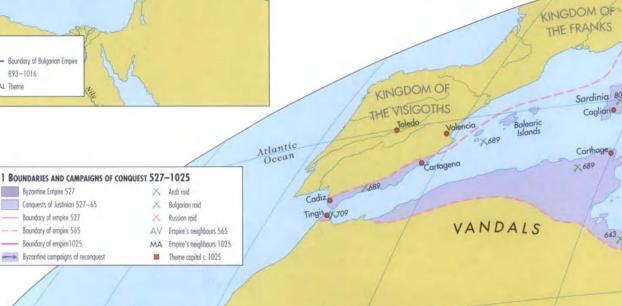
conflict until finally succumbing in 1453 (*pages 96–97*). In the four centuries between the reigns of Justinian and Basil, emperors never ceased both to fight and to negotiate for territory. However, it was in the 11th century that Byzantium made its greatest gains to the west, with Basil "the Bulgar-Slayer" bringing the entire Balkan peninsula under Byzantine control after defeating the Bulgarians. Basil also forged links with the Rus and Vikings to the north, employing them as troops in his wars of conquest.

#### **ADMINISTRATIVE STRUCTURE**

Totalitarian in ambition and ideology, absolute in his power to intervene directly in every aspect of both government and life itself, the emperor was the beginning and end of the political and administrative structure. Initially this was based on the Roman system of provincial government. In the 7th century, however, the traditional Roman provinces were reorganized into large units called "themes" (map 2), where the military commander also functioned as civil administrator and judge. The population of each theme provided the basis of recruitment for the army, which took the form of a peasant militia. Ordinary soldiers were given land in frontier regions and exempted from taxation in exchange for military service. By the 8th century the themes were the centres of revolts, with theme generals becoming pretenders to the imperial throne. Consequently, throughout the 8th and 9th centuries the central government worked to diminish the power of large themes, and by the 11th century the military commanders had been replaced by eivil governors.

#### CHURCH AND STATE

Byzantium saw itself as the Christian empire under God, its mission to reduce the world to one empire. Church and state were inextricably linked. Ecclesiastical organization was as hierarchical as that of the state. Five patriarchates, based at Constantinople, Rome, Jerusalem, Alexandria and Antioch, marked out the centres of Christian worship in the Late Roman period and fought for supremacy in the Church. By the 11th century, however, the three oriental sees were no longer part of the empire, and in the ensuing centuries it was the struggle between Rome and Constantinople that affected the course of Byzantine history. Beneath the patriarchs was a system of bishoprics, within which the bishops derived considerable influence from their control of all ecclesiastical properties and charitable institutions. The empire also extended its influence through missionary expeditions, above all in the strategically important Balkan area (map 3).



▼ In the 7th century the traditional Roman provinces were reorganized into large themes that were ruled initially by military commanders. This was the first step to ending a system in which the expansion and defence of the empire depended on the deployment of mercenary armies and the imposition of high levels of taxation on the peasantry.

the 11th century.

Under Justinian the Roman provinces of

Africa (533-34) and Italy (535-40) were

reconquered. From the mid-6th century,

however, defensive warfare became

endemic, and in the early 7th century

virtual extinction of the empire. A

attacks by the Avars and Arabs led to the

prolonged period of determined defence

followed before Basil II succeeded in expanding the boundaries once more in

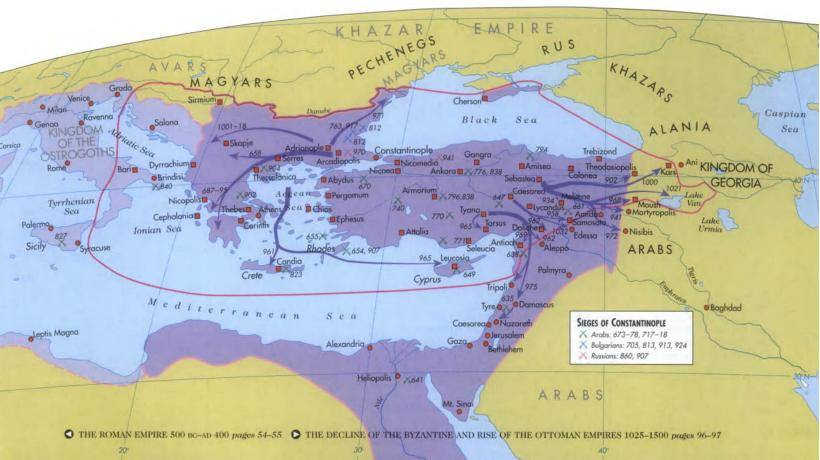


▲ The transformation of the small town of Byzantium into the city of Constantinople was accomplished remarkably quickly. There is evidence that by the middle of the 4th century there were 14 palaces, 14 churches, 8 aqueducts, 2 theatres and a circus, as well as homes for the inhabitants who were forced to move to the city from nearby settlements. Comparatively little now survives of Byzantine Constantinople in present-day Istanbul, but Hagia Sophia, the great church built by Justinian as a centre of worship for all Christendom, can still be seen, along with a host of lesser churches. A handful of imperial monuments exist, the most obvious of which are the 5th-century city walls in the shape of an arc almost 6 kilometres (4 miles) long.

The importance of religion in the empire is reflected in its surviving artistic achievements. Churches and monasteries, often beautifully decorated with mosaics and wall paintings, are to be found throughout the empire's territories, along with portable works of art, such as enamels, books, metalwork and, above all, icons. The few secular buildings and objects that remain are often in Late Roman cities such as Ephesus – gradually abandoned in the 7th century – but most notably in Constantinople. Simply called "the City" (map 4), Constantinople was the most important city in the empire. It was the emperor's base, and thus the centre of all civil, military and ecclesiastical administration. Its position was almost unassailable, as the Muslim armies who attempted to capture it in the 7th and 8th centuries discovered (*pages 66–67*). For almost 900 years it withstood all attacks by enemy forces until, in 1204, it was overrun and ransacked by the army of the Fourth Crusade.

▼ The main trade routes were sea or riverbased and the chief centres of trade were on the coast. Dominant among them was Constantinople, which not only served as the emperor's capital but also as the heart of Christendom for many centuries.





### THE SPREAD OF ISLAM 630-1000

n the second quarter of the 7th century AD the map of the world was abruptly and irreversibly changed by a series of events that astonished contemporary observers. From the 630s the tribes of the Arabian Peninsula, previously accorded little attention by the "civilized" world, burst out of their homelands and attacked the fertile regions to the north in a series of campaigns that resulted in the complete destruction of the Sasanian Empire and the end of Byzantine control of the Near East. They then set about forging a new social and cultural order in the conquered territories, based on the principles of the religion they brought with them - a force which has continued to exert a profound influence over the region to the present day.

#### MUHAMMAD: THE "PROPHET"

Tieris

**3 THE EARLY ABBASID CITY OF BAGHDAD** 

In the early years of the 7th century tribal Arabian society underwent a transformation: a new communal structure emerged to replace the traditional tribal divisions that had hitherto dominated the Arabian Peninsula. This community was largely the creation of a single man, Muhammad, a trader from Mecca, the main commercial town of western Arabia. Following divine revelations in which he identified himself as the "Seal of the Prophets" (after whom no others would come), Muhammad preached a new moral system that demanded the replacement of idol worship with submission to a common code of law and the unity of Muslims ("those who submit [to God]") against unbelievers

Although he was persecuted by the Meccans in the early years of his mission, Muhammad later enjoyed rapid success

Near the ancient Sasanian capital of

Ctesiphon, the Abbasids' new capital city

in nearby Medina, where he made many converts and laid down the rules governing the conduct of the community. Thereafter he sent missionaries to spread his message throughout Arabia, and shortly before his death (probably in 632) he led his triumphant army back to reclaim Mecca.

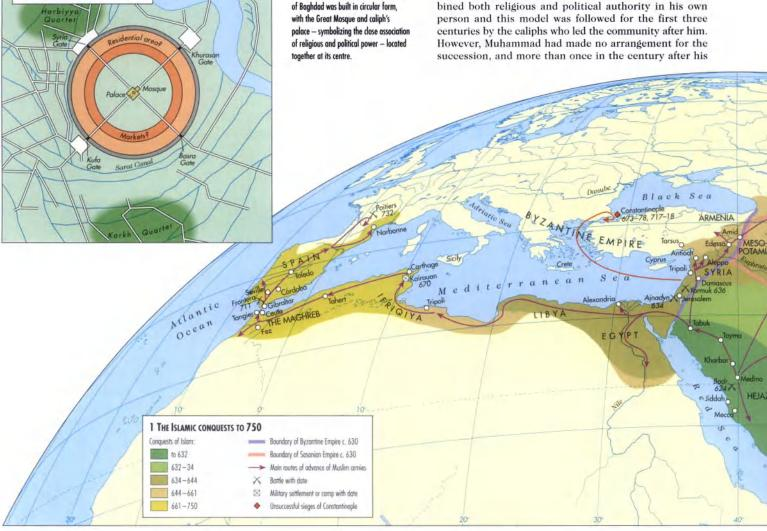
#### THE VICTORY OF ISLAM

Within a decade of Muhammad's death the Muslim armies - inspired by zeal for their new faith and a desire for plunder - had inflicted defeat on both regional superpowers, the Byzantines and the Sasanians, already weakened by decades of conflict with each other. The Muslim victories at Yarmuk and Qadisiyya (in 636) opened the way to further expansion (map 1). In 642 the Muslim armies conquered Egypt, by the mid-640s Persia was theirs, and by the late 640s they had occupied Syria as far north as the border with Anatolia.

The wars of conquest continued, albeit at a lesser pace. for roughly a century after the humiliation of the Byzantines and Sasanians. After overrunning the whole of the North African coastal region and taking root in much of the Iberian Peninsula, the Muslim state reached the limits of its westward expansion into Europe at the Battle of Poitiers in central France in 732. The one realistic prize which always eluded these conquerors was Constantinople: in spite of several Muslim attempts to capture it by siege, it remained the Byzantine capital until 1453.

#### INTERNAL CONFLICT

The euphoria generated by these successes was tempered from the start by disagreements between Muslims concerning several matters - including, most crucially, the question of who was to lead the community. The Prophet had com-



death the Islamic world was thrown into turmoil by fiercely contested civil wars fought over this issue.

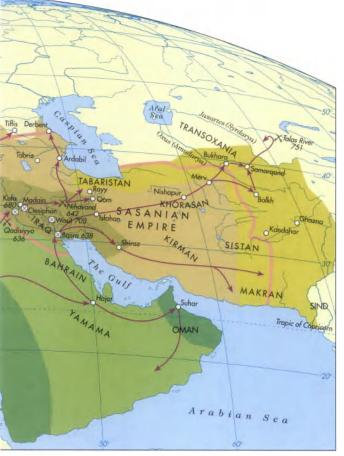
In spite of such upheavals, political power was consolidated at an early stage in the hands of the first Islamic dynasty, the Umayyads, who ruled from their capital in Damascus for nearly 100 years (661–750). Although much maligned by later Muslim writers, this caliphal dynasty succeeded in giving an Arab Muslim identity to the state. The caliph Abd al-malik b. Marwan (d. 705) decreed that Arabic (instead of Greek or Pahlavi) should be the language of administration, began a programme of religious building, and instituted a uniform Islamic coinage. Trade flourished in the region, with Syria in particular benefiting from the revenues flowing into the caliph's coffers.

#### THE ABBASID DYNASTY

In the middle of the 8th century a new dynasty, the Abbasids, toppled the Umayyads, whom they accused of ruling like kings rather than caliphs – without the sanction of the community (map 2). Abbasid rule witnessed a real change in the Muslim state, with the caliphs constructing a grand new capital of Baghdad (also known as the City of Peace) in Mesopotamia (map 3). It is no coincidence that Abbasid courtly culture borrowed heavily from that of the Persian royalty, for the focus of Muslim culture now swung eastwards from Syria.

At the same time as Islam was expanding internally, Muslim eyes and minds began to be opened to a wider world, both through growing trade – in particular with the Far East – and through a burgeoning interest in ancient knowledge, primarily Greek, which was furthered by the translation into Arabic of foreign books.

Like their predecessors, however, the Abbasids failed to gain universal acceptance for their claim to be the legitimate leaders of the Muslim world. Although the caliphs continued to rule in Baghdad until they were deposed by the Mongols in the mid-13th century, they gradually lost their





territories to local warlords, rulers who governed independently while still proclaiming formal subservience to the caliph. Parts of North Africa, far from the seat of caliphal power, began to fall outside caliphal control practically from the first years of Abbasid rule. By the beginning of the 10th century a rival caliphate was set up in Egypt, and Iraq and Iran were divided into petty kingdoms, many ruled by Iranian kings (map 4). In the 11th century these kingdoms were swept away by the steppe Turks who invaded the Muslim world and changed the ethnic and cultural map as decisively as the Arabs had done four centuries earlier. ▲ Rapid urbanization followed the rise of the Abbasids, particularly in Iraq and Persia, as would-be converts flocked to the cities from the countryside. It has been estimated that while only 10 per cent of the population of these regions was Muslim when the Abbasids came to power, within a century this figure had grown to 50 per cent – and had reached 90 per cent by the beginning of the 10th century.

▼ As the political unity of the Muslim state began to disintegrate, local cultures reasserted themselves. The Samanid kings (819–1005) who ruled from their capital in

Bukhara encouraged the composition of

Persian poetry at their court, while their

western rivals, the Buyid rulers of Iraq and

Persia (932–1062), held the caliph captive



▲ By 750 Islam was the major civilization west of China and one in which there was a particularly close association between religion and culture. Mosques served not only as religious and social centres but also as centres of scholarship, which was overwhelmingly Arab in orientation, although influenced by Greek, Roman, Persian and Indian traditions. This painting of Medina, with the mosque of Muhammad at its centre, comes from an illustrated Persian text written in Arabic.

ss religious and social centres but s centres of scholarship, which was Muhammad at its centre, comes from an illustrated Persian text written in Arabia. In his palace and styled themselves Subhanshahs like the Persian kings of od.

♦ THE BYZANTINE EMPIRE 527-1025 pages 66-67 ♦ THE MUSLIM WORLD 1000-1400 pages 88-89

## THE FIRST SLAVIC STATES 400–1000



▲ An early Premyslid ruler of Bohemia, Prince Wenceslas in 925 overthrew his mother who, as regent, was persecuting the Christians. He continued the Christianization of Bohemia but this, together with his submission to the Germans, aroused opposition, and in 929 he was killed and succeeded by his brother, Boleslav I. This portrait of the prince, the patron saint of the Czechs, was painted by a member of the Czech School in the 16th century.

▼ In the 9th and early 10th centuries Slavic states formed in Moravia, Poland and Bohemia. Polish and Bohemian rulers used fortified administrative centres to dominate previously independent tribes. While Great Moravia was based on large urban centres on the River Morava, state formation among the Elbe Slavs was held in check by the power of the German duchies, notably Saxony under Otto 1. It is evident from first archaeological traces of the Slavs that in the 3rd and 4th centuries they lived in the fertile basins of the Vistula, Dniester, Bug and Dnieper rivers (map 1). In the early 5th century, however, the nomadic Huns conquered and drove out Germanic peoples to the west of this area (pages 56–57), allowing the Slavs to move as far as the Danube frontier of the Byzantine Empire by around 500. The subsequent victories over the Byzantines by a second nomadic people, the Avars (pages 76–79), meant that Slavie groups were able to penetrate southeastwards into the Balkans and even the Peloponnese. At the same time Slavs also moved north and west as Avars eneroached on their territory.

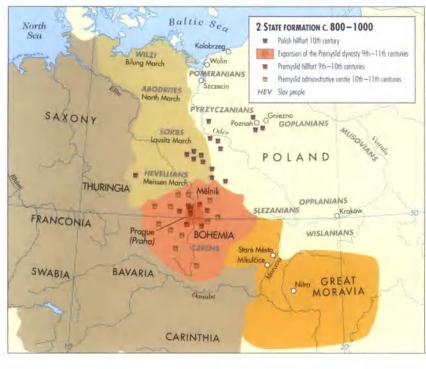
As a result, most of central Europe as far west as the Elbe was settled by Slavs – Moravia and Bohemia had been settled by 550, and much of the Elbe region by 600. The process can be traced archaeologically in the emergence and distribution of various Slavic cultures, which are mainly distinguished by the pottery they produced.

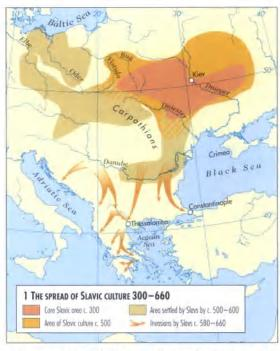
In the 6th century the Slavs operated in numerous small and independent social units of a few thousand. Some had kings, but there were no established social hierarchies and no hereditary nobility – merely freemen and slaves. Slavs were particularly ready to adopt captured outsiders as full members of their groups, and this partly explains why they were able to Slavicize central and eastern Europe in such a relatively short period of time. They lived in small, unfortified villages, grew crops and raised animals.

However, from the 7th century, hillforts – each serving as a local centre of refuge for a small social unit – became the characteristic form of Slavie settlement, and several thousand have been found in central and eastern Europe. They subsequently merged into larger, more organized political entities, the first of which evolved in Moravia in the 9th century (map 2) but was swallowed up by Magyars moving westwards from around 900 (pages 76–77).

#### ECONOMIC TRANSFORMATION

After about 500 Slavic agriculture became more productive thanks to the adoption of Roman ploughs and crop rotation. This agricultural revolution was only one element in a wider process of economic development which, archaeologically, is reflected in the wide range of specialist manufactures, not least of silver jewellery, found on Slavic sites. Much of the Slavs' new wealth derived from contacts with economically more developed neighbours. Its greatest





▲ Between around 400 and 650 Slavicspeaking groups came to dominate much of central and eastern Europe. Their spread in and around the Carpathians (to c. 550) is

mirrored in the distribution of the so-called Prague Culture. Over the next century, large areas of the North European Plain were similarly colonized by Slavic peoples.

single source was the trade in slaves with the Muslim caliphates, conducted from the 8th century onwards and evidenced by hoards of Arab silver coins found in central Europe ( $map \ 3$ ). Western Slavic groups and the Rus captured slaves from castern Slavs living in the area between their respective territories. Some slaves were sold directly to Muslim (and some western) merchants in central Europe, notably in Prague, while many were shipped to the Muslim world by Scandinavian and other "middlemen". These intermediaries bought slaves at the trading centres of the south Baltic coast (such as Elbing, Wiskiauten and Grobin) and subsequently transported them down the river routes of eastern Europe, particularly the Volga, which gave direct access to the Caspian Sea and Muslim Mesopotamia.

#### THE FORMATION OF STATES

The slave trade played an important role in generating new political structures. Traders had to organize to procure slaves, and this, together with the new silver wealth, made possible new ambitions. In the first half of the 10th century, for example, Miesco I established the first Polish state with the help of his own armoured cavalry, which his wealth enabled him to maintain. Perhaps this force was first employed to capture slaves, but it soon took on the role of establishing and maintaining territorial control with the aid of a series of hillforts. The Premyslid dynasty of Bohemia, which originated around Prague, adopted a similar strategy, and by around 900 it controlled central Bohemia through a network of three central and five frontier hillforts. Over the following century the dynasty extended its influence much further afield and in its newly acquired territories it replaced existing hillforts, which had served for local self-defence, with fortified administrative centres in order to maintain its control.

To the east, the Rus of Kiev had by about 1000 created the first Russian state, extending their control over other, originally independent trading stations such as Smolensk, Novgorod, Izborsk and Staraia Ladoga (map 4). Each of these trading groups consisted of a relatively small number of originally Scandinavian traders and a much larger number of Slavs who produced the goods, shared in the profits – and quickly absorbed the Scandinavians.



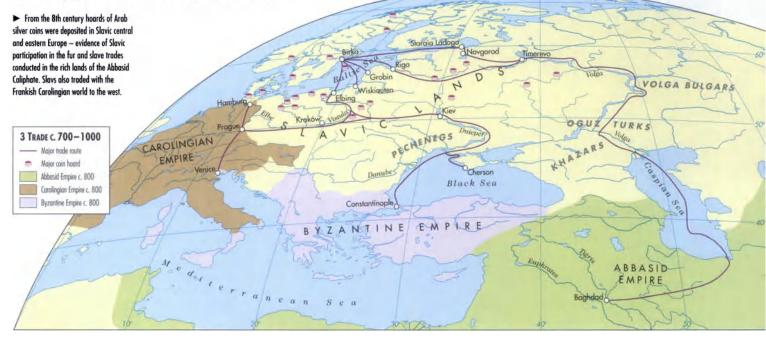
By the year 1000 three dominant dynasties had emerged in the Slav lands of central and eastern Europe - in Bohe Poland and Russia - each centred on their respective capitals of Prague, Grezno and Kiev. While closely controlling their core areas, these new states also fought each other for control of the lands in between (Moravia, Volhynia, Silesia, Byelorussia), which repeatedly changed hands over several centuries. Dynastic unity in Poland and Russia was to collapse gradually in the 12th and 13th centuries, leading to partitions and the creation of less expansionist kingdoms. At the same time German expansion - at first demographic, then political - was to undermine the independence of the western Slavic states.

While Slavic state formation generally involved asserting aggressive dominion, this was not always the case. During the 10th century the Elbe Slavs – comprising the previously independent Abodrites, Hevellians and Sorbs – increasingly acted together to throw off the domination being exerted on them by Ottonian Saxony, which in the middle of the century had carved up their territories into a series of lordships or marches. However, the Elbe Slavs reasserted their independence in a great uprising of 983.

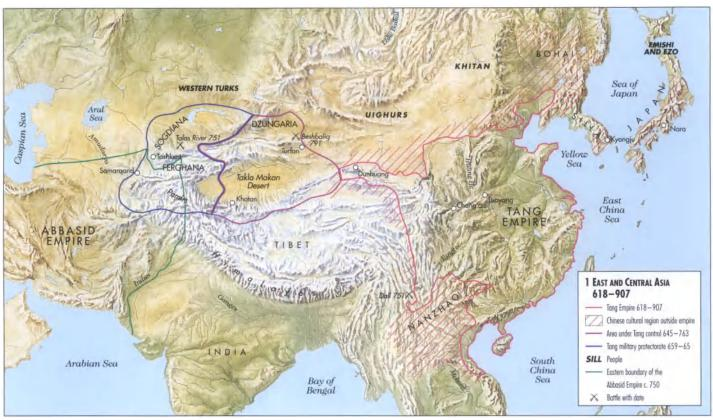
#### THE ADOPTION OF CHRISTIANITY

State formation also had a religious dimension. Franks and then Ottonians, the Papacy and Byzantium were all interested in sending missionaries to the Slavic lands, most famously in the mid-9th century when Cyril and Methodius went, with papal blessing, from Constantinople to Moravia. There the brothers generated a written Slavic language to translate the Bible and Christian service materials. In the 10th century Rus, Polish and Bohemian leaders all adopted Christianity. Kiev, Gniezno and Prague, capitals of their respective states, all became archbishoprics, Kiev and Gniezno with their own episcopal networks.

Christianization allowed ambitious Slavic dynasts to sweep away not only the old Slavic gods but also the cults that were unique to each independent group and so reflected the old political order. The establishment of strong Christian churches thus contributed significantly to the process whereby the small, independent Slavic communities of the 6th century evolved into the new Slavic states of central Europe in the 9th and 10th centuries.

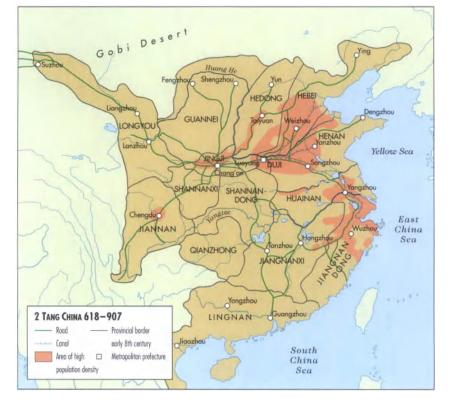


## EAST ASIA IN THE TANG PERIOD 618–907



▲ The Tang dynasty established a vast empire — larger than any other Chinese empire before the conquests of the Manchus 1,000 years later. Throughout the empire Buddhism flourished, and Chinese pilgrims travelled along the trade routes of the Silk Road — firmly under Tang control between the mid-7th and mid-8th centuries — to visit stupas and shrines in India. The expansion of the Tang was finally halted in 751 when two major defeats were inflicted on their armies — by the kingdom of Nanzhao at the Battle of Dali and by the Muslim Arabs at the Battle of Talas River. This last battle resulted in the Abbasid Empire gaining control of the area west of the Pamirs and established the boundary between the civilizations of Islam and China.

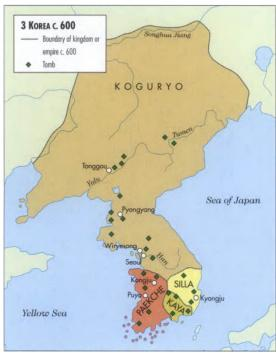
▼ The central administration controlled every province, using regular censuses to gather information about the available resources and population. (In 754 there were nearly 53 million people living in over 300 prefectures.) A network of canals linked the Yangtze Valley with areas to the north, supplying the huge army that defended the long imperial borders.

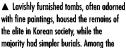


**P** ollowing the collapse of the Han Empire in AD 220 China was divided into the three competing kingdoms of Shu, Wei and Wu. A brief period of unity was provided by the rule of the Western Jin between 265 and 316 before northern China fell under the control of non-Chinese chiefs, leaving the south in the hands of an elitist aristocracy. The country was reunited under the Sui dynasty – established in 581 – but the dynasty was shortlived. In 618, after four centuries of division and turmoil, the Tang dynasty took control (map 1).

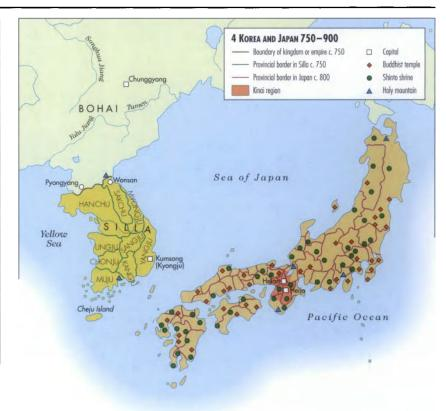
The influence of Tang China was to be felt throughout Asia in the three centuries that followed. Its political stability and economic expansion led to the unprecedented development of links with many peoples throughout East and Central Asia, and these fostered a cultural renaissance and cosmopolitanism in China itself. Tang armies brought the trade routes of the Silk Road under Chinese control. with protectorates established as far west as Ferghana and Samarqand. In the middle of the 7th century, the Chinese Empire reached its maximum extent prior to the Manchu conquests a thousand years later. For a hundred years Tang armies were not seriously challenged, and Tang models of government were taken up by many neighbouring peoples - who in turn expanded their own spheres of influence. These included the kingdom of Nanzhao in the southwest, Bohai in the northeast, Silla in Korea and the early Japanese state centred on Heijo.

The Tang system of centralized government (map 2) was introduced by the second Tang emperor, Tai Zong (r. 626–649), and was supported by a professional bureaucracy of civil servants. The cities were linked to the countryside through a well-developed infrastructure of canals and roads. New agricultural land was opened up, especially in the south, and in the first part of the Tang period peasants owned their own land, paying for it in taxes and labour. Later on, however, as central power waned, wealthy and powerful landowners extended their area of control. Rural prosperity supported the growth of new industries, notably the production of fine pottery and luxury goods that were often inspired by fashionable foreign items.





grave offerings were exquisite gold crowns and other jewellery made of gold foil and wire. Fine stoneware pottery made in the kingdom of Kaya was exported to Japan.



# THE KOREAN PENINSULA

In the Korean Peninsula, Tang armies assisted the kingdom of Silla (map 3), which in its campaign of expansion had crushed Paekche in 660. The defeat of Koguryo in 668 marked the beginning of the unification of Korea. To the northeast the state of Bohai was established by Tae Choyong, a general from Koguryo who refused to surrender to Silla, and in 721 a wall was built to separate the two states  $(m\alpha p \ 4)$ . Silla finally compelled the Chinese to abandon their territorial claims in Korea in 735, but all through this period maintained good relations with the Chinese: Korean scholars, courtiers and Buddhist monks made frequent journeys to China, and Korean trading communities were established in eastern China. Many individual Koreans played important roles in the Tang Empire. In 747 a Chinese army was led to the upper ranges of the Indus by Ko Son-ji, a Korean military official.

# THE ROLE OF BUDDHISM

Not only the Chinese and Koreans, but also the Japanese, were brought together by the spread of Buddhism from India throughout East Asia. Buddhism often received official support and many of the most spectacular Buddhist monuments in Asia were built at this time, from the cave temples at Dunhuang in China to the Horyuji and Todaiji temples in Nara in Japan. The Silla capital at Kumsong (modern Kyongju), which already boasted fine monuments such as the Ch'omsongdae observatory, was further embellished with great Buddhist structures including the Pulguk-sa temple (c. 682). However, the relationship between this new religion and the government was not always easy: in 845 Emperor Wu Zong ordered the closure of nearly 45,000 monasteries and temples throughout China in an attempt to restrict the influence of Buddhism.

### **DEVELOPMENTS IN JAPAN**

On the Japanese archipelago a centralized bureaucratic government developed from a series of successive capitals in the Kinai region. In 710 the new capital at Heijo, near the present city of Nara, was designed by Emperor Gemmyo following Chinese principles of city planning. The subsequent Nara period saw major political, economic and land reforms as well as campaigns against the Emishi and Ezo peoples who lived north of the boundaries of the expanding Japanese state. In 794 the capital was moved to Heian (now Kyoto), ushering in the golden age of Heian civilization during which a sophisticated courtly lifestyle developed among the elite classes. In the later part of the Heian period (794–1185) the *samurai* culture, which placed great value on military prowess, also evolved.

#### THE DECLINE OF TANG POWER

The 9th century saw the waning of Tang influence and an ever-increasing independence in surrounding countries (map 1). In 751 Tang armies suffered two major defeats: at the Battle of Dali in the south, over 60,000 Tang soldiers perished at the hands of the troops of the kingdom of Nanzhao; in the west, Arabs took control of much of Central Asia in the Battle of the Talas River, which set the border between the Chinese and Abbasid empires.

The faltering of the Tang dynasty was symbolized by the rebellion of An Lushan, the commander of the northeastern armies, who gained great influence over Emperor Xuan Zong (r. 712–56) through the imperial concubine Yang Yuhuan. In 755 An Lushan rebelled against the emperor and led a force of over 100,000 men on the capital. Although the rebellion was eventually put down, the empire was greatly weakened and became vulnerable to external attacks. In 787 the Tibetans sacked the capital Chang'an, and in 791 defeated Chinese and Uighur forces near Beshbaliq, ending Chinese domination of Central Asia. As central control weakened and provinces became more powerful, China once again moved towards disintegration. Following more revolts, the last Tang emperor was deposed in 907.

China's relations with surrounding countries changed as these countries themselves changed. The last Japanese embassies were sent to China in 838, and in 894 the Japanese government, now dominated by the Fujiwara clan, officially banned travel to China. In the Korean Peninsula serious rebellions broke out in Silla in 889, and out of these rebellions was born the kingdom of Koryo, centred in the north, which was to control all of Korea from 936. ▲ Buddhism rapidly gained popularity in Japan following its introduction from Korea in the 6th century, but traditional Japanese Shinto religion was actively encouraged by 7th- and 8th-century rulers. The two creeds were brought together in the Tendai teachings of Saicho after the capital was moved from Heijo to Heian in 794, and the strong links between religion and government were subsequently severed.



▲ The long-established East Asian tradition of erecting lifesize stone terracotta guardian figures on and around tombs reached its apogee in the three-coloured glazed statues of the Tang period.

# FRANKISH KINGDOMS 200–900

They comprised several subgroups, most prominently the Salians and Ripuarians, which were further divided into warbands, each with their own king. The collapse of the Roman Empire after about 450 prompted further changes, with Childerie (d. 482) and his son Clovis (r. 482–511), uniting increasing numbers of Franks under their rule.

The two men belonged to a prominent Salian family – called the Merovingians after a legendary founder Merovech – but their careers turned the family into a royal dynasty for all Frankish peoples. At the same time, the newly united Franks were able to conquer more and more territory: Childeric started by taking over the Roman province of Belgica II, to which Clovis added the region around Paris (the kingdom of Aegidius and Syagrius), Alemannia and Aquitaine. Clovis's sons and grandsons further conquered Provence, Burgundy and Thuringian territory (map 1).

The Franks did not, however, evolve governmental structures of sufficient strength to hold this large new state together. The conquests had generated renewable wealth for kings to reward local landowners and hence attract their support, but when the conquests petered out kings had to buy support using their own landed resources, so that great men became wealthier at the expense of kings. By around 700 the real power had passed to a relatively small number of families in each of the regions of the kingdom: Austrasia, Neustria, Burgundy, Aquitaine and Provence (map 2).

In the 8th century the rulers of Austrasia in the northeast – called the Carolingian dynasty – reunited the whole Frankish world. Between about 695 and 805 their armies



▲ The collapse of Roman power in northern Gaul after about 450 facilitated the unification of the Franks and the extension of their dominion. The Ramans had kept the tribes divided and weak, but Merovingian leaders Childeric and Clovis eliminated rival Frankish warlords to create a new dominant force in post-Roman western Europe.



▼ Royal tours were a crucial element of Carolingian governmental control. As a younger man, Charlemagne averaged 29 kilometres (18 miles) a day and stayed regularly in all parts of his kingdom, thus enabling him to keep his local representatives in line. Also performing this function were teams of inspectors (missi), each usually comprising a layman and a prominent ecclesiastic. Charlemagne's grandson, Charles the Bald (r. 843–77), later evolved clearly designated areas of inspection (missatica) in the north. were on campaign for all but five years, taking advantage of an open frontier to the east. As a result, Austrasia's rulers could offer ongoing rewards to would-be supporters and thus outbid noble rivals from the other regions. In three generations – Charles Martel (d. 741), Pippin the Short (r. 741– 68) and Charlemagne (r. 768–814) – the dynasty reunited Francia and conquered Lombard Italy, Saxony, Alemannia, Thuringia, Bavaria and the Avars (map 3). On Christmas Day 800 Charlemagne was crowned emperor in Rome.

### THE STRUCTURE OF GOVERNMENT

The Merovingians based their rule on the existing Roman structures: the cities, or *civitates*, and their dependent territories. However, by about 800 the *civitates* had ceased to exist, and in their place was a patchwork of smaller counties. It was thus much easier to create continuous territories when the kingdom was divided, as between Charlemagne's grandsons in the Treaty of Verdun in 843.

The main governmental problem remained constant: how to exercise centralized control over a very large kingdom in an era of primitive communications. Powerful landowners were essential to a king's rule, but they had to be prevented from becoming too independent; continual royal travel was a central part of the strategy.

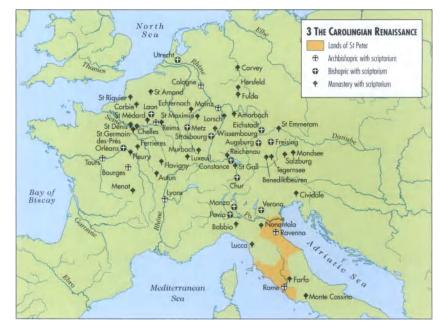
Royal finance still relied on conquest. Once expansion petered out after the conquest of Saxony (805), and especially when Louis the Pious (d. 840) was succeeded by a great number of quarrelling sons, Merovingian patterns reasserted themselves. Financial resources, above all land, were transferred by rival members of the dynasty in a bid to buy supporters. By 900 Carolingian power in West Francia was confined to the Paris region, while East Francia was run by non-Carolingians from 911 (pages 92–93).

### THE CAROLINGIAN RENAISSANCE

Under Charlemagne determined efforts were made to revive Classical learning. Texts were gathered and copied, and the teaching of good Latin was made a priority in royally sponsored monasteries and cathedrals with scriptoria or writing offices (map 3). This Carolingian Renaissance was generated by the work of a relatively small number of institutions, and its central thrust was religious. Carolingian monks copied Classical texts because their language and contents were considered necessary for a full understanding of the Bible. Editing variant texts of the Bible to produce one orthodox version, codifying divergent sources of church law, providing service books in good Latin: all of these were basic tasks Charlemagne wanted his scholars to undertake. Charlemagne also wished - as he proclaimed in the Admonitio Generalis of 789 and the Programmatic Capitulary of 802 to ensure higher standards of Christian religious observance and biblically guided morality in his realm. His bishops attempted to enforce this programme through a sequence of reforming councils designed to harmonize standards throughout the empire. Louis the Pious did the same with monastic practice through further councils between 817 and 819. The Papacy likewise received strong royal support, and was endowed with the lands which would form the basis of the papal state through to the 19th century.

#### THE FRANKISH ECONOMY

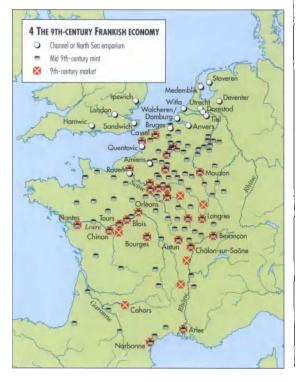
By around 600 the Merovingians had presided over the collapse of most of the more sophisticated elements of the Roman economy: taxation, substantial long-distance trade, towns, specialized manufacture and coins (apart from a very high-value gold coinage that was useless for everyday transactions). There were also associated declines in population and agricultural production. The 7th and 8th centuries, however, witnessed substantial recovery. New trading routes spread across the Channel and North Sea, their progress marked by the appearance of a series of trading stations or emporia (map 4). Monetary-based exchange also increased – using, from the later 7th century, a lower value silver currency. The quantity and quality of silver coins grew dramatically with the new coinage introduced by



Charlemagne in the 790s – a coinage that Charles the Bald later managed to his own profit; a dense network of mints allowed him periodically to change coin types, demand that people use new coins, and charge them fees for reminting.

#### **CAROLINGIAN ACHIEVEMENTS**

Politically the Carolingian period ended in failure. The united western European empire could not be held together, even if Charlemagne's resumption of an imperial title would directly inspire his Holy Roman successors (pages 90–91). In economic and cultural terms, however, the Carolingian period was deeply formative. Trade, a monetarized economy and more specialized production all began to flourish, providing the essential backdrop to the "take-off" of the western European economy which followed in the 11th century and after (pages 100–1). Carolingian scholars also set new standards in Christian belief, practice and intellectual development, with Latin Christendom growing from the seeds planted by Charlemagne.

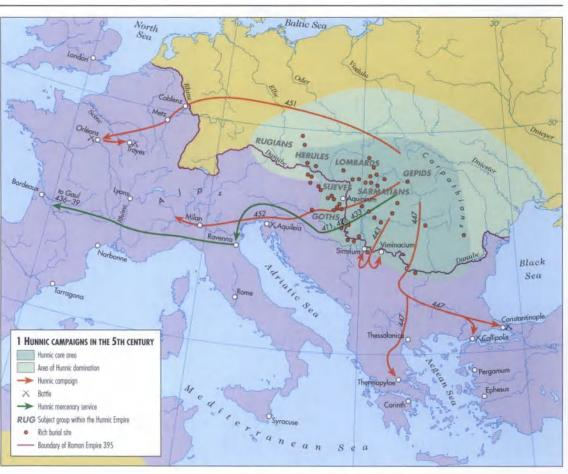


▲ Carolingian scholars developed a new, easily written script – the Carolingian miniscule – which greatly speeded up the tedious process of book copying. They also revived Cassical Latin from Classical texts, making it the language of medieval learning. Their strict choices helped define the limits of modern knowledge: they ignored texts whose contents they considered unnecessary or inappropriate for Latin Christendom, and consequently these works have failed to come down to us in the modern world.

◄ In the 7th and 8th centuries the Frankish economy recovered well from its Merovingian decline. Sea trading links flourished to the north and new centres of trade were established. Louis the Pious (r. 814–40), Charlemagne's only surviving son, ordered that there should be a market in every county, and they feature widely in the charters of Charles the Bald. The Carolingian period thus witnessed substantial moves away from locally focused subsistence agricultural economies towards greater specialization and exchange.

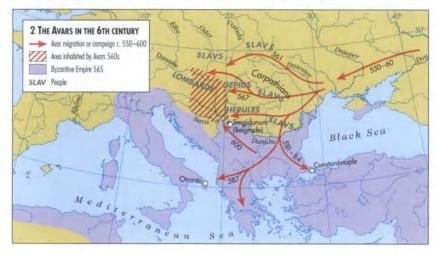
# PEOPLES OF THE EUROPEAN STEPPE 350–1000

▶ By the mid-440s the Hunnic Empire dominated large numbers of Germanic groups in the middle Danube region and exercised a loose hold over large tracts of eastern and north-central Europe. The military success of the empire is evident from the large number of rich burials that have been found, particularly in the middle Danube region, which date from the Hunnic period. Some of these burials may have been of Huns, but many clearly belonged to the Germanic dynasts who first profited from the empire and subsequently led the independence movements which destroyed it after the death of Attila in 453.



▼ In the 560s the Avars established themselves in the area of modern Hungary and for the next 70 years raided territories from the Rhine to Constantinople. They nearly conquered Constantinople in 626 but in doing so suffered a defeat which greatly reduced their offensive military potential. While this allowed the defection of many of their subjects, they remained a dominant power in central Europe until being defeated by Charlemagne in 796. t the western end of the immense grasslands that run between China and Europe is the Volga and Ukrainian steppe, while further west are two regions of Europe that in soil and climate can be regarded as continuations of the steppe, the Dobrudja in modern Romania and the Great Hungarian Plain. In the 1st millennium AD the rich grazing lands of this area attracted successive waves of Asian nomads and semi-nomads who were from a variety of ethnic backgrounds and supported themselves by raising animals that were moved annually between upland summer and lowland winter pastures.

Among the most important of these westward-moving peoples were the Huns (from c. 350), whose ethnic affiliation is unknown, and the Turkic-speaking Avars (from around 560). In the latter half of the 6th century they were followed by further groups from the confederation of the so-called Western Turks (the Bulgars, Khazars and the



Finno-Ugrian-speaking Magyars), and in the 9th century by independent Turkic-speaking groups, the Pechenegs and the Oguz. As more nomads moved onto the steppe, they drove the earlier arrivals further west and towards the lands around the Mediterranean - lands whose relative wealth could be tapped through raids and more sustained military campaigns, or through the extraction of annual tributes. In 395, for example, the Huns, who at this point were settled in the Ukrainian steppe, raided both the Roman and Persian empires (pages 56-57), and by the 410s they were established on the Great Hungarian Plain, supplying mercenaries to the Roman state. In the 440s, after a sequence of highly destructive campaigns, their feared leader Attila was receiving 900 kilograms (2,000 pounds) of gold a year in tributes. The Avars later mounted a series of campaigns against the Byzantines, particularly in the 580s, and extracted a steadily increasing tribute. In the 10th century the Magyars terrorized Europe with raids from the Baltic Sea to the Mediterranean coast of France.

# THE BUILDING OF EMPIRES

The steppe peoples not only raided the empires of other peoples but also built empires of their own, either on the steppe or within Europe. On the Great Hungarian Plain the Huns established a powerful and aggressive empire between about 410 and 469 (map 1). They were succeeded by the Avars, who moved west from the Ukrainian steppe in around 560 to escape the Western Turks and established an empire that was to last until 796 (map 2).

Centred around the ruling clan of the Asina, the Western Turks built a huge empire stretching from the borders of China to the Ukrainian steppe, but it had collapsed by the 630s. During the following 40 years three of its constituent parts – the Bulgars, Khazars and Magyars – established longer-lived entities in the Dobrudja, Volga and Ukrainian steppe respectively. These empires remained relatively stable for over 200 years, until in the late 9th and



early 10th centuries the Pechenegs moved west, expelling the Magyars and undermining Khazar power (map 3). The Pechenegs themselves would later fall victim to the Seljuk Turks, a dynasty who were to emerge from the Oguz in the 11th century (*pages 88–89*).

All these shifting empires were based on the conquest and exploitation of subject tribes, who were usually a mixture of nomadic peoples and more settled agricultural groups. Attila's Hunnic Empire of the 440s consisted of a dominant Hunnic core but with numerous, particularly Germanic, groups such as Goths, Gepids, Herules, Rugians, Sueves and Lombards. The Avar Empire of the later 6th century incorporated Gepids, Bulgars and numerous Slavic groups, and the Bulgar state in the Dobrudja and surrounding territories also incorporated many Slavic tribes. The Khazars on the Volga steppe exercised dominion over the nomadic Magyars before they established their own empire in the Ukraine, as well as over large Slavic and later Scandinavian Rus groups to the north.

Once they had achieved some degree of dominance, peoples of the steppe tended to cease being simple nomads and profound social evolution sometimes followed. For example, when the Huns first reached the Ukrainian steppe around 375, they were led in their continual search for new pastures by a multiplicity of chiefs. By the 430s, however, one dominant dynasty, that of Attila, had emerged, suppressing all rivals. With warfare dominating their lives, the Huns were able to use the wealth of the Roman Empire to create a new, more stratified social hierarchy under a single ruler.

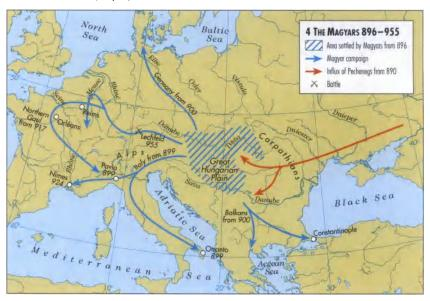
### THE IMPACT OF THE NOMADS ON EUROPE

The nature of these nomad empires explains much of their impact on Europe. Built on military dominance, they required continued military success to survive. In their campaigns they used soldiers and leaders recruited from the peoples they dominated, and their successes were to some extent shared with these peoples. A successful campaign both maintained a leader's prestige and provided booty to be distributed – not only among the nomad core but also to selected leaders among subject groups, whose loyalty was thus maintained. The campaigns led to a substantial degree of instability in Europe, as groups escaping from the intruders sought new homes. The collapse of the Western Roman Empire in the 5th century was brought about by Germanic groups escaping the Huns, and Avar pressure later led to a great migration of Slavs into central and eastern Europe and Lombards into Italy.

Warfare, however, could not be successful forever. The Europeans eventually learned how to contain the steppe peoples, for whom the logistic problems of continuous warfare increased as closer targets were conquered. Once expansion stopped, decline quickly followed. Within 16 years of Attila's death in 453, the Huns had ceased to exist as an independent force in Europe. Without booty to distribute or prestige to inspire fear, Attila's sons lost control of the subject peoples. Similarly, when defeat by Constantinople had curbed the power of the Avars in the 7th century, numerous Slavs and Bulgars escaped from the Avar Empire. Long-term survival was only possible for steppe peoples by adopting the lives of sedentary landowners and embracing mainstream European culture, as the Magyars did after being defeated by the Saxons at the Battle of Lechfeld in 955 (map 4).

▲ In the 9th century the Khazars played a dominant role in trade throughout the Ukrainian steppe with both the Bulgars and Magyars. Directly or indirectly, their hegemony also extended to the Slavic and Rus groups of the neighbouring forested zone to the north.

▼ Driven into the heart of the continent by the arrival of the Pechenegs on the Ukrainian steppe around 895, the Magyars in turn terrorized central, southern and even parts of western Europe with widespread raids. Their expansion was first curbed in 936 and then halted in 955 by the newly powerful Saxon kings Henry I and his son Otto I.



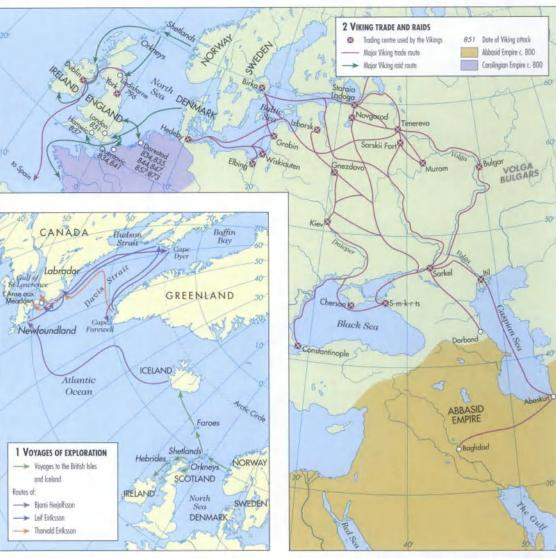
# THE VIKINGS 800–1100

Viking raiders ranged widely, reaching the coast of Italy. So, too, did Viking traders, exchanging goods at towns in western Europe and following the river routes of western Russia to sell furs and slaves as far away as Baghdad. Both traders and raiders used the new ship technology to create new ways of making money out of the wealth of the great Carolingian and Abbasid empires.

▶ New ship technology, combining the use of sail power with a strong but flexible hull which could survive the impact of ocean waves, made extraordinary voyages of exploration possible for the adventurous Vikings. In 986 Bjarni Herjolfsson reached North America after being blown off course during a voyage from Iceland to Greenland. His discoveries along the coasts of Newfoundland and Labrador were followed up by Leif Eiriksson, who in about 1003 sailed from Greenland in order to follow Herjolfsson's route in reverse.



▲ This Viking silver dragon-headed amulet comes from Iceland, which was colonized by the Vikings in the late 9th century. Its cross shape may well have a Christian connotation: the inhabitants of Iceland together with those of Denmark, Norway and Sweden — were converted to Christianity in the late 10th and early 11th centuries.



The Viking's first came to the attention of other Europeans when, at the end of the 8th century, they sailed from their Scandinavian homeland to launch a series of ferocious raids on the coasts of Britain, Ireland and France. However, in the 300 years that followed they not only plundered in western Europe but also embarked on voyages of exploration, established a far-reaching network of trading routes and created new states. During these years the term "Viking" was applied only to those who undertook expeditions of plunder, but it has since come to be used more widely to refer to all the inhabitants of Norway, Denmark and Sweden at that time.

#### VOYAGES OF EXPLORATION

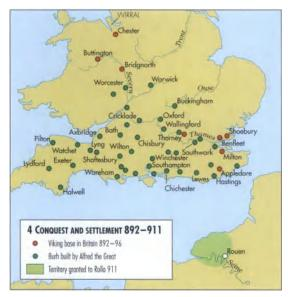
In the late 8th century Norwegians sailed to the Shetlands and Orkneys, drawn across the North Sea by the prevailing winds and currents. This was a shorter journey than coasting round Scandinavia and led naturally on to the northern coast of Scotland, the Hebrides, Ireland and western Britain (map 1). The Norwegians then ranged further afield and reached the Faroes in the early 9th century and Iceland, another 1,600 kilometres (1,000 miles) northwest, in the 860s and 870s. Greenland was first visited in about 900, when the Norwegian Gunnbjörn was blown off course. Settlement there began in the late 10th century, bringing further explorers, such as Eirík the Red, who surveyed much of the new land. According to a 12th-century saga, it was during a voyage to Greenland in 986 that Bjarni Herjolfsson was storm-driven south to reach the shores of North America. He made three landfalls, one of which is thought to

coincide with the site of a permanent Norwegian settlement dating from around 1000 near L'Anse aux Meadows, on the northern tip of Newfoundland. Herjolfsson was followed by other voyagers, notably Leif Efriksson (in 1003) and his brother Thorvald (between 1005 and 1012).

# TRADING AND RAIDING

Most Vikings sailed in search of profit, whether as traders or raiders. They exchanged goods at trading centres (emporia) in northern Europe and followed the river routes of western Russia – chiefly the Volga route to the Caspian – to gain access to the rich Muslim world (map 2). Between the later 8th and 10th centuries the natural resources of the north – particularly furs but also honey, wax, falcons, walrus ivory and large numbers of slaves – were exchanged for Arab silver, mostly at a great emporium in the land of the Volga Bulgars (pages 76–77). During the 9th century Norwegians and Danes also moved west, taking slaves from Ireland and Scotland via new trading settlements at Dublin and York.

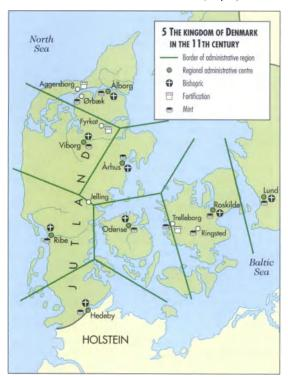
Commerce and plundering were linked: slaves were usually captured in raids and the trading centres became a natural target for raiders. Exploiting many of the established trading routes, Norwegians raided northern Britain from 796, and Danes quickly followed suit, moving along the Channel to attack southern England and northern France. Merchants were foreed to pay protection money and many of the old emporia (especially Quentovic, Dorestad and Hamwic) were repeatedly sacked. In the 840s and 860s settlements along the western coasts of France and Spain, and along the Mediterranean coast as far as Italy, were also raided.



▲ Alfred's newly constructed fortresses (the burhs) protected his kingdom from the second Great Army of 892–95. Many of its frustrated contingents then returned to the continent, creating chaos in Brittany and, under King Rollo, eventually being granted land to found the Duchy of Normandy at the mouth of the Seine in 911.

#### CONQUEST AND SETTLEMENT

A totally new level of activity unfolded in western Europe from the 860s with the arrival of the "Great Armies", independent (mostly Danish) groups led by their own kings but often totalling several thousand men and now enabling Vikings to settle in previously inpenetrable areas south of Scotland. The first Great Army landed in England in 865 and within five years had subdued Northumbria, Mercia and East Anglia. The next seven years saw a series of assaults on the one surviving kingdom, Wessex, which under Alfred the Great successfully resisted and defeated the Viking Guthrum at Edington in 878. The Vikings were given territory north of the River Thames, and this was formally established as Danelaw (map 3). Dissatisfied with this arrangement, some Vikings turned to continental Europe, and for 13 years (879-92) battles raged along the rivers of northern France, even reaching Paris. Following a serious defeat on the River Dyle the remaining Vikings returned to England in 892, but this time Alfred fended them off with ease (map 4).



▲ By around 1000 the Jelling dynasty had created the first Danish kingdom. It reduced local autonomy and created new political structures, allowing it to exploit both human and other resources of Jutland and its neighbouring islands.



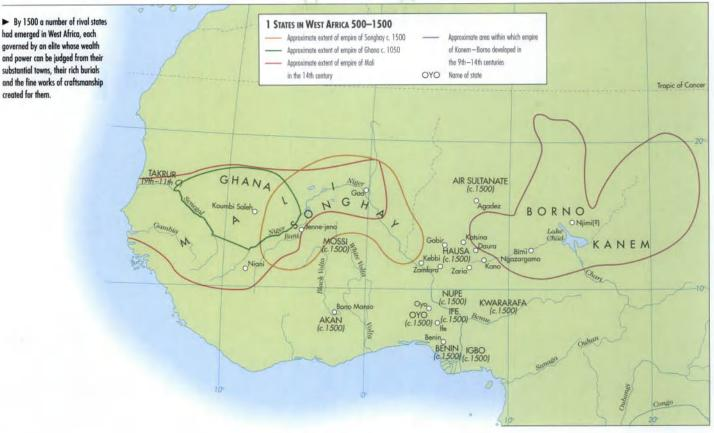
# THE FORMATION OF STATES

Danelaw never constituted a unified state, and when the Vikings no longer arrived in large numbers after 900 the Wessex monarchy swallowed up their territories to create the first united kingdom of England. By contrast, King Rollo's settlement in France eventually emerged as the independent Duchy of Normandy, and Viking trading stations in western Russia coalesced into a state in the 10th century (pages 70-71). However, the main forum of Viking state formation was Scandinavia itself. In about 800 no unified kingdoms existed there, but by around 1000 a dynasty with its capital at Jelling, led by Svein Forkbeard and his son Cnut, had established control over all of Denmark. Having suppressed their rivals they built fortresses, set up regional administrative centres, created the first native Scandinavian coinage and - because Svein and Cnut were also Christians - established a number of bishoprics (map 5).

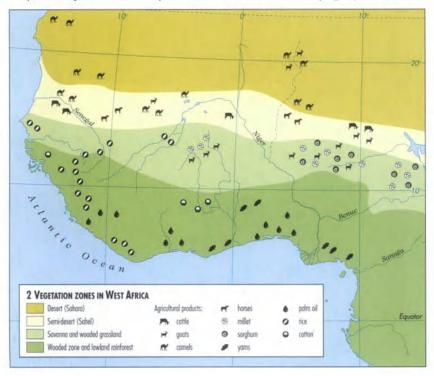
Similar processes began in Norway in the 990s, when Olaf Tryggvasson, returning from extensive raiding in England as a rich man and a convert to Christianity, founded the Norwegian monarchy. The entity he created was far from stable, however, and Sweden also remained politically fragmented. Thus when Svein and Cnut gathered forces for the conquest of England (1003–17) they were joined not only by Danes but also by numerous independent groups from across Seandinavia. Cnut became a strong ruler of England, but his hold on Denmark and Norway was weak, and on his death in 1035 his empire disintegrated. Within 50 years the Vikings had been driven out of England by the Normans, and by the 12th century they were no longer a force to be feared outside the shores of Scandinavia.

Even to the modern eye the Viking longships are impressive. The 9th-century, 16-seater Gokstad ship, recovered by a Norwegian excavation, is 23.5 metres (just over 76 feet) long, clinker-planked with thin oak attached by a combination of lashings and small iron plates to 19 frames built up from a huge keel. An Atlantic crossing of 1893 in a replica of this ship – mode in just 28 days from Bergen to Newfoundland – demonstrated the timeless efficiency of the design. It was, however, normally only used for coastal sailing; the broader and deeper halfship was considered more suitable for long-distance ocean crossings. ▲ Numbering several thousand men, the "Great Armies" which started to collect in western Europe from about 865 marked a new era in Viking expansion. Mainly Danish, they were large enough to conquer and settle whole Anglo-Saxon kingdoms and – when checked by Alfred the Great of Wessex in 878 — to cause similar disruption on the Continent by exploiting the major river systems of France and the Low Countries.

# STATES AND TRADE IN WEST AFRICA 500–1500



▼ The various vegetation zones of West Africa supported different agricultural regimes and produced different raw resources – such as gold from the savanna and forest, and salt from the desert. This diversity in turn helped stimulate the development of interregional trade. **B** arly West African states took a number of forms, varying in size from the vast Songhay Empire, which held in its sway many different ethnic groups, to smaller, more ethnically homogeneous Hausa eity-states such as Kano (map 1). Methods of government, too, were equally varied: the great medieval empires of the savanna and semi-desert Sahel regions employed often complex bureaucracies utilizing Muslim officials and the Arabic script, while in the forested region of the south, different systems existed which attached varying importance to the



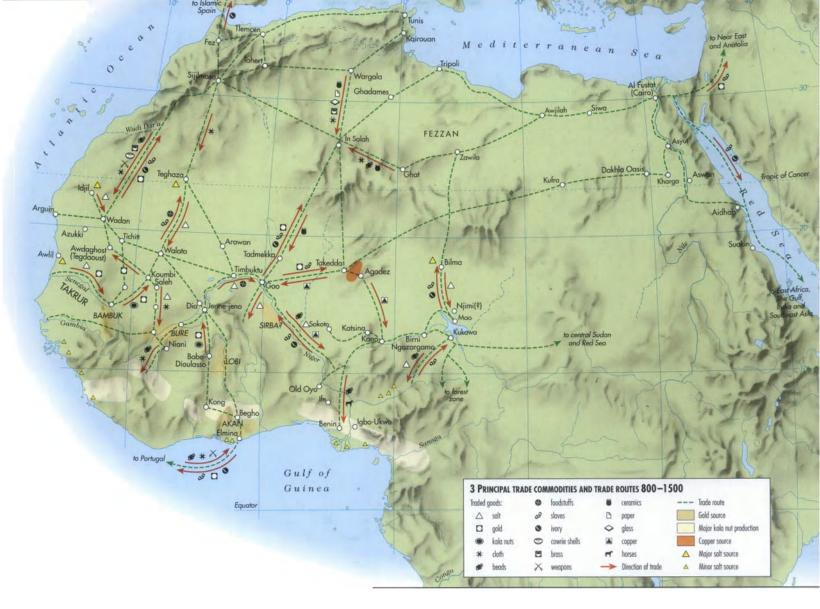
role of king. Among the Igbo in the Niger delta, for example, there was no king and loyalty to the state was maintained through religious ties, ceremonies and clans.

#### TRADE AND THE FORMATION OF STATES

Trade was intimately linked with the growth of states in West Africa, initially local and interregional in focus but later developing into long-distance trade across the Sahara. Trade flourished partly because of the existence of different environmental zones that stretched east-west across the continent and comprised the Sahara Desert, the Sahelian semi-desert, the Sudannic savanna and wooded grasslands, and finally the more heavily wooded region merging into the rainforest (map 2). The forms of agriculture practised varied between zones: for example, the yams cultivated in the southern wooded region could not be grown in the Sahelian or Saharan zones, whereas pastoralism or animal herding was viable in the Sahel. This variation resulted in a need to exchange commodities, often carried out by merchants from the Sahel or savanna regions (map 3).

Prosperity generated through trade, coupled with the growth of settlements at important trade centres, gradually led to urbanization and the foundation of states. Recent excavations have shown that the settlement of Jenne-jeno in Mali, the earliest town yet found in West Africa, was founded in about 300 BC and had developed into a thriving town by AD 500. Although Jenne-jeno never grew into a state, it served as a centre of trade where savanna commodities such as gold, iron and various foodstuffs were traded for Saharan salt and possibly – though this is less certain – for copper.

Another town founded in Mali by the 7th century was Gao, later to become the capital of the Songhay Empire. To the west, in Mauritania, the capital of the empire of Ghana also appears to have been in existence by this time, though only part of the settlement – the merchants' town of Koumbi Saleh – has so far been found. While Ghana was in all probability the first of the states founded in West Africa, events were also proceeding rapidly to the east of this area on the margins of Lake Chad. The kingdom of Kanem, east of the lake, was mentioned in an Arab document in the mid-9th



century and had certainly been in existence for some time before that. Later, apparently in the 14th century, this state shifted west of Lake Chad to Borno and became known as Kanem–Borno.

The forest regions, with their higher density of population than the savanna or Sahel regions, were a source of slaves, and states began to emerge in this area around the 12th century. Trade appears to have been linked with the growth of the Akan states in modern Ghana, an area rich in gold where trade centres such as Begho were founded perhaps as early as the 12th century. To the northeast the seven Hausa city-states, the Hausa Bakwai, were established during the 13th century. Together with a further seven related but non-Hausa states to the south, these formed a link in the 15th century between Kanem–Borno to the east and the Songhay Empire and the Akan states to the west.

The forest kingdoms also emerged comparatively early, with Benin (now famous on account of its bronze sculptures), occupied by the 13th century. Similar castings, predating those of Benin, were produced in Ife, birthplace of the Yoruba nation – a state with a well-developed tradition of forest farming, town living, crafts and government.

#### CONTACTS WITH THE MUSLIM WORLD

Indirect trans-Saharan trade is known to have occurred during the 1st millennium BC, but it is unlikely that caravans travelled right across the desert until the introduction of camels towards the end of that period. Archaeological evidence indicates that trans-Saharan trade became far more important with the consolidation of Islam in North Africa from the early 9th century AD, and from this time it had a major economic and social impact on the developing states of sub-Saharan Africa.

There was a great demand in the Muslim world for West African products, particularly gold, slaves and ivory. Among the items sent south in return were manufactured goods such as cloth, glazed pottery, glass vessels, beads, paper, brass and cowrie shells (later used as currency). Transport was by camel caravans, which travelled from well to well to the Sahelian trade centres of Koumbi Saleh, Tegdaoust and Gao. From there some of the goods were traded on further into West Africa – indicated, for example, by the discovery of many thousands of 9th-century coloured glass beads at the site of Igbo-Ukwu in the southern forest zone.

Through contacts with Muslim merchants, the Sahelian trade centres were exposed to Islam from the very beginnings of trans-Saharan trade with Muslim North Africa. Various local rulers of the empires of Ghana, Kanem–Borno, Mali and Songhay converted to Islam, which spread right across the region through the activities of local merchant groups such as the Mande or Wangara, who were responsible for much of the trade in gold and kola nuts from the Akan states. Hausa was also gradually Islamized but further south, in the forest states such as Ife or Benin, the traditional beliefs of animism were maintained, with religious and secular authority often intermixed.

#### THE ARRIVAL OF THE PORTUGUESE

Major events in the second half of the 15th century were to have far-reaching effects on the states, societies and trade systems of West Africa. Paramount among these was the arrival of the Portuguese on the west coast in the 1440s, followed by the establishment in 1482 of a Portuguese trading post at Elmina on the coast of modern Ghana. This meant that imported manufactured goods such as cloth could now be obtained directly from the coast and that another outlet for West African commodities was established. The slave trade across the Atlantic also began, starting with the first cargo of slaves from West Africa to the West Indies in 1518 – a momentous event with tragic consequences. ▲ Located on the inland Niger delta, the town of Jenne-jeno owed its prosperity to its great agricultural wealth, exporting rice, cereals, dried fish and fish oil to neighbouring regions by using the Niger as a transport highway. It was the first of many such towns that emerged in West Africa, all of them trading local raw materials and produce for everyday commodities and luxuries from other regions as far away as Muslim North Africa.

▼ Like the people of Benin, the Yoruba produced fine bronze heads and figurines. However, they are particularly renowned for their terracotta heads, such as this one of a 12th-13th century queen from Ife.



# STATES AND TRADE IN EAST AFRICA 500–1500

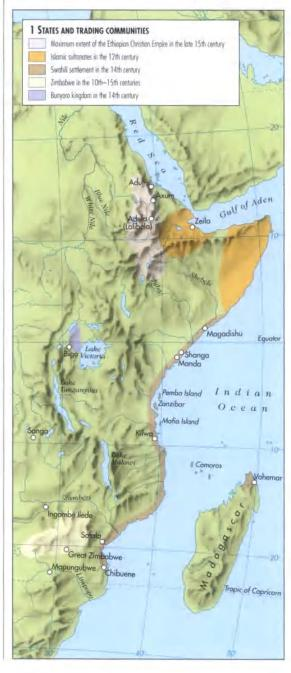


▲ Soapstone brought from a source 24 kilometres (15 miles) away was used at Great Zimbabwe to carve ritual objects in the form of people and birds.

 The agricultural communities that had colonized East and southern Africa in the 1st millennium AD developed into kingdoms and states in the early centuries of the 2nd millennium. Both cattle-herding and command of raw materials - including gold copper and ivory - were by now of major importance. In the north, following a mission of 543, Christianity had become established in the Axumite kingdom, while Muslim traders who settled on the coast from the 9th century were responsible not only for the introduction of Islam but also the development of Islamic states. Further inland elites emerged, marked by rich burials such as those at Sanga and by substantial centres such as Great Zimbabwe

In the 6th century East Africa was a mosaic of very different cultural groups employing a variety of subsistence strategies. Though in many areas foraging was still the primary means of providing food, agriculture and stockkeeping had already spread throughout the length of the continent. In areas such as the arid far southwest and the forests of central Africa, nomadic hunter-gatherers, being so well adapted to these environments, were still thriving in 1500 AD. However, by the 8th century more settled communities had also begun to be established, which frequently controlled resources such as copper and ivory or acted as trading settlements. Some of these settled communities later developed into kingdoms and became integrated into extensive trading networks.

In Ethiopia the Christian Axumite kingdom had begun to decline in the 7th century after losing control of its ports to the Arabs, and was finally destroyed in the 10th century. Christianity nevertheless remained strong in Ethiopia, and the focus of Christian Ethiopia (map 1) shifted south from Axum to Lalibela (then called Adefa). While the Axumite kingdom had been urban in character, the empire which



replaced it was largely feudal, its rulers shifting their court when local resources had been exhausted. Rock-cut churches, created between the 10th and the 15th centuries, are the main legacy of the Christian Ethiopian Empire.

### THE ISLAMIZATION OF EAST AFRICA

To the east and southeast of the Christian empire, Islamic trading settlements were established along the coast and along the trade routes leading into the interior from the major ports, of which Zeila was perhaps the most important. As the Muslim population increased, the creation of a number of Islamic sultanates led to conflict with the Christian Ethiopian Empire. During this period the Somali slowly expanded from around the Gulf of Aden – along the interior – to occupy much of the Horn of Africa. By the 12th century Islamization of this area had become well advanced.

During the 9th century a series of trading settlements, united by a common religion, language and style of living, emerged along the East African coast. These Swahilispeaking Islamic communities, though African, lay on a branch of the great trade routes connecting the Red Sea, southern Arabia and India, and they adopted various aspects of the cultures with which they came in contact. By the 14th century Swahili towns and settlements had greatly expanded from the early sites of Manda and Shanga and stretched from Mogadishu south to Chibuene, with communities on the Comores and Madagascar. Towns such as Kilwa contained fine, multi-storied houses built of coral, and their inhabitants ate a diet containing rice, spices and coconut – cosmopolitan Indian Ocean tastes.

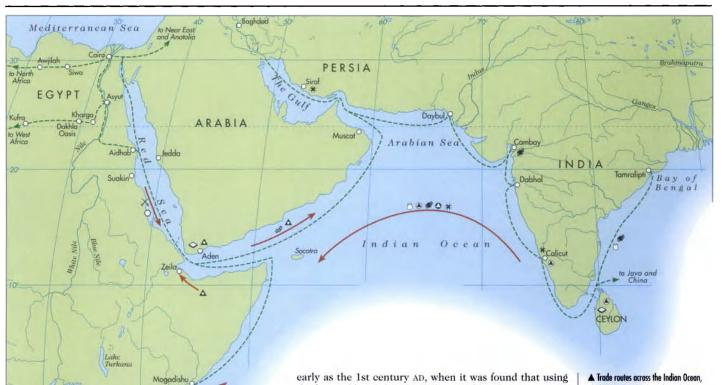
### STATE FORMATION IN THE INTERIOR

Political developments also occurred in interior East Africa. In the region of the Great Lakes a series of huge earthwork enclosures was built: at Bigo over 10 kilometres (six miles) of ditches and ramparts enclosed almost 300 hectares (750 acres). It is thought that these enclosures were used for corralling cattle and that this kingdom, which later came to be known as Bunyoro, based its wealth and power on its control of cattle. Further south, control of the copper and goldfields (map 2) may have been a factor in the rise of other powerful elites. An excavated sequence of burials at Sanga illustrates the emergence of a hierarchical society by the 10th century and the development of a currency system of uniform small copper crosses. Although the main copper belt was 200 kilometres (125 miles) to the south, the society represented in the Sanga cemetery used copper to indicate wealth and status.

On the Zimbabwe Plateau, with its highland and lowland grazing areas and its gold, iron, copper and tin resources, a powerful elite emerged at the beginning of the present millennium. Its capital was located at Great Zimbabwe (map 3), a substantial complex of stone towers and enclosures surrounded by daga (mud structures), which may have had a population of some 18,000 people. Similar stone structures are found across the plateau, indicating the extent of the authority exercised by the Zimbabwe elite. Religion may have played a role in legitimizing this authority: many ritual objects have been found at Great Zimbabwe, in particular soapstone carvings and monoliths, some surmounted by birds.

# EAST AFRICAN TRADE

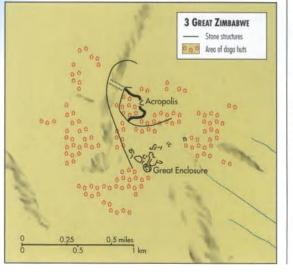
The control and exploitation of particular resources or of trade routes played a role in the development of virtually every state and kingdom in East Africa. The area was rich in resources – in metals such as gold, copper and iron, and in exotic materials such as ivory. Whereas West Africa, with its treacherous winds and coasts, had to rely on the trans-Saharan trade routes until the end of the 15th century, East Africa was connected from an early date to the trade networks of the Red Sea and Indian Ocean (*pages* 52–53), and beyond as far east as Java and China (*map* 2). At the northern end of the coast, traders may have been active from as



early as the 1st century AD, when it was found that using the favourable winds, a good dhow could make a return trip from Mombasa to Cambay during one monsoon season.

The main export from the Horn of Africa was slaves, shipped up the Red Sea and to the Arabian Peninsula. In return various manufactured goods were imported, including arms from the Arab world and ceramics from Arabia, Persia and China. Ceramics were also a major import along the length of the East African coast, where Swahili houses were built with rows of wall niches to display their collections of porcelain. Other imports included textiles, spices and sugar. Great Zimbabwe grew wealthy from the trading of copper, gold and iron ore, and the coastal trading towns controlled the export of various products – metals, ivory and slaves – from the interior, to which they transported beads.

The trading communities of the East African coast reached their height at the end of the 15th century. In 1497 a Portuguese expedition led by Vasco da Gama landed at Sofala, beginning a new chapter in the history of East Africa. Initially the Portuguese established forts at Kilwa and Sofala to safeguard their trade routes to India, but the rich coastal trade here soon became an equal attraction. The nature of these coastal settlements, and their relationship with the interior, would now alter irrevocably.



A Trade routes across the Indian Ocean, which had existed at least from the 1st century μ<sub>0</sub>, flourished during the period from 500 to 1500. Taking advantage of the monsoon winds in both directions, dhows sailed between the ports of East Africa, the Red Sea, India, Sri Lanka, Southeast Asia and China bearing raw materials, spices and luxury goods – among them Persian and Chinese porcelain.

In about 1250, stone structures began to be constructed at Great Zimbabwe, comprising drystone walls forming enclosures, platforms to support huts and a massive enclosure containing a conical tower. Great Zimbabwe was the capital of the rulers of a society that drew its wealth from both cattle-keeping and trading with the coastal states of East Africa. In the mid 15th century the settlement – like Kilwa on the coast – began to decline.



# CIVILIZATIONS IN MESOAMERICA AND SOUTH AMERICA 500–1500



▲ Gold – of which this Chimu tumi, or ceremonial knife, is made – was prized by many South American cultures for its symbolic connection with the sun.

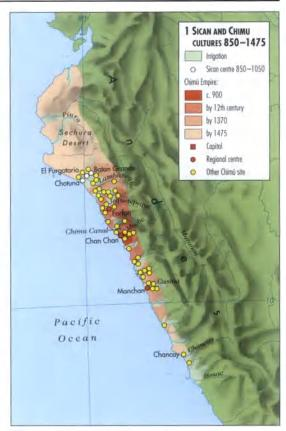
▼ The Yucatán Peninsula and adjacent regions were home to the Maya. In the period 500 to 800 large cities, some containing as many as 100,000 people, dominated the smaller cities and kingdoms under divine rulers. Calakmul, in southeastern Campeche, was by far the most active in forging alliances and orchestrating battles. A persistent antagonism existed between Calakmul and the similarly large and prestigious kingdom of Tikal, with bath apparently organized into state-like entities. Meseivation of the the second state of the second state state state state of the second state state state state of the second state st

# THE CHIMU CULTURE

To the west of the Andes the Chimu, a dynasty from the Moche Valley, gradually came to dominate a thin coastal strip in Peru between the 10th and 15th centuries (map 1). Iconographic clues suggest substantial continuity with the religion of the earlier Moche state (pages 34–35), although with a new twist: the capital city of Chan Chan contains ten immense enclosures thought to have served as mortuary temples for deceased Chimu emperors.

In three phases of expansion the Chimu lords extended control over and beyond the valleys once controlled by the Moche, with the same tendency of avoiding highland zones. Evidence of Chimu control in the south is patchy as local polities were incorporated by the Chimu without any substantial change to local government. By contrast, areas to the north may have been subjected to territorial conquest. Around 1350 the Chimu conquered the Lambayeque Valley, where the Sican culture with its rich burials and prosperous, irrigated settlements had succeeded the Moche. Chan Chan wielded heavy control until 1475, when the Chimu emperor was seized by the Incas (*pages 110–11*) and taken back to their highland capital of Cuzco.





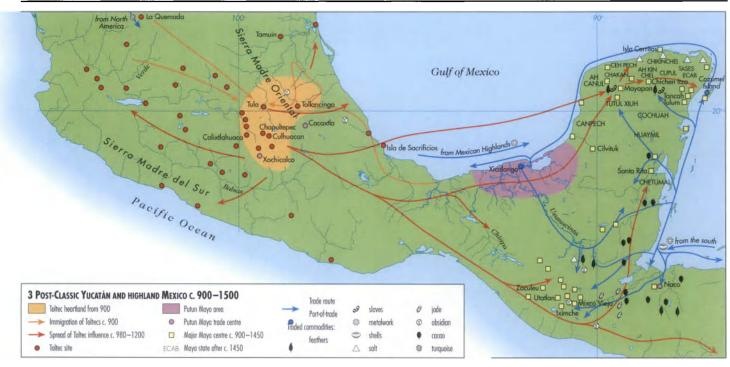
▲ At its height in 1475 the Chimu culture occupied a thin coastal strip from near present-day Lima to the Gulf of Guayaquil, in Ecuador. Sketchy historical evidence helps identify the the lords of Chimu and of its capital Chan Chan, who presided over an expansion that emanated from the Moche Valley. By 1200 this dynasty held sway over five valleys and by 1475, led by Emperor Minchancaman, it had vaulted over the Sechura Desert into a region formerly linked to the Amazonian cultural area. Great canals connecting river valleys facilitated irrigation agriculture and the growth of urban civilization in the heartland of the Chimu.

# THE LATER MAYA

In Mesoamerica the Maya went through great changes in the period between 500 and the Spanish conquest in the 16th century. Until about 800, kingdoms ruled by "holy lords" and administered by courtiers waged war and created alliances against a backdrop of a rising population – one that approached five million in the central Yucatán Peninsula alone (map 2). However, between 800 and 900 the population plummeted dramatically for a variety of reasons, some of them agricultural and meteorological (such as environmental degradation) and others political, including intensified conflict between elites.

The so-called "Maya Collapse" was more pronounced in the centre of the peninsula than elsewhere, partly due to a lower birth rate and a higher mortality rate here than elsewhere, but also because of large-scale movements of people into more peaceful zones. Thus while the reduced population of the central area settled on defended islands in lakes, some Maya groups undoubtedly moved to cities in the northwest which had only just overcome a severe water shortage by developing a new means of collecting and storing rainwater in underground cisterns.

At the time of the collapse, the large city of Chichen Itza lorded over a confederacy that shaped the northern peninsula (map 3). In the late 13th century the smaller city of Mayapan took over, its rule lasting until around 1450. The final years before the Spanish conquest saw power disperse into small kingdoms – a development that made the Yucatán Peninsula far more resistant to Spanish incursions than Tenochtitlan, imperial city of the Aztecs in the Valley of Mexico (pages 110-11).



# THE TOLTECS

The emperor of the Aztecs was one of the 15th-century rulers in Mesoamerica who claimed descent from the Toltecs, a legendary people who had inhabited the semi-mythical paradise city of Tula. There is some historical evidence to support these legends, Tula having been identified with a major ruined city which was at its peak around the 10th century and was abandoned and destroyed around 1160 (map 3). Its inhabitants, the Toltecs, included groups from the Gulf coast as well as Nahuatl speakers originally from the "barbarian" lands to the north. Monumental sculptures and other artwork at Tula show the Toltecs as warriors – and practising the Mesoamerican rituals of captive sacrifice and the ballgame.

Major conflict around 980 may have led one group of Toltecs to flee to the Yucatán, where religious and perhaps dynastic elements typical of Tula appeared in Chichen Itza at this time. The Toltecs remaining at Tula then came to dominate a large area of central Mexico, playing a major role in trading networks which stretched as far north as the Pueblo area of southwestern North America (*pages 108–9*), the source of highly-prized turquoise. After the collapse of Tula there was probably a major dispersal of its inhabitants, introducing Toltec elements into the Valley of Mexico, Cholula and the Maya area.

# THE TEUCHITLAN, TARASCAN, ZAPOTEC AND MIXTEC CIVILIZATIONS

Western Mexico (map 4) has often been described as the land of "enduring villages", each with deep-shaft tombs containing sculptures of everyday life. However, recent research has shown that from 500 to 900 this hilly, dry and remote part of Mesoamerica contained not only shaft tombs but also a distinctive temple type known as the *guachimonton*: a circular configuration of mounds around a central pyramid, often with a ballcourt extending out as an alley from the central group of buildings. The concentration of such features in the Teuchitlan Valley, together with raised field agriculture (*chinampas*) and fortified control points along valleys leading into this area, suggest a unitary state.

By the late pre-Conquest period a local people, speaking an isolated language known as Tarascan, controlled a large area of western Mexico around Lake Patzcuaro, from where they successfully harried the Aztecs. The Tarascans were exceptional craftsmen, particularly in their working of gold and silver. Their emperor, the *kasonsi*, commissioned stepped platforms known as *yacatas*, probably the funerary monuments of his ancestors. In a dualistic pattern also common in central Mexico the *kasonsi* shared power with a powerful priest.

To the southeast of the Tarascan kingdom, in the Oaxaca Valley, were the Mixtees. They had eclipsed the power of the Zapotees, who around 700 had abandoned their great Classic centre of Monte Alban in the valley and later moved to a new base at Mitla. Here the Zapotees constructed a fortified stronghold with fine palaces and continued to practise sacrificial rites until the arrival of the Spanish.

The Mixtees, who were originally based in a series of small warring kingdoms in the north and west of the Oaxaea Valley, expanded their territory by warfare and dynastic marriages during the Post-Classic period (between 900 and the Spanish conquest). By 1350 they controlled the Oaxaea Valley and influenced neighbouring regions as far as Cholula. Both the Mixtees and Zapotees suffered at the hands of the Aztees, but neither people was ever completely conquered; like the Tarascan Empire, both these culturess would soon be destroyed by powerful European invaders. ▲ After the "Maya Collapse" in the 9th century, Chichen Itza flourished before being replaced in the late 13th century by a political hegemony centred on the densely settled and walled city of Mayapan. Trading communities prospered both along the coast, particularly behind the protection of the barrier reef on the east coast of the Yucatán Peninsula, and in the southwest, home of the Putun Maya, who operated a major Post-Classic maritime network.

▼ From an original homeland somewhere in the Sonora Desert in the extreme northwest of Mexico, Nahuatl-speaking peoples – among them the ancestors of the Toltecs and Aztecs – migrated into central Mexico via western Mexico, an area that was subject to substantial population movements between \$00 and 900.

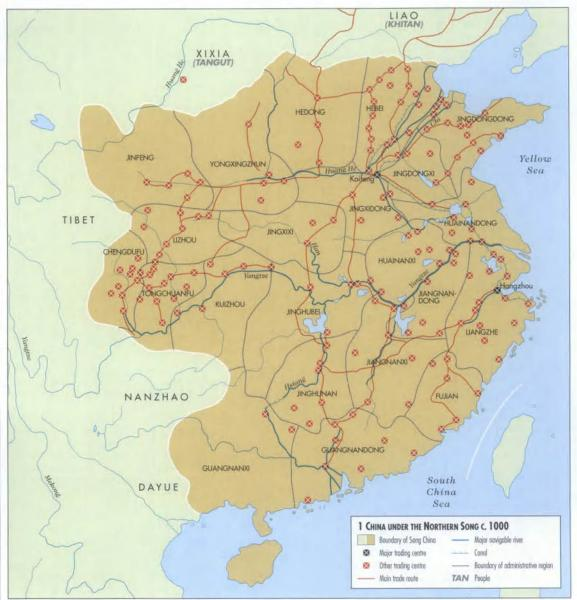


# EAST ASIA 907–1600

In contrast to the cosmopolitan and expansionist Tang dynasty, the Song dynasty was introspective and defensive. The threat from the north forced the Song to maintain a massive professional army, which by 1040 contained over 1,250,000 men. Military expenditure exploded and the production of arms and armour reached unprecedented rates. The Song also developed new methods of warfare: the first surviving formula for gunpowder dates from this period, although it had been invented under the Tang.



▲ A painted wooden carving of Buddha from Japan's Muromachi period (1335–1573) conveys a vastly different image to the traditional Buddhist figures of the Indian subcontinent. Arriving in Japan from China by the 6th century, Buddhism was hugely influential, notably in education, but it failed to replace the indigenous religion of Shinto.



Provide the fall of the Tang dynasty in 907 (pages 72–73), southern China was broken up into small "kingdoms" ruled over by warlords, while northern China was controlled by a rapid succession of "dynasties", the Later periods of the Liang, Tang, Jin, Han and Zhou. This period of disunity, known as the Ten Kingdoms and Five Dynasties, was ended in 960 by the general Zhao Kuangyin, who brought China under the control of the Song dynasty and reigned as Emperor Taizu until 976.

The reunified Chinese Empire (*map 1*) was rather different in character from its Tang predecessor. It was much smaller: Central Asia had been lost, and the Liao state in the northeast was controlled by the Khitan people, the Xixia state in the northwest by the Tangut people. The Khitan and the Tangut were non-Chinese, and the north presented a constant military threat to the Song. Initially the Song emperors established the northern city of Kaifeng as their capital. However, after the loss of much of northern China to Jurchen invaders, who created the Jin state, the Song established a second capital further south in Hangzhou.

## CULTURE AND ECONOMY OF THE SONG PERIOD

The Song period saw a great revival in Confucianism, regarded as the native Chinese philosophy, at the expense of Buddhism, which had been imported from India during the Tang period. The class of scholar-officials burgeoned as great emphasis was placed on civil service examination, which began during the Han period and continued under the Tang rulers, as the method of recruiting the governing elite. By the end of the era some 400,000 candidates sat exams each year, sometimes with hundreds of aspirants chasing a single post. Scholarly families fuelled a demand for the many new books of all sorts that the improvements in printing, such as woodblock printing and the use of moveable type, allowed to be produced. The Song era also witnessed new artistic forms, notably the rise of landscape painting – and indeed the Emperor Huizong (r. 1100–1126) was blamed for the loss of the north because he allowed his interests in art to distract him from government.

The population of China rose to over 100 million by 1100, with a much higher increase in the south than in the north. This demographic growth was accompanied by great economic growth and an expansion in mercantile activity, notably in waterborne trade, facilitated by the world's first paper money. Vast new tracts of land were opened up for agriculture, and the development of an unregulated property market led to the appearance of huge estates. All across China new cities flourished, often starting out as bustling markets but with tea houses and shops soon added to attract traders and customers. In the 13th century the Italian traveller Marco Polo was to describe the later Song capital of Hangzhou as the finest and most splendid city in the world.

#### EVENTS IN THE NORTHEAST

The Liao state in the northeast was a union of a number of Khitan tribes – originally from the margins of the Manchurian steppe – brought together by the ruler Abaoji in the early 10th century. Their state comprised a solidly Khitan northern part and a southern part divided into 16 provinces and occupied mostly by the three million Chinese ruled over by the Khitan. From the late 10th century the Khitan repeatedly attacked the Koryo kingdom in Korea, capturing the capital Kaegyong in 1011. There were also frequent forays against the Tangut to the west.

By the 12th century a new power had emerged in the northeast – a confederation of Jurchen tribes from the mountains of eastern Manchuria. Following victory over the Liao state in 1125, the Jurchen seized north China two years later and established the Jin dynasty (map 2). The Song dynasty survived in the south until 1279, when the whole country fell to the Mongols (pages 98–99); they were, in their turn, to be replaced in 1368 by the Ming dynasty.

#### KOREA AND JAPAN

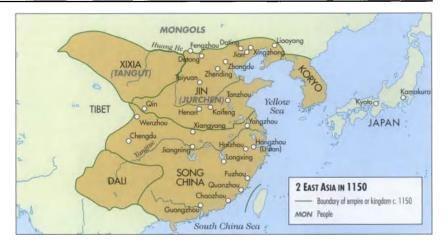
On the Korean Peninsula (map 3) the Koryo kingdom lasted until 1392. The later years of the dynasty were marked by repeated debilitating incursions by northern nomads and, from 1231, a series of invasions by Mongol armies. In 1232 the court was forced to flee the capital to Kanghwa Island and by 1259 the government had accepted Mongol domination. Rebellions and coups took their toll, and in 1388 General Yi Song-gye mounted a coup d'état, ushering in the Yi dynasty that was to last from 1392 until 1910 (map 4).

Hanyong, modern Seoul, replaced Kaegyong as the capital and in October 1446 Hangul, the new Korean script, was promulgated. Employing a phonetic alphabet, which can be learnt much more quickly than Chinese ideographs, this script brought literacy to the peasants and enabled the gradual appearance of a vernacular literature.

In Japan the seat of government shifted from Kyoto to Kamakura in 1185 as military overlords, or *shoguns*, took power from the emperor in Kyoto. The Kamakura period (1185–1335) saw the development of the militaristic *samurai* culture. In 1274 and 1281 two unsuccessful



▲ Under the Koryo, pottery manufacture flourished. Cultural achievements included the publication of the first Korean histories, while among technical innovations was the use of moveable type, leading to the world's first casting of metal type in 1403.

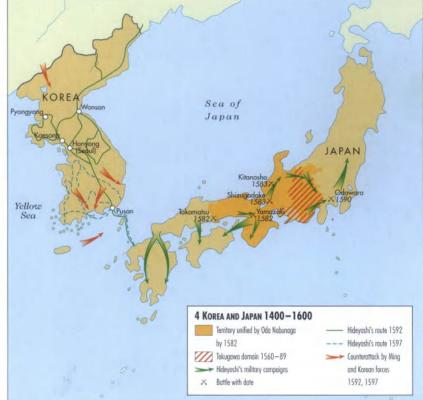


expeditions were launched against Japan from Korea by the Mongols. Power returned to the imperial capital of Kyoto in the Ashikaga or Muromachi period (1335–1573), but during the Onin Wars, which began in 1467 and continued for over a century, the country was wracked by bloody civil conflict. Christianity arrived in 1543, accompanied by new tools of war, including castle architecture and flintlock guns.

The internal fighting was ended by two successive unifiers of the country, Oda Nobunaga and Toyotomi Hideyoshi, whose respective castles give their names to the Azuchi-Momoyama period (1573–1613). After winning control of most of Japan in 1590, Hideyoshi failed in his first invasion of Korea in 1592 when his force of 160,000 men – aiming to conquer China after subduing Korea – were thwarted after the Korean admiral Yi Sun-Sin famously cut his enemy's nautical supply lines.

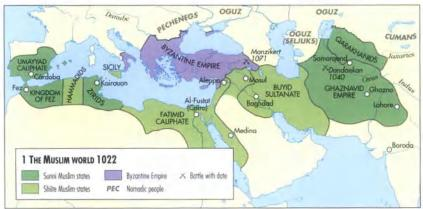
Japanese incursions into Korea were met with counterattacks by combined Ming Chinese and Korean forces, and indeed Hideyoshi died in his second attempt at conquering Korea in 1597. Power passed to Tokugawa leyasu, who established the Tokugawa Shogunate (pages 140-41) and closed the doors of Japan to the outside world. ▲ In 1161 the Jin dynasty adopted Kaifeng, the old Song seat of government on the Huang He, as their capital, while the retreating Song set up a new capital further south at Hangzhou.

▼ The 16th century in Japan is known as the era of the Warring States, or Sengoku period, during which regional warlords fought each other to win control of the country. When it ended, the Japanese rulers set their sights on conquering Korea.



# THE MUSLIM WORLD 1000–1400

▼ During the 10th century the political unity of the Muslim world collapsed. The Abbasid caliphs, previously dominant from the Atlantic to India, were replaced by a series of regional dynasties, and the caliph in Baghdad was reduced to little more than a religious figurehead. t the beginning of the 11th century the Muslim world stretched from Spain in the west to the borders of Central Asia and India (map 1). Yet the political and religious unity provided for most of the Muslim world by the Abbasid Caliphate – with the notable exception of Umayyad Spain – had been lost by the 10th century. The Abbasid Empire had fragmented and the central lands of Egypt and Iraq were occupied by the Fatimids and the Buyids, both Shiite states that rejected the Sunni caliph's religious authority. The caliph himself now survived as no more than



► Under Malik Shah, the Sejuk-led warbands of the Oguz Turks reunited much of the old Abbasid Empire. His authority was based loosely on a combination of personal prestige and the ability, furnished by his military successes, to distribute material reward to more or less autonomous subardinate rules, each with his own warrior following.



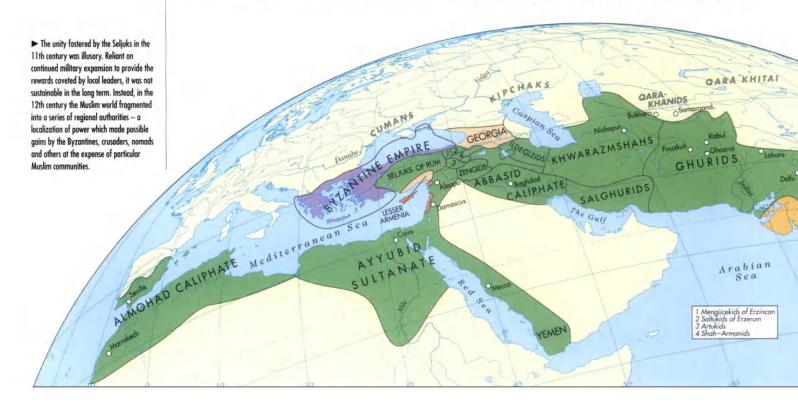
a powerless figurehead in Baghdad under the ignominious tutelage of a Buyid sultan. In the far west the Umayyad Caliphate was close to collapse and partition between a number of successor states – the *taifa* kingdoms – and the Maghreb (North Africa) was divided between several Berber dynasties. The major power in the east was the Ghaznavids, a Turkish dynasty of former slave soldiers whose only rivals were the recently converted Turkish Qarakhanids and the still largely non-Muslim Turkish nomads, especially the Oguz, on the steppe to the north. Muslim political weakness had already allowed the Byzantines to expand into Syria and Armenia, and it would soon open the way for Christian conquests in Spain and Sicily.

### THE GREAT SELJUK EMPIRE

In the west the Muslim retreat was only temporarily halted by the occupation of Muslim Spain by Berber dynasties from the Maghreb – first the Almoravids (1086–1143) and later the Almohads (1150–1228). In the central and eastern lands the situation was transformed first by the conversion of the Oguz Turks to Sunni (rather than Shiite) Islam, and then in 1038 by the Oguz invasion of Iran, led by the Seljuk dynasty. Victory over the Ghaznavids at Dandankan in 1040, the conquest of Baghdad from the Buyids in 1055 and the defeat of the Byzantines at Manzikert in 1071 enabled the Seljuks to create a loose Sunni empire that stretched from the edge of the steppe to Anatolia and Palestine. The religious, if not the political, authority of the Abbasid caliph was restored, and the next target was Shiite Egypt.

The so-called Great Seljuk Empire (to distinguish it from the later Anatolian state of the Seljuks of Rum) reached its zenith under Malik Shah (map 2). His death in 1092 opened a new phase of political instability and fragmentation which provided the opportunity in 1098–99 for Latin Christians from western Europe to establish the Crusader States in Syria and Palestine (pages 94–95). The Seljuks continued to rule in parts of western Iran as late as 1194, but the Seljuk era was over in Syria by 1117, and in most of eastern Iran by 1156. Only in Anatolia did an independent branch of the Seljuk dynasty flourish into the 13th century.

One beneficiary of Seljuk decline were the Abbasid caliphs, who enjoyed a new-found political independence in southern Iraq, but otherwise the central and eastern lands



of the Muslim world fell to Turkish dynasties. Several of these lineages, including the Zengids, the Ildegizids and the Salghurids, had their origins as *atabegs*, holders of delegated Seljuk authority (*map 3*), but there were two important exceptions – the Ayyubids and the Ghurids.

The Ayyubids were a Kurdish dynasty who began as soldiers serving the Zengids. The most famous Ayyubid, Saladin, overthrew the Fatimid Caliphate in 1171, so restoring Sunni authority in Egypt. Having expelled the Zengids from Damascus and Aleppo and retaken Jerusalem from the crusaders, he established himself as the dominant Muslim leader in the western Near East (pages 94–95).

The Ghurids were an Iranian dynasty from a tribal background in eastern Iran. They came to prominence serving the Ghaznavids and Seljuks – before, like the Ayyubids, taking over from their former masters as rulers in their own right. From the 1150s until their disastrous defeat by the nomad Qara Khitai in 1204, the Ghurids were the leading power in eastern Iran. Their conquests in India between 1192 and 1206, going beyond the earlier Ghaznavid territories based on Lahore, laid the foundation for the Turkish Sultanate of Delhi in 1211 and long-lasting Muslim rule in the subcontinent (map 4).

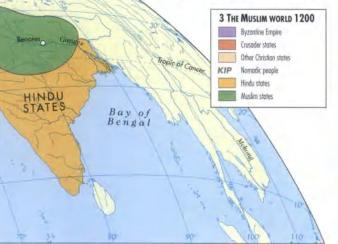
### THE MONGOL INVASIONS

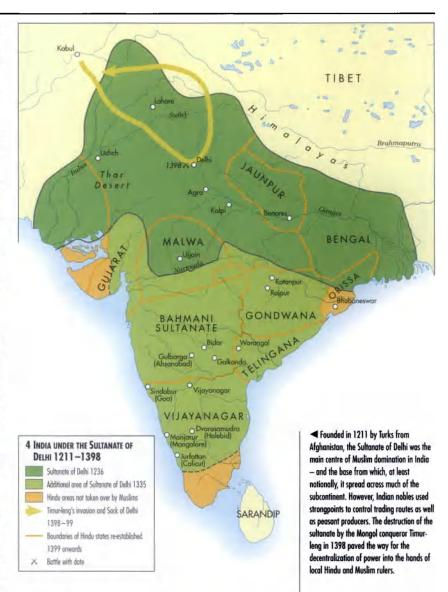
The late 12th century, the age of Saladin and the Ghurids, was a period of calm before a storm which threatened the complete destruction of Islam. From 1219 the pagan Mongols invaded and gradually conquered the area of modern-day Iran, Iraq and eastern Anatolia (*pages 98–99*). Baghdad was sacked in 1258, and the last generally recognized Abbasid caliph put to death. In the West, Christian armies were conquering most of what remained of Muslim Spain – and in 1217–21, and again in 1249–50, they threatened to seize Cairo and end Muslim rule in Egypt.

The Muslim world was saved partly by disunity among the Mongols. After 1242 the Mongols in the west were divided between the Golden Horde, the Ilkhanate and the Chaghatai Khanate, and they frequently fought one another as fiercely as they did their non-Mongol enemies (map 5). Islam as a religion and a culture also proved capable of converting some of its conquerors. Although the Spanish Christians proved resistant, both the Golden Horde and the Ilkhan Empire had converted to Islam by the early 14th century. Muslim survival was also due to fierce resistance – in India from the sultans of Delhi, in Syria and Palestine from the Mamluk rulers of Egypt.

#### THE MAMLUKS OF EGYPT

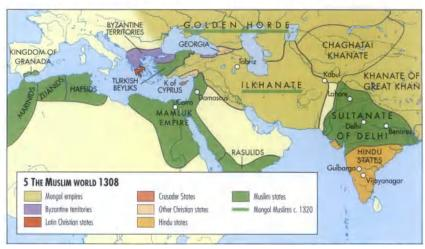
Slave soldiers or mamluks (usually Turks imported from the steppe) had been a feature of Muslim armies since the 8th century. The Egyptian mamluks serving the Ayyubids were mostly Kipchak Turks, brought as slaves from the Black Sea and





taken to Egypt, where they were converted to Islam and trained to become a formidable military force. In 1250, after the French crusader invasion landed, the leaders of one of the main mamluk regiments murdered the last Ayyubid sultan in Egypt and seized power. By the beginning of the 14th century the Mamluk regime had permanently halted the Mongol advance – and expelled the crusaders from their last coveted territories on the Levantine mainland.

▼ Mongol military power conquered much of the Muslim world in the 13th century. However, because the Mongols converted to Islam their fragmented empire failed to threaten Muslim religious and cultural domination of most of the lands of the former Abbasid Caliphate.

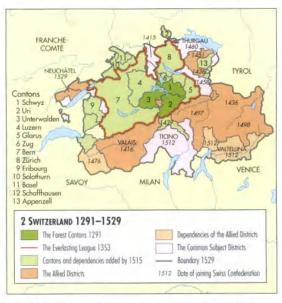


# THE HOLY ROMAN EMPIRE 962–1356

When the East Frankish king, Otto I, was crowned emperor by the Pope in Rome in 962, his empire comprised those lands north of the Alps which had formed the East Francia of the 843 Carolingian partition (pages 74–75) together with Lotharingia (the 843 "middle kingdom" to which Burgundy – the territories from Basel to Provence – was to be added in 1032–34), and Lombardy (map 1). This empire was passed on with relatively minor geographical alteration thereafter to his son and grandson (Otto II and Otto III) and then to his Salian, Staufen, Welf, Luxembourg and Habsburg successors.

▼ The Holy Roman Emperor claimed to be the temporal sovereign of western Christendom, ruling in co-operation with the spiritual sovereign, the Pope. However, the empire never encompassed the whole of western Christendom and had little political substance in Italy, while relations with the Pope were often stormy. By taking the imperial title, Otto was deliberately presenting himself as the successor of Charlemagne – restorer of the Christian empire in the west – in order to enhance his prestige. Two centuries later, when Frederick Barbarossa succeeded to the same kingship and imperial status, he reaffirmed the continuing tradition by instigating Charlemagne's canonization and by adding the word "holy" to the name of the empire. A further two centuries later, in 1355, Charles IV of Luxembourg secured his imperial





▲ The Swiss Confederation grew from an initial "peace association" formed by the three Forest Cantons in 1291. It expanded in the mid-14th century to include the towns of Luzern, Bern and Zürich in a league which controlled the trade route from the Rhine Valley across the Alps via the St Gotthard Pass.

coronation in Rome, and then, in 1356, issued the Golden Bull. This came to be viewed as the basic constitutional law of the empire, defining as it did the right of seven Electors meeting at Frankfurt – the archbishops of Mainz, Cologne and Trier, the Count Palatine of the Rhine, the Duke of Saxony, the Margrave of Brandenburg and the King of Bohemia – to designate the emperor-elect, also called "King of the Romans". In this form, the Empire continued until its dissolution in 1806.

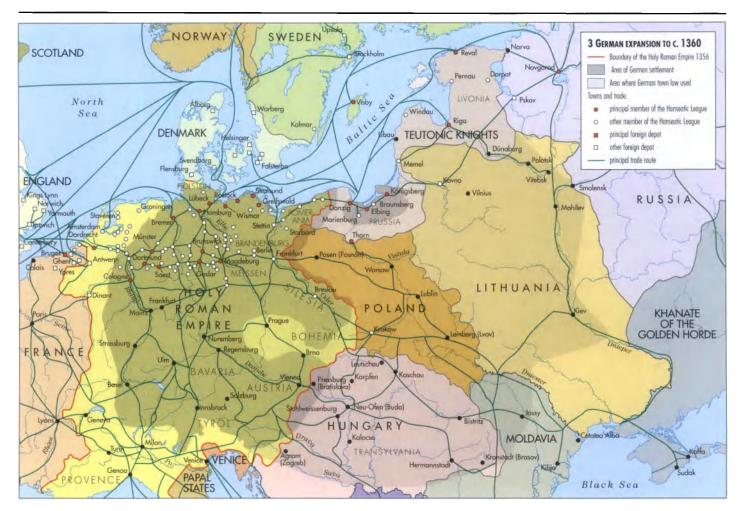
# THE ITALIAN KINGSHIP

Within the Empire the sense of two component kingships was maintained: the primary northern kingship comprising Franks, Saxons, Swabians, Bavarians and Lotharingians, and the southern secondary kingship of the Lombards. The emperor-elect, chosen by German princes, travelled south across the Alps to secure recognition in northern Italy and coronation by the Pope in Rome, but there was little governmental substance to his position in Italy. Intermittently, attempts were made to change this situation. Between the mid-10th and mid-11th centuries the Liudolfing and Salian emperors spent lengthy periods south of the Alps. In the years 1158-77 the Staufen emperor Frederick Barbarossa sought to benefit from the gathering pace of economic growth and north Italian trade (pages 100-1), but failed to win a decisive victory over the Lombard League of northern town communes. His son successfully took over Sicily and southern Italy in 1194, but his grandson's renewed attempt in 1236-50 to master Lombardy was thwarted by the alliance of communes and Papacy.

The pattern of northern intervention in Italy survived the Staufens' loss of the Sicilian as well as the German kingship in 1254–68. However, after the expeditions of Henry of Luxembourg in 1310–13 and Ludwig of Wittelsbach in 1328, imperial jurisdiction south of the Alps was merely theoretical. In practice, government and polities evolved as an autonomous system of local regimes – and the flowering of both Italian economic enterprise and Renaissance culture developed independently of the Empire (pages 102–3).

# THE NORTHERN EMPIRE

In Germany the king's position was stronger than in Italy, yet here too the force of localism was of primary importance. Traditions of local lordship and identity were very powerfully entrenched, pre-dating the Carolingian "unification" of the region under a single kingship, and



remained the necessary framework of government. It was impossible for any single authority to exert control over so large and diverse an area and even when – in Germany as elsewhere in the 12th and 13th centuries – more bureaucratic governmental techniques were developed, they benefited local rulers rather than the emperor. These local rulers might be noble dynasts, communal associations in individual "free towns", or more varied groupings. Among the latter the Swiss cantons, which included both Alpine rural communities and towns, were the most successful in consolidating a separate existence (map 2).

#### EASTWARD EXPANSION

Both the diversity and the extent of German society were enhanced between the 10th and 14th centuries by largescale expansion eastwards. In the 10th century the Saxon Liudolfings gained acceptance as kings through their successful military leadership in warfare against the Slavs east of the Elbe – and above all against the Magyars who, from 900, were raiding along the Danube Valley. The victories of Henry I in the north in 933 and Otto I in the south in 955 opened the way to German movement eastwards, in a number of permutations of tribute-taking and landsettling ventures (map 3).

After the 11th century, kings and emperors had little to do with such expansion. Instead, local dynasties – such as the Babenbergs in Austria or the Wettins in Meissen – recruited the necessary human resources of peasant farmers and urban traders and provided the local structure of military and juridical organization. This movement of eastward expansion far exceeded even the expanded limits of the Empire (Reich), whose princes attended the Reichstag and engaged in the politics of elective kingship. Throughout east-central Europe, with the active encouragement of local rulers, German communities, equipped with German customary law, were induced to settle alongside Slav and Magyar populations.

From the mid-12th century some of these local rulers were connected with crusading impulses (pages 94-95). The Wendish Crusade from 1147 to 1185, waged by German princes and Danish kings, brought forcible Christianization to Holstein, Mecklenburg and Pomerania. A further series of crusades developed after 1200 in the east Baltic area of Livonia, extending into Finland by the 1240s under the impetus of Swedish conquest. Most notably, from the 1220s the Teutonic Order (an organization of soldier-monks, founded in Palestine in the 1190s, whose members were recruited from the Rhineland and other parts of the Empire) acquired independent rule in Prussia and from there waged the "Perpetual Crusade" against the pagan Lithuanians.

# THE HANSEATIC LEAGUE

The 12th and 13th centuries also saw the creation of a network of German maritime enterprise in the Baltic, from Novgorod to Flanders and England through the North Sea. The timber, furs and grain of Scandinavia, northern Russia, and the southern hinterland of the Baltic were shipped westwards, with return cargoes of cloth and other manufactured commodities. Merchants formed associations (hanses) to protect and enhance their trade and in the 13th century this trading network developed into the Hanseatic League (map 3). The League linked the newly founded German towns (dominated by the Hanseatic merchants) on the southern Baltic coast between Lübeck and Riga, both southwards to the German hinterland and the newly exploited lands to the east, and northwards to Scandinavia. Throughout t is area local rulers awarded grants of privilege in retu n for profit-sharing arrangements, thus contributing .) German economic and cultural expansion within Europe.

▲ By the 13th century the movement of Germans eastwards had advanced the limit of the Empire over a wide band of territory from Austria north to Meissen, Brandenburg, Holstein, Mecklenburg and Pomerania. In the 1220s the Teutonic Order contributed to the defence of Hungary and Poland against their pagan neighbours in Transylvania and Prussia, and in the following decades it established control over Prussia and Livonia. From here it waged the "Perpetual Crusade" against the pagan Lithuanians until 1410, when it was defeated at Tannenberg by the Poles and Lithuanians (whose conversion to Christianity was achieved in 1386–87 by the less violent method of dynastic marriage diplomacy).

# FRANCE, SPAIN AND ENGLAND 900–1300



▲ The more important regional powers in France and Burgundy around 1050 included Normandy, Flanders, Anjou and Toulouse as well as the Capetian kings. Their authority was no more stable than had been that of the Carolingians. ▼ The kings of Aragon were united in 1137 with the already powerful counts of Barcelona, and they used the growing commercial wealth of the port of Barcelona to extend their control to southern France through the imposition of feudal ties. ▼ The Christian kings in Spain strengthened their position by organizing opposition to the Muslim rulers in the south. Having held out against the Almohads and Almoravids, they overran much of the Muslim territory in the 13th century. Between the 10th and 13th centuries much political control in France, Spain, England and other areas of western Europe was devolved to local landowning aristocracies who built castles and employed armoured knights to assert their power over the peasants. Depending on circumstances, these local magnates came more or less under the control of kings or regional lords. There was no simple pattern, but underlying changes in the economy meant that the power and influence of kings and regional lords, after declining during the 11th century, had generally grown by around 1300.

# THE KINGDOM OF FRANCE

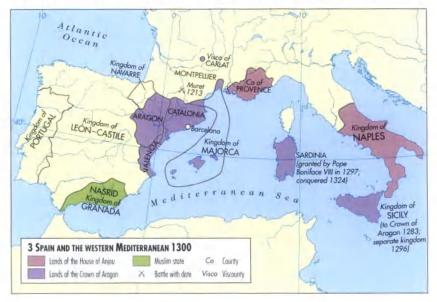
During the 8th and early 9th centuries the French Carolingian kings (pages 74-75) had been immensely successful in harnessing the aristocracy in a common enterprise. However, by the end of the 10th century royal power and the political structure of West Francia were undergoing a fundamental transformation. One reason for this was that in about 950 the economy of western Europe had entered a phase of steady growth, marked by rising population, new settlements and an increasing volume of exchange (pages 100-1). At the same time the Carolingian lands in West Francia had been given away or sold off in an attempt to buy support - and lacking any obvious foreign enemy either to plunder or unite against, the French kings had soon been reduced to comparative impotence. By 987, when Hugh Capet replaced the last Carolingian king, royal authority extended little beyond the small royal domain in the Île de France (map 1).

The extent to which power had devolved varied from area to area, and authority by no means remained stable. In the county of Macon, for example, the counts had largely thrown off the authority of the dukes of Burgundy by 980, only to then find their own authority steadily undermined. As a result, by about 1030 the local castle-holders (*castellans*) and great churches were in effect independent, with their own courts exercising private justice – "banal lordship" – over a large subject population.

# THE CONSOLIDATION OF POWER

By the 12th century three factors tended to favour larger and more coherent political units. First, the growing profits arising from customs, tolls and urban expansion were more easily exploited by regional powers than by independent castellans. As trade across Europe increased, the taxation of its profits at regional level made kings and other greater lords a dominating social force. Second, the increasing use of written records and accounts gave rise to a new bureaueracy of clerks, accountants and lawyers whom only the wealthiest could afford to employ, but who in turn allowed a





much more effective exploitation of resources. Third, the spread of feudal relations enabled kings, on the basis of their growing wealth, to impose greater obligations on their castle-holding subjects.

# SPAIN: THE RISE OF ARAGON

An example of these factors being turned to good effect is the rise of the House of Aragon. In the late 11th and 12th centuries the counts of Barcelona (from 1137 also kings of Aragon) imposed feudal ties on the aristocracy of Catalonia, and went on to do the same in the kingdom of Burgundy for the turbulent aristocracy of the county of Provence (map 2). Although Count Pere II's defeat and death at the Battle of Muret in 1213 brought an end to Aragonese power north of the Pyrenees, his successors had carved out a substantial Mediterranean empire by the end of the century (map 3).

Controlling and directing the reconquest of Muslim Spain was a further lever of power in the hands of Christian Spanish monarchs. During this period, the Christian kingdoms first terrorized the successor states (*taifas*) to the once-powerful Muslim Umayyads (*pages 88–89*), and then held out against the counterattack of the Berber Almoravids and Almohads before overrunning most of what was left of Muslim territory in the 13th century.

#### ENGLAND: A PROCESS OF CENTRALIZATION

During the 10th and early 11th centuries the Anglo-Saxon kings faced the threat of Viking conquest, and in the process forged a sophisticated and centrally controlled administrative machine. A network of shires was created, and royal mints enabled the Crown to enforce a standardized coinage and gain a considerable income through regular remintings.



**4 ENGLISH LANDS 1295** Area controlled by English kings Area under Marcher Lordships Itish districts outside the limits of royal authority Kingdom of Scotland Norwegian territory Maior castle H × Battle with date COTLAND Churn 121 n 1314 T Yor Grimshy Harlech Bort Aberystwyth

> By 1265 the Capetian kings directly or indirectly ruled large areas of France, and the extent of English-controlled territory had been greatly reduced.

▲ The English crown effectively controlled most of the British Isles by 1300. Its advance into Scotland came to a halt in 1314 at the Battle of Bannockburn.

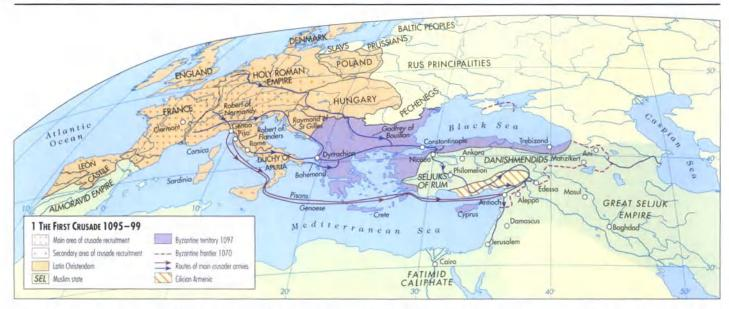
The Norman Conquest in 1066 paradoxically reinforced the English state, sweeping away aristocratic rivals to the crown and leaving William I and his successors with the most centralized and best administered state in western Europe.

As in Spain, royal power in England benefited from controlled expansion and the distribution of any profits arising from it. Between the 11th and 13th centuries the English kings conquered Wales (complete by 1295) and Ireland (from 1169), and threatened to do the same to Scotland until their defeat at Bannockburn in 1314 (map 4). The English kings also extended their territory in France. By the time Henry II ascended the throne in 1154 he ruled, in addition to England and Normandy (which he had inherited from his mother), territory in western France (inherited from his Plantagenet father); further territory had come with his marriage to Eleanor of Aquitaine (map 5).

### FRANCE: CAPETIAN DOMINANCE

In France, luck and political skill favoured the Capetians. The death of Henry II's son Richard I in 1199 opened the way for the French king, Philip Augustus (1180–1223), to deprive Richard's brother John of French lands, including Normandy and Anjou, in a series of campaigns between 1203 and 1206. Philip's achievements, confirmed by a decisive victory in 1214, transformed the political geography of western Europe, with the Capetian kings now dominant (*map 5*). Paris became the uncontested political and administrative hub of the kingdom, and an intellectual centre for the whole of Latin Christendom.

# THE WORLD OF THE CRUSADERS 1095–1291



▲ The backbone of the armies of the First Crusade was provided by knights travelling as part of their lords' households. The capture of Jerusalem in July 1099 after two years' journeying — and a series of unlikely military victories — convinced survivors and contemporaries that the enterprise had been blessed by God. Over the course of 200 years a total of five major and several minor crusades set out from Christian Europe with the declared aim of either recapturing or protecting the Holy Land (Palestine) from the Muslims. The first was launched at Clermont in central France on 27 November 1095 by Pope Urban II. A vast number of people – perhaps about 100,000 – were inspired to take part in a penitential military pilgrimage to recover the Holy Sepulchre in Jerusalem (map 1). For the Pope the expedition was a response to Byzantine appeals for help in the wake of the Turkish conquest of Anatolia, offering the



opportunity to raise papal prestige through the leadership of Latin Christendom in such a spiritually beneficial enterprise. For the participants it was, perhaps above all else, an opportunity to earn salvation, their enthusiasm testifying to the degree to which Christian teaching had implanted in Western society a fear of the dreadful fate after death that awaited people who had not atoned for their sins. However, hopes of land, booty and fame were also important.

# THE CRUSADER STATES

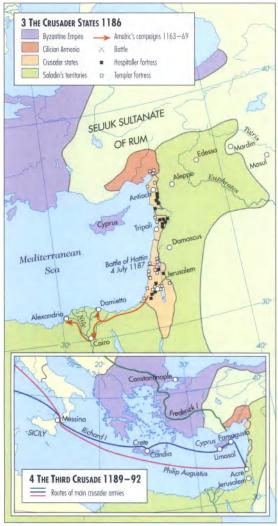
By the time the expedition reached Jerusalem there were barely 14,000 crusaders. They nevertheless managed to capture the city and, over the next 40 years, establish and expand the boundaries of four states in the surrounding region: the kingdom of Jerusalem, the county of Tripoli, the principality of Antioch and the county of Edessa (map 2).

Their initial success owed a great deal to the temporary political divisions in the Muslim world. The death of the powerful Seljuk sultan Malik Shah in 1092 had plunged the sultanate into a complex civil war. Ultimately Malik Shah's son Berkyaruk prevailed, keeping control of the area of present-day Iraq and Iran, but Ridwan and Dukak, the sons of his uncle and chief opponent, Tutush (d. 1095), still ruled in Aleppo and Damaseus respectively. The brothers were loath to co-operate with each other, with Kerbogha (the Seljuk governor of Mosul whom Berkyaruk sent to bring help against the erusaders), or with the Shiite Fatimid Caliphate in Egypt. The Fatimids had ruled most of Syria and Palestine through the 11th century up to the 1070s, and had themselves receptured Jerusalem from the Seljuks only a year before the crusaders entered the city in 1099.

The Second Crusade (1146–48) failed to take Damascus, and after 1154 the situation changed significantly. In that year Mosul, Aleppo and Damascus were united under the aggressive leadership of Nur al-Din, who deliberately underpinned his authority with an ideology of holy war against the crusaders. The decline of the Shiite Fatimid Caliphate also altered the balance of power. The agricultural and commercial riches of Egypt were potentially the key to domination of the Levant. However, attempts led by King Amalric of Jerusalem between 1163 and 1169 to conquer or control Egypt merely encouraged Nur al-Din to send one of his generals, a Kurd called Saladin, to keep the crusaders out. Saladin successfully fought off the crusaders, before putting an end to the Fatimid Caliphate in 1171 (*map 3*).

After Nur al-Din's death in 1174, Saladin gradually dispossessed his former master's heirs, and by 1186 they had been forced to recognize his overlordship. Saladin was now able to wage war with the combined resources of Egypt and Syria, and in July 1187 he inflicted a crushing defeat on the crusaders at the Battle of Hattin, near the Sea of Galilee.

Despite many appeals, the Christian rulers of the Crusader States were unable to attract sufficient military manpower to ensure the survival of their territories. Many western Europeans did settle in the East, but most regarded crusading activity as an extended penitential pilgrimage rather than the start of a new life as a colonial elite. Those who did settle gradually acclimatized to an extent that pilgrims and crusaders fresh from the West found disconcerting.



▲ The crusaders' hold on the Holy Land was threatened by the rise of Saladin and the unification of Egypt and Syria. However,

during the Third Crusade, Richard I of England came close to reversing Saladin's 1187 conquest of Jerusalem.

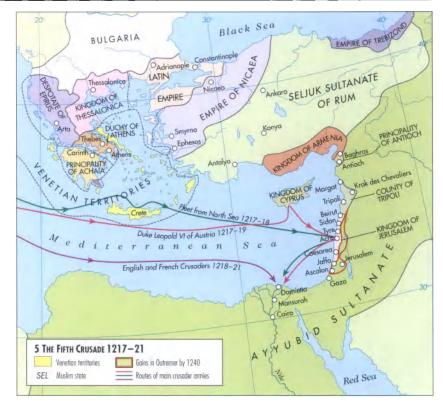
# THE THIRD, FOURTH AND FIFTH CRUSADES

The Crusader States were saved from complete extinction by the arrival of the Third Crusade (1188–92) (map 4); political divisions among Saladin's Ayyubid heirs and then the growing Mongol threat to the world of Islam (pages 98–99) prolonged their existence. At the same time Western enthusiasm for crusading only continued to grow, and in fact Latin territories in the eastern Mediterranean reached their greatest extent in the early 13th century.

The Fourth Crusade (1198–1204) was diverted to conquer Constantinople, and its aftermath saw the creation of a series of Latin states on former Byzantine territory (map 5). The Fifth Crusade (1217–21), with contingents from Germany, Italy, Austria, Hungary, England and France, appeared close to success in Egypt before its final defeat in 1221. The French king Louis IX invested enormous resources on crusading in the east, but his Egyptian expedition of 1249–50 ended in disaster. The powerful Mamluk state which replaced the Ayyubids after 1250 (pages 88–89) was initially more concerned with the imminent threat from the Mongols, but as that receded the Mamluk advance proved relentless, culminating in 1291 in the fall of Acre, last of the major crusader strongholds in the Near East.

#### THE ESTABLISHMENT OF MILITARY ORDERS

The crusading movement between 1095 and 1291 is striking evidence of the militaristic nature of Western aristocratic culture. It also reflects the importance of European sea



power, especially that of Venice and Genoa, whose ships carried many of the crusaders to Palestine. During this period European maritime power grew to dominate the Mediterranean, creating a base of experience for later expansion to the Americas and the East. The failure to maintain crusader settlement in the Levant reflects the strength of Muslim opposition, but also the inadequacy of crusader manpower and resources. Even at their greatest extent in the 1140s the Crusader States amounted to little more than an embattled coastal strip.

One solution was the establishment by 1139 of the military orders of the Hospital of St John and the Knights Templar. Effectively knights living by monastic rule, both the Hospitallers and the Templars soon acquired extensive properties in the West which gave them the financial strength the settlers lacked. From the 1140s onwards many crusader lords found it necessary to hand over their more exposed strongholds to the military orders, who alone had the means to maintain and defend them.

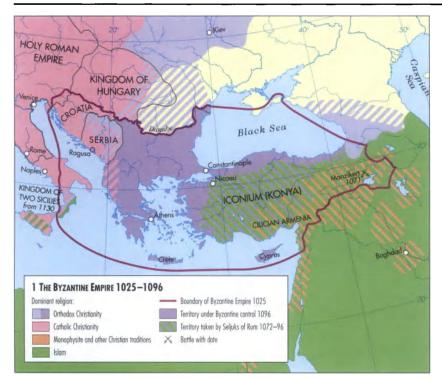
Soon after its inception the crusading idea was transferred to other contexts. The war against the Muslims in Spain was now treated as a crusade, as was that against the pagan Slavs, Lithuanians and Balts in the north, where the Teutonic Knights – founded in the Levant in the 1190s – played a major role (*pages 90–91*). Also treated as crusades were expeditions to crush heresy, such as the Albigensian Crusade in southern France (1209–29) and those against the Hussites in Bohemia (1420–21, 1427, 1431), as well as those against political opponents of the Papacy. One such opponent was the Emperor Frederick II, who had actually taken part in a crusade in 1228–29, but himself became the target of a papal crusade in 1240–50.

Even after 1291 crusading remained deeply rooted in Western chivalrie and popular culture through to the Reformation of the 16th century, and resistance to the Muslim Ottomans could still be seen in crusading terms in the 17th century. The Templars were suppressed in 1312 in the wake of heresy charges brought by Philip IV of France, but the Hospitallers survived (on Rhodes until 1522, on Malta until 1798), and do so still with their headquarters in Rome. In the modern Islamic world the crusading movement has come to be seen as evidence of the long and bloody past of Western Christian imperialism. ▲ The Fifth Crusade was an attempt to destroy Muslim power through the conquest of Egypt, whose commercial and agricultural wealth was the key to long-term control of the Near East. Ironically, more was achieved by the excommunicate crusader, Emperor Frederick II, who in 1229 recovered Jerusalem by negotiation.



▲ Captured from the Byzantines by the Seljuk Turks in 1084, Antioch was taken by the forces of the First Crusade in 1098. The principality it served — one of the four Crusader States — remained a Christian outpost for nearly two centuries.

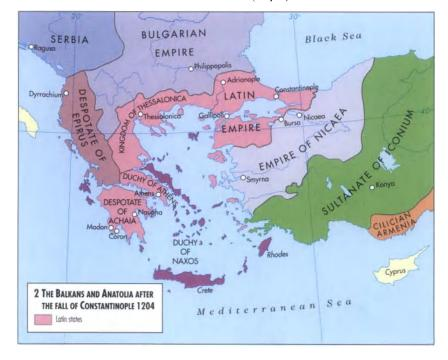
# THE DECLINE OF THE BYZANTINE AND RISE OF THE OTTOMAN EMPIRES 1025–1500



▲ After 1025 the Byzantine Empire lacked the infrastructure and resources to maintain the boundaries that had been established under Basil II. In the east their defeat in the Battle of Manzikert in 1071 enabled the Seljuk Turks to establish themselves in Anatolia, while the Normans took over Byzantine territory in southern Italy.

▼ Following the sack of Constantinople by the Fourth Crusade in 1204, Byzantine lands were divided up. Territory in Europe came under the control of a Frankish emperor, who tried unsuccessfully to convert the populace to Catholicism, while the centre of Orthodox power shifted to Nicaea in northern Anatolia.

hen the Byzantine warrior emperor Basil II died in 1025 he left an empire that had doubled in size during his reign and presented a serious challenge to its Muslim neighbours. Unfortunately for the Byzantines, subsequent emperors could not maintain the impetus achieved under Basil. They became embroiled in the ecclesiastical politics that provoked the "Great Schism" of 1054 - a theological split between the Orthodox and Western churches that has effectively lasted ever since. The schism invited hostility from the West at a time when Muslim power was regrouping. Norman adventurers took control of what was left of Byzantine southern Italy, just as a renewed Muslim offensive by Seljuk Turks culminated in the Battle of Manzikert (1071) - a Byzantine defeat that wiped out the eastern gains of Basil II and established the Muslim state of Iconium (Konva) in the heart of what had once been Christian Anatolia (map 1).



# THE DECLINE OF THE BYZANTINE EMPIRE

The Byzantine Comnenian dynasty (1081-1185) attempted to cope with the aftermath of the Battle of Manzikert by rebuilding diplomatic bridges with the Latin West. A request by Alexius I Comnenus for modest Western military assistance was one of the factors that promoted the crusading movement (*pages 94-95*). The crusades temporarily transformed the politics of the Near East by taking Muslim pressure away from Constantinople – only to bring the city under increasing Western or Frankish influence.

In the 12th century Constantinople enjoyed a brief economic boom as a major staging post for western Europeans on the road to Jerusalem. However, the empire's finances were fundamentally weak and the Byzantines could meet their commitments only by granting commercial concessions to their erstwhile dependency, Venice. As a result the Byzantine economy became increasingly dominated by Venetian merchants in Constantinople - to the extent that from 1171 onwards Byzantine rulers attempted to cut back Venetian interests. This promoted tension and led ultimately to anti-Venetian riots in Constantinople at a time when the empire was increasingly threatened in the Balkans and Anatolia. Venice was now an enemy and took its revenge. In 1204 the old blind Venetian doge, Enrico Dandolo, successfully engineered the diversion of the Fourth Crusade away from Jerusalem and towards Constantinople. The sea walls were breached for the first time and the city was captured and systematically looted over a period of three days. This event was to mark the beginning of the Byzantine Empire's fragmentation.

Between 1204 and 1261 Constantinople was the seat of a Frankish emperor and Latin patriarch, ruling over subordinate Frankish fiefdoms: the kingdom of Thessalonica, duchy of Athens and despotate of Achaia (map 2). Venice dominated the Greek islands and made a particularly lasting mark in and around Naxos (where there was a Venetian duchy until 1566), although it proved impossible to graft Catholicism and an alien feudalism onto rural Greek society. Greek rule survived in Western Anatolia, based at Nicaea, and also in Epirus and in Trebizond on the Black Sea.

It was the Greek Emperor of Nicaea, Michael VIII Palaeologus, who recaptured Constantinople for Orthodoxy in 1261. The restored Byzantine Empire was, however, beset by the same problems as before: it was economically hamstrung, with Venetian and Genoese trading houses in control of its international commerce. Furthermore, it was hedged in by quarrelling rivals – threatened to the north by Balkan Slavic peoples and in Anatolia by the Turks. By the mid-14th century Greece had fallen to the Serbs (map 3), who were countered not by Byzantine forces but by advancing Muslim power. By 1354 the Ottoman Turks were in Europe. Thereafter the Byzantine polity dwindled into a diplomatic entity based on what was effectively the citystate of Constantinople.

# THE RISE OF THE OTTOMAN EMPIRE

The Ottoman victors were the major Turkish force to emerge from the crisis of the Mongol invasions that devastated the Muslim world in the 13th century and eliminated Seljuk power (pages 98-99). Ottoman rulers claimed descent from Osman (Uthman), the most prominent of the Muslim "ghazis" who, in the 13th century, established independent fiefdoms amid the political ruins of what had formerly been Byzantine and Seljuk Anatolia. Ottoman society and culture were profoundly Islamic, but with a distinctive ethos derived from Central Asian nomadic antecedents. Politically, the Ottoman world was opportunist and expansionist. Osman's son, Orhan Ghazi, was able to move his capital as far west as Bursa and marry a daughter of the Byzantine Emperor John VI Cantacuzene. This marriage epitomized the steady increase of Turkish influence in medieval Anatolia - a process which led to Byzantine culture gradually losing, or abandoning, its long struggle with Islam in the interior of Asia Minor.

The Ottoman capture of Gallipoli in 1354 presaged a serious Ottoman invasion of Europe (map 4). By 1365 Adrianople had become the Ottoman capital Edirne. Advances into Serbia, culminating in the Battle of Kosovo Polje in 1389, put an end to Serbian expansion. At the same time the Ottoman capsulated their control of Asia Minor, and an Ottoman navy came into being, plying the waters of the Mediterranean, Aegean and Adriatic. Many of its captains were renegade Europeans. The first Ottoman siege of Constantinople itself was mounted in 1391. It was to be diverted only because of a renewed threat from the Mongols under the leadership of Timur-leng (pages 98–99).

# THE DEFEAT OF CONSTANTINOPLE

It was now obvious that Byzantine Constantinople was living on borrowed time. It continued to function as a centre of scholarship and of an artistic style visible today in the remains of medieval Mistra in the Peloponnese. The Classical and Post-Classical heritage of Constantinople was still impressive, despite the ravages of 1204. However, its latter-day scholars were slipping away towards Renaissance Italy, taking their manuscripts with them. Meanwhile, the Ottoman Turks were developing their war machine. Since the 14th century Ottoman victories had been won with the aid of Balkan and other mercenaries. This recruitment of foreigners was formalized by the use of *devshirme* troops (recruited from Christian slaves taken into Islamic military training and educated as an elite corps).

Constantinople, as a Christian bastion, continued to receive the political sympathy of western Europe, although this was bedevilled by a mutual suspicion which the token reunion of the Greek and Latin churches in 1439 could not dispel. The Greeks feared papal aggrandisement and they had long seen unruly Western mercenaries and ambitious Italian merchants as more threatening than the Ottoman Turks. It was from the East, however, that the final blow was to fall when, in 1451, the Ottomans, under Mehmet II, laid



siege to Constantinople. Powerfully armed with artillery, some of which was of Western manufacture, the Ottomans broke through the walls of the city on 29 May 1453 – the last day of the Roman Empire and the first day of a mature Ottoman Empire that would continue to expand until well into the 17th century. In 1361 an Orthodox ruler was restored in Constantinople in the form of the Emperor of Nicaea, but by the mid-14th century the Ottomans had taken control of northwest Anatolia and were making inroads into Europe. From the northwest the Serbs were also expanding, and the restored Byzantime Empire was powerless to resist.

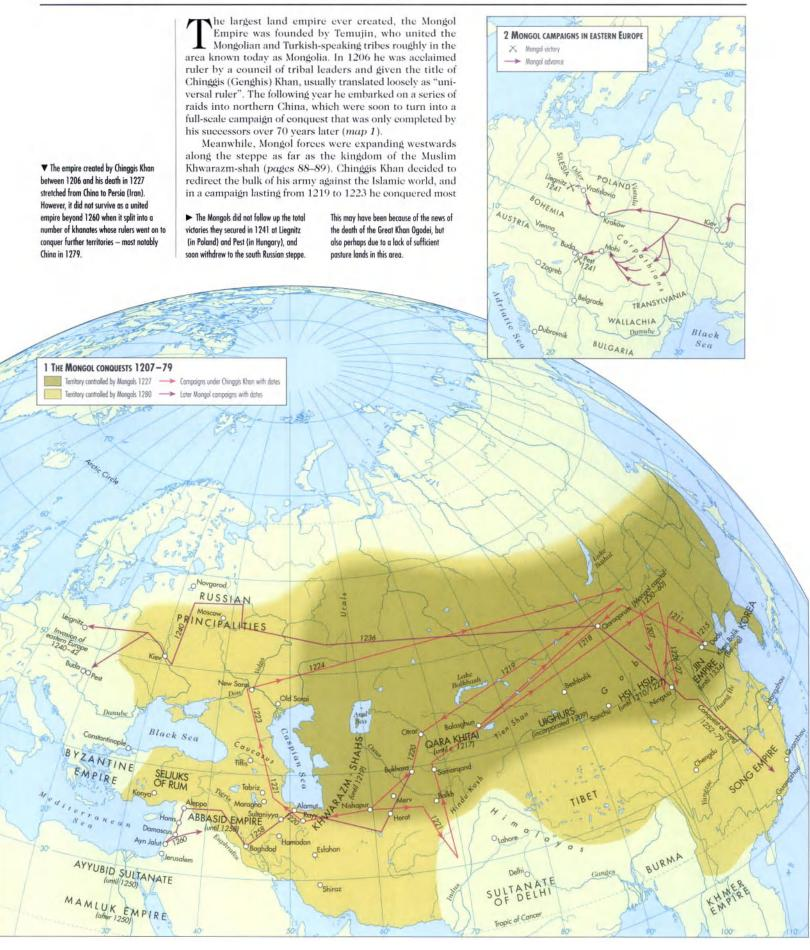


▲ In their siege of Constantinople in 1453 the Ottomans successfully used cannon to break down the city's outer walls. They also gained access to the harbour (the Golden Horn), despite a Byzantine blockade, by the feat of dragging their ships out of the Bosporus and across a stretch of land. The Ottoman pillage of Constantinople depicted here in a Romanian wall painting – lasted for three days and nights before Sultan Mehmet II restored order.

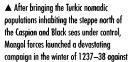


✓ As the Byzantine state declined, the Ottomans moved in to fill the resulting power vacuum, not only overcoming other Muslim states in Anatolia, but also establishing a stronghold in mainland Europe and defeating the Serbs in Kosovo in 1389. In 1453 they captured Constantinople and, strengthened by this success, they expanded westwards to control the Balkans as far north as Belgrade.

# THE MONGOL EMPIRE 1206–1405







the cities of the Russian principalities. In 1240 the Battle of Kozelsk — depicted in this illustration from a 16th-century Russian chronicle — resulted in the city of Kiev being razed to the ground.

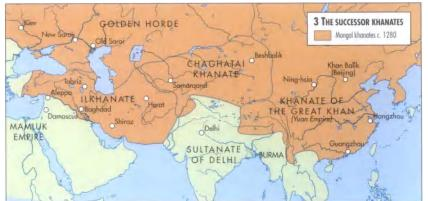
of the kingdom of the Khwarazm-shah. Great destruction was wrought on the cities of Bukhara and Samarqand and in the area south of the Oxus. A rudimentary Mongol administrative apparatus was set up in Iran, which grew into the burcaueracy that ruled the country into the 14th century.

There were several reasons for Chinggis Khan's success in establishing a widespread tribal empire which long outlived him. He built a large army of top-quality soldiers - the traditional horse-archers of the Eurasian steppe, experts in the tactics of concerted mass assault, whom he infused with iron discipline. An effective military leader himself, he had the foresight and talent to cultivate a cadre of extremely capable and loyal generals. He introduced several changes that laid the groundwork for a long-term Mongol administration - the adoption of an alphabet for the Mongolian language, the basic tenets of a financial system, and a system of law known as the Yasa. Finally, he propagated an imperialist ideology, premised on the assumption that the Mongols had a heavengiven "mandate" to conquer the world. All those who resisted this mandate were rebels against the heavenly order and could be dealt with accordingly.

Chinggis Khan died in 1227, on campaign in China. He was followed as Great Khan by his second son, Ogodei (r. 1229–41), under whose rule the empire continued to expand. In China the Jin Empire was eliminated in 1234, and war began with the southern Song. In the Middle East all of Iran and the Caucasus were subjugated in the 1230s, and most of Anatolia followed in 1243. The most impressive campaigns, however, were those in Russia and then eastern Europe, where total victories were secured in April 1241 at Liegnitz (Legnica) and Pest (Budapest) (map 2).

#### THE SUCCESSOR KHANATES

In the aftermath of the death of the fourth Great Khan – Mongke, a grandson of Chinggis Khan – the Mongol Empire effectively split up into a number of successor states. In China and the Mongolian heartland, Qubilai (Kublai) – a brother of Mongke (d. 1294) – established the Yuan dynasty, and had conquered all of China by 1279. This conquest was accompanied by much destruction, particularly in the north, but not all aspects of Mongol rule were negative. Trade appears to have flourished and the country was united for the first time in centuries. From West Asia there was an influx of cultural influences in such areas as medicine, mathematics and



astronomy. Mongol rule lasted in China until a series of popular uprisings in the 1360s, from which emerged the first Ming emperor – at which point large numbers of Mongols left China for the steppe.

In Central Asia the Khanate of Chaghatai - Chinggis Khan's third son - gradually coalesced under his descendants, while further to the west the so-called Golden Horde, ruled by the descendants of Jochi, Chinggis's fourth son, evolved. Around 1260 there arose in Iran an additional Mongol state known as the Ilkhanate, from the title Ilkhan ("subject ruler") by which the rulers were known. This state was founded by Hulegu, the brother of Mongke and Qubilai, who conquered Baghdad in 1258 and brought to an end the Abbasid Caliphate which had existed for over 500 years. Hulegu's troops were stopped at Ayn Jalut in northern Palestine in 1260 by the Mamluks of Egypt (pages 88-89), and the border between the two states was stabilized along the Euphrates - though the war between them, at times intense, lasted until 1320. The Ilkhans, along with their subjects, converted to Islam around the beginning of the 14th century, leading to large-scale patronage of Islamic institutions. In Iran, as on the steppe to the north, the Mongols appear to have been absorbed by a larger nomadic Turkish population, whose size greatly increased during the period of Mongol domination.

In the late 14th century the Turkified and Muslim descendants of the Mongol tribesmen in Transoxania gathered around Timur-leng (Tamerlane), who created an empire stretching from Central Asia to western Iran  $(map \ 4)$ . The empire did not survive his death in 1405 as he had failed to set up an efficient administration and made no serious provision for his succession.

### THE LEGACY OF THE MONGOL EMPIRE

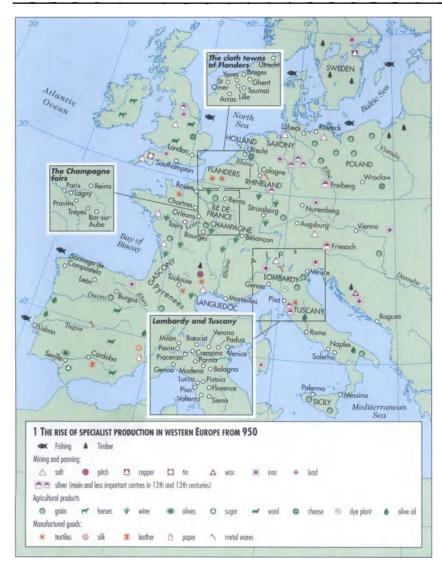
Looking at the history of the Mongol Empire as a whole – and without belittling the destructive effects of their conquests – one clear beneficial outcome can be seen: for the first time in history, most of Asia was under one rule, enabling the transfer of merchandise, ideas and other cultural elements. This legacy was to continue long after the demise of the united Mongol state in 1260.



▲ Among the successor states of the Mongol Empire, the Khanate of Chaghatai and the Golden Horde had much in common: in both there were large permanently settled areas controlled by nomads living on the steppe. The relatively small number of Mongols, both elite and commoners, were gradually absorbed by the much larger Turkish tribal population, adopting Turkic languages while maintaining aspects of Mongol identity and culture. Around the same time they converted to Islam, although there were those who resisted the abandonment of traditional Mongol shamanism.

◄ Timur-leng's campaigns contributed to the collapse of the Golden Horde in around 1400. In its place a number of smaller hordes arose, which were gradually absorbed by the growing Russian state of Muscovy. The Tatar, Uzbek and Kazakh peoples were to emerge from the nomadic populations controlled by the Horde, the last two moving eastwards around 1500 to their current locations.

# THE ECONOMY OF EUROPE 950–1300



▲ During the central part of the Middle Ages, Europe moved decisively away from locally self-sufficient, "closed" economies. Trade was no longer limited to transporting relatively small quantities of high-value luxury items destined for consumption by a rich and privileged elite, but came instead to encompass a wide range of agricultural and manufactured goods. Between about 950 and 1300 the European economy was transformed (map 1). The motors of economic growth were a growing population, a developing market structure, increasing regional and subregional specialization and growing monetarization, based partly on the discovery of major new silver mines and partly on the development of commercial instruments (such as bills of exchange and letters of credit) that allowed monetary transactions to extend beyond the immediate availability of coin.

### **RURAL AND URBAN GROWTH**

The clearest evidence that the European population increased comes from the growing number of settlements of all types throughout the continent. Many mark the opening up of previously uncultivated land for agriculture: placenames and archaeology tell a story of forests cut back, marshes drained and former pasture lands brought under the plough (map 2). New markets also appeared and old towns expanded, with urban growth evidenced by new parishes, larger circuits of walls and new suburbs (map 3).

In France, Germany, Italy and England local secular and ecclesiastical lords played decisive roles in the creation of a hierarchy of new market towns. Founding a market town not only opened the prospect of a new source of revenue; it also made it possible for the lord either to take payments in kind and sell them on the market for cash, or to demand the payment of rents and dues in coin, which peasant producers could now obtain by entering the market themselves.

Markets encouraged specialization at all levels, and urban craftsmen produced a growing volume of goods for the market, confident that they could obtain food and clothing from the same source. Similarly, farmers aimed less at self-sufficiency and more at the production of cash crops such as grain, grapes or wool.

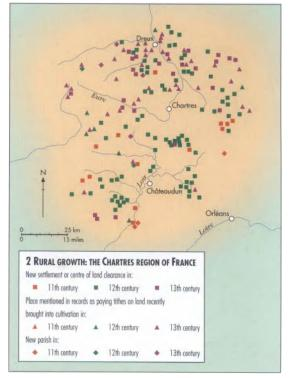
Regions and sub-regions also started to specialize. By the beginning of the 12th century Flanders had become a cloth economy, its towns dependent on wool from England, grain and wine from the Île de France and the Rhineland, and on access to customers. Indeed the cloth industry had made Flanders the richest, most densely populated and urbanized region of northern Europe. By the 13th century areas of specialist production included the wine trade in Gascony; grain in Sicily, southern Italy and eastern Europe; salt in the Bay of Biscay, the Alps, the west of England, Saxony and Languedoc; timber and fish in Scandinavia and the Baltic; fur in Russia; iron in Sweden, Westphalia and the Basque country; metalworking in the Rhineland; and cheese in eastern England, Holland and southern Poland (*map 1*).

#### MEDITERRANEAN COMMERCE

Italian merchants reached Flanders as early as the beginning of the 12th century, but at this date links between northern Europe and the Mediterranean were still fairly limited and it is more realistic to think in terms of European economies rather than an integrated whole. While the wealth and developing urban culture that characterized southern France, Catalonia and above all northern Italy was based partly on the same pattern of population growth and rural development occurring in Europe north of the Alps, the southern economies also benefited from access to the flourishing commercial world of the Mediterranean (map 4).

The documents of the *Cairo Geniza*, an extraordinary Jewish archive amassed from the 11th century onwards, vividly illustrate the growing involvement of Latin merchants, especially Italians, in Mediterranean commerce. From the mid-11th century their activities were increasingly backed by force, and during the 12th century Muslim, Jewish and Greek shipping and much of their trade were all

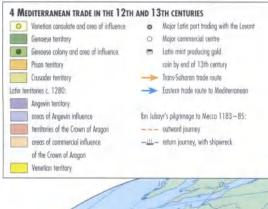
▼ More intensive agricultural regimes formed the backbone of economic expansion in Europe, providing sufficient surpluses in basic foodstuffs to feed the growing number of specialist producers offering their goods in exchange for the food produced by the peasantry. The development of the Chartres region, with its pattern of forest clearance and the subjugation of the landscape, is typical.

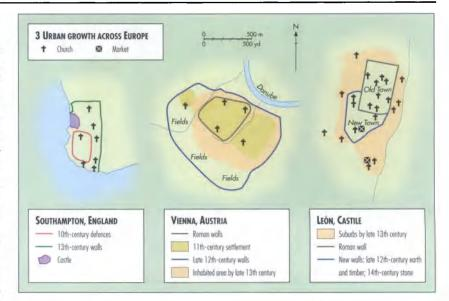


but driven from the Mediterranean Sea. When the Spanish Muslim scholar Ibn Jubayr went on a pilgrimage to Mecca in 1183–85 he travelled entirely on Genoese ships, apart from the small coaster which took him across the Strait of Gibraltar and the boat in which he crossed the Red Sea.

Between the 11th and 13th centuries a number of important developments took place in the Mediterranean region: Pisa and Genoa took over Corsica and Sardinia in 1015; the Normans conquered southern Italy and Sicily (secure by 1070), and Malta in 1091; the Crusader States were established in Syria and Palestine after 1099 (pages 94–95); Cyprus was conquered in 1191 by Richard I of England (who then gave the island to Guy of Lusignan, titular King of Jerusalem); a Venetian empire was created in the Aegean after 1204; and the Balearies, Valencia and Murcia were recaptured from the Muslims by 1243 (map 4). As a result the Latin states had complete control of the Mediterranean trunk routes by the mid-13th century. Trading networks were established that would continue to flourish for centuries to come.

Part of what passed along these routes was a trade in foodstuffs, bulk raw materials and textiles. Italian, French and Spanish merchants not only took European goods to North Africa, Egypt and the Byzantine world, but also played an increasingly dominant role in the internal trade of these societies. Profits from this involvement brought enough Islamic gold to Italy to enable Genoa and Florence in 1252, and then Venice in 1284, to strike a regular gold coinage for the first time in Latin Europe since the 8th century. However, the big profits of Mediterranean trade were to be made in the luxuries for which the West was offering a rapidly expanding market - the spices, silks dyestuffs and perfumes of the East - and here the balance was heavily in favour of Muslim sellers. To buy on the Egyptian markets, Latin merchants needed large supplies of coin and bullion.



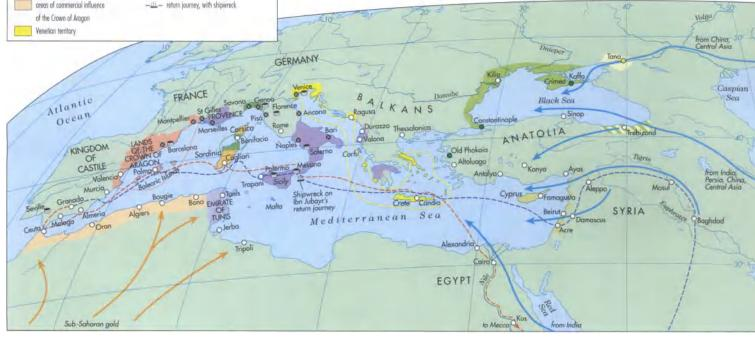


#### THE ROLE OF SILVER

A crucial development was the opening up from the 1160s of new European silver mines, of which the most important were in Germany. Interregional trade in northern Europe brought large quantities of German silver into the hands of Flemish, French, Rhenish and English merchants who then paid silver to southern merchants, mostly Italians, in exchange for goods from the East.

The linchpin of the new trans-Alpine economy was the Champagne fairs, held at Troyes, Bar-sur-Aube, Lagny and Provins, where the powerful counts of Champagne could guarantee security. These new ties brought a large amount of silver to the south – so large in fact that during the second half of the 12th century the Provins denier (the coinage of Champagne) became the standard coin for commercial payments in northern and central Italy. They also brought Mediterranean commercial techniques and firms of Italian bankers to the north. With the introduction of transferable bills of exchange, the European economy was no longer limited by the availability of precious metal. Bankers were willing to offer enormous credit facilities to reliable clients, so that the rulers of the major European states were now given the means to operate on an entirely new scale. ▲ Expansion in sectors of the European economy not geared to food production is strikingly demonstrated in the phenomenon of urban growth. Towns and cities provided manufacturing centres and markets for long-distance trade, whether interregional or international. They also serviced their local agricultural economies, providing the markets and goods that made possible local specialization and exchange.

▼ The era of the crusades was also one of growing Mediterranean commerce. European traders took some textiles and foodstuffs east, but above all they carried silver coins with which to purchase the valuable dyes and spices that came from India and the Far East.



# URBAN COMMUNITIES IN WESTERN EUROPE 1000–1500

fter the collapse of the Roman Empire at the end of the 4th century, towns in Europe had tended to decrease in size, complexity and autonomy, particularly within Latin Christendom. In 1000 Europe's five largest towns - Constantinople, Córdoba, Seville, Palermo and Kiev - were outside this area. However, by 1500 the pattern of urban development in Europe had undergone great changes: Constantinople was still one of the five largest towns, but the other four were now Paris, Milan, Venice and Naples. At this time around 70 per cent of the estimated 80 million inhabitants of Europe lived in the countryside, with a further 20 per cent in small market towns. Just three million people lived in the hundred or so towns of at least 10,000 inhabitants, but they represented a social, economic, cultural and political force of far greater importance than their number might suggest.

During the Middle Ages urban enterprise came to set the pace of social and cultural development in western Europe. By 1300, under the impulses of the new international economy of trade, finance and industry (*pages 100–1*), two main clusters of towns had developed: one in northern Italy, the other in northern France and Flanders, with London and Cologne in close proximity (*map 1*).

#### THE ITALIAN COMMUNES

Between 1050 and 1150 Italian towns from the Alps as far south as Rome were controlled by communal regimes made up of local men of property and high status. The communes achieved power partly by violent assertion but also by the formation of "peace associations", which had the declared aim of bringing peace and order to a locality. Once in charge, the communes directed their energies towards mastering the immediately surrounding territory (contado)

- vital for maintaining food supplies and communications. In the later 12th and 13th centuries their local control was repeatedly challenged by the Staulen emperors, rulers of the Holy Roman Empire (*pages 90–91*).

The communes ultimately emerged victorious, but the strain of warfare, together with increasing social tensions generated by large-scale immigration from the countryside, frequently fuelled recurrent factional conflicts. This resulted in the subversion of communal government and the seizure of power by partisan cliques under so-called *signori*, such as the Visconti in Milan (dukes from 1395) or the Este family in Modena and Ferrara (dukes from 1452) (*map 2*).

# TOWNS IN NORTHWEST EUROPE

In northwest Europe the forms of town government varied. Here too, from around 1100, communes were set up by local revolt, or by local lords granting jurisdictional privilege. Paris and London, however, developed as royal residences and capitals of kingdoms, while the towns of the Low Countries, although prone to turbulence, remained within the framework of territorial principalities. The county of Flanders was divided into four territorial-jurisdictional sectors known as the "Four Members", three of which were dominated by the towns of Ghent, Bruges and Ypres. Much of the business of government was transacted not by the count's officials, but in the regular meetings of representatives of the Four Members.

By the 1460s, 36 per cent of the population of Flanders were town dwellers, half of them resident in the three big



▼ In the 14th century all the towns in the two urban clusters that had developed in norihern Italy and northern France and Flanders were to some degree selfgoverning, although only Venice osserted absolute freedom from outside authority. ► From the early 14th century only a few communes in Italy escaped princely control — notably Venice, intermittently Genoa and Lucca, and Florence before the Medici coup of 1434. Much of their internal organization was grounded in occupational guilds which exercised protectionist control of local vested interests.

towns, half in the 49 smaller towns (map 3). This demographic pattern was even more pronounced in Holland, where 45 per cent lived in towns but no single town exceeded 16,000 inhabitants.

#### THE GROWTH OF URBAN AUTONOMY IN GERMANY

By the 15th century urban development in Germany – although gathering force later than in some other regions – had produced some 35 communities with over 2,000 inhabitants and around 3,000 with some sort of recognized town status. About 50 of these were free cities under no princely jurisdiction. Unlike the Italian communes, some of which controlled whole regions, the German communities were more tightly focused on their urban centres; even Metz, one of the largest, held jurisdiction over only 250 surrounding villages. Also unlike their Italian counterparts, they rarely engaged in warfare. Even after trade guilds had occasionally asserted themselves forcefully in the 14th and 15th centuries, the towns remained under the control of a small number of noble families – 42 in Nuremberg, for example, and 76 in Frankfurt in around 1500.

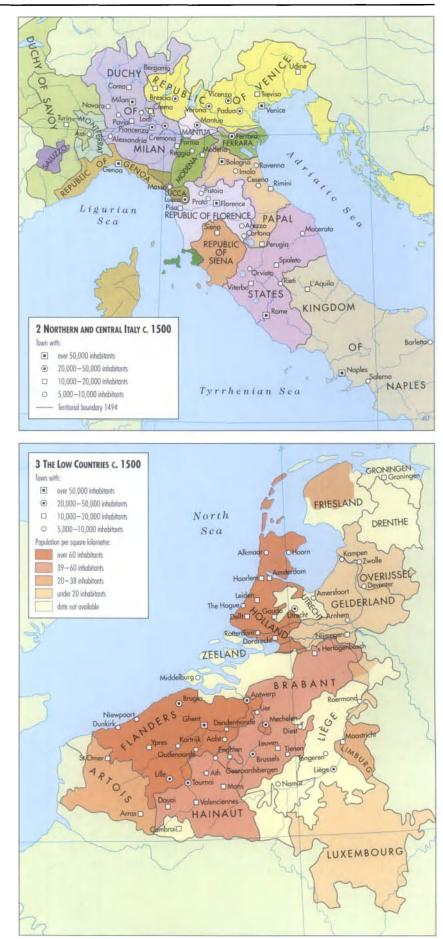
By this date the German towns were enjoying a golden age of economic growth and cultural vitality – a vitality that had been a feature of European urban society since the 12th century. Among its achievements had been the Gothic architectural style of church building; secular buildings of equivalent scale, such as the town halls of Florence and Bruges; the spread of printing presses from the Rhineland to over 200 towns throughout Latin Christendom between 1450 and 1500; the "civic humanism" of post-communal Italy; and the "scholastic humanism" fostered by the foundation of some 80 universities – five by 1200, a further 14 by 1300, 26 in the 14th century, and 35 in the 15th century (pages 134–35).

#### THE EARLY RENAISSANCE

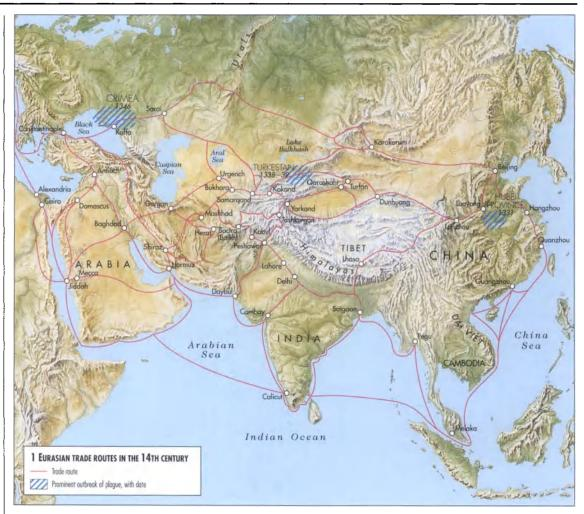
The great town halls of communal Italy were built mainly between 1260 and 1330 – around the lifetime of the civicminded vernacular poet Dante (1265–1321), and of his fellow Florentine, Giotto (1266–1337), whose painting came to be seen as marking the beginning of a new sense of space and form. Over the following century Florence continued to loom especially large in the visual arts, with architecture and sculpture as well as painting coming to express a "classical" ideal inspired by the Graeco-Roman past. Florence also produced writers such as Boccaceio (1313–75), whose vernacular poems and prose rapidly influenced French and English writing, and Petrarch (1304–74), whose humanist Latin writings became formative in the education of the elite throughout Latin Christendom in the course of the 15th century.

The transmission of style, however, was not all one way. The "new art" of the painters and musicians of the towns of the Low Countries was much in demand in 15th-century Italy, and in 1500 artists and writers were, literally, citizens of a world of Renaissance culture. The career of the artist Dürer (1471–1528) moved between his native Nuremberg, Venice and Antwerp, while the humanist writer Erasmus (1469–1536) travelled constantly between Gouda, Deventer, Paris, London, Bologna, Rome, Leuven, Freiburg and Basel. Their achievement, in their own lifetimes, of Europe-wide fame beyond the span of their personal travels was itself an early product of the general spread of three urban inventions: the woodcut, the engraving and the printed book.

▶ By 1500 some 34 per cent of the population of the Low Countries lived in towns – an urban density equalled only in parts of northern Italy. Despite the protection of local interests by the occupational guilds, there was considerable economic and cultural exchange between towns — so much so that Antwerp had become the leading commercial and cultural centre of western Europe.



# CRISIS IN EUROPE AND ASIA 1330–52



➤ The merchants' "Silk Roads", which doubled as military routes for invaders and mercenaries, and linked up with the seaways of the Indian Ocean and the Black and Mediterranean seas, were also highways for infection with the plague. Medieval international travel was slow and companionable: wayfarers carried huge quantities of supplies; they utilized ports, campsites, caravanserais and storehouses that were infested with black rats whose fleas carried the plague. They also dealt extensively in the bales of cloth which so often harboured fleaborne infection.

In the 14th century the "Old World" may have lost between a quarter and half of its population as a result of pandemic plague. The infective agent or plague bacillus was, and is, endemic to the ecology of certain remote areas of Asia. At times environmental factors or simple mutation can promote a dramatic rise in the numbers of the rodent fleas which are the plague's usual carriers. Facilities for transport and travel can then promote widespread personto-person infection and turn an isolated outbreak of bubonic plague into an epidemic and ultimately a pandemic – without the intervention of rat or flea.

▶ Part of the response of western European culture to the plague was to personify death via various visual media. The *danse macabre* entered court entertainment, and artists and sculptors experimented with the grisly themes of the cadaver and the skull. This 15th-century fresco from the Italian School, entitled *The Triumph of Death*, is a direct descendant of the genre spawned by the terrifying disease a century earlier.



The "Black Death" of the 14th-century was not the first visitation of plague to the Middle East or to Europe. The Byzantine historian Procopius gave a chillingly precise account of the symptoms and progress of the disease as it struck the Persian and Byzantine empires in the 540s. This plague reached Britain in 546 and Ireland in 552, and its aftershocks extended late into the 7th century.

## THE BLACK DEATH INVADES EUROPE

The medieval pandemics of the 6th and 14th centuries were the unpredicted side-effects of expanding horizons and increasing contact between East and West (map 1). The second scourge of the plague reached East Asia in the early 1330s and West Asia less than a decade later.

This time it may well have hit an already debilitated population. A run of rainy years and poor harvests in much of mid-1340s Europe had lowered resistance and led to the widespread consumption of suspect food supplies. Typically the plague was at its most virulent in congested urban areas, and dedicated professionals such as doctors and priests suffered disproportionately. Yet there were always survivors – as many as a quarter of sufferers may have lived through an attack of plague to become invested with an awe-inspiring immunity – and there were regions, even towns, that went largely unscathed (map 2).

While much plague history is anecdotal and local, such details can be just as telling as the massive mortality estimates. Pestilence halted work on the cathedral of Siena in Italy, and the building is still truncated today. The population of the Oxfordshire village of Tusmore in England was wiped out in 1348 and never restored. There were dramatic local responses to stress, such as episodes of penitential flagellation and vicious outbursts of scapegoating as vulnerable groups in society, notably the Jews, were targeted as

the bringers of death. Such incidents were not, of course, unknown outside the plague years.

#### EFFECTS OF THE BLACK DEATH

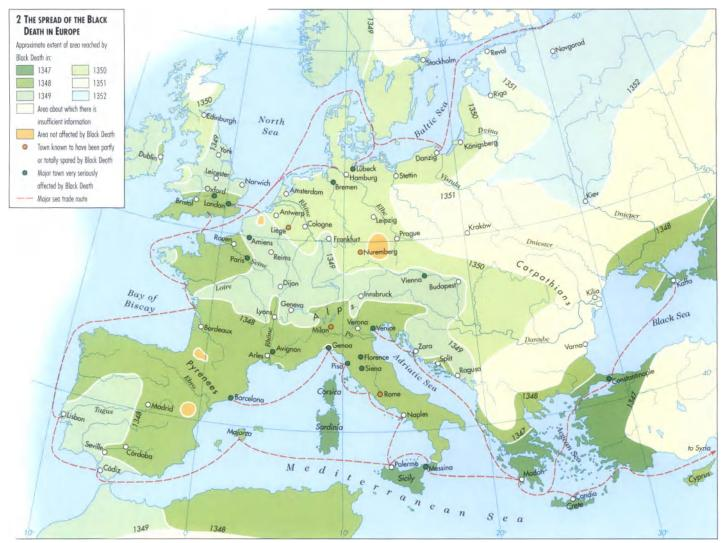
The questions whether or to what extent the 14th century pandemic changed the course of world history can only be the subject of conjecture. In China, which suffered the first and perhaps the most serious wave of devastation, demographic collapse may have fostered the consensus that the ruling Mongol or Yuan dynasty had lost the "mandate of heaven". The Yuan were ousted in 1368 in favour of an indigenous Chinese dynasty, the Ming. In the West, the loss of manpower to pestilence may have left a declining Constantinople too weak to prevent Ottoman incursions into Europe: from 1354 there were Ottoman victories in the Balkans which reached a peak at Kosovo (1389) and established a lasting Muslim government in the midst of Orthodox Christendom. West Asia certainly saw a dramatic reduction in the population of its big Islamic cities and a reversion to nomadism outside them. Perhaps the effects of the plague facilitated a last Mongol invasion by the armies of Timur-leng (1369-1405), who briefly redrew the political map from Afghanistan to the Mediterranean (pages 98-99).

However, no western European states or societies collapsed in the wake of the plague. Great cities like Venice experienced short-lived administrative dislocation and then recovered. Social tensions were exacerbated as surviving craftsmen, labourers and servants now had the advantage of scarcity and might resist the démands of lords, masters or officialdom. There was an increase in the Mediterranean slave trade as one solution to the labour shortage. There was also a demographic shift. Thousands of settlements in agricultural western Europe were abandoned in the two centuries that followed the population peak of the early 14th century. Very few of these "lost villages" were specifically eliminated by the plague or its accompanying panic, but in the aftermath of the plague, survivors from the fens and moorlands of the agricultural margins could move (with the encouragement of landowners who needed their labour) into the best of the farming land.

The "time of pestilence" was also a time of resilience. Survivors dutifully buried their dead and coped with the paperwork of mortality, probate and the ricocheting finances of societies which had lost, on average, a third of their taxpayers. The 14th century had none of the universal expectation of population growth and longevity which characterizes the modern era. Life expectancy was less than half that of today and even those who survived the plague years had a very limited chance of reaching 70. Eyewitness accounts of the plague years describe a society whose preachers used memento mori ("remember you must die") as a watchword and regularly portrayed earthly existence as a vale of tears. The plague, which served to underline this concept, was easily incorporated into Christian theological debate; it is also likely to have reinforced Islamic fatalism and possibly the cyclical view of history and society set out in the writings of the philosopher Ibn Khaldun (1332-1406).

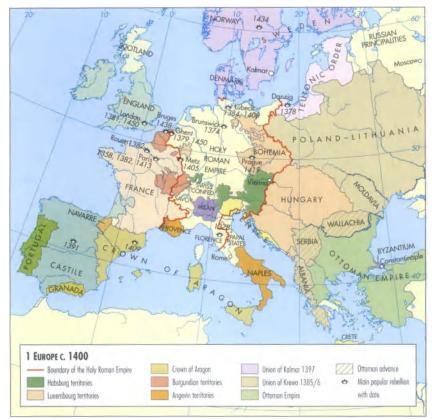
Meanwhile, mainstream Western culture took refuge in the incorporation of mortality into art and personified death as a figure in popular stories and morality plays. Modern communicators still draw on this plague-time imagery of mortality to convey an apocalyptic warning.

▼ The plague reached East Asia in the mid-1330s and West Asia a decade later. The Crimean port of Kaffa was an important flashpoint for the transmission of the plague to Anatolia, the Levant and Europe. Kaffa was a Genoese trading base which in 1347 was under attack from the Kipchak Turks, in whose ranks the plague was raging. Kaffa's policy of "business as usual" in a corpse strewn environment resulted in the flight of its business partners and they took the infection with them: a fleet of Genoese galleys from Kaffa carried the plague to Messina in Sicily and then, by January 1348. to Genoa itself. Genoa's commercial rivals Pisa and Venice succumbed shortly afterwards, and the pestilence went on to devastate most of Europe until it had reached Scandinavia via the Hanseatic seaways by 1350.



# EUROPE 1350–1500

The period 1350–1500 was one of major transition in the history of Europe. Constant warfare reshaped the boundaries of kingdoms and other political entities (map 1), while the loss of over a third of the population as a result of the Black Death of 1347–52 (pages 104–5) generated economic, social and political change. It was also a period of crisis in the Church, as papal schism let loose challenges to the old order of Latin Christendom.



▲ In the wake of the Black Death there was an outbreak of popular revolts across Europe. The sudden, dramatic fall in the population resulted in the contraction of the labour force and a rise in wages. However, while living standards improved, there was an increase in the incidence of warfare leading to higher taxation and social unrest.

► In 1328 Philip of Valois was able to assume the French crown by right of descent through the male line, but he was challenged by Edward III of England, descended more directly from the last Capetians through his mother. In 1337 Philip confiscated the Plantagenet lordships in France (Gascony and Ponthieu); Edward's response in 1340 was to adopt the title of "King of France". The resulting war, an intermittent series of conflicts, was as much a French civil war as an Analo-French contest. By 1453 the English had been expelled from all of France except Calais, and the Valois were in the process of achieving effective authority in France.



# WESTERN AND CENTRAL EUROPE

From 1337 much of western Europe became the arena for a struggle between the the Valois princes and the Plantagenet kings of England for the succession to the Capetian kingship of France. The resulting Hundred Years War (map 2) gave rise to a network of alliances linking the Valois to Scotland and Castile, the Plantagenets to Portugal, and both at different times to the Wittelsbach and Luxembourg dynasties of the Holy Roman Empire. Such links helped to sustain Scotland's independence from England. They also stimulated the emergence of a more powerful Burgundy which brought together the territorial principalities of the Low Countries – first, in the 1360s, as a Valois satellite, then as a Plantagenet ally (1419–35 and 1468–77), and finally as a Habsburg inheritance.

The Hundred Years War network of alliances figured significantly in the warfare in the Iberian Peninsula which resulted in the establishment of the Trastámara dynasty in Castile in 1369 and the Aviz dynasty in Portugal in 1385. A century later, between 1474 and 1479, two autonomous monarchies emerged whose expansionist ambitions found expression, in the case of Portugal, in maritime expeditions along the coast of Africa, and, in the case of Castile and Aragon, in the conquest of Muslim Granada (1480–92).

Italy developed as an essentially self-contained political complex, with Milan, Venice and Florence expanding into regional territorial states by the mid-15th century. In the south, the Trastámaran Alfonso V of Aragon added the kingdom of Naples to his existing possession of Sicily in 1442, after conflict with a Valois claimant. This was followed half a century later by a renewed Valois-Trastámara struggle in the post-1494 wars which turned Italy into the battle-ground of Europe (*pages 146–47*). In the meantime, Naples along with Milan, Venice, Florence and the Papacy sought intermittently after 1455 to function as a league to secure "the concert of Italy" from outside intervention.

Germany and the Holy Roman Empire (*pages 90–91*), which were far less affected by large-scale warfare than other areas, came to function as a network of princely and urban local regimes, with relatively few moments of wide-spread disruption after the 1340s. The institution of elective kingship proved largely cohesive and peaceful, and the imperial title passed in virtually hereditary succession from the House of Luxembourg to the Habsburgs in 1438.

### EASTERN AND NORTHERN EUROPE

In east central Europe the position of the Luxembourgs and Habsburgs as rulers of Bohemia (from 1310) and Hungary (from 1387) was intermittently challenged by the rise of the Lithuanian Jagiellon dynasty. To their rule of the Polish-Lithuanian commonwealth the Jagiellon dynasty added the kingship of Bohemia (1471–1526) and Hungary (1440–44 and 1490–1526). In the Baltic, attempts to unite the three kingships of Denmark, Norway and Sweden were briefly successful with the creation in 1397 of the Union of Kalmar. Nonetheless, from 1448 the Oldenburg dynasty maintained its control in Denmark and most of the western Norse world from Norway to Iceland. Flanking Latin Christendom, the Muslim Ottoman Empire (*pages 96–97*) and the Orthodox Christian Russian Empire (*pages 148–49*) emerged.

#### **Religious developments**

In 1309 the French Pope Clement V had taken up residence in Avignon. The monarchical style of the Papacy had reached its peak when in 1378, shortly after its return to Rome, a disputed papal election caused the Church to split and two rival popes – based in Avignon and Rome – to operate simultaneously (map 3). This remained the situation until 1417, when the General Council at Constance (1414–18) secured the election of Pope Martin V.

At the same time parts of Europe were marked by dissent from established theological doctrine and by anticlerical criticism. In England the Lollards, influenced by John Wycliffe, made no effective headway. However, in Bohemia the Hussite movement, launched by John Hus, developed into a revolutionary challenge to the established order. In 1415 Hus was burned at the stake for heresy, an event that provoked the Hussite Wars against the Holy Roman Emperor. The Hussites achieved dramatic military victories in the 1420s, but their theological and political impact was contained after peace was agreed in 1434–36.

A great challenge to the Papacy came from the Conciliar movement. This developed into a constitutional struggle between reformist clergy seeking to use the church councils (such as that at Constance) to reduce the authority of the Pope, and the bid by the Papacy to reassert the pre-1378 order of church government. The Conciliarists eventually had to acknowledge defeat in 1449, the preference of lay rulers for a monarchical papal ideology proving decisive.

## THE EFFECTS OF THE BLACK DEATH

The dramatic fall in population during the Black Death led to severe disruption of agricultural and industrial production and trade ( $m\alpha p$  4). It also led to smaller and more professional armies, although there was an increase in the incidence of warfare, which in turn induced social tension and revolts (among them the Jacquerie Revolt in northern France in 1358, the Peasants' Revolt in England in 1381, and a wave of urban revolts in northwest Europe, the Baltic region and Italy around 1375–85). The levy of war taxation, often the trigger of such unrest, was of fundamental importance in the development of representative institutions, which in the form of parliaments or "Estates" became the vehicle for a heightened sense of the political community throughout Europe.



◄ The initial cause of the Great Schism was a disputed papal election in 1378. It lasted for almost 40 years (1378–1417) because lay political groups exploited the situation, rapidly aligning themselves behind the rival claimants to papal office. Thus Valois France and its allies in Scotland and Castile recognized the Pope resident (from 1379) in Avignon, while England and Portugal as well as most parts of the Holy Roman Empire and northern and eastern Europe recognized the Pope resident in Rome.

▼ Between about 1370 and 1500 the rural world was marked by depressed grain prices, partly offset by increasing diversification from arable into pasture farming and horticulture. With the contraction of the labour force, wages rase and sustained the demand for a wide range of manufactured and other commodities, both staples and luxuries. The result was a more buoyant economy in the towns and the fostering of technological innovation in, for example, silk weaving, printing and metallurgical processes.



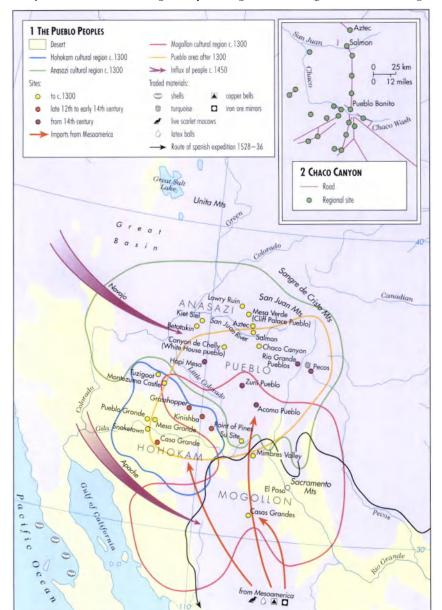
# CULTURES IN NORTH AMERICA 500–1500

North America in the 6th century was home to many different cultural traditions. Farming communities, growing native or introduced crops, were established in some parts of the south. Elsewhere, richly diverse ways of life were based on natural resources.

# THE SOUTHWEST

Between 200 and 900 settled communities developed in the American southwest  $(map \ 1)$ , growing crops (especially maize, squash and beans) introduced from Mesoamerica. These communities also began to make pottery to supplement their traditional basket containers. Semi-subterranean houses were constructed. Plazas, mounds and ballcourts reminiscent of those of Mesoamerica appeared in the Hohokam area by 600, at settlements such as Snaketown; these public spaces were probably the focus of ceremonial and ritual activities. Smaller villages clustered around the main centres, which are thought to have been the homes of chiefs controlling the networks of irrigation canals that made two annual crops possible in this arid region.

Irrigation was also vitally important to the Anasazi and Mogollon peoples in the similarly arid areas to the north and east of Hohokam. Around 700 in the Anasazi area and 1000 among the Mogollon, villages of semi-subterranean houses gave way to villages built above ground but containing a



subterranean ceremonial structure (kiva). These developed into larger and more elaborate complexes of adjoining rooms, called pueblos by the Spanish in the 16th century. Among the best known is Pueblo Bonito (map 2). Here a massive plaza containing two large kivas was surrounded by a semi-circular, five-storey, tiered complex of some 200 rooms and smaller kivas, housing up to 1,200 people.

Further north the pueblos of the Mesa Verde region had developed along different architectural lines. At first situated on plateaus, by 1150 most were constructed on natural or artificial platforms on the face of canyon cliffs, such as Cliff Palace. These cliff-side villages, many dominated by watchtowers, were probably designed for defence and reflect deteriorating environmental conditions at the time.

A major shift in trade patterns took place around the 14th century, when it appears that the Mogollon village of Casas Grandes was taken over by Mexican *pochtecas* (merchants). It grew into a town and became a trade and eraft production centre, surrounded by a network of roads and forts, directly controlling the turquoise sources. Mexican architecture now appeared and sophisticated irrigation systems were constructed.

In other areas favourable climatic and environmental conditions had promoted the spread of farming into marginal regions in preceding centuries, but by the later 13th century conditions were deteriorating. There was widespread drought and many sites were abandoned, their inhabitants moving into more fertile areas, particularly along the banks of rivers. In the 1450s Apache and Navajo hunters began to make raids on the fringes of the area, and in 1528 a Spanish expedition signalled future domination by Europeans.

#### THE SOUTHEAST

By about 400 the extensive exchange networks of the Hopewell people (pages 24-25) were in decline and funerary moundbuilding was going out of fashion in all but the southern regions of the southeast. However, by 800 the introduction of maize, later supplemented by beans, allowed an increased reliance on agriculture, but concentrated settlement on the easily cultivated river floodplains (map 3). As before, communities were linked by a long-distance trade network. Many were autonomous small chiefdoms but in some areas a hierarchy developed, with subordinate chiefdoms answerable to a centralized authority operating from a major centre. The largest town in this emerging mosaic of Mississippian chiefdoms was Cahokia, a powerful and prosperous centre c. 1050-1250, which housed perhaps 30,000 people in dwellings clustered around the palisaded centre with its plaza and huge mounds.

# **OTHER NATIVE AMERICANS**

From 800, horticulture based on beans, squash and maize spread through the mid- and northeast (map 4). Although hunting continued to be important, the increased reliance on agriculture encouraged settlement in semi-permanent villages. By the time the Europeans arrived in North America in the 16th century, the northeast was a patchwork of nations settled in small territories, constantly at war but also trading with one another. Later some settled their differences, uniting into the Iroquois Confederacy which became involved in the wars between rival European powers in the region.

The Great Plains had been home for thousands of years to small groups of buffalo (bison) hunters and small-scale horticulturalists. The introduction of the bow and arrow may have increased hunting efficiency and, possibly for this reason, several peoples moved onto the Great Plains from the surrounding areas. After about 900, colonists from the Mississippian cultures brought maize cultivation to the Missouri region of the Great Plains. The stockades and moats surrounding their settlements, along with evidence of massacres and scalpings, indicate that these groups were constantly at war.

Further west, in the Great Basin, hunter-gatherer groups continued their long-standing nomadic way of life (*map 5*) until it was destroyed by white settlers. Under influence from

▼ Among the pueblos built in the southwest were a group in Chaco Canvon. These may have housed members of the elite, or been craft and redistribution centres, or communal religious centres occupied only on ceremonial occasions. Chaco Canyon was connected to towns and villages several hundred kilometres away by a network of wide, straight roads (used only by travellers on foot, as there were neither wheeled vehicles nor pack animals). Trade was well developed, linking the early pueblo peoples with the north, the Pacific coast and Mesogmerica, from where they obtained copper bells and live scarlet macaws prized for their feathers. In exchange they provided the Mexicans with turquoise mined in the region immediately to the south of the Sangre de Cristo Mountains.

▼ Mississippian towns were the ceremonial centres for their surrounding communities, participating at this time in the religious tradition known as the "Southern Cult". Symbolic artefacts characteristic of this cult – such as copper pendants, seashells and figurines bearing distinctive designs (including snakes, hands and weeping faces) – were found at centres throughout the Mississippian cult area. Mounds in the heart of these centres were crowned by temples and sometimes the houses of the elite.

**3 MOUNDBUILDERS OF** 

THE MISSISSIPPI

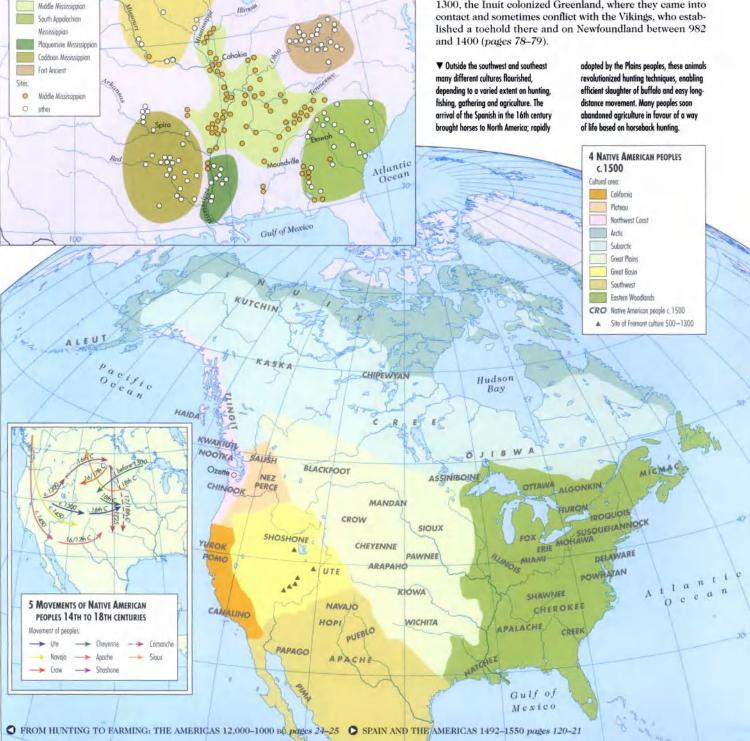
Oneoto

Principal aroups.

the Anasazi of the southwest, the Fremont – a number of culturally-related groups who practised horticulture and made distinctive figurines and other artefacts – flourished from around 500 until the late 13th century, when they were wiped out by droughts. Around 1450 Apache and Navajo from the far northwest reached the area and, after contact with the Spanish, took up horse-breeding and hunting on the western Great Plains.

The Pacific coast, with its wealth of game, wild plants and fish, enabled communities to live in villages all year round. The general abundance, coupled with periodic shortages, led to a stratified society: chiefs gained prestige by providing lavish feasts and gift-giving displays, which might involve the deliberate destruction of valued objects (the "potlatch system"). Shells were used by some groups as a medium of exchange, and slave-raiding was also widespread. Expert woodcarvers, these coastal groups fashioned totem poles and extravagantly decorated houses and artefacts. A detailed insight into their life comes from Ozette, a village partly covered by a mudslide around 1550 (and thus preserved for posterity): here wooden houses and beautifully made wooden tools, nets and other objects were found, including a decorated wooden replica of a whale's fin.

In the far north, Inuit communities spread northwards and eastwards through the Arctic. This was made possible by a number of innovations that improved adaptation to life in extreme cold: igloos, snowshoes, snow goggles, dog sledges, kayaks and the larger umiaks, as well as harpoons capable of killing sea mammals as large as whales. During the warmer temperatures of the period from around 900 to 1300, the Inuit colonized Greenland, where they came into contact and sometimes conflict with the Vikings, who established a toehold there and on Newfoundland between 982 and 1400 (pages 78–79).



100

## THE INCA AND AZTEC EMPIRES 1400–1540

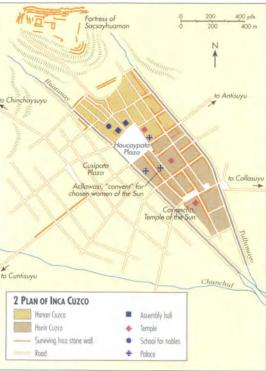
Also known as Tahuantinsuvu ("the land of the four quarters"), the Inca Empire extended from modern Ecuador to southern Chile. The rulers established their authority over the peoples they conquered by relocating large numbers, either sending them to work temporarily at nearby way-stations, or moving them permanently to more distant provinces. They also ensured that provincial heirs to power were educated in Cuzco and brought provincial cult objects to the capital. In the provinces sacred mountains such as Cerro Fl Plomo in Chile became the sites of state-dedicated child sacrifices, and oracular centres and ancient ruined cities were appropriated for Inca ceremonies.



▲ The Inca ruler was believed to be descended from the Sun God, one of a number of deities to whom offerings were made — as visualized in the painting on this wooden cup. Decorated with inlaid pigments, it represents the trophy head of an Anti, an uncivilized enemy from the Antisuyu tropical forest "quarter" of the empire. Made by Inca descendants in the colonial period and influenced by European art, it juxtaposes pre-Hispanic characters and activities with the abstract motifs (*tokapu*) of traditional Inca art.

► The Inca capital of Cuzco was literally the focal point of the empire. Four avenues emanating from the centre of the city were linked to the empire's road system and led to the symbolic four "quarters" of the empire. Two of these avenues also divided the city into ritually complementary northwest and southeast halves, Hanan and Hurin. The stone walls of Cuzco later served as the bases for Spanish colonial buildings.





he short-lived Inca Empire in the Andes and Aztec 1 Empire in Mesoamerica were the last to dominate the two principal areas of urbanized culture which had developed over a period of 3,000 years before the arrival of the Spanish. Both mobilized labour for state projects and extracted valued materials and objects from their subjects, but while the Aztecs undertook most of their building and manufacturing projects in the imperial core - particularly in their capital city, Tenochtitlan, under present-day Mexico City - the Incas had broader control over their subjects and directed projects in distant territories. In Tenochtitlan the Aztecs created a remarkable assembly of large, finely carved stone sculptures in a mere 70-year period before the fall of their empire to the Spanish in 1521, but little can now be seen of these. In comparison, distinctive Inca architecture, ceramics and other remains have been found throughout their empire, the largest in pre-Spanish America.

#### THE INCA EMPIRE

Unlike the inhabitants of Mesoamerica, who recorded history in manuscripts with hieroglyphic dates and pictographic representations of rulers and their activities, the ancient Andeans used knotted strings (*quipus*) for recordkeeping. The reconstruction of the history of the Inca Empire is therefore problematic. Inca conquests of local neighbours around the capital of Cuzco probably date from the 14th century (*pages 84–85*), and the period of greatest expansion began around 1440 under Pachacuti, who rebuilt the imperial capital, and his successor Tupae Yupanqui. At its height the empire covered a 4,200-kilometre (2,600mile) strip along western South America, encompassing coastal and highland valleys from Quito in modern Ecuador to southern Chile (*map 1*).

The Incas were great builders, and the extent of their empire is still visible in an advanced road system of highland and lowland routes along which armies and caravans of llamas moved. At intervals there were settlements or waystations built of distinctive Inca stonework, such as the well-studied site of Huanuco Pampa. These architectural complexes included accommodation for local artisans and labourers working for the state, feasting halls and ceremonial plazas for the wooing of the local elite, facilities for storage, and lodgings for imperial representatives. All aspects of production, from the acquisition of materials to the manufacture and distribution of finished items, were controlled by the state.

#### THE INCA CAPITAL OF CUZCO

Cuzco was the political, cultural and ritual focal point of the empire. It was surrounded by settlements of Inca commoners and members of the elite and their retainers, relocated from sometimes distant areas of the empire. Cuzco proper  $(map\ 2)$  was relatively small, containing only the residences of the living ruler and royal clans reputedly descended from previous kings (some fictitious), plus the temples, plazas, platforms and halls for imperial ritual. Palaces and temples consisted of rows of simple adobe or stone rooms with gabled straw roofs; where they differed from homes of commoners was in the quality of workmanship and materials, such as finely worked ashlar masorry, gold and silver sheets attached to walls, and elaborately dyed and plaited thatch.

#### THE AZTECS

Because the Aztecs kept written records, we have a better idea of their imperial history. The empire was founded in 1431, after the Aztec war of independence from the Tepanecs who had previously dominated the Valley of Mexico. It was formed by an alliance of three cities – Texcoco, Tlacopan and Tenochtitlan – the last of which quickly became the dominant city.

All Tenochea Aztec rulers were warriors, but the two responsible for the greatest expansions were Motecuhzoma, or Montezuma I (r. 1440–69), who also reorganized Aztec society and rebuilt the imperial capital, and Ahuitzotl (r. 1486–1502), who extended the empire to the border of



modern Guatemala. Early expansion by Montezuma I and two other kings consolidated the highlands on all sides of the capital, while later thrusts by Ahuitzotl and Montezuma II (r. 1502–19) went into tropical coastal areas and temperate highlands to the south and east. The west and north were blocked by the enemy Tarascan Empire and by culturally less complex groups to whom the Aztees applied the derogatory term "Chichimecs". At the time of the Spanish arrival in 1519, Aztee armies were reportedly poised to invade the northern Maya kingdoms on the Yucatán Peninsula from the port of Xicalango.

#### THE STRUCTURE OF THE AZTEC EMPIRE

The Aztec Empire extended from the Pacific to the Gulf coast, but imperial provinces were bordered by blocks of unconquered territories, keeping the people of Mesoamerica in a constant state of warfare. The region had well-developed market and long-distance trading systems centuries before the rise of the Aztecs, who tried to control these where they could; however, many networks continued to operate independently. The Aztecs did not put their energies into administrative structures, and their empire lacked the monumental road system of the Incas' polity. However, Aztec artisans were accomplished stone carvers, as evidenced by surviving temples at mountain sites like Malinalco to the southwest of the capital.

After conquest of a province, numerous captives of war were brought to the capital for sacrifice. As in Peru, captured deity images were put in Aztec temples, sacred mountain sites were appropriated for ceremonies and temples, and tribute was demanded. However, conquered groups were not relocated; instead, loyal subjects from Tenochtitlan and nearby areas were sent to strategically located colonies, while members of the foreign elite and traders spent time in the cities of the imperial centre.

At its height Tenochtitlan, which occupied an island in the shallow lake that dominated the Valley of Mexico, had a population of perhaps 200,000, four times that of its nearest rival. According to contemporary descriptions, it had a huge central precinct in which four great causeways met. The precinct contained many temples and was immediately surrounded by the palaces of rulers and the elite. Beyond were the neighbourhoods of commoners, where enclosed compounds and house gardens were organized in a grid of streets and canals.

Texcoco and Tlacopan on the east and west shores, along with numerous other towns as old as or older than Tenochtitlan, remained uneasy allies and potential enemies of the capital. Thus when the Spanish arrived in 1519 they found thousands of Indian allies both in the valley and throughout the empire ready to revolt against the Aztees.



▲ The Aztec Empire covered much of what is now central Mexico, with one separate province adjacent to distant Maya territory. There were substantial unconquered areas next to and surrounded by imperial provinces. The empire's capital, Tenochtitlan, and its two uneasy allies — Tlacopan and Texcoco — were just three of some 50 cities with surrounding territories and satellite towns in the lake zone of the Valley of Mexico.

Manuscripts of the Spanish colonial period have made it possible to reconstruct the Aztec Empire's structure. Among them is the Codex Mendaza, which includes pictures of the pre-Conquest tributes that were demanded from individual provinces – among them warriors' clothing, bags of feathers and dried chilles.



► Porcelain was amongst the Chinese products for which there was a great demand in Europe. Another was silk. The export of both products from China ensured that trade with the West continued to flourish throughout the 16th, 17th and 18th centuries, although Chinese merchants did not themselves venture outside Asia.

► Despite periods of vigorous territorial and economic expansion, the great land empires failed to participate in the commercial revolution led by the countries of northern Europe in the 17th and 18th centuries. In 1700 they still covered vast areas, but in the following century the three Muslim empires — the Mughal, Safavid and Ottoman — declined as the commercial and military power of the Europeans expanded.

### THE EARLY MODERN WORLD

Before 1500 there was a gradual overall increase in the world's population and economy, although epidemics and widespread famine sometimes caused a temporary decline. Then in the space of 300 years the population more than doubled, from 425 to 900 million, and the world economy expanded rapidly as Europe embarked on a process of exploration, colonization and domination of intercontinental commerce.

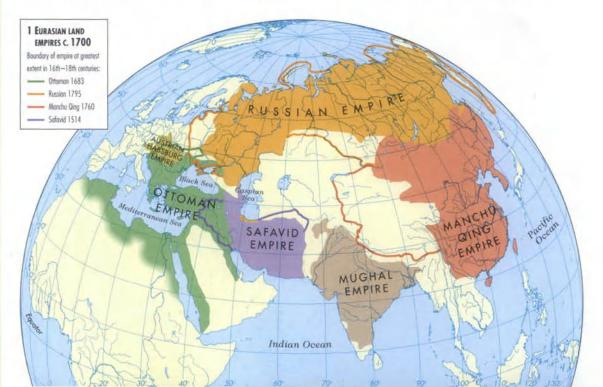


The Europeans' exploration and discovery of the world began in earnest in the second half of the 15th century when the desire to find a sea route to the East led to a series of Portuguese voyages down the west coast of Africa. The Cape of Good Hope was finally reached in 1488, just four years before Christopher Columbus set sail across the Atlantic, on behalf of Spain, in search of a westward route to China. His discovery of the West Indies was quickly followed by Spanish expeditions to the American mainland and the creation of Spanish and Portuguese colonies in the Caribbean and South America. New trade routes across the Atlantic and Indian oceans were pioneered by the Spanish and Portuguese, to be taken over in the 17th century by the Dutch, English and French.

Africa was both a survivor and a victim of this transoceanic transport revolution. The economies of its states – and the extensive trade network linking the north, east and west of the continent – were little affected by contact with the Europeans. However, from 1450 over 12 million Africans were forced to embark on a journey across the Atlantie as slaves destined to work in the plantations and gold and silver mines of Europe's colonies in the Americas and the Caribbean.

#### EUROPEAN TRADE WITH ASIA

The Europeans were to have a greater effect on the economies of Asia. In South and Southeast Asia the Portuguese combined plunder with trade, and by the 1560s they were importing about half the spices reaching Europe from the East. With overland Eurasian trade becoming increasingly hazardous – and also costly as local rulers extorted high protection costs – merchants from other European nations sought to establish themselves in the



oceanic Asian trade. In 1600 and 1602 the English and Dutch East India Companies were created, and within a few years the Dutch company had weakened Portuguese power in the Indian Ocean. However, local politics and rivalries between Hindu and Muslim entrepreneurs and courtier-traders continued to influence the patterns of European commerce and imperialism.


In the first half of the 17th century a struggle between Crown and Parliament in England, and a war of liberation in the Netherlands (from which the independent Dutch Republic emerged), placed merchant capitalists in both countries in more powerful positions. By the 1650s they were the leading economies of Europe. A century later trade outside Europe accounted for 20 to 25 per cent of the Dutch Republic's total trade, while the figure for England was as high as 50 per cent.

#### THE EMPIRES OF ASIA

The rapid growth of northern European trade was not closely related to technological achievement: in the 17th century Europe imported Asian manufactured goods rather than vice versa, and per capita productivity in India and China was probably greater than in Europe. However, the technological superiority of India and China was not matched by an urge towards overseas expansion and conquest. Under the Ming dynasty (1368-1644) Chinese voyages of exploration in the early 15th century had reached as far as the east coast of Africa. Yet while these voyages helped to consolidate China's sphere of influence in Asia, they did not lead to the creation of a far-reaching overseas trading network. Instead, trade with the rest of Asia and with Europe continued to flourish with the aid of overland routes, short-distance sea routes and foreign merchants, resulting in an outflow of ceramics and silk, and an inflow of silver.

China relied on intensive agriculture to support its ever-growing population, but in the 16th century it was stricken by harvest failures, droughts and famine, which in turn led to frequent rebellions. Insufficient resources were devoted to defence, and in 1644 the Ming dynasty gave way to Manchu conquerors from the north. Under the Manchus, China became preoccupied with defending its own borders, which by 1760 had expanded to encompass a greater area than ever before  $(m\alpha p \ 1)$ .

In India the Mughal Empire – established in 1526 by Muslim warrior descendants of the Mongols – was centred on cities in the country's heartland. Its rulers financed their administration, and the architectural achievements for which they are renowned, by taxing local agriculture and commerce. However, they had little interest in overseas trade beyond the existing involvement of the artisanal industries in the Muslim trading networks that stretched from Arabia to Indonesia. The Portuguese, who were intent on seizing control



of these networks, used their ships' guns to overcome opposition and established trading posts around the coast. They were followed by Dutch, English and French merchants.

The Mughal Empire was just one of three powerful Muslim empires in the 16th century. Another was that of the Ottoman Turks, who after their capture of Constantinople in 1453 had embarked on a process of territorial expansion in Africa, Asia and Europe. This was to continue until 1683 when their last major expedition was driven back from Vienna, the Austrian Habsburg capital.

Among the other great powers with which the Ottomans came into conflict in the 16th century was the third representative of the political and cultural achievements of Islam at this time – the Safavid Empire (1501–1736) in Iran. Despite a resounding Ottoman victory in 1514, it was not until 1639 that the border between the two empires – the present-day frontier between Iran and Iraq – was firmly established.

◄ The Mughal emperor Akbar is shown in this painting after riding an elephant over a bridge of boats across the River Jumna. Ruling between 1556 and 1605, Akbar was responsible for the considerable expansion of the Mughal Empire's territory and for creating a centralized and efficient administration.

During the Mughal period the Europeans established trading posts around the coast. They brought gold and silver from the Americas, and so in the short term they stimulated the Indian economy. However, in the 18th century their activities were to contribute to the decline of the Mughals and the beginning of British rule in India.

▼ The shahs of the Safavid Empire were great patrons of architecture and art — of which this picture made up of tiles is a fine example. Greatest of all artistic patrons was Abbas I (1587–1629). After his death the empire went into decline and finally collapsed in 1736.



▼ The Europeans' "discovery" of the world gave an enormous stimulus to cartography and the improvement of optical instruments. It also heralded a new capacity for observation of the natural world which eventually surpassed even that of the Chinese. The sophisticated depiction of spatial relationships which evolved in art is exemplified in *The Artist's Studio* (c. 1660) by the Dutch painter Jan Vermeer.

#### THE MAJOR LAND EMPIRES OF EUROPE

The conflict with the Safavids temporarily diverted Ottoman attention away from Europe, where the power with which it most frequently came into direct confrontation in the 16th and 17th centuries was the Habsburg Empire. In the 1520s this empire was little more than the largest conglomeration of territories and rights in Europe – among them Spain, Austria, Hungary and the former lands of the Duchy of Burgundy – since the 9th century. It was not welded into a more coherent empire until the Thirty Years War of 1618–48, from which time the Habsburgs began the reconquest of Hungarian territory lost to the Ottomans and thus became the major dynastic power of central Europe.

To the northeast of the Habsburg Empire lay Poland – a kingdom which through much of the 17th and 18th centuries was in conflict with Russia. Under Muscovy's Grand Duke Ivan III (r. 1462–1505), Russia began a process of exploration and expansion on land comparable with that undertaken overseas by the western European maritime powers. By the end of the 18th century its empire stretched from the Baltic to the Pacific Ocean, and formed a world economy in miniature.




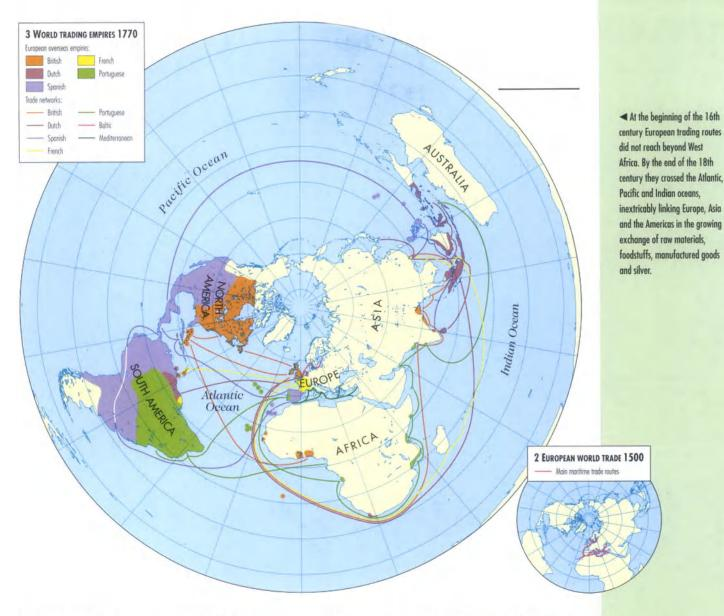
▲ In 1607 an English colony was established in Virginia, where John White had painted this view of a Native American village in the 1580s. Further north the colony of Plymouth was established in 1620 by the Pilgrim Fathers, a Puritan group who had broken away from the Church of England. Many such separatist groups were to settle in North America.

#### COLONIZATION OF THE AMERICAS

Following the European discovery of the Americas - and the highly valued commodities to be found there - world demand for gold and silver ensured the gradual integration of the New World into the emerging European world economy. The Spanish conquest of Central and South America from the end of the 15th century was accompanied by the decimation of the native Indian population - not as a deliberate act of genocide but mainly as a result of diseases imported from Europe and a regime of forced labour. The estimated pre-conquest population of about 57 million was reduced to less than six million by the late 16th century. A similar fate awaited the smaller North American population when European colonists began to arrive in the 17th century. In order to replace native forced labour, slavery was introduced by the Spanish conquistadores and their successors. Between 1500 and 1650 about 500,000 African slaves were imported by the Spanish and Portuguese. Far greater numbers were subsequently imported when the slave system was extended to the Dutch, English and French colonies.

In the short term the Europeans' discovery of the New World drained resources away from Spain and Portugal, who pursued their expansionist strategies through conquest. Expansion in the Americas did not become profitable for the European powers until the later 17th century, when a thriving colonial economy began to develop, based on the plantation crops of sugar in the West Indies; tobacco, rice and indigo in the central and southern mainland colonies; and family farms,





handicraft production and intra-colonial trade in New England and the other northern colonies. Profits from trade with the colonies at first went principally to the Dutch Republic, followed closely by England and then France.

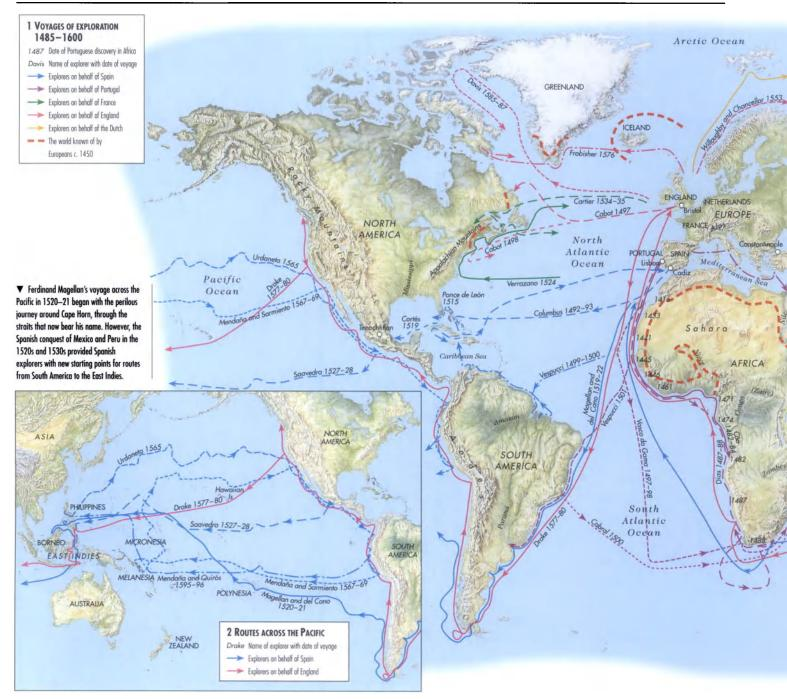
#### EUROPEAN DOMINATION OF TRADE

The domination of the evolving global economy by Europe, rather than by China or the Islamic powers, was due to a number of convergent forces, including the development of maritime enterprise and, later, of scientific and technological innovations. The division of the Church during the 16th-century Reformation, between Catholic and Protestant believers, encouraged international rivalry and emigration to the New World. However, above all else, it was the existence of a competitive state system in Europe, and the willingness and capacity of European governments to mobilize military and naval power in support of trade, which secured European hegemony. By the mid-18th century the octopus-like grip of the European trade routes formed an interlocking whole, in which American bullion paid for Asian luxuries and for the supplies of timber and other naval stores from the Baltic countries that were essential for further commercial expansion (maps 2 and 3).

The growing European appetite for colonial and Asian goods – including tea, sugar, tobacco, spices, and silks – as well as luxury items produced within Europe, was to play a significant role in the industrialization of western Europe, and of Britain in particular. The spread of consumerism and the desire for market-bought products encouraged rural households to specialize in both food production and various types of cottage industry in order to enhance their purchasing power – with the result that an early "industrious revolution" operating at the level of the household economy took place.

At the same time the commercial revolution provided new overseas markets for manufactured goods, especially in North America after around 1750, as well as essential raw materials such as dyestuffs, raw cotton and silk, and iron ore. The struggle to protect overseas markets and colonial sources of supply stimulated war industries such as shipbuilding, armaments and metal-smelting, all of which saw major technological improvements in the 18th century. The expansion of the Europecentred world economy thus paved the way for the Industrial Revolution which was to take place first in Britain, and then in Europe and the United States, with enormous repercussions for the world in the 19th century.

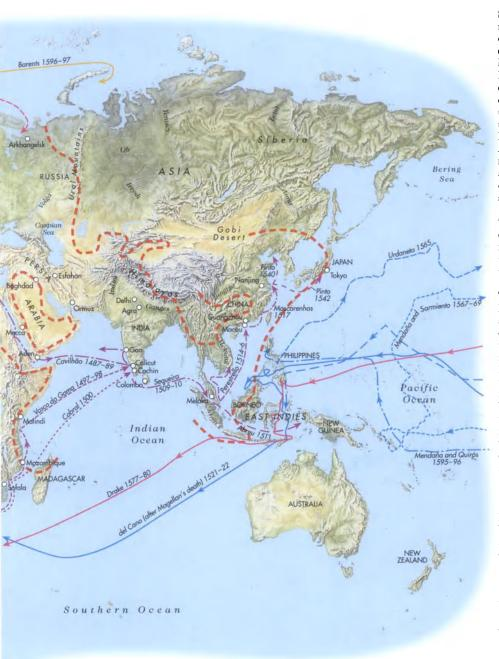
## THE EUROPEAN DISCOVERY OF THE WORLD 1450–1600



Most civilizations knew something of the world outside their own territorial boundaries before Europeans discovered the existence of the Americas in the 1490s. The Greeks had circumnavigated Britain as early as 310 BC, by the 1st century AD Rome had established links with China, while the Chinese themselves had explored Central Asia, reaching the Euphrates by AD 360. However, the insularity of the Chinese court in the late 15th century (pages 138–39) – leading to the destruction of most of the official records of Zheng He's pioneering voyages of 1405–33 in the Pacific and Indian oceans – undermined any sustained contact with the wider world. The discoveries by European explorers were new and momentous in the sense that expanding geographical horizons were matched by new mental horizons.

The geographical discoveries of the late 15th century were neither isolated nor accidental historical events. Rather, they were part of a European expansionist phase, and were to some degree a response to the disruption of Eurasian commerce brought about by plague, the closure of the Silk Road and the caravan routes during the 1360s, and the fall of Constantinople to the Ottoman Turks in 1453. The need to find a direct route to the Far East, principally for trading silks and spices, provided a powerful impetus to exploration.

The Portuguese led the way with a series of expeditions from 1415 to explore the west coast of Africa (*pages 80–81*). In 1445 the westernmost tip of the continent was rounded, and by 1460 they had travelled 3,200 kilometres (2,000 miles) south as far as Sierra Leone, bringing back spices, gold and slaves. By 1474 the equator had been crossed, and in 1488 Bartholomew Dias reached the Cape of Good Hope (*map 1*) – an important step towards the establishment of a sea route to India, which was achieved by Vasco da Gama in 1497–98. After Dias's voyage, mapmakers were able to show the sea encompassing southern Africa, but the globe was still envisaged as a much smaller – and younger – planet than is actually the case, and was thought to be dominated by the Eurasian landmass.



▲ When Christopher Columbus set sail across the Atlantic in 1492 he was guided by the assertion of the Greek geographer Ptolemy (c. A0 85—150) that the circumference of the Earth is about 11,000 kilometres (7,000 miles) shorter than it actually is and that, going west, there is no land between Europe and Asia. His belief that the West Indies were islands off the coast of China was quickly discredited when further Spanish expeditions began to explore the Americas and, beyond them, the Pacific Orean.

#### THE SPANISH AND THE NEW WORLD

While Portuguese explorers searched for a passage to the East by a southeasterly route, the Spanish searched in a westerly and southwesterly direction. Although they were unsuccessful in reaching their immediate goal, the result was the discovery of the West Indies and the Venezuelan coast by Christopher Columbus between 1492 and 1502. Columbus, as his Spanish patrons realized, had greatly underestimated the distances involved in reaching Asia by a southwesterly route, but he nevertheless pressed on. The New World was Spain's unexpected prize, confirmed in the Treaty of Tordesillas of 1494, and first described by the explorer and writer Amerigo Vespucci in travel accounts published from 1507. By the 1520s the Old World recognized the Americas as an enormous "new" continent between Europe and Asia.

Spanish exploitation of the Caribbean islands began with the settlement of Hispaniola in 1493, followed by that of Cuba and Puerto Rico. These islands provided a base for the exploration of Central America, and the failure of the Spanish to find a sea route to Asia encouraged further colonization and plunder. Mainland settlement began in 1509-10 on the isthmus of Panama. Hernán Cortés, the first of the conquistadores, established Spanish control over the Aztec Empire in Mexico in 1521, and in South America Francisco Pizarro subdued the empire of the Incas in Peru and Bolivia during the 1520s and early 1530s (pages 120-21). The conquest of Mexico and Peru provided new opportunities for transpacific exploration (map 2), and in 1527 Saavedra travelled across the Pacific from the coast of Mexico to the Moluccas. A viable return route, from the Philippines to Acapulco, was first navigated by Urdaneta in 1565 and was followed thereafter by Spanish galleons. In 1567 Mendaña and Sarmiento led an expedition in search of a great southern continent and found the Solomon Islands. Mendaña attempted to return there to establish a Christian colony in 1595, accompanied by the Portuguese navigator Quirós. They were unable to find the Solomons but instead stumbled on the Marquesas and Santa Cruz islands. However, it was not until the more scientific voyages of the 18th century that the full extent of the Pacific, from Alaska to New Zealand and the east coast of Australia, was to be explored.

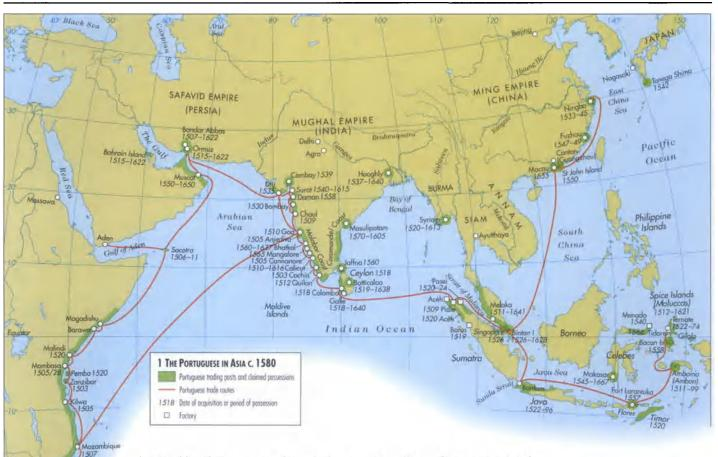
#### THE ENGLISH, FRENCH AND DUTCH IN NORTH AMERICA

For much of the 16th century the Spanish and Portuguese attempted to exclude northern Europeans from their expanding colonial empires and the new sea routes across the southern hemisphere. As a result, the opening up of the north Atlantic world was mainly an English, French and Dutch enterprise, although it was more than a by-product of the quest for a northwestern route to the East. The first initiatives were probably undertaken as early as the 1420s by Bristol merchants involved in trade with Iceland. These traders were certainly exploring the coast of Newfoundland in 1481, some time before John Cabot made his historic voyage of 1497. Cabot, under commission from the English crown, discovered 640 kilometres (400 miles) of coastline from Newfoundland to Cape Breton, and by 1509 his son Sebastian had travelled as far south as Cape Cod.

In 1510 the English knew more about North America than any other European country did, but during the next half century the French moved into the lead. In 1524 Verrazano, in the service of France, sailed along the coast from Cape Fear to Newfoundland, thereby proving that the earlier discoveries of Columbus and Cabot were part of a single landmass. The first steps in exploring North America's interior were taken ten years later by Jacques Cartier, who travelled along the St Lawrence River as far as Montréal. It was not until the 1570s and 1580s that the English returned to the area, with the voyages of Frobisher and Davis, in search of a northwest passage via Newfoundland (map 1). The years 1577–80 also saw an important breakthrough in English efforts when Francis Drake circumnavigated the world in the search for a new transpacific route.

The northern maritime countries were fortunate to inherit the more sophisticated seamanship and navigational skills of the Portuguese and Spanish. The art of celestial navigation, using the quadrant and astrolabe, was improved by the Portuguese during the 1480s, when manuscript copies of the first navigational manual, the Regimento, became available prior to its publication in 1509. Sebastian Cabot, an expert cartographer, helped to spread knowledge of Spanish navigational techniques in England. Although ships gradually increased in size during the 16th century, improvements in ship design were not, of themselves, sufficient to stimulate the long-distance exploration which took place during this period. The Dutch introduced top masts and sails, as well as the *fluytschip* (a flat-bottomed cargo carrier), and these advances certainly facilitated commercial exploitation and colonization of a type that was markedly different from the plundering of the conquistadores and the privateering expeditions of Drake. However, the idea of European settlement in the Americas in order to exploit fully the land's natural resources was surprisingly slow to win acceptance and, when it did, was invariably difficult to sustain.

### EUROPEANS IN ASIA 1500–1790



▲ The Portuguese seaborne empire was based on a series of forts linking together trading entrepots from the coast of Africa to South and Southeast Asia, and on to China and Japan. This system secured Portuguese trade with the East for nearly a century. The empire was governed from Goa, on the west coast of India, which had been captured for Portugal by Afonso de Albuquerque in 1510. Although the Portuguese were to lose most of their eastern possessions to the Dutch in the 17th century, they managed to hold on to Goa, surviving Dutch blockades of the city in 1603 and 1639. Ithough European explorers had ventured into Asia in the 1st century AD, significant European contact with the continent only began on 27 May 1498 when the Portuguese fleet of Vasco da Gama landed at Calicut on the west coast of India. Da Gama had rounded the Cape of Good Hope in search of the valuable spices and silks which had long reached Europe only via expensive overland routes. Over the next hundred years a Portuguese "seaborne empire" spread around the coasts of the Indian Ocean, moving ever further east and developing a chain of forts linking Ormuz, Goa, Cochin, Ceylon (Sri Lanka), Melaka and Ternate (map 1). Japan was reached in 1542 and a settlement established in China, at Macau, in 1555.

#### PORTUGUESE TRADING EMPIRE

The motives of the Portuguese were both economic and religious. In the pursuit of wealth, they attempted to establish a monopoly over the spice trade to Europe and to force entry into an already extensive trading network within Asia. Previously, this commerce had been conducted by indigenous merchants along free-trade principles, but the Portuguese coereed local merchants into paying them licence fees and seized the most lucrative trade routes for themselves. In the service of God, they promoted Christianity. In some cases, the two objectives dovetailed neatly: in Japan, between 1542 and 1639, they made more than 100,000 converts while running a valuable silk trade from Macau and advising the rising power of the Tokugawa shogunate on military tactics.

Yet Portuguese influence in the East was to prove short-lived. In part, it suffered from problems at home. Rivalry with Spain was intense and after the crowns of the two lberian countries were united in 1580 internecine strife became bitter. A further problem was caused by the revival of Asian empires, whose temporary weaknesses had been exploited by the Portuguese. In Japan, for example, once the Tokugawa (pages 140–41) had achieved victory in the civil wars, they expelled the Iberians and in 1639 outlawed Christianity as a danger to the stability of their new state.

#### **DUTCH TRADE IN ASIA**

For the most part, however, Portuguese influence was eclipsed by the rise of another European power. The Dutch had long been involved in war against Spain (pages 152-53) and took the unification of its throne with that of Portugal as a signal to penetrate Asian waters and attack the Portuguese Empire. Following the establishment of their East India Company in 1602, the Dutch progressively displaced the Portuguese in Asian trade and developed their own trading empire further east (map 2). They also expanded Asian trade with Europe, Africa and the Americas, bringing Chinese porcelain into Western markets and Indian cotton textiles to the slave coasts of Africa and plantations of the New World.

The success of the Dutch was based on superior mercantile and maritime skills, which enabled them to enforce trade monopolies with greater ruthlessness. It also owed something to religion since, as Protestants, they were less interested in making converts than their Catholic rivals and were thus perceived as less of a threat by the indigenous societies. Following the expulsion of the Iberians from Japan, for example, the Tokugawa invited the Dutch to conduct Japan's external trade at Nagasaki.

Dutch maritime influence grew during the 17th century and remained strong east of Ceylon throughout the 18th century. However, it too faced eventual eclipse. One reason for this was that the Dutch were drawn into the polities of the hinterlands behind their port settlements and spent scarce resources on local wars at great cost to their trade. However, the principal reason for their demise was the belated entry into Asian trade of the much stronger European states of England and France.

#### THE ENGLISH AND THE FRENCH IN INDIA

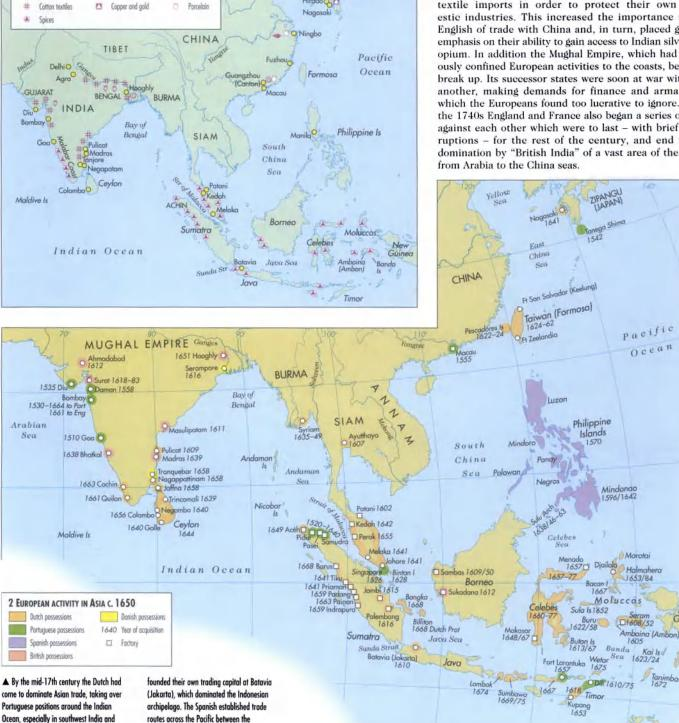
English merchants had initially tried to break into the spice trade of the Indonesian archipelago but after the Massaere of Amboina in 1623, when Dutch forces had destroyed their principal trading settlement, they were effectively excluded. Instead they concentrated on India, where the authority of the Mughal Empire (pages 144-45) constrained the Dutch from gaining too tight a control and offered opportunities for competitive trade (map 3).

India was originally regarded as of limited mercantile importance because its spices were thought to be of lower quality than those found elsewhere. Yet this judgement was subsequently proved to be mistaken; India also possessed an enormous cotton textile industry, the significance of which became increasingly apparent as the 17th century advanced (pages 194-95). Cotton textiles were already established in the vast network of Asian trade, so the

**IAPAN** 

English gained secondary access to markets from the Gulf to the China seas. There was also a growing demand in Europe for Indian textiles, and from the 1650s onwards the cloth trade became the main source of European profits in Asia. This, in turn, caught the attention of the French, whose first Asian settlement was established in India in 1664, and the two newcomers steadily reduced the Dutch presence around the shores of India. The English also used India as a staging post for ventures further east, forging a broad triangular trade with China, from which tea, raw silk and porcelain were exported to the West in return for Indian silver and opium.

From the second quarter of the 18th century trade relations between England, France and India began to change. Many European states put up tariff barriers against Indian textile imports in order to protect their own domestic industries. This increased the importance to the English of trade with China and, in turn, placed greater emphasis on their ability to gain access to Indian silver and opium. In addition the Mughal Empire, which had previously confined European activities to the coasts, began to break up. Its successor states were soon at war with one another, making demands for finance and armaments which the Europeans found too lucrative to ignore. From the 1740s England and France also began a series of wars against each other which were to last - with brief interruptions - for the rest of the century, and end in the domination by "British India" of a vast area of the world



The Europeans were drawn towards Asia by the lure of exotic consumer goods - tea, spices and silk - and by high-quality manufactures such as porcelain and printed cotton textiles (chintzes).

Ceylon (Sri Lanka). Further east they

0 Silk

3 PRINCIPAL COMMODITIES IN ASIAN TRADE 1600-1750

O Opium

Teo

Philippines and their American colonies.

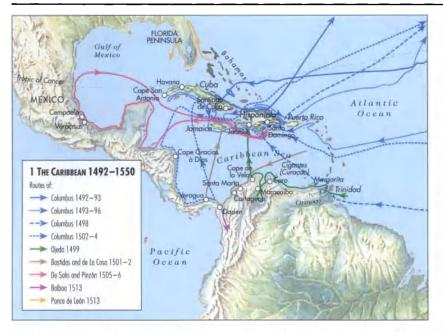
New

Guinea

Aru Is 1623

Tanın 1672

## SPAIN AND THE AMERICAS 1492–1550



▲ Crucial to the first phase of Spanish colonization were the four voyages in which Columbus discovered the principal Caribbean islands and explored major sections of the mainland coast. These were followed by further naval expeditions mounted from Spain — involving many of Columbus's former companions.

► The travels of Narváez, de Vaca, de Soto and Coronado were not considered successful since they brought neither wealth nor property to the Spanish crown. Information they provided, however, resulted in a new understanding of the main contours of the southern part of North America, which was reflected in contemporary maps of the area.

✓ Acting on information gleaned from earlier vayages around the Yucatán Peninsula, Hernán Cortés led a small army into Mexico in search of Aztec gold in 1519. On the way he formed an alliance with the Tlaxcalans, enemies of the Aztecs, and with their help he completed his conquest of the Aztec Empire in 1521.

**3 CORTES' EXPEDITION TO** 

-> Forced march 1520

Lago de Texcorr

chtitlan

Mount Popocatépet (5,452 metres)

Cortés' route to Tenochtitian 1519

Retreat and return 1520-21

**TENOCHTITLAN** 

Oumbus discovered America in the name of Spain in 1492, but this famous voyage was merely the initial step in the Spanish colonization of a large part of the continent, a process that took place in three stages.

#### THE CARIBBEAN AND THE GULF OF MEXICO

Until 1518 the Spanish undertook the exploration and settlement of the Caribbean and the Gulf of Mexico (map 1). However, Spanish attempts to exploit their new territories by establishing trading posts in the Caribbean were unsuccessful, because the simple agrarian societies of the islands could not sustain a trading economy. Instead, the Spanish established colonies of exploitation in Hispaniola, Cuba and Puerto Rico, using forced Indian labour in agriculture and goldmining. From 1510, however, the economy was undermined by the collapse of the indigenous workforce, caused by Spanish mistreatment and by the spread of European diseases to which the islanders had little natural resistance.

#### THE AZTEC AND INCA EMPIRES

Spanish interest therefore turned to the great civilizations of the mainland (*pages 110–11*) which, in the second and most important phase of Spanish colonization, were reconnoitred and eventually conquered in a two-pronged exploration from the islands (*map 2*).

In 1518 Hernán Cortés was sent by the governor of Cuba on a commercial and exploring expedition to the Yucatán Peninsula. Once ashore, Cortés repudiated the governor's mandate and henceforth acted on his own initiative, acknowledging only the authority of the King of Spain. His small army of military adventurers or *conquistadores*, having founded the town of Veracruz and symbolically scuttled its own boats, marched to Tlaxcala (*map 3*). Here they overcame initial resistance to form an alliance with the Tlaxcalans, themselves resentful of Aztec overlordship.

Cortés and his Tlaxcalan allies entered the Aztec capital, Tenochtitlan, in 1519, but early in 1520 Cortés was forced to return to the coast to meet and win over to his side a hostile Spanish army dispatched from Cuba under Narvaez. Unfortunately the greed of the Spanish left behind in Tenochtitlan had alienated the Aztecs and, on Cortés' return, the Spanish were driven from the city in a series of events which led to the death of the Atzec emperor Montezuma. Cortés' army retreated to Tlaxcala, and in 1521 they and their Tlaxcalan allies launched a successful campaign against Tenochtitlan. This victory brought under Spanish control the millions of central Mexicans who had formerly been Aztec tributaries.

Meanwhile, from Hispaniola, the Spanish had organized colonies in Darien and on the Pacific coast of the Panama isthmus, first crossed by Balboa in 1513. Panama was used as a base for expeditions into Nicaragua and beyond and,



Bendlogar 1538-39

➤ Gonzalo Pizano 1540-42

→ Orrelloon 1540

> Voldivia 1540-47

Quesada 1542

4 SOUTH AMERICA 1526-50

► Francisco Pizarro 1531-33

Amalaro 1535-37

Federmann 1537-39

Equator

Routes of:

> Cabot 1576

Pizarro's conquest of the empire of the Incos was the first stage of the Spanish colonization of South America. Rumours of gold inspired three separate expeditions in six years into the mountains of what is now Colombia.

more importantly, for a series of exploratory vovages in the late 1520s along the Peruvian coast, organized by Francisco Pizarro and Diego de Amalgro (map 4). Between 1531 and 1533 Pizarro's small army conquered the Inca imperial cities of Cajamarca and Cuzco, put to death the Emperor Atahualpa and replaced him with a puppet ruler, the Emperor Manco. Victory in Peru, however, was not as clearcut as that in Mexico: the Incas rebelled under Manco and brutal civil wars broke out, both between the conquistadores themselves and later between the colonists and royal officials sent to govern them. Amalgro and all five Pizarro brothers were killed in these wars, and Peru was not brought under Spain's control until around 1560.

#### FURTHER INTO THE MAINLAND

Mexico and Peru provided the resources for the third and final stage of Spanish territorial gains between the mid-1520s and mid-1540s. Alvarado's and Cortés' expeditions from Mexico began the process by which Guatemala and the Yucatán were brought under Spanish control, while a number of other campaigns extended Spanish authority into northern Mexico. However, the protracted wanderings of the Narvaez, de Vaca, de Soto and Coronado bands in the southern United States were epic failures, establishing the northern limits of Spanish colonization. The expeditions of Amalgro, Valdivia and Benalcazar from Peru extended Spanish rule into Chile in the south and Ecuador and Colombia in the north, where the conquistadores encountered independent expeditions, such as Quesada's, pushing down from the Caribbean coast. South America also had its share of heroic failures, such as Orellana's descent of the Amazon (map 4).

The Spanish also tentatively explored the Plata region in naval expeditions mounted from Spain, the most notable of which was Sebastian Cabot's exploration of the Paraná and Paraguay rivers in 1526–30. From the mid-1540s the surge of conquests waned. By this time Spain had conquered the Americas nearly as far it was ever going to, although many areas were not intensively colonized until the 18th century.

The relentless courage, determination and energy which had been displayed by the Spanish *conquistadores* in acquiring land, wealth and subject populations in the Americas are probably without parallel in the history of European imperialism. However, the ferocious cruelty with which they treated the native populations is hard to square with their lofty claims that they were driven not just by the desire to get rich but also by the ideals of bringing Christianity and civilization to the American Indians. In practice they recognized no authority but their own, and their reckless disregard for their own lives was exceeded only by their callous indifference to the welfare of the peoples they conquered. Amazon

Caribbean Sea

Trinidad

viona Highlands

Unit of Coro

Gulf of

BRAZI

Río de le

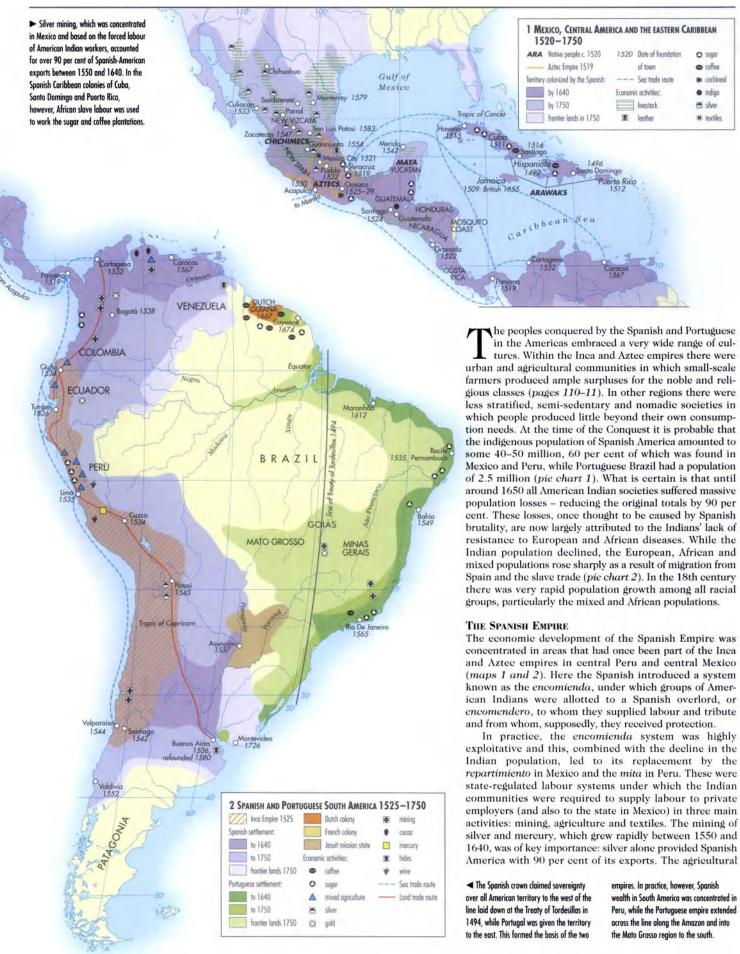
Ploteau of Mato Grosso

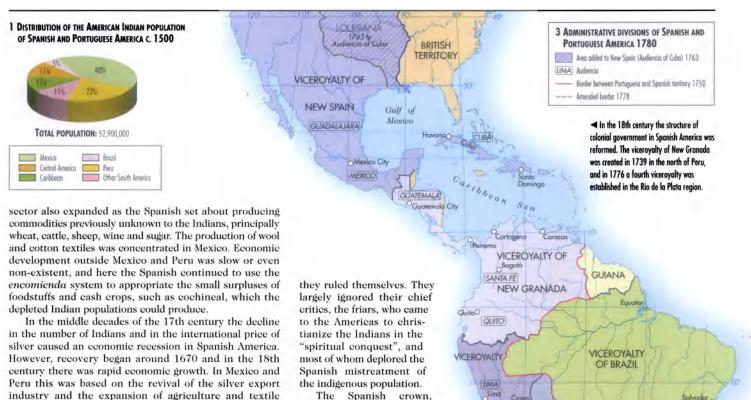
> ✓ Atahualpa, the Inca ruler, was captured by Francisco Pizarro after being enticed to a meeting in the main square of Cajamarca. His unarmed retinue was quickly overcome and slaughtered by the Spanish artillery.



Cape Horn

### THE COLONIZATION OF CENTRAL AND SOUTH AMERICA 1500–1780





manufacturing. These activities used mainly wage labour. However, the reluctance of Indians to work outside their communities led to the practice whereby Spanish employers advanced wages and credit to Indians and used the resulting debts, which the labourers could not repay, to bring them into the workforce. In the peripheral areas, expansion was driven by goldmining in Ecuador and Colombia and by the plantation production of sugar, coffee and indigo in Mexico, the Central American isthmus, Cuba, Venezuela, Colombia and Ecuador – all activities which depended on imported slave labour and external markets. These areas were integrated into the mainstream economy in the 18th century.

#### THE PORTUGUESE IN BRAZIL

In Brazil, which was developed much more slowly than Spanish America, the Portuguese began by bartering tools and trinkets for Indian-supplied dyewoods. However, the indigenous market for manufactures was soon saturated, and from c. 1550 the colonists turned to sugar production, the basis of the New World's first great plantation system.

The sugar industry depended entirely upon foreign markets and dominated Brazil's economic and social development until 1700. The early sugar plantations were worked by Indian labourers, most of them enslaved. However, their productivity was low because they came from cultures with little experience of settled agriculture, and their numbers were drastically reduced by exposure to European diseases, particularly during the 1550s and 1560s. Consequently, by the early 17th century the colonists had substituted imported African slaves. From around 1670 the sugar industry was checked by competition from English and French Caribbean producers, and thenceforth the main impetus to Brazilian economic growth came from the opening up of gold and diamond mines in the interior regions of Minas Gerais and Goias, which were also worked by imported slaves (map 2).

#### SPANISH AUTHORITY IN THE COLONIES

The economic and social development of the Spanish colonies did not take place in a political vacuum. In the early colonial period the Spanish crown had little authority in America. The colonists observed the legal forms, as when they founded new townships, but in effect

The Spanish crown. fearful that the conquistadores - the adventurers who had conquered Mexico, Central and South America - would form an autonomous and hereditary aristocracy, began from around 1550 to impose its authority on its American acquisitions. The government's main concern was to curb the colonists' virtually unlimited powers over the Indians, so it whittled away the quantities of tribute and labour extracted by the encomenderos and transferred numerous encomiendas from private to Crown jurisdiction. Furthermore, a royal bureaueracy was created to absorb the powers formerly held by the conquistadores. Spanish America was divided into viceroyalties (map 3), each subdivided into a small number of audiencias substantial areas administered by a legal council - and a larger number of corregimientos - rural districts with urban centres governed by corregidores.

CUZCO

OF

CHILE

PERU

CHARCAS

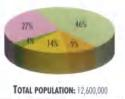
BUENOS AIRES

VICEROYALTY

OF LA PLATA

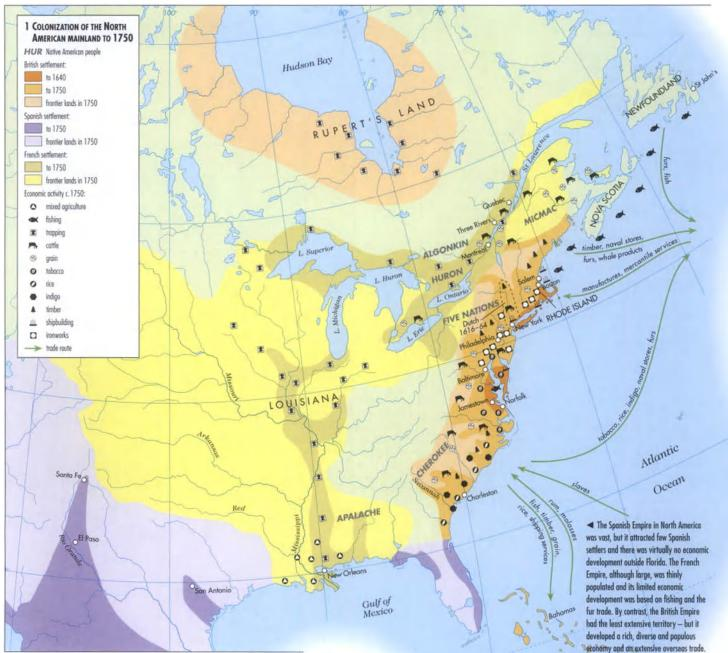
From around 1640 Spain's authority in the Americas weakened as important royal powers over the colonists were commuted in exchange for fiscal payments, and as the practice of selling official posts to American-born Spaniards became widespread. These posts were used to benefit their holders, and their extended family networks, rather than to enhance royal authority. Weak government led to a stagnation in Spain's revenues from the New World and a decline in the empire's capacity to defend itself. The consequences of these developments became all too apparent in the Seven Years War (1756-63), when Britain inflicted crushing defeats on the Spanish in North America (pages 124-25). This experience stimulated the "Bourbon Reforms", a programme of economic and political reorganization through which the Spanish crown attempted the bureaucratic reconquest of its American empire.

#### 2 POPULATION OF SPANISH AMERICA c. 1800 (all ethnic groups)

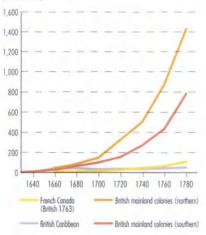


Mexico Peru Central America Other Caribbean S. America

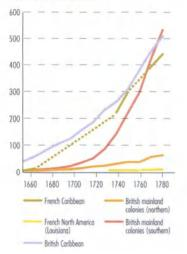
### THE COLONIZATION OF NORTH AMERICA AND THE CARIBBEAN 1600–1763



### WHITE POPULATION GROWTH 1630-1780 (in thousands)



#### AFRICAN-AMERICAN/CARIBBEAN POPULATION GROWTH 1650-1770 (in thousands)



ollowing the discovery of the New World by European explorers at the end of the 15th century and beginning of the 16th, Spain and Portugal had laid claim to all of the Americas. However, this Iberian monopoly was not accepted by the other European powers and in the second half of the 16th century it was pierced by hundreds of voyages dispatched from northern Europe. Ships were sent to trade or pillage and even, in a few instances, to found colonies, although none of the latter survived. From these beginnings Britain, France and Holland founded empires in America and the Caribbean in the 17th century. British colonies were set up in two main waves: from 1607 to 1634, when settlements were established in Virginia, Maryland, New England and the eastern Caribbean; and from 1655 to 1680, when Jamaica was seized from the Spanish, the Carolinas and Pennsylvania were founded and New York was taken from the Dutch (map 1).

◄ Unlike the white population of the British mainland colonies, the population of French Canada grew slowly because its economy was based on furs and fish, which required much less labour than agriculture. In the British mainland colonies the slave population increased rapidly, but in the Caribbean harsh treatment and tropical diseases prevented its natural growth and encouraged the slave trade with Africa. In the early 17th century the French established fishing and fur-trading colonies in Canada at New France and Acadia (Nova Scotia) and settler colonies in the Caribbean and the western portion of Hispaniola (*map 2*). The Dutch established trading factories – as on Curaçao – rather than colonies, but they founded one major colony, Dutch Guiana, taken from the British in 1665 (*pages 122–23*).

#### THE NORTHERN COLONIES

Outside the southeast and southwest regions, the indigenous people of North America (pages 108-9) lived mainly in semisedentary or nomadic societies, and the North American colonists never seriously attempted to live from their labour as the Spanish colonists did in parts of South America. Some Native Americans were enslaved - as in South Carolina - but the main contacts between Europeans and Native Americans were through the fur trade, where furs were supplied by native trappers, and through warfare. In general the Native Americans responded to the arrival and settlement of the Europeans on the east coast by moving west, leaving depopulated regions to be settled by migrants from Europe. These migrants were mostly people seeking economic betterment or freedom from religious persecution. Taking advantage of the region's rich natural resources, they created prosperous farming communities specializing in the production of grain, livestock and timber, and benefiting from the relatively disease-free environment of the region.

#### THE PLANTATION COLONIES

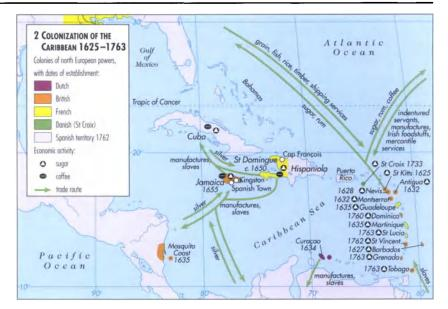
Conditions in the plantation colonies of the southern mainland and the Caribbean were very different. Here disease was rife, discouraging free migration and killing many of those who did take the risks of settlement – mainly white indentured servants who had little choice over their destinations and provided several years of unpaid labour in exchange for their passage and a plot of land at the end of their service. Some 200,000 of these servants migrated to British plantation colonies, fewer to the French Caribbean, and they were employed in the production of tobacco and other plantation staples for export to Europe. From around 1650, however, there was a fundamental change in the labour system of the plantation colonies. The shift from tobacco to sugar caused an explosive increase in the demand for labour which could not be met by Britain and France. This led to the use of imported African slaves, first in the Caribbean and then. from 1680, in Virginia and Maryland (pages 126-27).

#### CONTINUED EXPANSION

In the 18th century the populations of all the British mainland colonies had fast natural rates of growth (graphs). In the northern colonies this pushed agricultural settlement into the interior. In the southern colonies the coastal regions intensified the slave-plantation production of tobacco, to which was added rice and indigo in South Carolina and Georgia. Settlement also spread into the southern "backcountries" – temperate mixed farming zones – whose economic and social development was akin to that of the northern colonies. The French mainland colonies in Canada and Louisiana achieved a massive territorial expansion to 1763, but their demographic and economic development was very slow. In the Caribbean, both the British and French slave-plantation economies grew rapidly.

#### COLONIAL GOVERNMENT

Neither Britain nor France exercised much political influence over their colonies until the 1660s, when France established an authoritarian system with military governors and powerful colonial officials accountable to the king. Britain also created royal bureaucracies but their power was shared with elected legislative assemblies. Both governments subjected imperial trade to strict mercantilist controls, requiring the colonies to trade exclusively with their mother countries. The benefits reaped by Britain and France were enormous because colonial trade was the fastest growing sector of international commerce in the period.



Colonial trade had two dimensions: the export of slaveproduced staples such as tobacco and sugar from the plantation colonies to the metropolis, and a reverse stream of manufactured goods, services, and labour from Europe and Africa to the colonies. The British northern colonies exported relatively little to Britain, but they imported vast quantities of manufactured goods from Britain, covering their trade deficits by exporting foodstuffs, raw materials and shipping services to the Caribbean and southern Europe.

The strengthening of government in North America also had diplomatic consequences. Between 1689 and 1763 Britain and France fought four major wars – conflicts that became increasingly focused on colonial disputes. Britain got the better of these wars, especially the last, the Seven Years War of 1756 to 1763 (map 3). However, post-war British attempts to make their colonists share the burden of the huge military costs of these endeavours also preciptated the American Revolution (pages 164–65) and, with that, the collapse of British imperial power on the mainland. ▲ During the 17th century the British and the French made significant inroads into Spanish territory in the Caribbean, establishing colonies in Jamaica and St Domingue as well as on the islands of the Lesser Antilles. The economies of these colonies were based heavily on sugar plantations worked by African slaves.

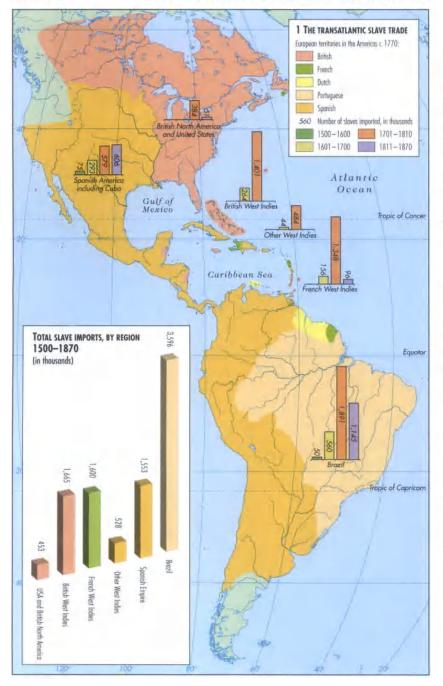
▼ The Seven Years War, in which Britain inflicted a number of crushing military and naval defeats on France and Spain, brought an end to the French Empire in mainland America. Under the Treaty of Paris in 1763, Britain took Canada and all territory east of the Mississippi, while Spain acquired the vast territory of French Louisiana.



### SLAVE ECONOMIES OF THE WESTERN HEMISPHERE 1500–1880

▼ Between around 1500 and 1870 at least 9.5 million African slaves were forcibly transported to the European empires in the Americas. It has been estimated that over two million more died, mainly from disease, while crossing the Atlantic on grossly overcrowded and insanitary ships. Most were shipped to the Caribbean and Brazil, where high mortality rates among the slave populations meant that new slaves were constantly being imported to replenish the labour force. Fewer slaves were imported to British North America because better conditions there allowed slave populations to increase naturally. In the major European empires were established in the Americas between the 16th and 19th centuries (map 1). In the economies of four of these empires – the Portuguese, Dutch, British and French – African slavery was the most important form of labour. In the fifth – the Spanish – African slaves played a significant and, in the 18th century, an increasing role. This occurred alongside the exploitation of the indigenous population.

Slavery was an important element of European imperialism in the Americas because of the scarcity of labour in relation to the region's abundant natural resources. Exploitation of the indigenous population was a strategy used in Spanish Mexico and Peru, where the sedentary and economically advanced American Indian societies provided labour and tribute payments to the Spanish as they had to their former Aztec and Inca overlords. However, the semisedentary and nomadic Native American peoples who occupied much of Spanish North America and overwhelmingly predominated in the other empires, could not satisfy the white colonists' demands for labour and commodities.



Attempts to enslave these peoples proved unsuccessful in the long run, partly because they exhibited fearful mortality rates in captivity and partly because colonial governments generally opposed such enslavement.

A second source of labour was the large number of European migrants to the more temperate zones, such as the mainland colonies of British America, but white migrants preferred to become independent farmers rather than wage labourers. The shortage of such labour was even more acute in the tropical colonies, where the hot and humid climate and the constant threat of disease discouraged free migrants from settling.

The colonists therefore turned to a third source of labour: slaves from Africa. Since the late 15th century African slaves had been used on plantations on Europeancolonized Atlantic islands such as Madeira and São Tomé. They proved to have two great advantages for the European colonists. First, they and their offspring, who were treated as chattels, could be coerced into almost any form of work; second, their supply was infinitely more elastic than the availability of labour from indigenous or European sources.

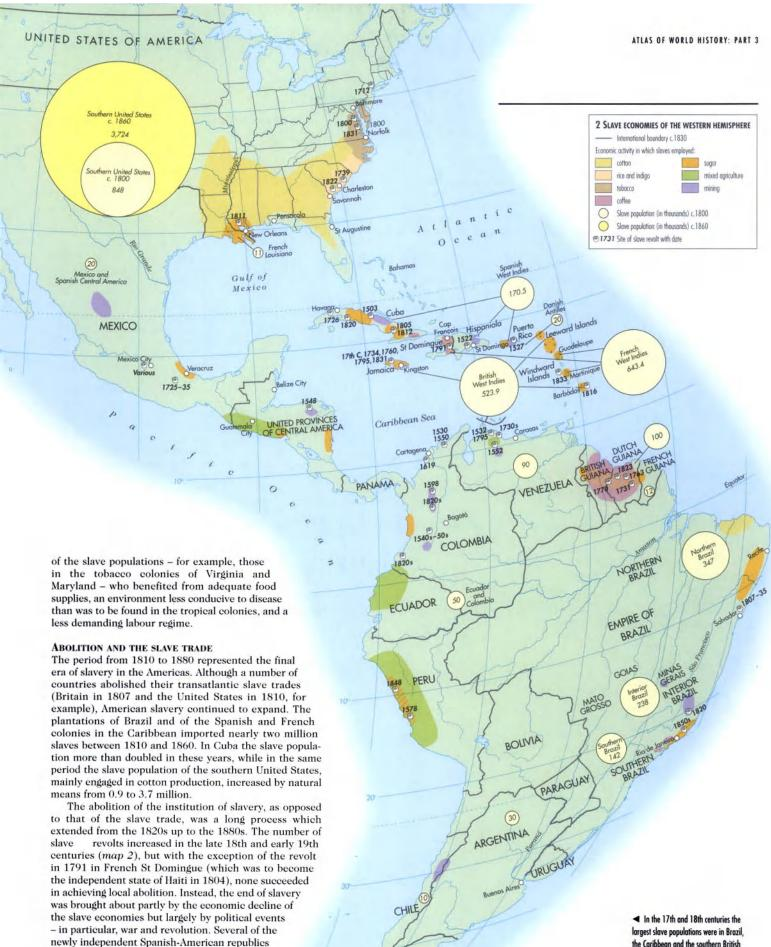
#### THE GROWTH OF THE SLAVE ECONOMIES

The first major slave economies were created in the Spanish and Portuguese empires, which imported about 500,000 slaves between around 1500 and 1650. The Portuguese concentrated their slaves in the sugar plantations of coastal Brazil, while the Spanish used theirs in a number of regional economies, the most important of which were the sugar and wine estates of the semi-tropical coastal lowlands of Peru and Mexico and the silver mines of northern Mexico.

The period between 1650 and 1810 saw a massive expansion of slavery in all the major European empires in the Americas (map 2). The Portuguese expanded their sugar plantation system in Brazil and, after 1700, imported hundreds of thousands of slaves to work the diamond and gold mines in the interior of the country in the Minas Gerais and Goias regions. The vast majority of the Spanishowned slaves were employed not in Mexico and Peru but on the sugar and cocoa plantations of Cuba and Venezuela and in the gold-mines of Colombia. These formerly peripheral regions of the Spanish Empire became increasingly important, entering the mainstream of the Spanish-American economy in the 18th century. The British, Dutch and French poured slaves into their Caribbean and Guyanese colonies, where they produced sugar, coffee and other plantation staples. On the northern mainland the British and French colonists imported smaller numbers of slaves into the tobacco-producing colonies of Virginia and Maryland, the rice and indigo economies of South Carolina and Georgia and the sugar colony of Louisiana.

#### THE DEMOGRAPHICS OF SLAVERY

The conditions of life for slaves in the Americas, and in particular their relative ability to produce new generations of slaves, were determined by the labour requirements of the plantation crops that they cultivated and the disease environments in which they lived. Most were employed on large-scale sugar and coffee plantations in the tropical and semi-tropical zones, where their masters underfed and overworked them, and where they were ravaged by diseases such as dysentery and yellow fever. These slave populations experienced high mortality and low fertility rates, which meant that the expansion of labour forces depended on a swelling stream of human imports from Africa, from where over six million slaves were imported between c. 1650 and c. 1800 (map 1). The extent of the natural decline of slave populations can be gauged from the example of the British Caribbean colonies, which imported some 1.5 million slaves during this period, but by 1800 had an African-Caribbean population of just over 500,000. Natural increase was experienced by only a small number



In the trim etrim centrones me largest slave populations were in Brazil, the Caribbean and the southern British mainland colonies (part of the United States from 1783). Slave populations in the vost area of Spanish mainland America were quite modest by comparison. The brutal conditions of slavery throughout the Americas caused frequent slave revolts which were suppressed with great ferocity.

PATAGONIA

outlawed slavery between 1824 and 1829;

slavery in the British West Indies was abol-

ished by a reforming British government

in 1834; and in the United States slavery

was ended in 1865 by the victory of the

Union states over the Confederate

states in the American Civil War.

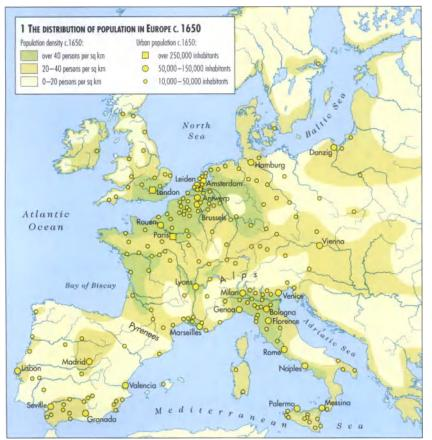
## THE GROWTH OF THE ATLANTIC ECONOMIES 1620–1775

fter more than a century of economic growth, 1620 saw the beginning of a period of economic crisis and stagnation in many parts of Europe. The economic decline of Spain and Italy was accompanied by the migration of skilled labour and capital to the north. English and Dutch merchants broke into Mediterranean trade during the Eleven Years Truce with Spain, from 1609 to 1621 (pages 156-57). The Dutch retained and expanded their share of Baltic commerce to achieve a near-monopoly of the region's trade by 1650, while English trade with the Baltic grew significantly from the 1670s. This coincided with the rise of Amsterdam and London as important world trading centres (pages 132-33), and with a permanent shift in Europe's economic centre of gravity from the Mediterranean to the North Sea/Baltic zone - a shift reflected in population trends (graph 1 and map 1).

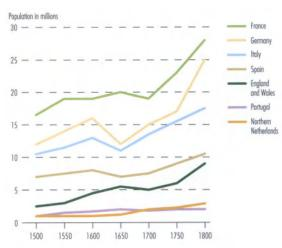
#### THE RISE OF HOLLAND

The 17th century, often described as Holland's "golden age", was also the period of England's "apprenticeship" to the Dutch Republic. In the wake of the Dutch revolt against Spain in 1572 and also after the revocation of the Edict of Nantes by the French crown in 1685 (pages 154-55), Protestant refugees were welcomed in the towns of southern England and the northern Netherlands. Bringing with them their expertise in new industries and industrial processes, including brewing, papermaking, the manufacture of glass and ceramics, and silk weaving, they made a significant impact on the English economy. In an increasingly scientific age, the Dutch capacity for visualization was highly valued, showing itself in a range of skills associated with the "art of describing": mapmaking, engraving, drawing, painting and the making of scientific instruments. Dutch engineers were active in promoting drainage and embankment works in countries throughout Europe (map 2).

By the early 18th century an international division of labour was emerging, shaped as much by government policy as by market forces. In France and England especially, new forms of economic nationalism had emerged during the



#### 1 POPULATION TRENDS IN EUROPE 1600-1790



#### ▲ While the populations of Spain and the Italian and German states declined sharply during the period 1600–50, those of England and the Dutch Republic continued to

grow. From around 1650 populations in southern Europe and Germany began to increase, while overall numbers in England and the Netherlands stagnated.

1660s and 1670s, embodied in policies designed to promote overseas and colonial trade, and industrial diversification, at the expense of competitors. Anglo-Dutch and Anglo-French rivalry was sharpened by the imposition of protectionist import duties and restrictions on the export of raw materials, and above all by the English Navigation Acts of 1651 and 1660 which sought to wrest the colonial carrying trade from the Dutch. By the early 1670s the Dutch economic miracle was over, and English merchants would soon displace the Dutch as the dynamic force behind European and world trade (graph 2).

#### ANGLO-DUTCH COMPETITION

Anglo-Dutch competition was evident in many fields, including the North Sea herring fisheries, woollen textile manufacture, textile dyeing and finishing, and by the 18th century, sugar refining, tobacco processing and linen bleaching. These activities all involved processing and as such were fields in which the Dutch excelled by virtue of their success in controlling the markets for finished products. English industry, on the other hand, was more deeply embedded in the domestic manufacturing economy, and relied on the labour of rural households.

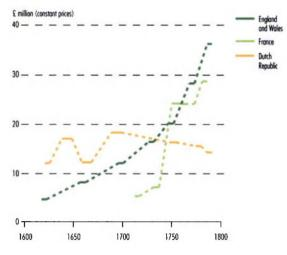
Trade rivalry and industrial competition created an international climate in which warfare became endemic, from the Anglo-Dutch wars of 1652, 1665–67 and 1672–74, to the intermittent Anglo-French struggles of 1689–1815. Military expenditure by the British state multiplied fivefold between the 1690s and the Napoleonic Wars, and provided a huge stimulus to the industrial and construction sectors. Shipbuilding, the metallurgical and arms industries, civil engineering and the building and supply of naval dockyards stimulated employment, investment and innovation through increased public spending.

As the Scottish political economist Adam Smith realized, the Anglo-French wars of the 18th century represented a struggle for economic supremacy as much as for political power in Europe, India and North America. France was a late starter in the race for colonial trade and territory, but made remarkable progress during the middle decades of the 18th century, especially in the West Indies (graph 2). Nevertheless, British domination of the Atlantic economy was secure by the end of the Seven Years War (1756–63). On the eve of the American War of Independence (1775–83) British imports from the West Indies and the American mainland colonies far exceeded those from either the North Sea or Mediterranean zones, and the lion's share of British manufactured exports went across the Atlantic.

♥ Dutch and English cities grew throughout the 17th century, with migration from the countryside causing an almost threefold rise in London's population from 200,000 to 575,000, while that of Amsterdam rose from 65,000 to 200,000. However, while other English cities such as Bristol, Newcastle and Exeter lagged far behind London both in size and rates of growth, Amsterdam was merely first among equals in the densely urbanized Netherlands.

In the last resort, however, the European economies were dependent on their natural resources and the legacy of political history. This was especially true in the case of agricultural and primary production, and the extent to which nations and regions were able to commercialize these sectors. Whereas the Dutch chose to develop a compact and specialized agricultural sector and to depend on large-scale food imports, the English chose agricultural self-sufficiency, protectionism and, after 1689, the manipulation of food prices in the interests of producers by means of subsidized exports. French peasant agriculture, on the other hand, constrained by labour-intensive farming methods and a host of geographical, political and institutional limitations, was strongly resistant to commercialization. Above all, it was on the basis of plentiful energy sources that Britain was able to surge forward towards industrialization. The availability of coal released British producers from dependence on organic materials such as timber and charcoal at a time when Dutch peat supplies were becoming exhausted. In short, the Dutch Republic faced the limitations of a city-state underpinned by merchant capital - just as Britain was emerging as a strong nation-state, with a developing industrial base.

#### 2 OVERSEAS TRADE ESTIMATES 1620-1790



FINLAND 2 Shekt a 0 QZ Ε D E SCOTLAND North 4 Sea Ballic IRELAND PRINS Dublin tebeck Hamburg 0 D 1 HOLY ROM Chann EMPIRE U Wurzbi D 2 WISS -D Bay of Biscay TGT 0 N M A Mila Bilbao Genoa ariatio E M F Marseilles na PAPAL Valladolid ANDORRAD Sea A STATES Zaragoza Corsica Salamanca 0 Rome Ajaccio 0 Madrid NAPLES Lisbon 05 Sassari Nanlas Toleda P Sardinia AI N 2 0 learic Islan Córdoba Cagliari 0 OMurcie Ro Granade Palern Codizo M n Sicily Malaga n e Gibraltaro a n 2 THE ATLANTIC ECONOMIES 1650-1750 MALTA"OValletta S Areas of textile production: Area of metal production Area drained by Dutch engineers e woollens Manufacture of iron wares in the 17th century linen Coalmining Main herring fishing grounds fustion Coal trade Principal part 0

◄ In the two centuries before 1800 English overseas trade expanded steadily while that of the Dutch Republic stagnated. France's overseas trade accelerated more rapidly than England's in the 18th century, showing a fivefold increase during the period from 1716 to 1788 – double the increase registered for England at this time.

◄ In the period 1650–1750 there were several highly commercialized centres of production in western Europe, but rural industry, particularly the processing of textile fibres, was to be found throughout Britain and northwest Europe. Woollen cloth, linens, fustians and silk were the main textiles produced. Coalmining was concentrated in England and Scotland, from where coal was exported to nearby Europe.



▲ During Holland's "golden age" in the 17th century, Dutch merchants — such as the one on the right in this painting — were to be found throughout the world, from the Baltic to the Americas and Asia. However, from the 1650s their dominant role in European and world trade was increasingly threatened by the English.

) silk

# THE RISE OF EUROPEAN COMMERCIAL EMPIRES 1600–1800

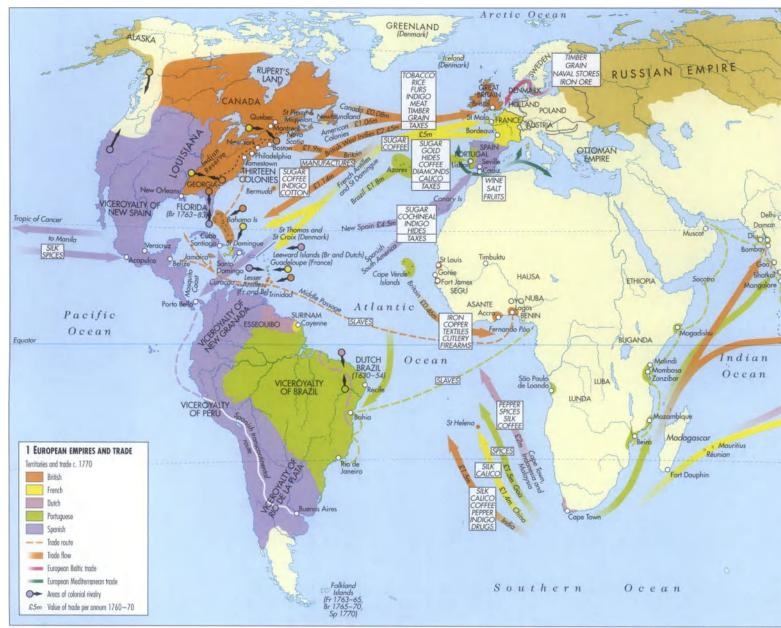
▼ In the 17th and 18th centuries the countries of northwest Europe were at the centre of an expanding world economy, often able to trade on terms that were heavily in their favour. In many of the colonized parts of the Americas and Asia the production of a narrow range of primary products for export markets was encouraged, thus planting the seeds of future economic dependency and backwardness. The geographical discoveries by Europeans in the late 15th and early 16th centuries gave Europe access to many new sources of wealth: land, precious metals and new products such as coffee and tobacco. However, in the rush to exploit all these, the rivalry between the European states produced a world divided into commercial empires. In the short term the discoveries probably acted as a drain on European commercial and financial resources, particularly those of Spain and Portugal. The profits from the silver mines of Spainsh America and the Portuguese spice trade were substantial for those directly involved, but while the outflow of precious metals from the Americas may have quickened economic activity in Europe, it also intensified the inflationary pressures that were already present.

Overall, the growth of transoceanic trade (map 1) made little impact on the European economy before the 1550s, and it has been suggested that it was not until the late 17th century that commercial and industrial profits from European trade with Asia and the Americas became visible and significant, initiating a commercial revolution. By this time the benefits resulting from Iberian overseas trade and investment had become more widely diffused across Europe, accruing principally to the Dutch Republic, followed closely by England and, later, France.

#### NEW COMMERCIAL ORGANIZATIONS

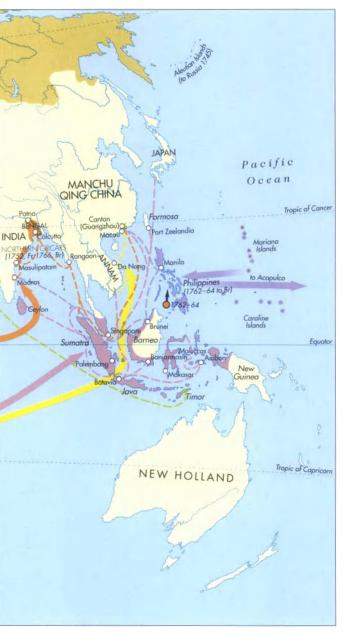
Whereas Spain and Portugal relied on the formation of government agencies to promote colonial and commercial enterprise, the newer colonial states adapted existing forms of corporate organization to serve new purposes. In this respect, the English and Dutch East India Companies (formed in 1600 and 1602 respectively) can be seen as forerunners of the modern multinational corporations. Owned by shareholders, managed by boards of directors and employing accountants and other salaried workers, these independent companies wielded great political power at home and abroad. Their efficiency and the impact of their monopoly powers have been questioned, but they undoubtedly played an important role in the expansion and integration of the global economy.

Trade in the Far East was enmeshed with politics and diplomacy, and required powerful trading bodies to act on behalf of states. However, this was not the case in the colonies of North America and the Caribbean where, with the exception of the Dutch West India Company (1621–1791), trade was conducted mainly by private, unincorporated merchants. Such merchants operated through social networks that were formed on the basis of religious, family and other personal ties. Before 1700 the bulk of



transatlantic commerce was conducted by British merchants operating through colonial agents, but local merchants increased their share of trade from the early years of the 18th century, especially in the northern colonies. Although institutionalized monopoly powers were not necessary for the development of trade with North America, the English Navigation Act of 1651 (prohibiting imports to England from outside Europe unless carried in English ships) effectively established a national monopoly which played an important role in undermining Dutch competition during the following century.

As the world economy expanded the Americas, Europe and the Far East became inextricably linked through trade, shipping and bullion flows. Silver bullion from the mines of Central and South America enabled the northern European economies to buy goods from Asia and the Baltic (map 2). Imports from the Baltic region, such as timber for shipbuilding, iron ore and naval stores, contributed to the further expansion of long-distance trade, while the flow of Asian imports – silk, calico, spices and drugs – brought consumer goods to Europe and North America. It was not until the second half of the 18th century that the amount of silver bullion exported to Asia fell sharply, compensated for by rising exports of British manufactured goods.



#### THE STIMULUS TO COMMERCIAL EXPANSION

A major stimulus behind the commercial revolution of the 17th century was an increase in consumer demand. In spite of demographic stagnation in Europe, towns and cities continued to expand (pages 132-33), and as they did so new patterns of consumption and social behaviour evolved. Contributing to the diversification of consumption habits was the arrival of new and exotic commodities such as spices, tobacco, tea, coffee, sugar, tropical fruit, dyestuffs and Asian textiles. Such commodities resulted in, for example, the development of coffee houses, more fashionable clothing and household furnishings, and new domestic rituals such as tea-drinking. Maize and potatoes helped to feed Europe's growing population in the 18th century, without competing with home-produced foodstuffs. New industries such as sugar refining, tobacco processing, cotton manufacture and textile printing developed as a result of long-distance trade and colonial development.

However, despite the benefits of trade with Asia and the Americas, economic growth in Europe depended mainly on trade within Europe itself, and on improvements in domestic agriculture and manufacturing. Long-distance trade was expensive, not always profitable, and did not contribute a great deal to capital formation within those countries which were at the core of the world economy. Competition between the European states - and the consequent need to defend, administer and control colonial territories - involved increased public expenditure and more complex government administration. Furthermore, the growing European demand for imported products resulted in balance of payments problems for the countries involved, to which there were two obvious solutions: to increase the volume of re-exported goods, and to provide shipping services. In this sense, the commercial revolution generated its own momentum.

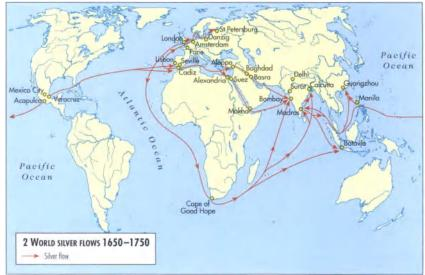
#### **GOVERNMENT INVOLVEMENT IN COMMERCE**

The countries that gained most from this economic expansion were nation-states such as France and England, which were capable of developing the machinery of strong central government alongside aggressive mercantilist policies. Mercantilism aimed to increase employment through the encouragement of overseas trade, especially the import of essential raw materials, while protecting home industry by the imposition of high import duties. In comparison with the English and French variants, Dutch mercantilism remained weak and incidental, particularly in the colonial field. The decentralized federal structure of the United Provinces, together with the deeply entrenched interests of its merchants overseas, inhibited the kind of aggressive unity that was partly behind the increasing power of its larger neighbours – France and England.

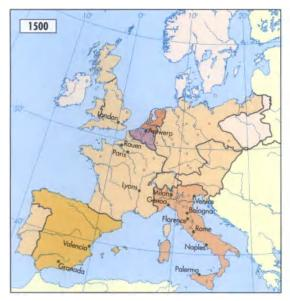


▲ Coffee houses were representative of the new social habits that evolved in Europe in the 17th and 18th centuries as a result of the import from Asia and the Americas of commodities then regarded as exotic.

▼ Silver from the mines of Central and South America reached Europe via Spain and Portugal, where it entered the arteries of world trade. The Dutch, who were the dominant commercial power in Europe, operated as Europe's bankers in circulating coin and bullion, using it to purchase goods from three principal areas: the Baltic, the Middle East and East Asia.

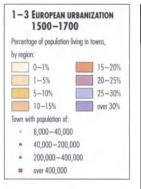


# EUROPEAN URBANIZATION 1500–1800





 The process of urbanization in Europe involved three overlapping phases. In the first of these, from 1500 to around 1650, there was general growth of towns and cities of all sizes. In the second phase. between 1650 and 1750, a few large cities - most notably London, Paris and Amsterdam — expanded rapidly, while in the third phase there was an increase in the size and number of smaller cities and a relative levelling off in the growth of larger cities. In the 16th century the most urbanized regions in Europe -- defined by the percentage of the total population resident in towns and cities - were the northern and southern Netherlands, and Italy. From the early 17th century, however, urban growth subsided in the last two regions while cities in the northern Netherlands expanded rapidly, in common with those of England and Scotland, By comparison, only moderate urbanization took place in France.





▲ In the mid-18th century the Monument – a column erected to commemorate the Great Fire of London of 1666 – was surrounded by spacious brick and stone buildings that were a great improvement on the wooden structures that had stood in their place before the Fire. There were, however, many features of London that continued to pose a threat to the health and safety of its citizens, including the streets that were often ruthed dirt tracks strewn with mounds of rubbish. The standard of sanitation was very poor and was to be the cause of many outbreaks of cholera and typhus throughout the 18th and 19th centuries. By the early 16th century a European-centred world economy was emerging, characterized not only by the rise of transoceanic trade but also by new and distinctive patterns of urban growth in Europe itself. Between 1500 and 1800 the towns and cities of Europe came to form a single urban system, involving the integration of regional trading networks and the commercialization of predominantly rural economies.

In 1500 the most urbanized regions in Europe were Italy and the Netherlands, but from the early 17th century the potential for urban growth began to move steadily northwards, with the northern Netherlands becoming the most urbanized area while rates of urban growth in Italy and the southern Netherlands subsided (maps 1-4). The Dutch Republic (the northern Netherlands) approached a ceiling in the mid-17th century because in the preceding century there had been no increase in the number of smaller centres from which cities could develop. England, by contrast, contained hundreds of market towns and industrial villages capable of expansion. By the early 19th century the rate of urban growth in Britain had reached that attained by the Dutch a century earlier, but at a much higher level of population. Between 1680 and 1820 the population of England and Wales grew by 133 per cent, while that of the Dutch Republic increased by only 8 per cent. In both countries, however, a single dominating commercial centre had emerged by 1700.

#### THE GROWTH OF LONDON AND AMSTERDAM

London's meteoric growth (map 5) overshadowed that of all its rivals, including Paris (graph). In 1600 about 5 per cent of the English population lived in London; by 1700 this proportion had reached 10 per cent, much higher than in other European capital cities apart from Amsterdam, which contained 8 per cent of the Dutch population. Paris, by comparison, contained only 2.5 per cent of the French people. The exceptional position of London may account for the rapid development of the English economy in the late 17th and 18th centuries, at a time when London was absorbing half the natural increase of the entire population.

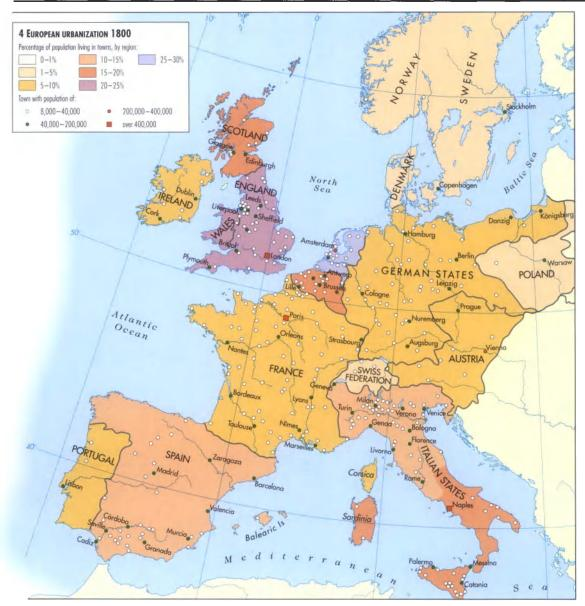
This rapid expansion led to problems of overcrowding and insanitary conditions, bringing disease and high death rates. It was therefore only through substantial migration from the countryside that London and other large cities could continue to grow. A more healthy environment for Londoners only began to evolve with the replacement of timber by brick as a building material, and the introduction of building regulations after the Great Fire of London in 1666. In Amsterdam, efforts to create a more carefully planned city intensified after 1613, when construction of the spacious outer girdle of canals began.




#### THE CHANGING ROLE OF CITIES

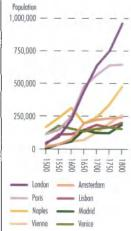
From the 14th to the 19th centuries the European economy was dominated by a sequence of leading mercantile cities: Venice, followed by Antwerp, Genoa, Amsterdam, and finally London. However, these cities were gradually overtaken by nation states in the deployment of commercial wealth, capital and military power. In Germany towns and cities lost their autonomy as princes absorbed them into petty feudal states, while in Italy the towns themselves became city states. The Dutch Republic, forged in the struggle against Spanish centralization in the late 16th century, emerged as something of a hybrid, a federation of city states dominated by Amsterdam as first among equals. As Europe's commercial and financial centre of gravity shifted from Amsterdam to London in the early 18th century, a strong territorial state and an integrated national economy provided the resources for a new type of commercial metropolis, the modern "world city".

In the advanced pre-industrial economies of Europe, dominant cities acted as centres of innovation in many fields, especially in the luxury trades, textile finishing, scientific instrument making, printing, and the fine and decorative arts. Since the 12th century, when universities had begun to take over the educational role of the monasteries, European cities had played a key role in the dissemination of knowledge. To their traditional educational function was added, from the later 17th century, a growing





#### THE GROWTH OF EUROPEAN CITIES 1500-1800

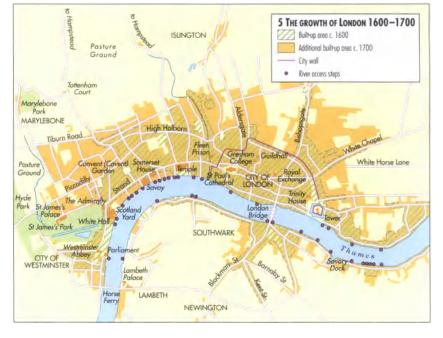


▼ The population of London expanded from about 120,000 in 1550 to 575,000 by 1700. This latter figure represented 10 per cent of the English population, a uniquely high proportion in comparison with other European capital cities at the time.

public sphere of political debate, scientific discourse, and literary and aesthetic criticism. Newspapers first made their appearance in London in the 1620s, and by the 1690s they were carrying regular advertisements for a wide range of goods and commercial ventures, including books, medicines, lotteries, real estate and auction sales. Amsterdam led the way in the circulation and analysis of commercial information, as informal business correspondence was transformed into printed lists of commodity prices from 1613 onwards.

#### **NEW URBAN CENTRES**

As population levels rose in Europe after 1750 a new pattern of urban growth began to unfold. Expansion was no longer confined to the larger cities; indeed, it was the growth of small cities and the emergence of new urban centres which lay behind an overall increase in the pace of urbanization. There are two possible explanations for this, both arising from the overall growth in population. First, there was an increased demand for food, which in turn stimulated the rural sector and the expansion of regional marketing and administrative centres. Second, the clustering of rural producers in and around industrial villages during the preceding century had created the basis for several new manufacturing centres that were now able to emerge in response to growing markets.



### THE DEVELOPMENT OF SCIENCE AND TECHNOLOGY IN EUROPE 1500–1770



▲ From the mid-16th century botanical gardens were established in many university towns, and in the following century academies of science added a new dimension to the range of institutions which promoted learning. The most important of these were the Roman Accademia dei Lincei (1603), the Accademia del Cimento in Florence (1657), the Royal Society of London (1660) and the Académie Royale des Sciences in Paris (1665).

etween the early 16th and mid-18th centuries there was a remarkable growth both in the understanding Dof the natural world and in the capacity to exploit it. In 1500 the study of mathematics was well established in major universities across Europe (map 1) and by the end of the 16th century it was a central discipline in both Protestant and Catholic centres of learning. The idea that the world should be represented geometrically formed a central strand of the Renaissance and was especially influential in the development of perspective representation by Italian painters and architects. The research of a number of people - including Nicolaus Copernicus (in Kraków), Johannes Kepler (in Tübingen and Prague), Galileo Galilei (in Padua and Florence) and Isaac Newton (in Cambridge) suggested that God's Creation had been made according to a mathematical blueprint. England was briefly predominant in the field of natural philosophy following the publication of Newton's Principia Mathematica in 1687, but in the 18th century cities as far apart as Basel, St Petersburg, and Paris became centres of European scientific creativity.

#### **CENTRES OF LEARNING**

The works of Aristotle formed the basis of the university curriculum until the end of the 17th century, when Cartesian and then Newtonian doctrines began to take hold in most of Europe. A number of factors were involved in bringing about this shift: new discoveries, as well as a more critical attitude to ancient texts, progressively weakened the credibility of Aristotelian styles of explanation, while the development of print and paper production meant that information was available to unprecedentedly large numbers of people, particularly the new urban elites. Moreover, with the exception of Newton's research at Cambridge, innovation in the exact sciences ceased to be universitybased after the late 16th century. Instead, the princely courts in Germany and Italy became the major centres of creative work, while the Roman Accademia dei Lincei at the start of the 17th century was the first of a number of academies, both metropolitan and provincial, which promoted learning in natural philosophy and astronomy (map 1). Little of note could have been achieved without networks

of correspondence which connected individuals in all the major European cities, the most significant being those organized in the 17th century by Marin Mersenne, Samuel Hartlib and Henry Oldenburg. Many of these letters were printed in philosophical journals – the *Journal des Savants* and the *Philosophical Transactions* – which were established in the 1660s.

#### THE DEVELOPMENT OF BOTANY

From the late 15th century European voyages to the Americas, Africa and Asia (pages 116-17) provided novel and extraordinary facts which greatly supplemented and even contradicted the existing Classical texts. Botany was galvanized by information and samples pouring in from places outside Europe. From the Americas came maize, potatoes, runner beans, pineapples and sunflowers, and by 1585 peppers from South America were being cultivated in Italy, Castile and Moravia. New drug plants included guaiacum, Chinese root and sarsaparilla. Botany was practised at universities with strengths in medicine, and botanical gardens were set up to cultivate rare and exotic plants (map 1). Books such as Leonard Fuchs's De Historia Stirpium, published in 1542, pioneered naturalistic depictions of plants, and the number of plants recorded in such books expanded from less than a thousand in 1500 to the 6,000 recorded in Gaspard Bauhin's Pinax of 1623.

#### SCIENTIFIC INSTRUMENTS


Throughout the 17th and early 18th centuries systematic observation and the use of experimentation and the microscope accelerated the development of botanical and zoological knowledge across Europe. At the same time the development of the telescope revolutionized the study of astronomy, with major new astronomical discoveries made by scholars in London, Danzig, The Hague and Rome.

Research into the existence and nature of a vacuum linked developments in natural philosophy to those in technology. A vacuum was impossible in the Aristotelian system, but in the 1640s experimenters in France argued that the space at the top of a tube inverted in a bowl of mercury was void of matter. At about the same time Otto von Guericke of Magdeburg began trials with the evacuation of air from a copper surrounding. His ideas were taken up by Robert Boyle and Robert Hooke in Oxford, who constructed an air-pump with a glass receiver in 1659. The Dutchman Christiaan Huygens supervised the construction of a pump at the Académie Royale in Paris in 1665, and a number of instrument makers sold different sorts of pumps in Paris in the 1670s. London, Paris, Leipzig and Leiden all became particularly influential centres of pump construction in the 18th century, while London alone became the most important general site of instrument manufacture (map 2).

#### INDUSTRIAL TECHNOLOGY

There were also momentous developments in the area of industrial technology. As pits were dug deeper and deeper to extract coal and minerals such as tin and lead, steam engines emerged as a response to the need to rid mines of water. At the start of the 17th century a number of people considered the possibility of using steam to raise water, either for clearing mines or for producing fountains and cascades for aristocratic gardens. It is no coincidence that a pioneer of air-pump design, Denis Papin, was also extremely influential in the early history of the steam engine. Having worked on air-pumps with Boyle and Huygens in the 1670s, he wrote an article in 1690 describing how steam could raise a piston which would then be allowed to fall due to atmospheric pressure.

Papin's article may well have influenced Thomas Savery, who produced the first workable apparatus for raising water by fire at the end of the 1690s. Savery was the latest in a line of engine constructors based around London, and although his machine was practical in limited situations, it was of no help in deep mines and suffered repeatedly from boiler explosions.



It was the Englishman Thomas Newcomen's pistondriven atmospheric engine which would transform industry in the period before James Watt's innovations revolutionized the design of steam engines towards the end of the 18th century. Newcomen's first working engine was installed in Staffordshire in 1712 (map 2). The design of Newcomen's engine was a closely guarded secret, and for the first 15 years no machine outside Britain was made to work without the support and maintenance of a British engineer. The success of the Newtonian system and the domination enjoyed by the British in the art of engine design throughout the 18th century are indicative of the geographical shift in innovative science and technology which had drifted northwards from Italy at the end of the 16th century.

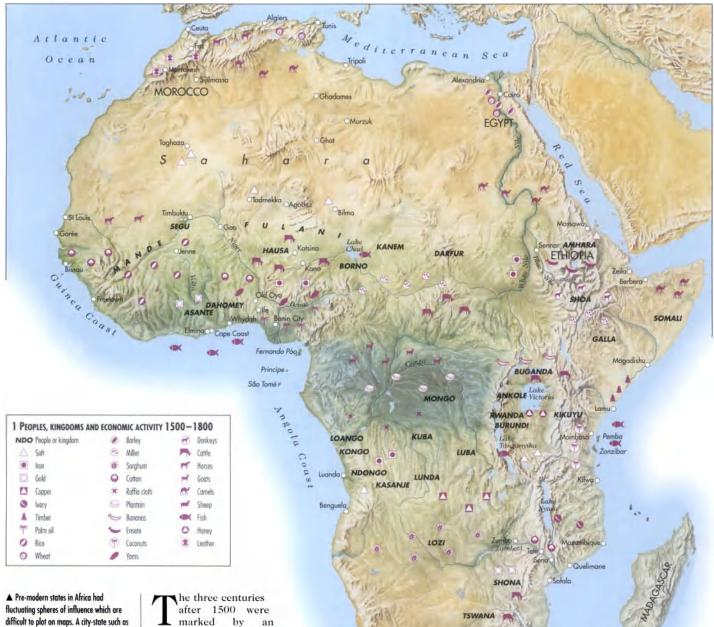
SWEDEN Baltic North Königsba 1723 Sea PRUSSIA UNITED POLAND Magdel HOLY ROMAN LeipzigA EMPIRE e 1722 Würzburg Par sburg / 1734 HUNGARY AUSTRIA FRANCE SWISS VENIC SAVOY OTTOMAN 2 SCIENTIFIC AND TECHNOLOGICAL INNOVATIONS 1650-1735 Site at which Newcomen engine used: Site at which air-pump developed: 1650-1710 • 1712-15 . SPAIN 0 1716-25 Mediterranean 0 1726-35 Sea

 A Thomas Newcomen's engine consisted of a cylinder fitted with a piston, which was attached to a counterweighted racking beam. This, in turn, was connected to a pumping rod. Steam created in the cylinder forced the piston up; cold water was then used to condense the steam, creating a vacuum in the cylinder. Atmospheric pressure subsequently caused the piston to move down, so raising the other end of the rocking beam and lifting the pumping rod.

▼ From the 1650s the air-pump was developed in a number of European cities and by the 1670s air-pumps were on sale in Paris. The Musschenbroek brothers then developed another centre of production in Leiden, which became the most important supplier of air-pumps, telescopes and microscopes in Europe.

The first Newcomen engine was installed in 1712 at Dudley Castle in Staffordshire and the design was quickly taken up by coaffields and other mining operations across the north of England, although the engine's appetite for fuel was colossal. Its running costs were, however, a major obstacle to its diffusion across Europe.

### AFRICA 1500–1800



Kano, a market empire such as Asante and a shrine town such as Ife might retain a fixed central location - but the ruling courts of the Amhara of Ethiopia, or the Mande of Mali, or the Lunda of Congo regularly moved from place to place in the manner of medieval European royalty. Specialists in animal husbandry such as the Fulani of West Africa, the Somali of East Africa or the Tswana of South Africa became even more mobile than the rulers of farming communities as they sought out the best ecological opportunities for grazing their camels and cattle. In contrast to this, fishermen and miners had fixed settlements and defended their economic assets.

Taiter 1500 were marked by an increase in interaction between Africa's peoples and those of the outside world, though this increase should not be exaggerated. On the east coast there was no radical change in the pattern of cultural and commercial exchange that had existed since the time of the Roman Empire, but Indians and Europeans encouraged the further exploitation of East Africa's copper mines, mangrove forests, elephant

herds, gold deposits and shore-line fisheries (*map 1*). Foreigners also exploited opportunities to recruit voluntary, and more especially involuntary, migrant labour to serve as ships' crews and pearl divers, as household slaves and concubines, or as field hands in the coconut groves and date plantations of the Middle East.

The central interior of Africa was only indirectly affected by the globalization of Africa's external relations before 1800. Local merchants and kingdoms fought over salt quarries, iron mines and fishing lakes. Africa's ongoing agricultural revolution took a new leap forward when traditional grains such as millet and sorghum were supplemented by the slow diffusion of tropical grains from the Americas such as flour maize and flint maize, while the traditional crops of root yam and vegetable banana were augmented by new carbohydrates processed from cassava.

Fort D

#### THE INFLUENCE OF ISLAM AND CHRISTIANITY

OTHO

In the northern third of tropical Africa, Islam slowly percolated along the ever-changing dust tracks of the Sahara, up the cataracts of the Nile and down the sailing routes of the Red Sea to bring new spiritual energy, theological ideas, commercial codes of practice, jurisprudence, the Arabic alphabet and mosque-based scholarship to the towns of Africa. Perambulating scholars settled in Timbuktu and Kano, where local holy men synthesized their own customs with those of Mediterranean Islam. Islamic art and architecture spread too – as seen in the great minarets of the Niger Valley, regularly coated in river clay, and the palaces of the Swahili east coast, which were built of carved coral. In western Africa, Christianity was the vehicle for religious change and adaptation. In the Kongo kingdom, one faction seized power in 1506 with the help of foreign priests who subsequently built chapels and schools, created a small bureaucracy and archive, and developed powerful Christian rituals to match local ones. A hundred years later the Papacy sent Capuchin friars to Kongo and the surrounding principalities with a view to spreading the new religion into the provincial and rural areas. Rustic traditionalists proved more resistant to religious change than ambitious townsmen, however, and Christianity created factionalism, discord and eventually a civil war.

#### TRADE AND COLONIZATION

The impact of European merchants on the Atlantic seaboard of Africa was older, and initially more pervasive, than that of Christianity. Much merchant activity was carried out at open beaches off which 200-tonne sailing vessels anchored; on lagoons where canoes plied, carrying merchandise and slaves; and in creeks where timber vessels that were no longer seaworthy were permanently anchored as floating storehouses. On the Gold Coast (map 2) the pattern of trade was different, with around 40 gold-trading fortresses being built by European trading nations. Among the greatest of these castle-warehouses was Cape Coast Castle, the headquarters of the English. Its installations were matched by the fortifications and slave-trading houses of the French on the island of Gorée and, in the south, the Portuguese fortress at Luanda, which was to become Africa's largest slave-exporting harbour on the Atlantic Ocean.

During the 16th and 17th centuries three attempts at colonization of parts of Africa were made by foreigners. The Ottomans spread through North Africa during the early 16th century, capturing cities from Cairo to Algiers and creating an empire which only began to break up when Napoleon attacked Egypt in 1798. The next great colonizing episode was the Portuguese attempt to gain and retain commercial dominance on both the western and eastern flanks of Africa after 1570. Unlike the Ottomans, the Portuguese were unable to conquer significant parts of the mainland, though they attempted to do so in both Morocco and Ethiopia. They did, however, create creole communities on the islands and in a few fortress towns, notably along the Zambezi River. The part of Africa most vulnerable to foreign attack proved to be Angola, where Portuguese merchants became conquistadores in the Spanish-American style. The third episode of early colonization was carried out by the Dutch, who between 1637 and 1652 captured three strategic points - the gold-trading castle of Elmina, the slave harbour of Luanda and the prospective military base at Cape Town. Although the Portuguese were able to recover Luanda in 1648 and resume their conquest of Angola, the Dutch influence there proved pervasive. At Cape Town the creolized Dutch remained a distinctive segment of the population after the British captured the city in 1806.

The African response to the European opening of the Atlantic to long-distance shipping was to build their markets, their cities and their royal capitals away from the coast and beyond the range of direct foreign interference. In Angola, where European armies penetrated 300 kilometres (200 miles) inland, the greatest of the African trading empires built the royal compounds of Lunda beyond the reach of the conquistadores. In Asante, by contrast, the resistance to invasion was so effective that a roval city with permanent palaces could be safely established at a strategic crossroads little more than 150 kilometres (100 miles) from the coast. The Asante Empire was able to absorb several older kingdoms which had been brokers between the coast and the interior. The empire of Ovo partially eclipsed the ancient trading city of Benin and absorbed the powerful shrine city of Ife; a brash new trading state was created in Dahomey and attracted Latin American and European merchants anxious to buy prisoners of war in exchange for firearms and gunpowder as well as textiles and luxuries.

#### CONSEQUENCES OF THE SLAVE TRADE

The period 1500–1800 saw an enormous increase in the scale of the American, Mediterranean and Asian purchase of slaves. In some areas, such as Angola, the consequence was a demographic haemorrhage as thousands of people were sold abroad each year, thereby undermining the capacity of communities to renew themselves. In Guinea the slave trade caused such acute social malaise that small communities became dominated by secret societies which manipulated a rising fear of witchcraft. In the Niger Basin whole communities were devastated by raids which caused death, famine and disease on a spiralling scale. In contrast to this, some successful broker kingdoms built up their agrarian economies with new crops and preserved their population by refusing to sell young women captives abroad.

In the long term, however, the effects of the slave trade were to entrench violence as a way of life and create a damaging intellectual climate which presumed that white people were superior to black people. The decolonizing of the minds of both the perpetrators and the victims of the slave trade was to be a slow process, further delayed by the colonial interlude which affected Africa during the first half of the 20th century.

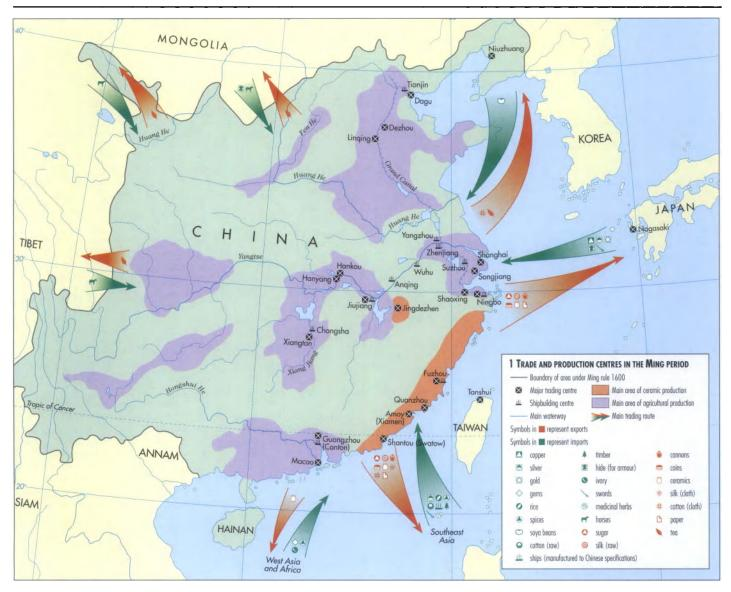




▲ When the Portuguese first arrived in Benin City in 1486 they found a sophisticated and wealthy kingdom. Royal patronage was the basis for the production of elaborate sculptures and artefacts, and the demand for copper and brass for this work formed the basis for early trade with the Portuguese. This 16th-century ivory carving, probably intended for the European market, shows a Portuguese soldier engaged in the slave trade.

◄ The Gold Coast and the Slave Coast were the most intensively exploited parts of the African seaboard. Here Europeans built fortified castle-warehouses to protect their chests of gold and stocks of textiles from plunder and to serve as warehouses, cantonments, slave-pens and well-appointed residences for European governors.

## MING AND MANCHU QING CHINA 1368–1800



▲ China during the Ming period was open to foreign trade, doing business with its neighbours in every direction. Its exports were predominantly manufactured goods, including silk cloth, ceramics, paper and bronze coins, but they also included some raw materials (such as silk). This pattern changed in the 18th century when China responded to international demand and began to supply large quantities of silk, tea and porcelain to the West. Having only small deposits of precious metals, it relied largely on imported silver and gold to support its increasingly sophisticated market economy. In 1368 the Mongols, who had ruled China since 1271, were ousted by a peasants' revolt, the leader of which crowned himself Emperor Taizu and founded the Ming dynasty. The Ming period (1368–1644) marked a renaissance in China's cultural, political and economic strength. Administrative systems for running the empire dating from 221 BC were resumed, the imperial examinations for applicants to the civil service were reinstated, and there was a national census and land registration for the purposes of taxation. The Spiritual School (*xinxue*), based on the tradition of the Ideologist School of Confucianism (*lixue*) was established, supporting the need for social order according to the "Will of Heaven". It was to remain popular throughout the Ming and subsequent Qing period.

#### **DEVELOPMENTS IN AGRICULTURE**

An agricultural system based on small freeholds was rebuilt, and initially attempts were made by Emperor Taizu to control the tax burden on the poorer farmers. During the second half of the Ming period, however, ownership of land became increasingly concentrated in the hands of a few. This led to the introduction of dual ownership, under which a freeholder could offer land for permanent lease. Sharecropping – a system by which a proportion of the crops produced by the leaseholder is handed over in rent – was also common.

There were significant technological improvements in Chinese agriculture. From the second half of the 16th century new crops were adopted from the outside world, including the potato and sweet potato, maize, sugar beet, tomato, kidney bean, mango, papaya, agave, pineapple, chilli and tobacco; several improved species, such as the American peanut and cotton, were also introduced. This resulted in an agricultural revolution, with an increase in the use of marginal land and, as a consequence, in agricultural production. China's landscape and the Chinese diet were both dramatically altered. The publication of the Complete Treatise on Agricultural Administration in around 1625 also had a major impact. Its author, Xu Guangqi, was the de facto Prime Minister, and he enthusiastically promoted the new crops and Western technology for water control. As a result, the Chinese economy was able to survive the increasingly frequent natural disasters of the second half of the Ming period.

#### TRADE AND EXPANSION OF INFLUENCE

Ming China was active in domestic and foreign trade. Trading guilds were well established in commercial centres and long-distance trade in staple products flourished (map 1). China was essentially open to foreign trade, as is evident from the outflow of ceramics and silk, and the inflow of silver that enabled China to adopt its first silver standard. A large number of Chinese settled in Southeast Asia, along the maritime trading routes. In addition, European Christian missionaries in China introduced Western technology. Some, such as Matteo Ricci in the 16th century, were appointed to high positions in the Imperial Court.

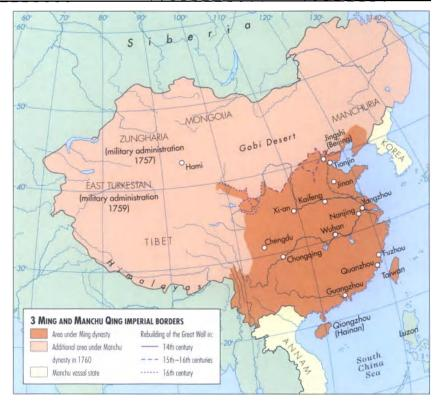
Chinese influence was extended by the state-sponsored voyages of the early 15th century, led by Admiral Zheng He. The admiral and his fleet crossed the South China Sea, the Indian Ocean and Arabian Sea, visiting among other places Sumatra, Calicut, Zufar and Mogadishu (map 2). The armada – consisting of 27,800 mariners on 200 ships – was well equipped with charts and compasses, and its captains were knowledgeable about meteorological and hydrological conditions. Its voyages, which represent the most spectacular episode in Chinese maritime history, helped to consolidate China's sphere of influence in Asia.

Western powers presented little threat during the Ming period. In 1622–24 the imperial navy twice defeated invading Dutch fleets: off China's south coast, at Macau and Amoy, and off the Pescadore Islands near Taiwan. Only Japanese pirates generally caused concern on the coasts. The real danger to the empire came from the Tatar and Manchu invasions on the northern and northwestern frontiers, and in 1449 Emperor Zhu Qizhen was captured while fighting the invaders. Between 1368 and 1620, 18 major construction projects were carried out to overhaul the 6,700 kilometres (4,200 miles) of the Great Wall (map 3).

#### THE DECLINE OF THE MING DYNASTY

The military strength of the empire gradually faded, and internal rebellions broke out every year from 1522. There was a decline in the efficiency of the Ming government, partly due to interference in the process of government by court eunuchs, but also because rampant tax evasion threw the government into financial difficulties. In response, around 1573 a "one-whip method" of taxation was introduced, intended to lower administrative costs by reducing the number of different taxes levied, and to spread the tax burden more fairly. This reform was short-lived, however, and financial and socio-economic crises were to haunt the Ming dynasty until its downfall.

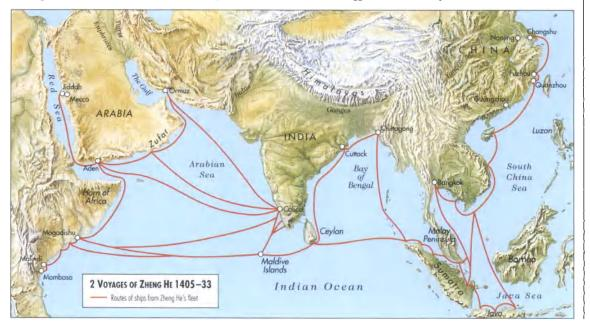
The Ming dynasty ended in 1644 with the suicide of Emperor Zhu Yiujian following the fall of Beijing to rebels. Officials of the Ming government enlisted the aid of the Manchus – a hitherto nomadic people from beyond the Great Wall who had adopted the Chinese culture – to help them drive the rebels from Beijing. However, once in control of the capital the Manchus refused to leave, and the rule of the Manchu Qing dynasty (1644–1911) began. (A Ming exile government survived in Taiwan until 1683 in the form of a city state with a large fleet and an extensive trading network in East and Southeast Asia.)



#### EARLY MANCHU QING RULE

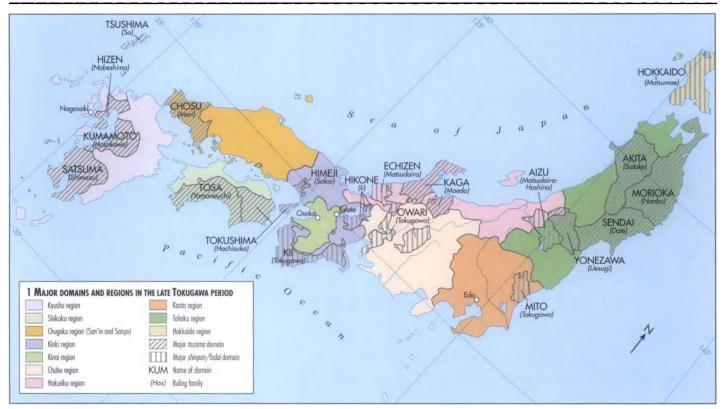
The legitimacy of the Manchu Qing dynasty was always in question, and perhaps as a consequence it made few innovations; its language, state machinery, legal framework and economic policies were all inherited from the Ming. The early Qing can, however, be credited with maintaining a long internal peace and with expanding the Chinese empire to its greatest extent ever, by joining the Manchu territory in Manchuria and Siberia to China, consolidating military control over the part of Turkestan known as the "New Territory", and developing a political link with Tibet (map 3). As a result, the population of the Chinese Empire reportedly tripled from around 143 million in 1740 to over 423 million in 1846. From 1800 onwards, however, the Qing dynasty was increasingly under threat from internal uprisings - caused by famine and a corrupt government and from aggressive Western powers.

▲ Under the Manchu dynasty the Chinese Empire, already extensive, trebled in size. However, with the exception of Manchuria, the territory gained was neither highly populated nor particularly fertile. Although the vassal states of Korea and Annam provided the empire with only a small income, they did form buffer zones against potential invaders.



✓ Zheng He's fleets, which numbered 200 ships, sailed on a series of voyages across the Indian Ocean as far as Arabia and the east coast of Africa, and throughout the islands of Southeast Asia. The ships returned laden with goods and exotic plants, as well as prisoners of war (including the King of Ceylon). Zheng's fleets used force on three occasions: in Sumatra in 1404, in Ceylon (Sri Lanka) in 1410, and in Sumatra in 1413, mainly against Chinese pirates.

### TOKUGAWA JAPAN 1603–1867



▲ Throughout the Tokugawa period Japan remained divided into a largely stable number of domains, with the Tokugawa and related families (*shinpan*) together controlling over 25 per cent of the land. However, people generally identified themselves with a particular region rather than a domain, and economic and social develoaments occurred on a reaional basis.



▲ Tokugawa leyasu was responsible for the establishment of the Tokugawa Shogunate in 1603. The shogunate achieved peace throughout the islands of Japan for two and a half centuries — but only through the imposition of strict controls on all classes of society and a policy of isolation from the rest of the world.

n 1603, after many decades of civil war, Japan came under a new structure of military government headed by the Tokugawa family. The emperor, resident in Kyoto, no longer had any real political power, although the Tokugawa administration, called the Shogunate or Bakufu, ruled in his name. It discharged some of the functions of a national government but a degree of decentralization persisted, with the country divided into domains, each ruled by a semiautonomous daimyo (lord). Former enemies of the regime became tozama (outside) lords, while those deemed friendly were denoted fudai and were given important government posts. Fudai domains, along with those of collateral branches of the Tokugawa family (shinpan), were concentrated in the centre of the country (map 1). The shogunate had no power to tax within any of the domains. or, in general, to intervene in the political control of these private fieldoms. Its only income came from lands directly owned by the Tokugawa and related (collateral) families. including, for example, the Ii and Matsudaira.

In an attempt to ensure their continued dominance, the Tokugawa implemented controls over individual lords and the population in general. Contacts with countries outside Japan were restricted to a minimum, giving rise to a period of national seclusion, or "isolation". All daimyo had to visit the shogunal capital, Edo, regularly, and leave their families there as hostages. They were compelled to engage in public works to restrict their finances, and public disorder within domains could incur heavy penalties. A strict hereditary caste system headed by the ruling samurai (warrior) caste, followed in descending order by farmers, artisans and merchants, was enforced. The economy was based on rice, with the size and wealth of the various domains measured in terms of the rice crop. The daimyo paid their warrior retainers stipends measured in rice, and the warrior caste as a whole marketed any surplus not required for consumption to purchase other necessities and luxuries.

#### URBANIZATION AND ECONOMIC GROWTH

Although the influence of the Tokugawa over the *daimyo* progressively weakened, the ruling structure remained broadly unchanged until the fall of the shogunate in 1867. However, the very success of the regime in achieving

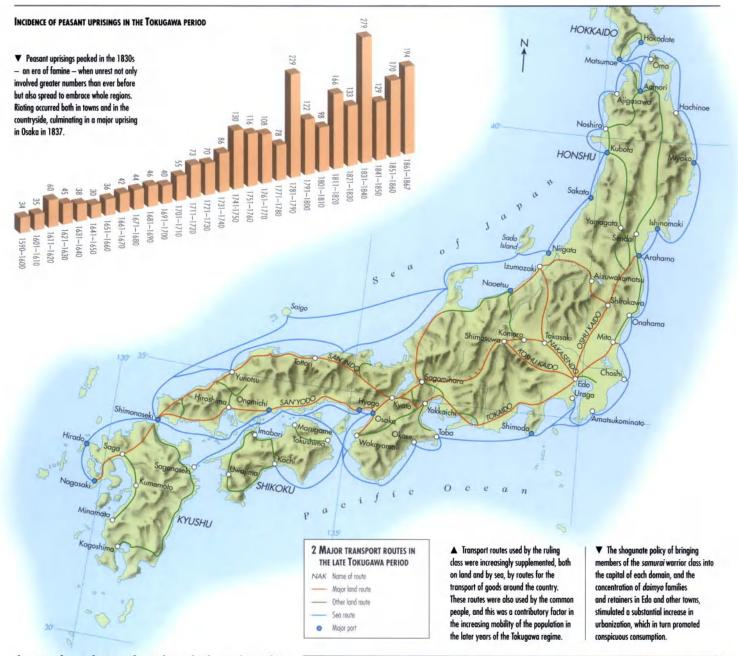
political and social stability stimulated changes which were ultimately to contribute to its downfall. Removal of the likelihood that output would be plundered or destroyed encouraged both farmers and artisans to increase production, while peace made the transport of raw materials and finished products easier (map 2).

By the end of the Tokugawa period a growing proportion of the population resided in towns of over 5,000 people, and in some areas this proportion reached over 30 per cent (map 3). The need for the ruling caste to transform their rice income into cash stimulated the rise of powerful merchant families, many based in the city of Osaka. These merchant houses accumulated great wealth, despite their low social status, and a growing proportion of the population engaged in educational and cultural pursuits.

Agricultural output increased with the aid of improved techniques and land reclamation, and the majority of peasants ceased to be simple subsistence rice producers, becoming involved, along with artisans, in the supply of handicrafts and other goods. The population, after growing in the first half of the Tokugawa period, stabilized. The latter years saw the rise of manufacturing activities outside the towns, the development of local specialities and the emergence of what has been termed "proto-industrialization". It is generally agreed that these economic developments were a significant factor in supporting Japan's subsequent process of industrialization.

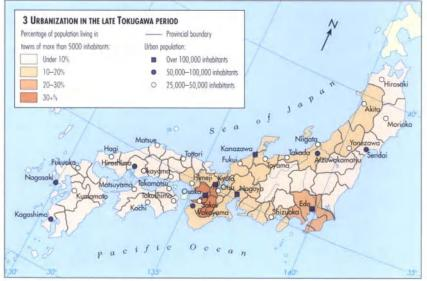
#### SOCIAL CHANGE AND UNREST

The scale of economic growth and change in the 17th and 18th centuries put pressure on the old system, with the authorities becoming powerless to control the expanding commercial interests and networks. Social status and wealth no longer went hand in hand, and the *daimyo* and their followers found themselves in debt to rich merchants who were nominally at the bottom of the social hierarchy. The distinctions between castes became blurred as individuals ceased to confine themselves to their prescribed occupations; the *samurai*, in particular, now had little reason to demonstrate their military role, instead becoming bureaucrats, scholars and, increasingly, anything that would make ends meet. New economic structures, such as landlordism,

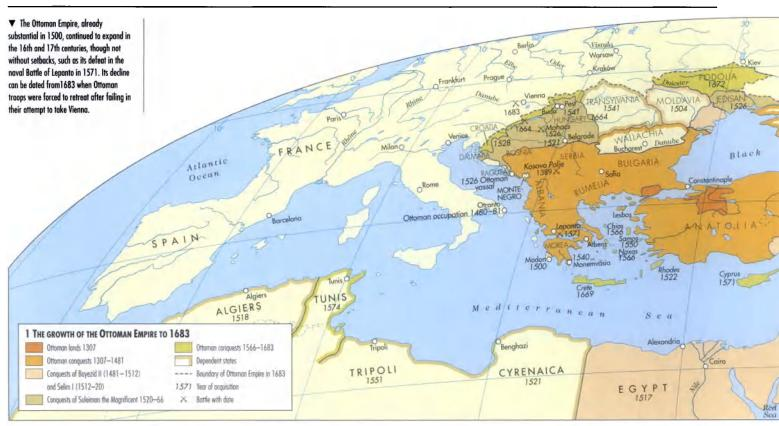


threatened to undermine the traditional tribute relationship between peasant and warrior. Above all, the benefits of growth were not evenly spread. Not only did the ruling caste lose out through their dependence on relatively fixed rice prices at a time of inflation, but the lower strata of agricultural workers and urban residents proved highly vulnerable to crop failures, market manipulation and arbitrary exactions by some of their rulers. Local unrest, often violent, became an increasingly frequent occurrence, particularly from the late 18th century (*bar chart*).

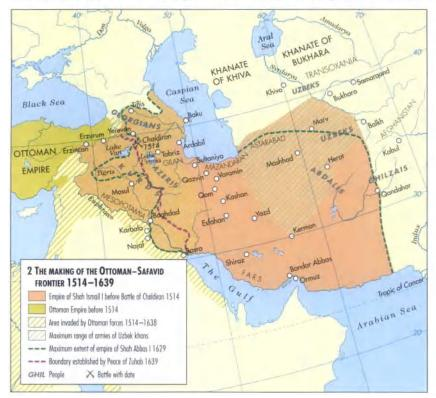
The ultimate failure of the ruling caste in many areas – particularly those controlled by the shogunate and its closest followers – to cope adequately with the effects of all these pressures fundamentally weakened the system, rendering it vulnerable to political and military opposition from within, and Western threats from without. When, after 1853, Western countries managed to breach Japan's seclusionist policy, their presence further weakened the integrity of an already shaky system, and contributed to growing internal conflicts. In 1867 these resulted in the downfall of the Tokugawa and the establishment by its enemies of a new regime, nominally headed by the emperor, the following year.



## THE OTTOMAN AND SAFAVID EMPIRES 1500–1683



▼ The area east of the Euphrates was the subject of much dispute between the Ottomans and Safavids in the 16th and early 17th centuries, until a boundary between the two empires was finally agreed with the Peace of Zuhab in 1639. The Ottoman and Safavid states represented twin peaks of Islamic political and cultural achievement, and each handed down a powerful and complex legacy to the modern Islamic world. From the mid-15th century to 1683 the Ottoman Empire was also one of the most successful and militarily effective states of all time. Its sultan, whom Western contemporaries called "The Grand Signior", was regarded with immense respect throughout Christendom. Ottoman power was based on



gunnery, the maintenance of a navy and an effective system of military recruitment and training. Originally, the Ottoman Janissary regiments were maintained by the *devshirme* – the "gathering" of child slave recruits from the margins of the empire, who eventually were able to leave military service as free Muslims. However, by the 17th century local, Muslim-born recruits were beginning to dominate the army.

The Ottoman state displayed a high level of religious tolerance for the substantial proportion of the empire's subjects who were not Ottoman Turks or even Muslims. Members of minority communities became senior Ottoman commanders and administrators; indeed, the Orthodox Greek community was probably richer and more numerous than that of the ruling Ottoman Turks.

The Ottoman economy was based on an agricultural society which supported a system of military and religious fieldoms. A vital adjunct to this peasant world was provided by the empire's most notable and outward-looking communities – the Greeks, Armenians, Syrians and Sephardi Jews who dominated many of the empire's cities and towns.

Territorial expansion was intrinsic to Ottoman power (map 1). As late as the 17th century there was no sign that policy-makers in Constantinople believed that Ottoman territorial authority had reached saturation point or achieved natural frontiers. Yet this was, in effect, the case. The Ottoman threat to Italy faded and Vienna – the "Red Apple of the West" in Ottoman military folklore – remained a prize that eluded the sultans. The defeat of the last great Ottoman expedition to Vienna in 1683 marked the beginning of the empire's long decline.

#### THE SAFAVID STATE

The Safavids made their mark by nurturing the culture that defines modern Iran. The founder of the Safavid dynasty was Shah Ismail I (r. 1501–24), who re-established a central government amid the political chaos into which Persia had fallen in the aftermath of the age of Timur-leng. Ismail's partisans were the Qizilbash – red-capped Turcoman devotees of the Safawi religious brotherhood. The shah welded the Qizilbash into a political force by



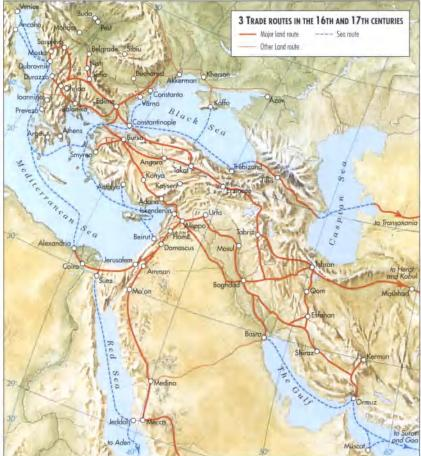
linking his and their ambitions to the establishment of "Twelver Shiism" as the religion of the Persian state. In the wider Islamic world, this nostalgie Shiite tradition was increasingly a marginal or sectarian faith, regarded by the Sunni majority as heretical. In Safavid Persia, Shiism became the defining national creed, providing the Safavids with an ideological focus. Unfortunately, it also exacerbated enmities between Persia and its Sunni Muslim neighbours and rivals, the Ottomans to the west and the Uzbek raiders from Transoxania (map 2).

Safavid shahs – most notably Abbas I (r. 1587–1629) – were deliberate propagandists of Shiite culture. They were patrons of representational art, usually in miniature, and undertook a magnificent building programme of religious architecture, palaces and public works. The greatest splendours survive in Abbas I's capital, Esfahan.

#### THE FORGING OF A FRONTIER

The Ottoman Turks inherited from their Byzantine predecessors a determination to keep the Black Sea dependent on Constantinople, free from control by Central Asian rulers. When Shah Ismail and his Qizilbash forces began to infiltrate eastern Anatolia from Tabriz in the early 16th century, they provoked a massive Ottoman military response. The armies of Sultan Selim the Grim were in the forefront of contemporary military capacity, and the Ottoman artillery gained a dramatic victory over the lightly-armed Persians at Chaldiran in 1514.

The Battle of Chaldiran appears to have shifted the centre of gravity of the Persian Empire to the east, but it was not a final encounter. It led to more than 120 years of intermittent Ottoman–Safavid conflict over land occupied by Azeris, Kurds and Mesopotamian Arabs (map 2). (By diverting Ottoman attention from the Balkans, this conflict relieved western Europe of some of the military pressure to which it had been exposed since the Ottoman elimination of the Byzantine Empire in 1453.) The standard pattern in this long conflict was one of an Ottoman offensive countered by Persian "scorched earth" and guerrilla tactics. Shah Abbas I was briefly able to set the Safavid forces on the offensive and reconstitute most of the empire




once ruled by his predecessor Ismail, but the eventual settlement, enshrined in the lasting Peace of Zuhab in 1639, favoured the Ottomans. The frontier had no logic in terms of language, ethnicity or culture. It divided rather than defined communities, splitting Sunni from Sunni and Shiite from Shiite, but it formed the basis for the frontier between the Ottoman and Persian empires and survived as the Iraq–Iran border. The Safavid Empire continued until the invasion of its lands by the Ghilzai Afghans in 1722 heralded the demise of the dynasty in 1736.

#### THE WORLD OF MERCHANTS AND CARAVANS

The Ottoman and Safavid states governed lands that had been in contact with a wider world since antiquity. The empires were crossed by commercial and pilgrimage routes and contained gateways by land and sea which linked the Mediterranean and Levantine worlds to the Indian subcontinent, Southeast Asia and China (map 3).

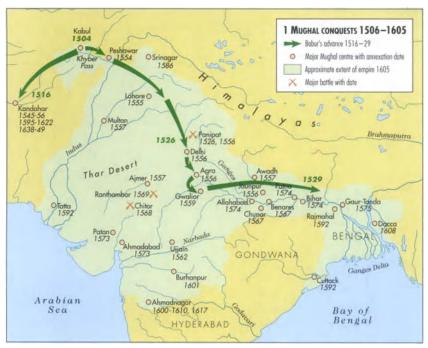
Many Ottoman and Safavid traders were also Muslim pilgrims undertaking journeys to Mecca. However, a good proportion of the traders and migrants from the Islamic empires were not Muslims but members of Christian and Jewish minority groups operating in partnership with Europeans, many of whom were based in Constantinople, Smyrna, Aleppo and Alexandria - the empire's "windows to the West". Safavid contacts with the Western world were tenuous and bedevilled by the difficulties of the Persian terrain, but during the 16th century European adventurers did make their way to Esfahan and back. At the same time, the powers of western Europe began to establish their own sea routes to the East (pages 118-19), thus threatening to wrest control of Eurasian trade from the Muslims. However, although in 1515 the Portuguese captured Ormuz, a Gulf market for horses and spices, they lost it again to the Safavids in 1622. Thereafter, the old trade in spices and silk - and a new trade in tea - continued to be serviced by caravan routes into the 18th century.

▲ The territory ruled by the Ottomans and Safavids was criss-crossed by land and sea routes used by merchants and pilgrims alike. Sea travel was risky but could be relatively straightforward on Mediterranean short hops or in regions governed by the alternating monsoon winds. Overland traffic was arduous and slow but continued to play an important role in trade with Asia until well into the 18th century.

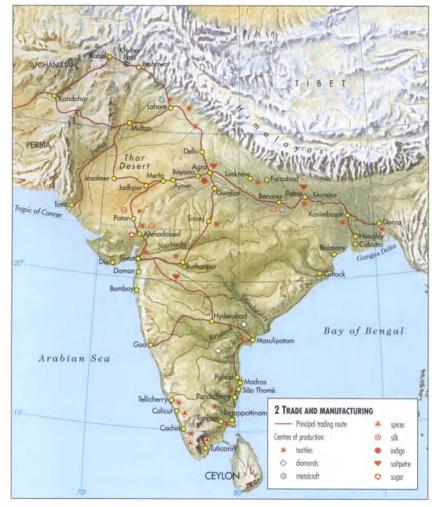


▲ The dome of the Madrasa-yi Madar-i Shah mosque is among the many splendours of Safavid architecture built in the 17th century in Esfahan, the capital of Abbas I.

# INDIA UNDER THE MUGHALS 1526–1765



▲ On the death of Babur in 1530 the Mughal Empire was little more than an area in northern India under military occupation. During the reign of Akbar, between 1556 and 1605, it was much expanded and became a centrally governed state. ▼ The artisan industries of India – especially those manufacturing cotton textiles – were at first stimulated by the arrival of the Europeans in the 16th century. As a result, India became the workshop of the world known to Europeans.



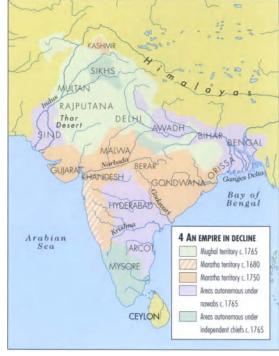
he Mughal Empire was founded in 1526 by Babur,

Sultan of Kabul. Babur was of Turkie origin and traced his ancestry back to Timur-leng (Tamerlane) and to Chinggis Khan, the Mongol Emperor of China. His advance from Kabul was at the expense of Afghan warlords who themselves had spread into the plains of India, conquering the Sultanate of Delhi and establishing the Lodi dynasty. Babur defeated Ibrahim Lodi at the Battle of Panipat in 1526 and then, until his death in 1530, progressively extended his sway across the Ganges Valley as far east as the borders of Bengal (map 1).

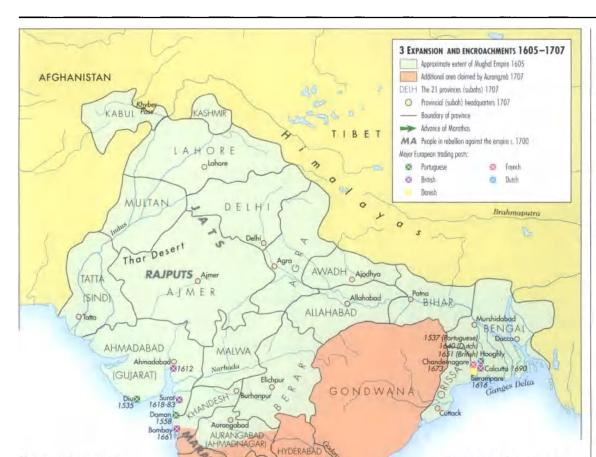
#### **CONSOLIDATION UNDER AKBAR**

Babur's successor, Humayan (r. 1530–56), faced a resurgence of Afghan power and, between 1540 and 1555, was driven into exile while the empire was ruled by Sher Shah and his sons. In 1555 Humayan retook Delhi to restore the Timurid monarchy, and when he died the following year the succession passed to his son Akbar (r. 1556–1605). Having driven the Mughals' enemies from Delhi, Akbar used his long reign both to expand the empire and, even more significantly, to consolidate and transform it, converting a rulership founded on warrior nomadism into one based on centralized government.

The state which Akbar constructed had a number of key features. At the top he built a "service" nobility of mansabdars who provided administration across the empire. Many mansabdars were immigrants from elsewhere in the Islamic world, whose loyalty was owed exclusively to the emperor himself. Beneath them, Akbar incorporated the Hindu Rajput chieftains who ruled over lower castes and commoners. These chieftains possessed local power bases which were notionally independent of Mughal authority, but their status and security were enhanced by membership of an imperial aristocracy. To facilitate their incorporation, Akbar - who was fascinated by all religions - also promoted a cultural style which crossed strict religious boundaries. Beneath the mansabdari-Rajput elite, the empire rested on the labour of millions of peasants and artisans from whom large revenues were extracted.



▲ Following the death of Aurangzeb in 1707 many regional states competed for power, and the roles which the Europeans were acquiring in trading and banking became increasingly significant. Frequently the regional states depended on European commercial agencies – such as the British East India Company – which, as a result, moved more directly into the political foreground during the 18th century.



< Aurangzeb attempted to establish Mughal power in southern India. However, in doing so he came up against foes — in particular, the Marathas - whom he could do little to contain The Marathas introduced new forms of warfare, based on guerrilla tactics, which defied Mughal armed might. Also, as chieftains risen from the peasantry - rather than imposed on top of it - Maratha leaders spurned the kinds of inducements which had made the Rajputs susceptible to imperial influence. From the 1680s Maratha armies broke through the Mughal cordon meant to contain them, and ravaged far and wide. The Europeans, who had established trading posts around the coast, were mere observers of events at this time.

#### INDUSTRY AND TRADE

Akbar's successors Jahangir (r. 1605-27) and Shah Jahan (r. 1627-58) continued these imperial structures - which Gee 1510 made Mughal rulership one of BIL the wonders of the time. Mughal splendour and power were comparable only to those of the Ottoman and Chinese empires 1683 (pages 138-39 and 142-43). They Calicut were based on the mobilization of great wealth through a system of cashtaxation, which itself was made possible by the high productivity and commercial development of the economy. India's fertile river valleys yielded substantial agricultural surpluses, which in turn supported extensive artisan industries (map 2). From at least the 10th century these industries had been drawn into trading networks stretching from Arabia to Indonesia.

At the end of the 15th century Asian trade had also begun to attract European interest (pages 118-19). First the Portuguese, then the Dutch, French and English, reached India by sea and developed trading links (map 3). They brought with them huge quantities of gold and silver taken from the Americas, further stimulating the Indian economy.

However, the European presence also spelled danger although its character did not become fully apparent until the 18th century. At that point, and most notably after the death of the Emperor Aurangzeb (r. 1658-1707), Mughal power went into precipitate decline (map 4). The empire was unable to respond to invasions from abroad or to rebellions at home. Even the mansabdari elite turned against it, as governors (or nawabs) declared themselves independent and sought to establish their own kingdoms. Although the emperorship retained a symbolic significance throughout the rest of the century (and was not formally abolished until 1857), the real substance of Mughal power was weakening even by 1730.

605 (Dutch 1611 (British Pulicat 1609 São Thomê Sc. 1520 Pondicherry 1699 1616 1560 omali 🖄 1639 (Dutch) CEYLON

1570 (Portug

Hve

THE EMPIRE'S COLLAPSE Many different explanations

have been put forward for the sudden collapse of so mighty and established an empire. Nearly all of these have rooted the problem in Aurangzeb's reign. He sought to expand Mughal power southwards, taking virtually the whole of the subcontinent under imperial rule. However, in doing so he became involved in protracted conflict against opponents whom he could neither defeat nor incorporate.

> Aurangzeb's long wars in the south proved extremely costly. They stretched the finances of the empire and promoted changes in its internal structures. He increased the weight of taxation. which fomented revolt in other provinces. Frustrated by the Hindu Marathas, he became increasingly intolerant in his religious practices threatening the Hindu-Muslim accord

which had marked Akbar's empire. To cope with the rising pressures, Aurangzeb also expanded the mansabdari elite in ways which reduced the representation of Muslim immigrants and thus increased that of local Indian powers. The empire which he bequeathed to his successors in 1707 was already deeply strained.

Yet there may have been other causes of Mughal decline, which point to the growing influence of a wider world. Rapid commercial expansion in the 17th century, when an ever-growing number of trading posts was established, both altered the political geography of India and changed the social balance between military and economic power. Commerce was based on overseas trade and most enriched the maritime provinces. It also strengthened the position of mercantile groups and the gentry classes. The Mughal Empire, founded by warrior descendants of the "Mongol Horde" and centred on cities in India's heartland, was singularly ill-equipped to manage such developments.



▲ The Mughals are renowned for their architectural achievements the most famous of which is the Taj Mahal, built between 1632 and 1648 by Shah Jahan. Painting also flourished, particularly during the reign of Jahangir, shown here looking at a portrait of Akbar, his father.

## EUROPEAN STATES 1500–1600

Maps of 16th-century Europe are often deceptive in that they appear to suggest that the western countries – France, Spain and England – and the eastern countries – Poland and Russia – were consolidated and centralized, while sandwiched between them many tiny entities were grouped together to form the Holy Roman Empire (map 1). In fact, all the European states were highly decentralized and regionalized in 1500. France (map 2) actually saw an increase in devolution during the 16th century as many provinces escaped central control in the French Wars of Religion (1562–98).

Spain consisted largely of a union of the kingdoms of Castile and Aragon, with Castile itself made up of a number of component kingdoms. In 1512 Ferdinand of Aragon added to this by annexing the kingdom of Navarre, though not the portion of it north of the Pyrenees. Stability in Spain rested on the willingness of the government (centred at Madrid from the 1560s) not to touch the immunities and privileges of these kingdoms, another of which was added to the Spanish Habsburg realm in 1580 when King Philip II of Spain also became King of Portugal.

Poland was divided up into counties and governorships dominated by the nobility, and was formally made up of two realms, the kingdom of Poland and the vast Grand Duchy of Lithuania. Agreements reached between 1569 and 1572 turned the kingdom into an elective monarchy in which the power of the king was limited by a *diet* made up of senators and delegates. The Russian Empire came into being as a multi-ethnic empire only after the coronation of Ivan IV in 1547. It was created through the conquest of the Tatar khanates of Kazan and Astrakhan in the 1550s and expansion across the Urals into Siberia from the 1580s (*pages 148–49*). Though often ruled brutally, it hardly consisted of a centralized realm and, indeed, for a decade of Ivan's reign (1564–74) it was deliberately divided by the tsar into a personal domain, in which his word was law, and the rest of the country, in which the *boyars* (nobles) ruled.

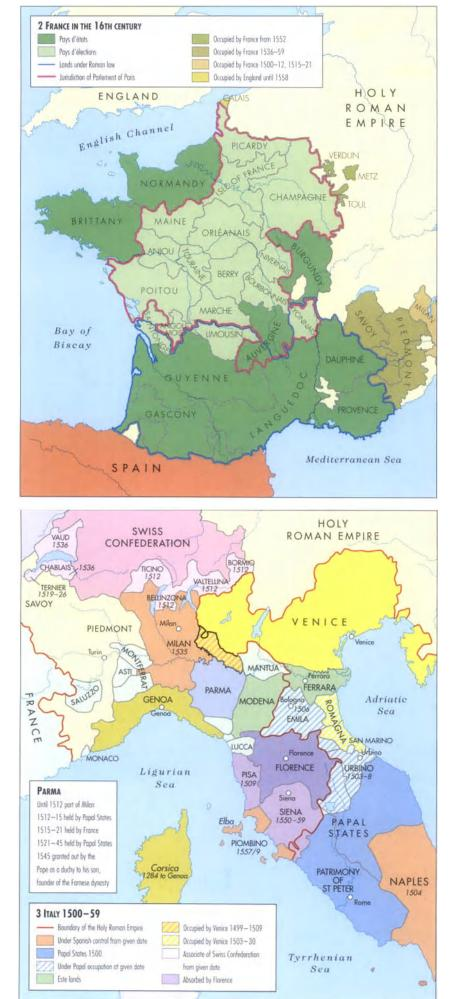
#### THE HOLY ROMAN EMPIRE

By the 16th century the jurisdiction of the Holy Roman Empire was, in reality, confined to the territory north of the Alps. The Italian section continued formally as part of the Empire, with its rulers nominally invested as Imperial Vassals, but as time went on this had less and less meaning. The Swiss Confederation gained exemption from imperial duties in 1499 and was formally released from imperial jurisdiction in 1648.

In 1500 and 1512 the rest of the Empire was organized in Imperial Circles for purposes of raising taxes and administering justice. The Netherlands was formed as the Burgundian Circle, the northern provinces of which were formally recognized as independent of the Empire in 1648. As a result of the Lutheran Reformation (*pages 154–55*), many of the ecclesiastical territories were secularized after 1520. The basic constitution of the Empire (the Golden



▼ Frontiers in Europe changed considerably between 1500 and 1560. In 1500 the border between France and the Holy Roman Empire, for example, was that defined by the Treaty of Verdun in 843, with the addition to France of Dauphiné in 1349 and Provence in 1481. The treaties of Madrid (1526) and Cambrai (1529) fundamentally modified the border in the north by transferring Flanders and Artois from France to the Empire.



#### France was composed of provinces, some of which were under centralized control (*pays d'élections*) while others raised local taxes through regional

assemblies (*pays d'états*). Law differed widely between regions, the main distinction being between the Roman-based law of the south and the customary law of the north.

Bull of 1356, which defined the princes who had the right to elect the Emperor), was modified by the Treaty of Augsburg of 1555 to accommodate these changes, granting princes and cities the right to be Lutheran and recognizing the secularization of church property up to 1552.

#### EUROPEAN DYNASTIES

Most European states were to some extent dynastic – they were regarded as a family inheritance. The collection of lands under the rule of the King of Spain in the second half of the century (Portugal, Castile, Navarre, Catalonia, Naples and Sicily) was the product of dynastic inheritance under the Habsburg Charles V, Holy Roman Emperor from 1519 to 1558 (pages 152–53). In the British Isles, King Henry VIII of England claimed the throne of Ireland in 1541, and in 1603 King James VI of Scotland inherited the English throne, thus uniting all three kingdoms under one monarch.

In central Europe at the beginning of the 16th century, one branch of the Jagiellon dynasty of Poland ruled over Poland-Lithuania while another ruled over Bohemia and Hungary. Hungary, one of the largest kingdoms of the late Middle Ages, was a union of Hungary itself (with power devolved to powerful regional magnates), Croatia and parts of Bosnia. After King Lajos II of Hungary was overwhelmed by the Ottomans at the Battle of Mohacs in 1526 (pages 142-43), much of his inheritance passed to the Habsburgs through his sister's marriage to Ferdinand I, the brother of Emperor Charles V.

From the 1540s the borderland between this eastern Habsburg territory and the Ottoman Empire was marked by a number of territories: Hungarian Transylvania (Erdely), Moldavia and Wallachia were ruled by local princes as tributaries of the sultan, whose direct rule extended to Buda and the central region of Hungary. In the north the Union of Kalmar of 1397, which had brought together Denmark, Norway and Sweden–Finland under the same monarch, was broken in 1523 with the secession of Sweden–Finland under Gustav I Vasa (pages 150–51).

#### **DYNASTIC WARS**

The ruling dynasties of Europe were all closely related to each other, though this did not prevent the fighting of wars. Often described as "Wars of Magnificence", these were pursued for glory and the vindication of dynastic title, and were considered more admirable than "common wars" fought for the annexation of territory or other forms of gain. An example of this occurred in Italy (map 3) where the House of France and the Spanish House of Aragon – whose rights were inherited by the Habsburg Charles V – both laid claim to Naples in the south and to Lombardy and the duchy of Milan in the north. In the latter, the richest part of Italy, the struggle was more than one of inheritance. Francis I of France gained control of Milan in 1500, lost it in 1512 and reconquered it in 1515, but Charles V had to oppose this if his power in Italy were not to crumble. War began in 1521 (the French evacuated Milan in 1522), and lasted intermittently in the peninsula until the Treaty of Cateau-Cambrésis in 1559. Signed by representatives of Henry II of France and Philip II of Spain, this treaty had the effect of liquidating French ambitions in Italy while maintaining French acquisitions in Lorraine – Metz, Toul and Verdun (map 2). This established a new international order which was to survive with modifications until the Treaty of Westphalia in 1648.

◄ In the period of intermittent war between France and the Habsburgs from 1521 to 1559, France occupied the territory of Savoy—Piedmont (1536–59) as a gateway across the Alps into Italy. Despite the disaster of the sack of Rome in 1527 by troops of Charles V, papal authority over Romagna was strengthened, with the Venetians agreeing to evacuate Ravenna in 1530. Parma was acquired from Milan by Pope Julius II in 1512 and granted out as a duchy by Pope Paul III to his son Pierluigi Farnese in 1545.

# THE EXPANSION OF RUSSIA 1462–1795

The expansion of Russian rule into Europe and Asia was a process of exploration and discovery comparable with the contemporaneous exploration of the oceanic world by western European peoples. It was, however, also the creation of a highly autocratic land empire. In the mid-15th century the Russian state of Muscovy was just one of many small principalities in northern Europe which paid tribute to the Tatars; by the end of the 18th century it was at the heart of an empire that stretched from the Baltie Sea to the Bering Strait.

► Grand Duke Ivan III extended his territory by annexing the neighbouring principalities of Novgorod in 1478, Tver in 1485 and Viatka in 1489. In 1494 he pushed westwards into Poland–Lithuania, accupying Viazma and the towns of the upper Oka basin. Ivan's son, Vasili III, continued with this policy of aggressive expansion, taking Smolensk, Chernigov, Pskov and Riazan.

▼ As part of the process of expansion, ostrogs (fortified trading posts) were established at strategic points. An ostrog was founded at Tomsk in 1604 and by 1607 Turuchansk on the Yenisei River had been reached. The river became the frontier of the empire in 1619, with another string of ostrogs being established along it.

**2 THE GROWTH OF** 

THE RUSSIAN EMPIRE

Russian territory 1462 Acquisitions 1462–1533



The process of expansion began after Muscovy had freed itself from Tatar domination in the 1450s. Grand Duke Ivan III (r. 1462–1505) and later his son, Vasili III (r. 1505–33) set about extending his territory by annexing neighbouring regions (map 1). Ivan IV became the next grand duke in 1533 at the age of three, and during his minority the boyars (nobles) vied with each other for control of the state. No further territorial expansion took place until after he was formally crowned as the first "tsar" (emperor) in 1547. However, in 1552 a successful campaign was launched against the Tatar stronghold of Kazan, and this was followed by the seizure of Astrakhan on the Caspian Sea in 1556. Russian territory now extended the entire length of the Volga, bisecting Tatar domains and dominating the peoples of the northern Caucasus and eastern Caspian.

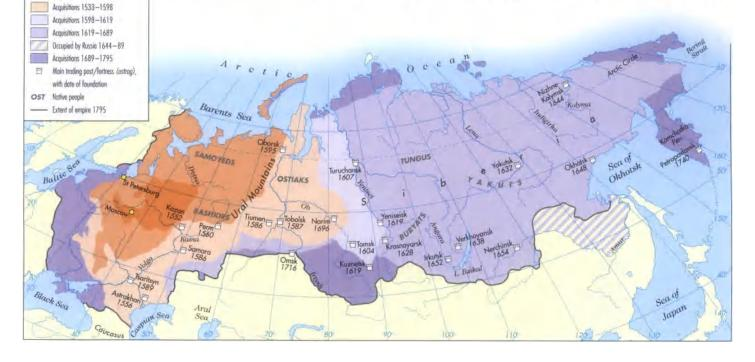
#### EXPANSION INTO ASIA

In the east the foundation in 1560 of a fortified post at Perm on the River Kama brought the Muscovites to within easy reach of the Urals, where trading in furs promised to be a great source of wealth. From 1578 the Stroganovs, a family of merchants who had been granted a vast tract of unexplored land by the tsar, took the lead in exploration and settlement beyond the Urals. Their allies in this process were the Cossacks, descendants of peasants who had fled from worsening economic conditions in Russia to become fighting guards of the frontier. The Khanate of Sibir was conquered in 1581, and the colonists founded ostrogs – fortified trading posts – along the Irtysh and Ob rivers, controlling the lower reaches of both by 1592 (map 2).

Expansion continued to be rapid in the 17th century. The Lena River was reached in 1632, the Indigirka in 1639 and the Kolyma in 1644. The explorer Dhezhnev reached the Bering Strait in 1648 and Khabarov got to the Amur River in 1649. The Khamchatka Peninsula was entered by Russian explorers in 1679. These territorial advances took place largely at the expense of the indigenous, often nomadic, peoples who were powerless in the face of Russian imperialism. Any resistance was effectively suppressed by punitive expeditions from the ostrogs.

#### RUSSIAN AMBITIONS IN THE WEST

In the west, Russian ambitions were more circumscribed. In 1558, in an attempt to take land around the Baltic, Ivan IV became embroiled in a devastating war of 25 years which ruined both Livonia and Estonia and left the Russian armies prostrate. By the end of his reign all Ivan's western conquests





had been lost. His death in 1584 unleashed a generation of instability culminating in the "Time of Troubles", a period of political and social upheaval and foreign occupation that was not settled until a national revolt led to the installation of a new dynasty, the Romanovs, in 1613.

At this time Russia's main western enemy was Poland, which took advantage of Russia's internal problems to take back Smolensk and Chernigov in 1618. Another threat was the growing power of Sweden (*pages 150–51*), which acquired Ingria and Carelia from Russia in 1617. Russia, however, was able to take advantage of the Swedish invasion of Poland in the 1650s to conclude a treaty with the Ukrainian Cossacks and detach them from Poland. Between 1667 and 1689 Russia also regained Smolensk and Chernigov from Poland.

#### PETER THE GREAT

By the beginning of Peter the Great's reign (1689–1725), Russia had tripled its territory in a century. In Siberia, consolidation was now the order of the day, but in the west, Russia faced the military power of Sweden under Charles XII. As a consequence, the Great Northern War broke out in 1700. Sweden was defeated by Russia in the Battle of Poltava in 1709 (*pages 150–51*), and the outcome, formalized in 1721, was the acquisition from Sweden of Estonia and Livonia, and the return to Russia of Ingria and Carelia. The coastal fortresses of Vyborg, Reval and Riga had fallen into Russian hands, and Peter had been able to found the new Baltic port of St Petersburg in 1703 (map 3).

Acquiring a port on the Baltic was one element of Peter's ambitious plans to overhaul the state and "Europeanize" Russia. So, too, was the construction of a navy and the acquisition of a port on the Black Sea. He achieved the latter when he captured Azov in 1696, but he lost it again in 1711 during the Great Northern War. It was not regained until the reign of Anna in 1739. Thereafter, the conquest of the land surrounding the Sea of Azov (Kuban, Crimea and Taurida) had to wait until the 1780s, during the reign of Catherine II (1762–96).

#### WESTERNIZATION AND THE ECONOMY

In order to compete with other western powers, Russia needed to industrialize. A few ironworks had been set up by foreigners in the 1630s in the Tula and Moscow regions, but Russia remained an overwhelmingly peasant society and lagged far behind western Europe. Peter the Great operated an essentially mercantilist policy, patronizing certain commercial interests in order to encourage export trade. As a result there was rapid growth of both mining and the armaments industry (map 3), but this "forced industrialization", impressive as it seemed at the time, had little impact on the living standards of the peasants.

▲ During the reign of Peter the Great the number of industrial plants increased from about 20 to around 200. Many of these produced armaments, while others were mining and metallurgical plants in the Urals. However, conditions for the vast majority of Russian people – oppressed by both landlords and the state – continued to deteriorate, leading to massive peasant rebellions which periodically convulsed Russia in the 17th and 18th centuries.

### SWEDEN, POLAND AND THE BALTIC 1500-1795



▲ Under King Gustav II Adolf (r. 1611-32), Sweden became a major power in the Baltic region. As well as modernizing the army, Gustav introduced a number of constitutional, legal and educational reforms before being killed in battle during the Thirty Years War.

t the beginning of the 16th century the Baltic region was still dominated by power blocks which had been In place for over a hundred years. In Scandinavia the Union of Kalmar, dating from 1397, joined together Denmark, Norway and Sweden-Finland in a loosely governed monarchy centred at Copenhagen. All round the southern Baltic the alliance of free Hanseatic cities, such as Danzig and Lübeck, controlled trade. In the east, the Order of the Teutonic Knights still ruled over a region that included East Prussia, Estonia, Livonia and Courland (map 1). The largest country was Poland-Lithuania, created in 1386 when the ruler of the vast Grand Duchy of Lithuania came to the Polish throne.

The Baltic, however, stood on the verge of great changes. Economically, it was already in the process of becoming a major supplier of raw materials to the increasingly urban capitalist society of northwestern Europe. Poland was becoming a major supplier of grain, while furs and hemp from Novgorod and Muscovy, and timber and ores from Sweden, were already major elements in European trade and production. Consequently control of the ports, tolls and waterways to western Europe was an increasingly important factor in the politics of the Baltic region.

#### A NEW ORDER IN THE BALTIC

In 1521 a Swedish nobleman, Gustav Vasa, led a successful revolution in Stockholm against the Danish king, thus ending the Kalmar Union. Gustav Vasa became king in 1523, beginning a new period of Swedish independence and nationhood. The civil wars which followed in Denmark and Sweden re-established the power of the aristocracy and limited that of the monarchy.

In the 1520s the Reformation (pages 154-55) hastened the disintegration of the lands of the Teutonic Order, while in Estonia, Livonia and Courland the Order became

major determinant of Swedish policy - though Denmark, the most powerful state in the region, opposed Swedish pretensions. In 1582 a treaty between Poland and Russia left most of Livonia in Polish hands, and in 1595 Sweden made good its hold on Estonia by signing the Treaty of Teusino with Russia.

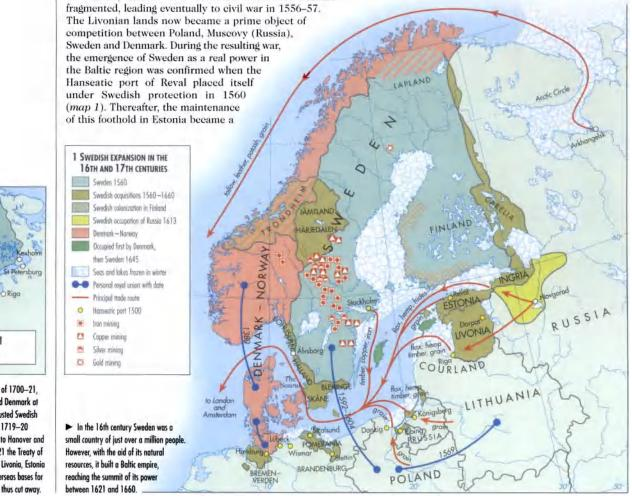
At the beginning of the 17th century Denmark was still the leading Baltic power, with control of the Sound the only deep-water access to the Baltic. As a result of a war with Sweden in 1611-13, it succeeded in expelling the Swedes from their only port on the North Sea (Älvsborg) and gaining trading access to Livonia. However, military intervention in northern Germany in 1625-29 was a disastrous failure and a severe blow to Danish power.

#### THE RISE AND DECLINE OF SWEDEN

From 1603 Poland and Sweden fought for control of the great Baltic trading centres such as Riga, Dorpat and Reval. King Gustav II Adolf (r.1611-32) of Sweden succeeded in capturing Riga in 1621 and the whole of Livonia by 1625, and the following year he occupied most of the ports along the Prussian coast. The war was only ended by the Truce of Altmark in 1629, allowing Sweden to continue to milk the revenues of the Prussian ports.

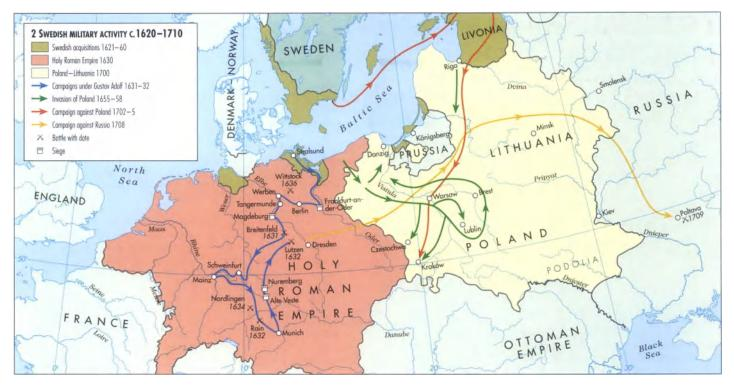
By 1630 Sweden was a force to be reckoned with in European politics. Having modernized his armies, King Gustav II Adolf went to war in Germany to counter the threat to Sweden's security posed by the Habsburgs (pages 152-53). With his epic march through Germany in 1630-32, Sweden temporarily became the military arbiter of Europe and, despite setbacks in 1634-36, emerged in 1648 as one of the victors of the Thirty Years War (map 2).

Sweden's growing ascendancy over Denmark was recognized in 1645 by the Treaty of Brömsebro, which gave



**3 SWEDEN IN 1721** Swedish territory

▲ The Great Northern War of 1700-21, involving Sweden, Russia and Denmark at different times, finally exhausted Swedish military strength. Treaties in 1719-20 handed Bremen and Verden to Hanover and Stettin to Prussia, and in 1721 the Treaty of Nystadt conceded the loss of Livonia, Estonia and Ingria to Russia. The overseas bases for Sweden's Baltic empire were thus cut away.



Sweden Jämtland and Härjedalen as well as a 20-year lease on Halland and freedom of passage through the Sound. Denmark also conceded Bremen and Verden, confirmed in the Treaty of Westphalia (1648) which also transferred western Pomerania to Sweden. These treaties, however, did not entirely settle the issue of predominance. Sweden still needed to assure its control of the Prussian ports, and in 1655 King Charles X mounted an invasion of Poland that led to its virtual collapse. He then moved against the Danes and in 1658 forced them to abandon their provinces on the Swedish mainland – Bohuslän, Halland, Skåne and Blekinge – as well as Trondheim in Norway (returned in 1660).

The year 1660 marks in some ways the summit of Swedish imperial power based on a military system, both at land and sea, that made Sweden the envy of Europe. There were, however, a number of factors that threatened to weaken Sweden. The population was only a little over a million, and the constitution was liable to sudden fluctuations between limited and absolute monarchy. The possessions in northerm Germany were extremely vulnerable and often lost during wars, only to be retained by diplomatic manoeuvres. The culmination of this was the Great Northern War of 1700–21 and the Battle of Poltava in 1709 between Charles XII and Peter I of Russia (map 2). The Treaty of Nystadt in 1721 marked the end of Sweden's hegemony over the Baltic, with the loss of Livonia and Estonia to Russia as well as part of western Pomerania to Prussia (map 3).

#### THE DISINTEGRATION OF POLAND

To the south, Swedish military adventurism was a key factor, along with Russian ambitions (*pages 148–49*), in the disintegration of the Polish state (*map 4*). Poland never recovered from the Swedish occupation of 1655–58, and in 1667 it lost the eastern Ukraine and Smolensk to Russia. Thereafter, Poland became increasingly a plaything of surrounding powers. It was a major theatre of the Great Northern War of 1700–21, and by 1717 Peter the Great of Russia had turned it into a Russian protectorate. When a faction of the Polish nobility began to challenge this from the 1760s, the protectorate ceased to serve a useful purpose and Poland was divided up between Russia, Prussia and Austria in a series of partitions from 1772 to 1795 (*map 5*).

▲ Swedish military power was based on a national standing army established after 1544 by Gustav I. This was supplemented by mercenaries when a larger force was needed for foreign conquest. In the early 17th century the army was further reformed by Gustav II Adolf, paving the way for Swedish success in the Thirty Years War (1618—48) and beyond.

✓ After a brief period as a Russian protectorate, Poland was carved up in the course of three partitions in 1773, 1793 and 1795 between Russia. Austria and Prussia.



## THE HABSBURG EMPIRE 1490–1700

In 1490 the Habsburg dynasty was just one of a number of ancient dynasties – among them the Valois of France, the Trastamaras of Castile and Aragon and the Jagiellons of Poland, Bohemia and Hungary – that were in the process of creating major princely states. Remarkably, by the 1520s the Habsburgs had accumulated under Emperor Charles V the largest conglomeration of territories and rights since the age of Charlemagne in the 9th century (map 1). The military and diplomatic system needed to rule and defend them in the emperor's name was formidable by the standards of the age. Yet in some ways it is a misnomer to talk about a Habsburg "empire" at this time, for Charles ruled his many territories largely through rights of inheritance and they all maintained their separate constitutions.

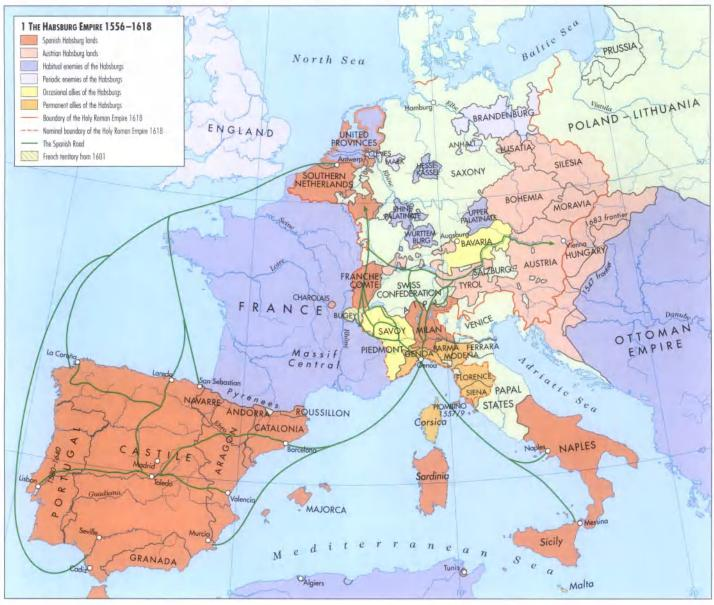
#### THE EXTENT OF HABSBURG TERRITORIES

Charles was the grandson of Maximilian I of the House of Habsburg, which had ruled over domains centred on Austria since the 13th century. Holy Roman Emperor from 1493 to 1519, Maximilian gained control, through marriage, of what was left of the territories of the extremely wealthy Valois dukes of Burgundy. In 1506 Charles inherited these territories from his father, Philip the Handsome, and in the course of his reign he made a number of additions (*map 2*). In 1516 he inherited through his mother, Juana, daughter of Isabella of Castile (d.1504) and Ferdinand of Aragon, Spanish territories

that included Majorea, Sicily and Naples. Milan was added to his territories in Italy through conquest in 1522. An alliance was formed with the Genoese Republic in 1528; the defeat of French expeditions to Milan and Naples (1528–29) and the overthrow of the French-backed Florentine Republic in 1530 sealed Habsburg predominance in Italy. Thereafter, French challenges – the occupation of Piedmont in 1536–59 and invasions in 1544 and 1556–57 – proved transitory.

In 1519 Charles was elected Holy Roman Emperor, a role which brought formal prestige as the first prince of Christendom but little more. The King of France, in any case, regarded himself as the equivalent of the emperor in his own kingdom and recognized no superior. Charles ruled more directly as Archduke of the Netherlands and of Austria. Control of the eastern Habsburg lands centred on Vienna was devolved to his brother Ferdinand, who was elected heir to the imperial throne in 1531. Charles's hopes of maintaining his prerogatives as emperor were undermined by the determination of several German princes to defy him over the ban placed on Martin Luther, who had provoked the first serious challenge to the Catholic Church at the Imperial Diet at Worms in 1521 (pages 154–55).

In both the Mediterranean and central Europe Charles directly confronted the power of the Ottoman Empire. The Ottomans had occupied Rhodes in 1522 and went on to defeat the Hungarian army in 1526. The Austrian territories



▼ The Habsburg Emperor Charles V presided over a vast collection of territories and faced formidable enemies - Valois France, the Ottoman Empire and various alliances of German princes. In 1556, after Charles's abdication, the empire was divided in two, with Ferdinand I ruling the Austrian domains and Philip II inheriting his father's Spanish lands. were therefore in the front line, and Vienna withstood a major siege in 1529 and a threat of one in 1532. The Ottoman threat was only held at bay by the combined dynastic and imperial power of the Habsburgs. In the western Mediterranean Charles sought, through the conquest of Tunis in 1535 and the disastrous expedition against Algiers in 1541, to build on the footholds already acquired in coastal North Africa.

#### DIVISION OF THE EMPIRE

Charles reached the height of his power at the Battle of Mühlberg in 1547, when he managed to crush the forces of the Protestant rulers of Hesse and Saxony (pages 154–55). He then tried to reverse many of the religious and political developments in Germany since the 1520s, but his position quickly began to crumble. In 1552 the rebellion of the League of Princes in Germany allied to Henry II of France forced him to accept that the inheritance was too large to be ruled by one man and that, as a family and dynastic concern, it had to be shared. Consequently, on his abdication in 1556 the empire was divided between his son, Philip II, who inherited the Spanish possessions, and his brother, Ferdinand, who inherited the Austrian domains.

#### THE EMPIRE IN CENTRAL EUROPE

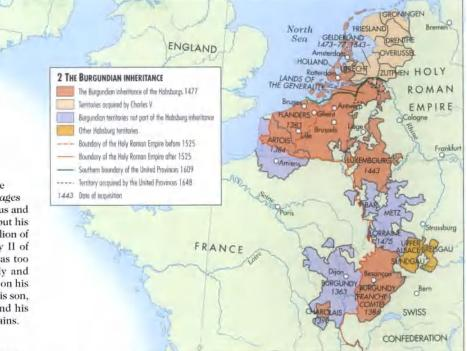
As Charles's deputy in Germany, Ferdinand I had consolidated the Habsburg family's position as central European dynasts. When King Louis II of Hungary was killed at Mohaes in 1526 (pages 142-3), Ferdinand was elected to the Bohemian and Hungarian thrones by the magnates, who saw him as the best guarantor of their safety against the Ottoman Turks. However, Ferdinand was opposed by one Hungarian magnate - Jan Zapolya of Transylvania, who was backed by the Turks - and all that he could salvage of Hungary were the territories of "Royal Hungary" (the west of modern Hungary and modern Slovakia). By the late 16th century these territories were elective monarchies, with large and powerful Protestant nobilities, whose independence Ferdinand II (King of Bohemia from 1617 and of Hungary from 1618, and Holy Roman Emperor 1619-37) became determined to crush, while at the same time reversing the decline in imperial power within Germany.

As a result of the Thirty Years War (1618–48) the Habsburg territories in central Europe were welded into a much more coherent dynastic empire, though the opposition of the princes of the Empire had undermined ambitions in Germany by 1635. With the weakening of the Ottoman Turks in the 17th century, the dynasty was able to begin the piecemeal reconquest of Hungary (map 3). Largely complete by the end of the century, this established the Habsburgs as the major dynastic power of central Europe.

#### THE SPANISH EMPIRE

In the west the Spanish branch of the dynasty descended from Philip II (r. 1556–98) continued the trend which was clear from the middle of Charles V's reign: the development of a Spanish empire that was dependent on the wealth arising from the Castilian conquest of the New World and on the deployment of military power and diplomatic alliances in Europe. Power was transmitted along a series of military routes leading from Spain to the Low Countries known collectively as the "Spanish Road" (map 1), and was challenged in the late 16th century by rebels in the Low Countries and by England. Ultimately, Spain proved unable to maintain its control of the northern provinces of the Netherlands and agreed a temporary truce in 1609.

The axis of power between Madrid and Vienna remained vital to the Spanish system and was reinforced as the Habsburgs in central Europe came under pressure from rebellious nobles and Protestants. The axis was reaffirmed in 1615 and Spanish troops were deployed in central Europe and the Rhineland from 1619, while war was renewed with



the Dutch in 1621. The last phase of the Spanish military system in western Europe showed that it was remarkably resilient in the face of massive setbacks such as the rebellions in Portugal and Catalonia in 1640 and the defeats in the Low Countries by France at Lens in 1643 and Rocroi in 1648 (pages 158-59). Nevertheless, the Treaty of Westphalia in 1648 forced the recognition of the independence of the United Provinces, and the Peace of the Pyrenees with France in 1659 registered a serious shift in the balance of power towards France. For the rest of the 17th century, Spain and its dependencies were constantly on the defensive. They were certainly not in a position to aid the Austrian Habsburgs, who had to contend with the last great advance of the Ottomans (map 3). This reached its most western limit in 1683 but would continue to pose a threat well into the following century.



▲ The lands which Charles V inherited in 1506 consisted of most of the provinces of the Netherlands and the free county of Burgundy, but not the duchy of Burgundy, which had been confiscated by Louis XI of France in 1477. In the course of his reign Charles annexed Gelderland, Groningen, Friesland and the bishopric of Utrecht. His successor, Philip II, faced serious opposition from the nobility from 1562 and a full-scale revolt in Holland from 1572. This led to the formal repudiation of Philip in 1581 by what were to become the seven United Provinces of the Netherlands.

✓ During the 16th and 17th centuries the Austrian Habsburgs extended their territory across Hungary and along the Danube as far east as Transylvania. However, in 1682 the Ottomans claimed Hungary as a vassal state and sent an army of 200,000 men to advance an Vienna. The subsequent twomonth siege of the city in 1683 was only lifted when a Polish army attacked the Ottoman forces and sent them into retreat. The Habsburgs eventually regained Hungary from the Ottomans under the Treaty of Carlowitz in 1699.

### THE REFORMATION AND COUNTER-REFORMATION IN EUROPE 1517–1648

▼ Protestantism took a number of forms across Europe. In Germany and Scandinavia local secular rulers promoted the establishment of new churches, mostly along Lutheran lines. In the Netherlands, Calvinism became politically predominant during the later 16th century, while in England the Anglican Church under Elizabeth 1 was Calvinist with an episcopal government. Further east, Calvinism was adopted in Transylvania (in Hungary) – and in Poland so many nobles became Protestant that special provisions for their toleration had to be agreed in 1569–71. The Reformation is commonly associated with an outraged response to the corruption of the Church in the late 15th and early 16th centuries. In fact, the corruption of the Church had come under attack before. What was new at this time was the emergence of a powerful force of religious revivalism which swept across Europe and sought an increased role for the laity in religious life.

#### THE IMPACT OF LUTHERANISM

The Protestant Reformation is traditionally dated from 31 October 1517 when Martin Luther's *Ninety-Five Theses* against indulgences (documents sold by the Church which were widely thought to remit the punishments of purgatory) were posted on the door of the castle church at Wittenburg in Saxony. Luther's *Theses* provoked a hostile reaction from the upper hierarchy of the Church. Moreover, the circulation of printed copies of the *Theses* and other writings meant that they received the attention of a wider public than might otherwise have been the case. His attack on financial abuses within the Church, and his emphasis on the spiritual nature of Christianity and the teachings of the gospel, found support among a broad range of the laity.

Before 1517 reform of the Church had been seen as a legitimate objective; now Luther's call for "reformation" was regarded as a fundamental threat to both the Church and the Holy Roman Empire. Luther was excommunicated in 1521 after denying the primacy of the Pope, and later that year he was placed under an imperial ban.



A number of German princes broke with Rome and adopted Lutheranism, gaining stronger political control over the Church in their own territories as a result. This was met with fierce opposition from Charles V at the Augsburg Reichstag in 1530, and in response a League of Protestant estates – including Hesse, Saxony, Wurttemberg, the Palatinate and several imperial cities – was formed at Schmalkalden, thus splitting the Empire into two warring camps. It was not until 1555 that Charles V was finally forced to concede the Peace of Augsburg, granting full rights to the secular estates of the Empire to adopt Lutheran reform.

#### **RADICAL REFORMATION**

The reform movement spread rapidly (map 1) but for many it was the ideas of local reformers that mattered most. By the end of the 1520s a split between the Lutheran Reformation and the radical (or Reformed) churches was clear. Thomas Müntzer encouraged a more radical view that was to culminate in the "Kingdom of Zion" of the Anabaptists at Münster, while in Zürich Huldreich Zwingli led a reformation which differed from Lutheranism over, among other things, the sacrament of Communion.

Protestantism in Switzerland received a blow with the death of Zwingli in battle in 1531, but it was ultimately revived by Calvin, a humanist and lawyer born in northern France. Calvin, who controlled the Genevan church by 1541 (*map 2*), gave the French-speaking world a coherent and incisive doctrine as well as an effective organization. He proved to be the most significant influence on the emergence of the Reformation in France from the 1540s onwards, when he sent out a network of preachers to the main French cities. By 1557 an underground church was in existence and in 1559 it declared itself openly.

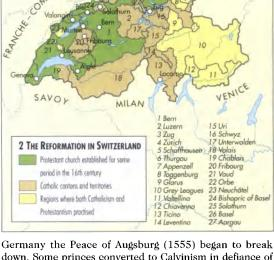
#### THE COUNTER REFORMATION

In Spain and Italy, where Spanish power posed a significant block to Protestantism, the internal reform of the Catholic Church was pushed forward by the foundation of many new religious orders devoted to charitable and evangelical work in the lay world, as well as by the militant Society of Jesus (Jesuits) founded by Ignatius Loyola in 1534.

Within the Catholic Church as whole, the establishment of the means to resist Protestantism was a priority. The three sessions of the General Council of Trent held between 1545 and 1563 restated theological doctrine in a way which precluded reunion with Protestants, and a series of decrees aimed at reforming the clergy and church organization was issued. Although the pronouncements of the Council of Trent were not immediately translated into action, the Council signalled that the Catholic Church was to become an evangelical movement, seeking to win converts both among heretics in Europe and the "pagans" of the overseas world. Crucial in this process was the growing identification between the Catholic Church and absolute monarchs, who had the power, through patronage, to win back disaffected nobles to the Roman Catholic faith.

In France, although the Jesuits were at first not allowed to preach, a resurgence of Catholic piety and fundamentalism eventually put a limit to any further expansion of Protestantism. When Catherine de Medici (the Queen Mother) ordered the liquidation of the Protestant leadership on the eve of St Bartholomew's Day 1572, mass fanaticism led to the massacre of 10-12,000 Protestants throughout the country (map 3). The ensuing factional chaos enabled Protestants to extract from the French crown a lasting guarantee of religious toleration in the Edict of Nantes (1598), but this in effect confirmed their minority status. When their guaranteed strongholds (places de sureté) were removed by the Crown in the 1620s, they were reduced to a position of sufferance. In 1685 the Edict was revoked and around 200,000 Protestants (Huguenots) were forced to convert to Catholicism or flee the country.

In the Netherlands a Calvinist minority seized power in Holland and Zeeland in 1572 but had to fight a bitter and prolonged war with Spain which was to last until 1648. In



MONTBELIARD

Germany the Peace of Augsburg (1555) began to break down. Some princes converted to Calvinism in defiance of the Peace, and the spread of Catholic evangelism (and Protestant fears of Catholic acts of revenge) created enormous tension in the Holy Roman Empire, culminating in the start of the Thirty Years War in 1618 (pages 158–59).

By the end of the war in 1648, when the Treaty of Westphalia recognized a new order in Europe, Roman Catholicism had been re-established in France, Poland, Hungary and Bohemia. However, there was no return to religious war and, to some extent, religious pluralism was reluctantly accepted between, if not within, states. ✓ Switzerland was a major powerhouse of the Protestant Reformation but was intensely divided. The inner "forest" cantons were hostile to Zwingli and feared the power of Zürich where he was based. After his death in 1531 Bern took up the military leadership of Protestantism, giving its protection to Geneva which, although not technically part of the Swiss Confederation, was to become the centre of Swiss Protestant doctrine.

AUSTRIA

▼ French Protestantism was overwhelmingly urban. Crucial to its survival, however, was the support of a very large minority of the nobility. Its greatest concentration was eventually in a "crescent" stretching from Dauphiné in the east to Poitou in the west. This was largely a result of the course of the French Wars of Religion (1562–98) which rendered life precarious for Protestants north of the Loire, especially after the \$t Bartholomew 's Day Massacre in August 1572.



### **REVOLUTION AND STABILITY IN EUROPE** 1600-1785





▲ The trial and execution of Charles I of England, Scotland and Ireland (top) in January 1649 was followed by the abolition of the monarchy and the declaration of a republic. Oliver Cromwell (bottom) came to prominence as a military leader during the Civil War of 1642-48 between supporters of the king and of Parliament. When parliamentary government failed in 1653 he became Lord Protector and proceeded to rule England until his death in 1658.

It has been suggested that a general crisis in the 17th century, in which wars and revolts broke out across Europe, reflected global factors - in particular, a deterioration in climate that led to famine, mass migrations and a halt in population growth. It is in fact the case that there were plaque epidemics in Europe and China in the 1640s as well as parallel political upheavals.

**1 WARS AND REVOLTS IN EUROPE** 1618-1680 Areas affected by WOL popular revolt political revolt Centre of popular revolt Centre of political revolt 0

n the 17th century the major states of Europe were embroiled in the long conflict in central Europe known as the Thirty Years War (pages 158-59), which combined dynastic and strategic conflict with religious struggles, the latter breaking out both within and between states. The growth of armies and of military technology in this period (pages 158-59) could only be achieved through an increase in taxation that was so large as to challenge the basis on which states had been governed since the late 15th century.

#### REBELLION AND CIVIL WAR

When Spain intervened in Germany on behalf of the Austrian Habsburg emperor in 1619, and then renewed its conflict with the Dutch in 1621, it became committed to massive military expenditure which devastated its finances. In Castile, which had undergone a loss of population since the 1590s, the monarchy found the burden increasingly difficult to bear. Unable to solve the problem by concluding peace, the government restructured the tax system so that the hitherto privileged regions of Portugal, Aragon, Catalonia and Naples bore a greater share of the tax burden. This caused a national uprising in Portugal in 1640, followed by rebellions in Catalonia (1640-53) and in Naples (1647-8) (map 1). All this nearly brought down the Spanish state.

In France - governed by Cardinal Richelieu from 1624 the steadily increasing tax burden was accompanied by an increase in royal tax officialdom at the expense of the local machinery of voting taxes through representative assemblies. In addition to the massive increases in direct taxes from 1635 (when France formally entered the war against Spain and the Habsburgs) and the spread of a whole range of indirect revenues such as those on salt (the gabelle), the direct costs of billeting and supplying the army were borne by the civil population with increasing reluctance. From around 1630 numerous local revolts broke out, often supported by regional notables resentful at the infringements of their privileges by the Crown. In 1636-37 the Crown was faced by a large-scale rebellion in the southwest which brought together under the name of Croquants many peasant communities outraged by army taxes. In lower Normandy in 1639 the Nu-Pieds rebelled against the extension of the full salt tax regime to that area.

Cardinal Mazarin succeeded Richelieu as Chief Minister in 1643 and continued the same policies of high taxes and prolonged war against Spain, even after the Treaty of Westphalia in 1648. By then the Crown from within the royal

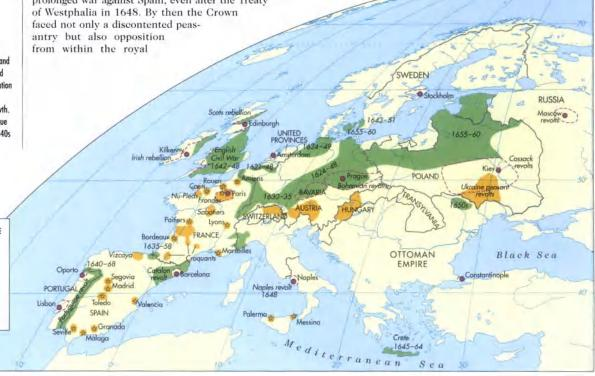
bureaucracy over the suspension of salaries, and a nobility unhappy with the exercise of power by the Chief Minister. The result was a confused period of civil war known as the Frondes, which paralysed French policy until 1653.

#### CRISIS ACROSS EUROPE

In Britain the attempts of Charles I to impose his religious policies on the Scots exposed the weakness at the core of the Stuart monarchy. Charles attempted to govern and raise revenues without Parliament throughout the 1630s, but he was confronted by a tax-payers' revolt and by the fact that he could not raise an army without some form of parliamentary grant. The summoning of Parliament in 1640 triggered a sequence of events that imposed shackles on the king's powers and then provoked him to try a military solution. The resulting civil war (1642-48) led to the king's execution and the proclamation of a republic in 1649. Opposition in Ireland and Scotland was crushed in 1649-50 by the New Model Army under Oliver Cromwell. In 1653 the republic was replaced by a military dictatorship, with Cromwell as "Lord Protector"

During the same period, in the United Provinces of the Netherlands (formed in 1579 after the Protestant Prince William I of Orange led a revolt against Spanish Catholic rule), an attempt to impose quasi-royal rule under William II of Orange collapsed and the Orangist Party was purged from positions of power by the oligarchic States Party. There were also struggles for power in Sweden, and in the 1620s and 1630s large-scale peasant revolts broke out in the Alpine territories of the Austrian Habsburgs. Further east, Cossack rebellions flared up in the Polish Commonwealth in the 1640s and 1650s and in Russia in the 1670s

Not surprisingly, some contemporaries saw a pattern in all this. The English preacher Jeremiah Whittaker declared in 1643 that "these are days of shaking and this shaking is universal". Some modern historians have discerned a systematic "general crisis" in which the political upheavals of the mid-17th century were a symptom of profound economic transformation. In contrast, the trend throughout Europe after 1660 was towards political stability.



#### THE ESTABLISHMENT OF STABILITY

Peasant revolts continued in France until the 1670s. However, despite the continuation of severe economic problems and the massive growth of armed forces to enable the annexation of territory (map 2), these revolts did not seriously threaten the state. After Mazarin's death in 1661 Louis XIV assumed personal rule, which deflected the discontent of the nobility and assuaged the conflicts between government, officialdom and the courts. Thereafter he ruled as absolute monarch with the aid of a centralized bureaucratic government – a pattern which was to continue until 1789. Without any significant opposition, Louis was able to impose religious uniformity in 1685.

The doctrine of "absolute power", though not new, became the keynote for many rulers eager to imitate the splendours of Louis' court at Versailles. In east-central Europe the Hohenzollerns – rulers of Brandenburg and Prussia – gradually increased their power after the Elector Frederick William I came to an agreement with the nobility, under which his military powers were extended in return for the reinforcement of their controls over their tenantry. By the middle of the 18th century the power of the Prussian state ( $map \ 3$ ) equalled that of the Habsburgs in Vienna, who were themselves building an empire in the Danubian region ( $pages \ 152-53$ ).

#### CONCERT OF EUROPE

Elsewhere in Europe the defeat of the monarchy led to the emergence of oligarchic parliamentary systems - Britain from 1689, the United Provinces from 1702, Sweden from 1721. In Spain, the regime of the Bourbon dynasty, confirmed by the Treaty of Utrecht of 1713, imposed a centralized government on the French model. Thus, although major wars continued to be endemic and commercial rivalry both in Europe and overseas was fierce, governments were far more securely anchored than in the earlier 17th century. Religious uniformity, while still formally insisted on, was in practice no longer so vital. A Europe in which one or other dynastic state (Spain in the 16th century, France in the 17th century) threatened to dominate the rest had been replaced by a "concert of Europe" of roughly balanced powers that was to last until the revolutionary period in the 1790s.



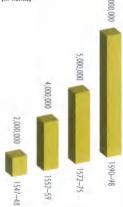
✓ From the 1660s Louis XIV built on acquisitions made under Cardinal Richelieu to expand French territory at the expense of the Holy Roman Empire. The high point of his achievements came in 1684 when his acquisition of Luxembourg during a war with Spain and the Empire was confirmed by the Treaty of Regensburg. From 1685 the threat he posed to other powers led to a series of alliances being formed against him. Eventually, the Treaty of Utrecht (1713) placed limits on French expansion.

▼ The duchy of Prussia, founded in 1525 out of the remaining lands of the Teutonic Knights, passed to the Hohenzollern electors of Brandenburg in 1618. Under Elector Frederick William I (1640–88), Brandenburg–Prussia did well out of the Peace of Westphalia in 1648 and the Northern War (1655–60) to extend its territories. His successors continued the process of expansion until Frederick the Great (1740–86) put the seal on the emergence of Prussia as a great power by his successful annexation of Silesia in the War of the Austrian Succession (1740–48).



## THE DEVELOPMENT OF WARFARE IN EUROPE 1450–1750

THE RISING COST OF WAGING WAR IN THE 16TH CENTURY Average annual Spanish expenditure (in florins)



▲ By the late 16th century the military expenditure of the Spanish monarchy had placed a severe burden on Castile. Philip II's armies were periodically left without pay, resulting in nine major mutinies in the army of Flanders between 1570 and 1607. Between the 15th and 18th centuries European warfare was massively transformed in scale and complexity, and this had a powerful impact on both state and society. It has been argued that the transformation amounted to a "military revolution" led by the Swedes and the Dutch in the decades around 1600. However, this view underestimates the role of France and Spain, and the process of military change is now seen as one that was evolutionary rather than revolutionary.

#### ARMIES AND THE STATE

The driving force behind military change was the development of a highly competitive state structure, both regionally (as in 15th-century Italy) and across Europe. Countries which had not invested in major military reorganization by the 17th century - such as Poland - were seriously disadvantaged, but in those countries where military expenditure was high the impact was felt at all levels of society. Governments needed to be able to mobilize resources for war on a large scale, and this led to many western European states becoming "machines built for the battlefield", their essential purpose being to raise, provision and deploy armies in the pursuit of their ruler's strategic objectives. In going to war, European rulers in the 16th and 17th centuries were primarily concerned with safeguarding the interests of their dynasties, as in the case of the Italian and Habsburg-Valois Wars in the 1520s to 1550s (pages 146-47, 152-53), although at times religious and commercial

concerns also played a role. In addition there were several civil wars involving a degree of ideological or religious dispute, such as the French Wars of Religion (1562–98) and the English Civil War (1642–48).

#### ARTILLERY AND SIEGE WARFARE

Changes in warfare were made possible by a number of erucial technical innovations. First, the growing sophistication of artillery in the 15th century altered the terms of war in favour of attack. In mid-15th-century France, more effective, smaller-calibre bronze cannons replaced the existing, unreliable wrought-iron version. One of the most widely noted features of Charles VIII's invasion of Italy in 1494 was his deployment of the formidable French royal artillery. Bronze, however, was expensive, and the next important development was the manufacture of reliable east-iron guns in England during the 1540s. Cast-iron guns were three or four times cheaper than their bronze equivalents, and the traditional cannon foundries of Europe were unable to compete until the next century.

The earliest cannons were huge and unwieldy, best suited for sieges. The major powers – Italy, France and Spain – therefore embarked on highly expensive programmes of refortification to render fortresses and eities impregnable to artillery bombardment. By the late 16th century, high and relatively thin walls and towers had given way to earthwork constructions consisting of ditches and ramparts which were to dominate the landscape of many

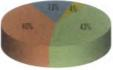




complex of wars which combined dynastic and strategic conflict with religious struggles, the latter breaking out both within and between states. Germany became a battleground in which all the military powers developed and tested their strength; the armies frequently plundered towns, villages and farms for supplies, adding to the devastation. Each phase of the war saw a widening area of operations. The Holy Roman Emperor's power was at its height in 1629 but thereafter began to collapse. Foreign intervention prolonged the war from 1635 to 1648.

#### THE COMPOSITION OF ARMIES

Spanish Army of Flanders 1575



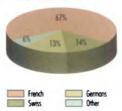
#### ders 1640



French Royal Army 1552



French Royal Army 1562-69



A During the 16th century foreign mercenaries frequently outnumbered national subjects in the armies of the kings of France and Spain. Gradually the Italians, who had been the great soldiers of fortune in the 15th century, were supplanted first by the Swiss and then by Germans from the Rhineland and Westphalia. English mercenaries served in the Netherlands in the later 16th century, and Scots were particularly active in Germany during the Thirty Years War.

European cities until they were dismantled in the 19th century. This rendered warfare much more static, with campaigns centring on great siege operations; some of the major battles of the period - Pavia (1525), St-Quentin (1557), Nördlingen (1634), Rocroi (1643) and Vienna (1683) were linked to such sieges  $(map \ 1)$ . As a consequence of these developments in siege warfare, wars of rapid movement of the kind embarked upon by the English in 14th-century France became unthinkable.

#### CHANGES ON THE BATTLEFIELD

Artillery had its place on the battlefield, but because of difficulties in using it tactically, it was slow to gain dominance. A further agent for change was the application of a diversity of armaments, formations and tactics: heavily armed cavalry gradually gave way to massed ranks of pikemen and, from the early 16th century onwards, archers began to be replaced by infantry armed with handguns. At Ravenna (1512), Marignano (1515) and Bicocca (1522), field artillery and handguns inflicted severe casualties on pike squares. To combat this, large mixed infantry formations were used, armed partly with pikes and partly with muskets.

Despite these developments, the heavy cavalry did not disappear; in fact cavalry in general was overhauled to make

use of firearms, most notably among the German reiters. Commanders now sought to organize infantry and cavalry more effectively. However, it was still difficult to manoeuvre large groups of men on the battlefield, especially since the main battles consisted of vast squares of infantrymen. The necessity of increasing the rate of fire of handguns led to the development by the Dutch armies in the 1590s of "volley fire", in which the infantry was laid out in long lines, firing rank after rank. The development of the "countermarch" a combination of volley fire, advancing ranks and cavalry charging with their swords drawn - gave the Swedish king Gustav Adolf's armies the crucial edge in the 1630s, for example in the Battle of Breitenfeld in 1631 (map 2).

All these changes meant that battles took place over larger areas and involved greater numbers of soldiers. In 1525, at Pavia, the French king's army of 28,000 men was defeated by a Habsburg army of 20,000; at Breitenfeld Gustav Adolf had 41,000 against 31,000 Habsburg troops; in 1709, at Malplaquet, a French army of 76,000 faced an Allied army of 105,000. While the maximum number sustainable for a whole campaign in the mid-16th century seems to have been about 50,000, by 1700 the number was around 200,000 and by 1710 France, for example, could sustain a total military establishment of 310,000 men.

### THE AGE OF REVOLUTIONS

Between 1770 and the outbreak of the First World War in 1914 a succession of revolutions, industrial as well as political, brought widespread material progress and social change. These developments were international in character although their global impact was unevenly distributed. They had a common origin in the unparalleled expansion of European influence – economic, political, demographic and cultural – throughout the world.

In this period most of the Americas, Africa and Australasia, together with much of Asia, became dominated either by European states, or by peoples of European culture and descent. This process, which slowly but surely transformed the character of global civilization and forged the modern world, was based largely on Europe's economic and technological ascendancy. By the mid-18th century European commercial primacy was already established, but its lead in manufacturing was apparent only in some areas, such as armaments, ships and books, and it lagged behind Asia in a few fields, such as porcelain and textile manufacture.

In the later 18th and early 19th centuries there was a new wave of economic growth and development, first in Britain and then in northwest Europe. This involved the concentration and mechanization of manufacturing in factories, and the use of coal to generate steam power – changes which, while not entirely replacing domestic production or more traditional energy sources, revolutionized production, initially of textiles and iron and subsequently of other industries. Later known as the "Industrial Revolution", the changes led to such a rapid increase in manufacturing that by the middle of the 19th century Britain was described as "the workshop of the world".

#### THE SPREAD OF INDUSTRIALIZATION

During the 19th century, industrialization spread first to northwestern Europe and the eastern states of the United States, and then further afield. This led to an enormous increase in world trade (which trebled between 1870 and 1914) and in mass manufacturing. By 1900 both the United States and Germany surpassed Britain in some areas of production, such as that of iron and steel. Despite this, Britain remained the leading international trader and investor, with London the centre of the world capital market and of the international gold standard. Britain was also the most urbanized society in the world, with only a tiny minority of its population directly working in agriculture.

Elsewhere, the majority of the population – even in developed countries such as the United States and France – still lived and worked in rural areas, much as their forebears had done. Global trade,



▶ In the mid-19th century Britain was the world's leading industrial nation, although the process of industrialization was gathering momentum in continental Europe and the United States, Britain's leading position was demonstrated by the Great Exhibition, which opened in London in 1851 and contained over 7,000 British and as many foreign exhibits divided into four main categories: raw materials, machinery, manufactures and fine arts. It was housed in a specially built iron and glass exhibition hall (the "Crystal Palace") which was itself a fine example of British engineering skills.

industrialization and urbanization were still relatively undeveloped in 1914, yet Western innovations had already transformed many aspects of life throughout the world. Steam power provided energy not only for factories but also for railways and ocean-going ships, which, along with the telegraph and later the telephone, dramatically reduced the time and cost of long-distance transport and communications.

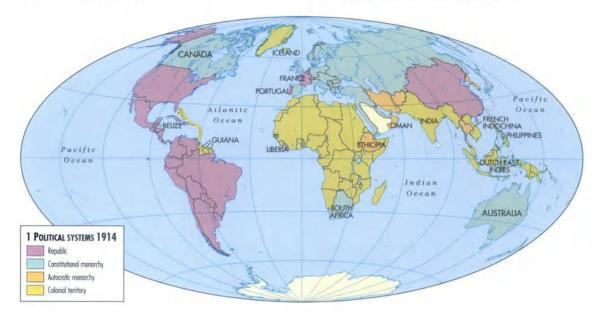
#### POLITICAL REVOLUTIONS

In the political sphere the American Revolution of 1775–83, which ended British rule over the Thirteen Colonies, was followed by the French Revolution, which began in 1789 and signalled a new era in the "Old World". Tom Paine, an influential transatlantic radical wrote in 1791: "It is an age of Revolutions in which everything may be looked for." His optimism was premature, however, for the French Revolution failed in both its Jacobin and Napoleonic forms and was followed, after 1815, by a period of reaction in Europe, led by the autocratic rulers of Russia, Austria and Prussia.

This did not, however, prevent the growth of Liberalism in Europe, which led to revolutions in France and Belgium in 1830 and to reforms in other countries such as Britain. In 1848 there were further revolutions in France and Germany which, although not entirely successful, led to the democratization of political institutions in western Europe. By the early 20th century all European states, including Russia, had representative assemblies, most of which were elected by a wide adult male suffrage. Women were still generally excluded from the franchise, but this restriction was being challenged and undermined by campaigners in Europe and North America. In the United States and the British dominions most white men and some women could vote, but not the non-European ethnic groups.

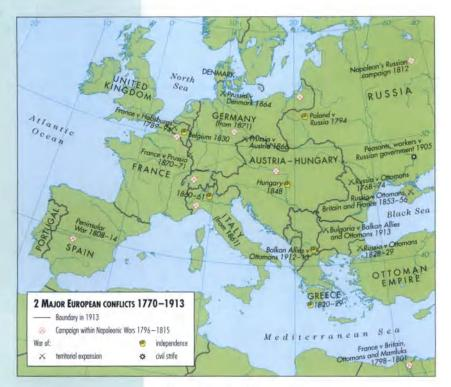


In most of the world non-democratic forms of government prevailed (map 1). In both the Middle and the Far East, dynastic rulers with autocratic powers flourished until the second decade of the 20th century. In the Asian, African and Caribbean colonies of the European powers, the native inhabitants were generally not allowed any direct voice in government. Even in Europe, democracy developed under the cloak of a much older and more absolutist political tradition: hereditary monarchy. France was the only major European power to become a republic before 1917. Bismarck - the dominant political figure in late 19th-century Europe - remained Chancellor of Germany only as long as he retained the support of the kaiser. The importance of hereditary dynasties in the European state system was illustrated when the murder of the Austrian archduke, Franz Ferdinand, at Sarajevo in 1914 precipitated the First World War.



▲ The European revolutions of 1848, sparked off by the overthrow of King Louis Philippe in France and the seizure of the Chamber of Deputies (shown here), largely failed in their short-term socialist aims. In the long term they encouraged the liberalization and democratization of many European constitutions.

◄ All independent countries in the Americas embraced republicanism during the 19th century, although the franchise was usually extremely limited and elections were often suspended. By 1914 much of Europe was ruled by elected governments, although outside France and Portugal monarchs still acted as heads of state. The extent to which they actually exercised power varied from country to country, as did the proportion of citizens entitled to vote. Those areas of Asia and Africa not under European control or influence were ruled by autocratic monarchs.



▲ Military conflicts within Europe in this period were caused largely by the territorial ambitions of the French, the Russians and the Prussians. Smaller conflicts arose as Belgium, Greece, Hungary, Italy and, at the very end of the period, the Balkan states, fought off colonial rule and established their independence.

▼ The American Civil War was the bloodiest conflict in American history. The unsuccessful attempt by the outnumbered Confederates to storm the Unionists during the Battle of Gettysburg in July 1863 is generally considered to be the turning point of the war.

#### MILITARY CONFLICTS

In the 19th century Europe was the most powerful region in the world both in economic and military terms, but it was seldom united either at the national or the international level. The growth of nationalist sentiment encouraged the emergence of "nation-states" such as Germany and Italy, but several great powers – Russia, Austria and the United Kingdom – were composed of different ethnic groups whose antipathies to each other were increased by the growth of nationalist feeling. Nationalism and territorial ambition led many European countries to attack one another. There were numerous wars in western Europe as well as in the unstable region of the Balkans (*map 2*).

The Franco-Prussian war of 1870–71 generated not only hundreds of thousands of casualties but also the Paris Commune, in which socialists briefly seized power. The late 19th century saw the emergence of new ideologies of egalitarianism and



class conflict – Marxism, syndicalism and anarchism – which rejected liberal democracy and favoured "direct action" such as industrial strikes and assassination.

Europe was a divided continent long before the First World War (1914–18) exacerbated its problems. This was apparent even on other continents, where many wars in the late 18th and 19th centuries were fought between European powers (map 3). France and Spain, for example, helped the American colonists gain their independence from Britain, and Britain captured many French, Spanish and Dutch colonies during its struggle with Napoleon.

#### **RESISTANCE TO IMPERIAL RULE**

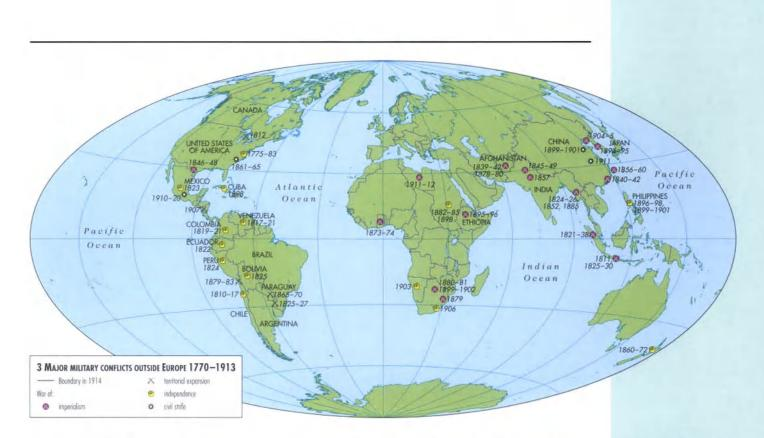
The period 1770–1914 has been described as the "Age of European Imperialism" because it was characterized by a rapid expansion in European influence over the rest of the world. However, at no time between 1770 and 1914 was most of the world under direct European control. In the Americas European colonial rule was confined to the periphery, while in the Middle East and Asia important indigenous states survived despite the expansion of European influence. The extensive Manchu Qing Empire remained largely intact until the second decade of the 20th century.

Japan acquired a maritime empire and rapidly developed its manufactures and foreign trade with the help of Western technology. Other Asian rulers, such as the shahs of Persia and the kings of Siam, kept their independence by playing off European rivals against each other. Even in India – regarded by the British as the most valuable part of their empire – control of about half the subcontinent was shared with native maharajahs. In Africa most of the interior remained beyond direct European control until the late 19th century. Furthermore, some native African states inflicted defeat on European armies – as the Zulus did at Isandhlwana in 1879, the Mahdists at Khartoum in 1885 and the Ethiopians at Adowa in 1896.

Most European colonies were of minor economic importance to their mother countries, although there were some notable exceptions. Few colonies outside North America attracted large numbers of European settlers, except Australia, where the initial settlements were established with the aid of transported convicts. Very few Europeans settled in equatorial Africa or Asia, and even India attracted only a few thousand long-term British residents.

#### **CHANGES IN POPULATION**

In the 19th century the distribution of the world's population changed considerably. Although Asia remained far more populous than any other continent, the population of Europe increased rapidly, while that of North America exploded – largely as a result of European migration. The



expansion of the European empires in Africa and Asia facilitated both Asian and European migration, while the African slave trade continued to Brazil and Cuba until the late 19th century.

The great majority of people who left Europe – more than 30 million over the period – migrated to the United States. Americans, although they often retained some aspects of their European heritage, were proud that they had left the restrictions and conflicts of the "Old World" for the opportunities and advantages of the "New World" and supported the isolationist policy of the US government. The combination of a low tax burden with rapid westward expansion and industrialization gave the majority of white Americans a very high standard of living. By the late 19th century the United States was the richest nation in the world, although its military power and international status were still relatively undeveloped.

#### **CROSS-CULTURAL INFLUENCES**

The worldwide success of the European peoples encouraged them to believe in their own superiority, but it also exposed them to other cultures which subtly altered their own civilization. Japanese art, for example, inspired French and Dutch painters and British designers, while Hinduism prompted the fashionable cult of theosophy. In North America, popular music was influenced by African-American blues and jazz.

In Latin America Roman Catholicism became the main religion of the native peoples, but was obliged to make compromises with local practices and beliefs. Outside the Americas European Christianity had little success in converting other ethnic and religious groups. Islam, for example, remained dominant in the Middle East and much of South and Southeast Asia, while Hinduism remained the religion of the majority in India. The Chinese and the Japanese largely remained loyal to their traditional religions, despite much missionary activity by the Christian churches, which was often prompted by deep divisions between the Protestant and Roman Catholic churches.

Throughout the period the vast majority of the world's ethnic groups remained attached to their own indigenous traditions and had little knowledge of other languages or cultures. Even in 1914 European influence on the world was still limited and undeveloped in many respects. The largest European transcontinental empires – those of Britain and France – did not reach their apogee until after the First World War, and European cultural influence only reached its zenith in the later 20th century, by which time it had been subsumed in a wider "Westernization" of the world.



▲ Many of the wars outside Europe were fought by European powers, or by people of European origin. In Latin America, for example, there was a sequence of wars of liberation, as the Spanish colonial elites staged successful revolutions against rule from Spain.

◄ One effect of the increased contact between Europe and the countries of Asia during the 19th century was an exchange of cultural influences. The landscape woodcuts of Katsushika Hokusai, such as this view of Mount Fuji from Nakahara – one of a series entitled Thirty-Six Views of Mount Fuji (1826–33) – are recognized as having influenced the work of Van Gogh and other European artists.

## THE AMERICAN REVOLUTION 1775–83



▲ The Declaration of Independence was drafted by Thomas Jefferson (*right*), with the assistance of Benjamin Franklin (*left*) and John Adams (*centre*), and adopted by the Continental Congress on 4 July 1776.

▼ In 1763 Britain antagonized the American colonists by unilaterally deciding to maintain a standing army in North America to protect its newly acquired assets, and by prohibiting white settlement to the west of an imposed Proclamation Line. The American Revolution or War of Independence gave birth to a new nation, the United States of America. It involved two simultaneous struggles: a military conflict with Britain, which was largely resolved by 1781, and a political conflict within America itself over whether to demand complete independence from Britain and, if so, how the resulting new nation should be structured.

Prior to the outbreak of war in 1775, the territory that became the United States comprised thirteen separate British colonies, each with its own distinct burgeoning culture, institutions and economy (map 1). Before 1763 the colonists, with their own colonial legislatures, had enjoyed a large measure of self-government, except in overseas trade, and had rarely objected to their membership of the British Empire. Changes to British policy after 1763 gradually destroyed this arrangement and created a sense of common grievance among the colonies.

#### CAUSES FOR GRIEVANCE

The spoils of the Seven Years War (1756-63) greatly enlarged the territory of British North America and established British dominance over the continent (map 2). In order to police this vast area and to reduce substantial wartime debt, the British government took steps to manage its North American empire more effectively. Customs officers were ordered to enforce long-standing laws regulating colonial shipping (Navigation Acts, 1650-96), and a series of measures was passed by the British parliament which for the first time taxed the colonists directly (Sugar Act, 1764; Quartering Acts, 1765; Stamp Act, 1765). Having no representation in the British parliament, the colonists viewed these measures as a deliberate attempt to bypass the colonial assemblies, and they responded by boycotting British goods. Although most of these taxes were repealed in 1770, Committees of Correspondence were organized throughout the Thirteen Colonies to publicize American grievances.

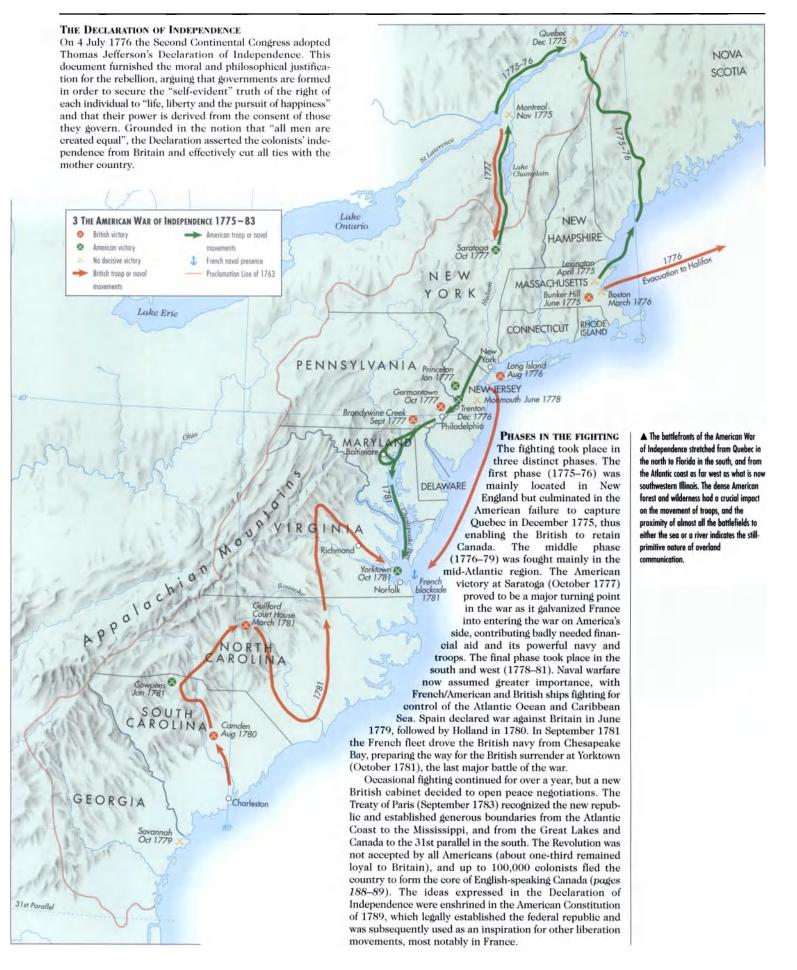




▲ Between 1700 and 1770 the economic structure of the American colonies became increasingly diversified and sophisticated as the population increased sixfold to some 1,500,000. Manufacturing developed on a significant scale and there was a dramatic growth of trade, not only with the mother country and the British West Indies but also – illegally – with the French West Indies and continental Europe.

In response to the Tea Act of 1773, a symbolic "tea party" was held when protestors dumped incoming tea into Boston harbour rather than pay another "unjust" tax. The situation worsened when the boundaries of the now-British colony of Quebec were extended to the territory north of the Ohio River (Quebec Act, 1774). Feeling the need to enforce its authority, Britain passed the Coercive Acts of 1774 (the "Intolerable Acts"), which closed Boston harbour and imposed a form of martial law. Meeting in Philadelphia in 1774, the First Continental Congress asserted the right to "no taxation without representation" and, although still hoping that an amicable settlement could be reached with Britain, denounced these new British laws as violations of American rights. When Britain made it clear that the colonies must either submit to its rule or be crushed (the Restraining Act, 1775), the movement for full American independence began. War broke out when British troops clashed with the colonial militia at Lexington and Concord in April 1775.

At the start of the war, the American cause seemed precarious. The colonists were deeply divided about what they were fighting for and faced the full might of the British Empire. Britain had the greatest navy and the best-equipped army in the world, although the small size of the British army in the American colonies - composed of regular soldiers, American loyalists, Hessian mercenaries and Native American tribes, especially the Six Nations and the Cherokee - is evidence that Britain did not initially take the American threat seriously. The Americans, however, with militiamen and volunteers, had more than enough manpower to defend themselves, and in most battles they outnumbered British troops. Much of the fighting, especially in the south, took the form of guerrilla warfare, at which American militiamen, aided by the civilian population, were much more adept than the British regular troops. They had the advantage of fighting on their own territory and, unlike the British, had easy access to supplies. By the war's end America had also won the support of Britain's enemies - France, Spain and Holland.



### **REVOLUTIONARY FRANCE AND NAPOLEONIC EUROPE 1789–1815**



▲ The French Revolution did not occur simultaneously throughout the country, but spread out into the countryside from urban centres. Some areas remained stubbornly resistant to revolutionary rule, but by the mid-1790s even these were brought under the control of central government. The crowned heads of Europe feared the spread of revolutionary fervour into their own countries, and were thus anxious to quell the revolutionary French. However, the Austrians were eventually defeated at Fleurus, while the Prussians were repulsed in Alsace, as were the Sardinians in Savoy, the Spanish in the south, and the British on the Vendée coast and the Mediterranean. Avignon (a papal state) was incorporated into France in 1791.

The French Revolution of 1789 represented a major turning point in the history of continental Europe, for it marked the beginning of the demise of absolutist monarchies and their replacement by nation states in which the middle classes held political power. It arose partly from attempts by King Louis XVI to overcome a mounting financial crisis by summoning the Estates-General, a body of elected representatives which had not met since 1614. He thus aroused hopes of reform among the Third Estate (the bourgeoisie or middle classes) – hopes that could only be fulfilled by an attack on the judicial and financial privileges of the First and Second Estates (the aristocracy and clergy). While the king prevaricated, the First and Second Estates refused to surrender any of their privileges, and on 17 June 1789 the Third Estate proclaimed itself a National Assembly.

Riots had broken out in many parts of France early in 1789 ( $map \ 1$ ) in response to a disastrous harvest in 1788 that had reduced many peasants and industrial workers to starvation. When the people of Paris stormed the Bastille prison – symbol of royal absolutism – on 4 July 1789, an enormous wave of popular unrest swept the country, and in what was known as the "Great Fear" the property of the aristocracy was looted or seized. The National Assembly reacted by abolishing the tax privileges of the aristocracy and clergy and promulgating the"Declaration of the Rights of Man and of the Citizen", in which the main principles of bourgeois democracy – liberty, equality, property rights and freedom of speech – were enunciated. Other reforms followed, including the replacement of the provinces of France by a centralized state divided into 84 departments.

Powerless to stop these changes, the king tried, unsuccessfully, to flee the country in June 1791, thus provoking

anti-royalist attacks. Tension between the moderates and anti-royalists grew as French royalist armies, backed by Austria and Prussia, gathered on France's borders. In April 1792 war was declared on Austria, and in September the Prussians invaded northeastern France, but were repulsed at Valmy (*map 1*). A new National Convention, elected by universal male suffrage, declared France a republic.

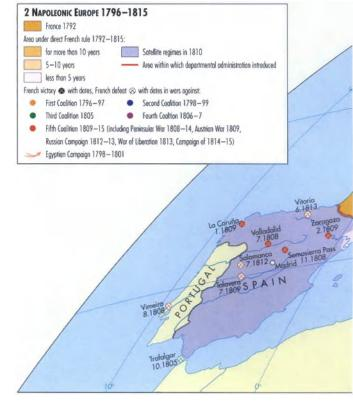
#### THE TERROR

Louis XVI was put on trial and executed in January 1793. Anti-revolutionary uprisings, the presence on French soil of enemy armies and continuing economic problems, led to a sense of national emergency. The Assembly appointed a Committee of Public Safety, dominated by the extremist Jacobins and led by Robespierre. A reign of terror began, with the aim of imposing revolutionary principles by force, and more than 40,000 people (70 per cent of them from the peasantry or labouring classes) were executed as "enemies of the Revolution".

In order to combat the foreign threat, the Committee of Public Safety introduced conscription. During 1794 the French proved successful against the invading forces of the First Coalition (map 3), and victory at Fleurus in June left them in control of the Austrian Netherlands. In July the moderate faction ousted Robespierre, who went to the guillotine. Executive power was then vested in a Directory of five members, and a five-year period of moderation set in.

#### THE RISE OF NAPOLEON

The Directory made peace with Prussia, the Netherlands and Spain, but launched an offensive against Austria in Italy, headed by a young general, Napoleon Bonaparte (map 2). He was brilliantly successful during 1796, forcing Austria out of the war, but then led an unsuccessful expedition to Egypt to try and cut Britain's communications with its Indian empire. Meanwhile, the Directory had become profoundly unpopular with all sections of the population, and was overthrown by Napoleon on his return to France in October 1799. In 1800, following the first-ever plebiscite, from which he gained overwhelming support, he was confirmed as First Consul of France – a position that gave him supreme authority. He proceeded to introduce a number of



measures to create a centralized administrative structure, including the founding of the Bank of France in 1800. Between 1801 and 1804 a body of laws was created, known as the Napoleonic Civil Code, which embodied many of the fundamental principles of the French Revolution and was subsequently imposed in countries conquered by Napoleon's armies. In 1801 he signed a concordat with the Pope, thus helping to ensure that he received the Pope's approval when he declared himself emperor in 1804.

#### MILITARY CAMPAIGNS

By the end of 1800 France had once again defeated Austrian forces in northern Italy and by February 1801 it had made peace with all its opponents except Britain. The following year it signed the Treaty of Amiens with Britain, but the resulting period of peace was not to last long, and in 1805 Austria, Russia and Sweden joined Britain to form the Third Coalition (map 3). In October the French fleet was completely destroyed by the British in the Battle of Trafalgar, but by the end of the year Napoleon's armies had inflicted heavy defeats on the Austrians and Russians at Ulm and Austerlitz respectively. They then moved on through the German states, defeating the Prussians in October 1806. Following his defeat of the Russians at Friedland in June 1807, Napoleon persuaded the tsar to join forces with France to defeat Britain, which once again was isolated as Napoleon's sole effective opponent.

#### WAR AGAINST THE FIFTH COALITION

In 1808 Charles IV of Spain was forced to abdicate in favour of Napoleon's brother Joseph. The Spanish revolted and the British sent a supporting army to the Iberian Peninsula  $(map \ 2)$ . Elsewhere in Europe the economic hardships

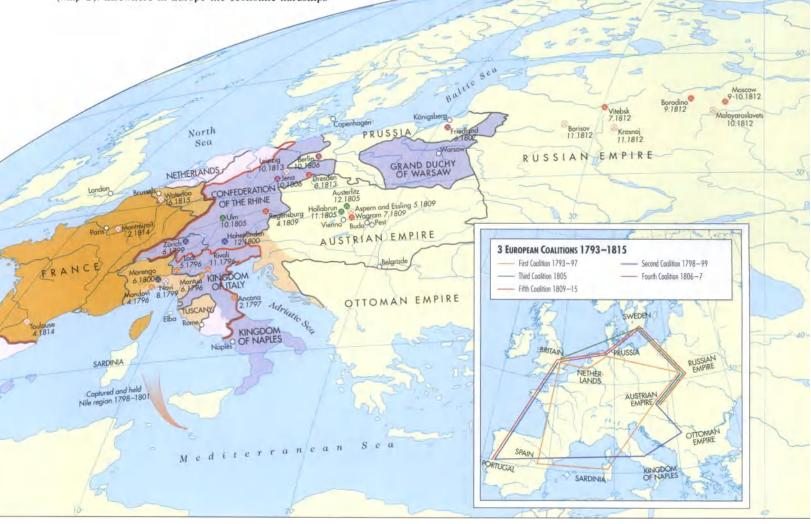
resulting from the French military presence tended to make Napoleon's rule unpopular with his subject nations. The imposition of the Napoleonic Civil Code in countries annexed by France, while potentially beneficial to the citizens of Europe, still represented an unwelcome domination by the French. It also caused disquiet among Napoleon's allies, the Russians, who in 1810 broke with France, eventually joining Britain and Portugal in the Fifth Coalition.

In 1812 Napoleon attempted his most ambitious annexation of territory yet, launching an invasion of Russia. Although he reached Moscow in September, he found it deserted and, with insufficient supplies to feed his army, he was forced to retreat. In Spain the British and Portuguese armies finally overcame the French, chasing them back onto French soil. At the same time the Prussians, Austrians and other subject states seized the opportunity to rebel against French rule. The Fifth Coalition armies took Paris in March 1814, Napoleon abdicated and was exiled to the island of Elba, and Louis XVIII ascended the French throne.

A year later, while the Coalition members were negotiating the reshaping of Europe at the Congress of Vienna, Napoleon escaped and raised an army as he marched north through France. Following defeat at Waterloo in 1815, he was sent into permanent exile on St Helena. The reconvened Congress of Vienna deprived France of all the territory it had acquired since 1792. It could not, however, prevent the spread of revolutionary and Napoleonic ideas in Europe, as the maintenance or adoption of the Napoleonic Civil Code in a number of countries after 1815 testified.

 Napoleon's armies waged war across Europe in his attempt to impose French rule and the Civil Code throughout the continent. The turning point in his fortunes came in 1812 when, with an army already fighting in Spain, he embarked on an invasion of Russia. French supply lines were stretched too far to support the army through the Russian winter, and the troops were forced to retreat, with most of the survivors deserting. Napoleon was eventually captured in 1814 on French soil by the armies of the Fifth Coalition, and imprisoned on the island of Flba. The final battle occurred following his escape, when a revived French army was defeated at Waterloo, in Belgium, on 18 June 1815.

From 1793 onwards the rulers of the European states formed various alliances in an attempt to counter the threat from France. Britain was a common member, with other countries joining when it became expedient to do so. Russia also joined all five coalitions, although from 1807 to 1810 it was allied to France. Spain, a member of the First Coalition, became a French ally and then puppet state from 1796 until the Spanish people rose up in protest in 1808 and precipitated the Peninsular War.

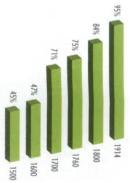


### THE INDUSTRIAL REVOLUTION IN BRITAIN 1750–1850



▲ In 1750 most English people lived in the countryside but many worked in the well-established local industries as well as on the land. The largest centre of manufacturing was London, whose products included silk, gin, soap, glass and furniture. Its population had increased from an estimated 120,000 to 675,000 between 1550 and 1750, and the resultant demand encouraged developments in agriculture, industry and transport. Around 650,000 tonnes of coal was shipped to London from Newcastle each year – a trade that employed 15,000 people by 1750.

#### 1 PERCENTAGE OF LAND ENCLOSED IN ENGLAND 1500-1914



▲ In 1760, 75 per cent of the agricultural land in England was already enclosed and agricultural productivity had been improving for 200 years.

In the late 18th and early 19th centuries Britain became the world's leading industrial nation in a process of economic growth and change that is regarded as the world's first industrial revolution. In some respects, however, the process was of an evolutionary nature, with change occurring at different speeds in different sectors of the economy.

There were a number of reasons why the process of industrialization first occurred in Britain rather than any other country in Europe. In 1750 Britain had a well-developed and specialized economy, substantial overseas trade and an average per capita national income that was one of the highest in Europe. Domestic textile industries, iron smelting and the manufacturing of iron goods were wellestablished (map 1). The country was also fortunate in its natural resources, among them fertile land on which a productive agricultural sector had been able to develop. Early enclosure of fields (bar chart 1), together with crop improvements and livestock breeding, meant that British agriculture could feed a rapidly increasing urban workforce. Supplies of coal - fundamental to the nature of Britain's industrialization - were widespread and plentiful, and the development of a national market in coal was facilitated by coastal trade. Navigable rivers provided initial internal transport, while faster-flowing rivers supplied water power for industry and corn-milling.

The British government also played a very important role in establishing the conditions under which industry could thrive. Britain was free from the internal customs barriers and river tolls which stifled trade in Europe, while laws protected the textile and iron industries from foreign competition. Private property rights and a stable currency stimulated economic development, as did the stability provided by a strong state in which warfare, taxation and the public debt were managed by sophisticated bureaucracies. Shipping and trade were protected by Britain's naval supremacy, which also helped to secure trading privileges and build up a worldwide colonial empire obliged to conduct trade using British ships.

Rapid economic progress was further encouraged by Britain's success in war, in particular the war of 1793–1815 against France (pages 166–67), during which Britain remained free from invasion and escaped the economic dislocation engendered by war on the continent of Europe. The war created a demand for armaments, ships and uniforms, which in turn stimulated Britain's shipbuilding, iron-smelting, engineering and textile industries.

#### THE TEXTILE INDUSTRY

In 1750 a variety of textiles - silk, linen, fustian (a mixture of linen and cotton) and, in particular, wool - had long been produced in Britain. The West Riding of Yorkshire, the West Country and East Anglia were centres of the woollen industry, while the fustian industry had developed in Lancashire (map 1). The skilled workforce employed in both industries was largely home-based and organized by merchants who thus built up capital and entrepreneurial skills. Such skills were used to great effect in the second half of the 18th century, when the cotton industry developed rapidly. Technological change allowed Lancashire to produce and sell cotton cloth more cheaply than India, where production depended on low-paid labour. Inventions such as Arkwright's water frame and Watt's steam-powered rotative engine transformed cotton spinning in the last decade of the 18th century into a factory-based, urban industry. This led to an unprecedented rise in productivity and production. Lancashire became the centre of the world's cotton manufacturing industry (map 2) and exported cotton cloth throughout the world. The woollen industry continued to be of importance, especially in the West Riding of Yorkshire, where mechanization was introduced and British wool was supplemented by merino wool imported from Australia.

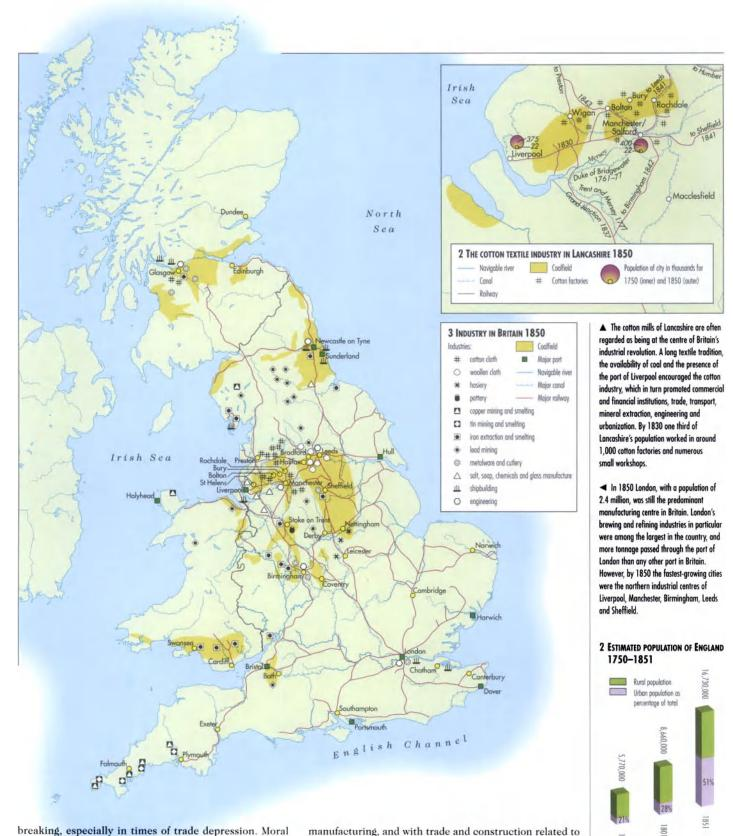
#### IRON, COAL AND TRANSPORT

Innovation in iron production in the 18th century facilitated smelting, and later refining, using coke instead of charcoal. Steam power, fuelled by plentiful coal supplies, began to replace man, horse and water power, encouraging the development of the factory system and rapid urbanization near to coalfields. These developments were selfsustaining, for while steam engines increased the demand for coal and iron, better steam-driven pumps and rotary winding equipment facilitated deeper coalmines.

Transport developed in response to the economic changes. Canals were constructed to carry heavy and bulky goods, and roads were improved by turnpike trusts, opening up the national market for goods. The combination of colliery waggonways and the steam engine led to the piecemeal development of a rail network from 1825 onwards which by 1850 linked the major urban centres. It also encouraged further industrialization by generating an huge fresh demand for coal, iron, steel, engineering and investment (map 3).

#### THE CONSEQUENCES OF THE INDUSTRIAL REVOLUTION

The economic and social effects of industrialization were complex and wide-ranging. Between 1750 and 1850 the population of England almost trebled. By 1850 more than half the population lived in towns or cities, compared with only 25 per cent in 1800 (*bar chart 2*). Eleven per cent lived in London, which remained the largest manufacturing centre, and more than 60 towns and cities had over 20,000 inhabitants. Such a process of rapid urbanization was unprecedented and unplanned. Crowded and insanitary living conditions meant that urban death rates were considerably higher than those in rural areas. At the same time, the development of the factory system generated issues of discipline, as some workers resented capitalist control of work processes and the replacement of traditional skills by machines. There were outbreaks of machine



breaking, especially in times of trade depression. Moral debates were prompted by the employment of women and children as cheap labour.

Even as late as 1850, however, when British manufactured goods were traded all over the world, many areas of Britain remained rural. In some regions industries had actually declined, among them wool production in the West Country and iron manufacture around Ironbridge (maps 1 and 2). The vast majority of the industrial working population was employed in retailing and warehousing, workshops and small enterprises rather than in factories. Capital and technology had become less involved with agriculture and more involved with industry, especially manufacturing, and with trade and construction related to industry. Yet agriculture was still the largest single occupation and most of Britain's food was still home-produced.

By 1850 Britain was no longer the only country to have undergone an industrial revolution. Similar changes had begun to occur in continental Europe (pages 170–71), sometimes with the aid of British machinery, entrepreneurial and financial skills. British industrial workers had also taken their skills to the Continent. In the second half of the century a considerable number were to emigrate to the United States, where the process of industrialization (pages 186–87) was eventually to lead to Britain losing its position as the world's greatest industrial power.

SCIENCE AND TECHNOLOGY IN EUROPE 1500–1770 pages 134–35 D THE INDUSTRIALIZATION OF EUROPE 1830–1914 pages 170–71

1750

▲ As the population of England increased,

its geographical distribution shifted in favour

of the developing industrial regions. In 1750

Middlesex, Lancashire, the West Riding and

Devon, the most populated counties, shared

10 per cent of the total English population.

Staffordshire and Warwickshire - contained

nearly a quarter of the English population.

By 1851 the four most industrialized

counties - Lancashire, West Riding,

## THE INDUSTRIALIZATION OF EUROPE 1830–1914



▲ By the outbreak of the First World War Germany's industrial development had outstripped that of all other European countries, giving it an economic and political confidence which is reflected in this striking advertisement of 1914.

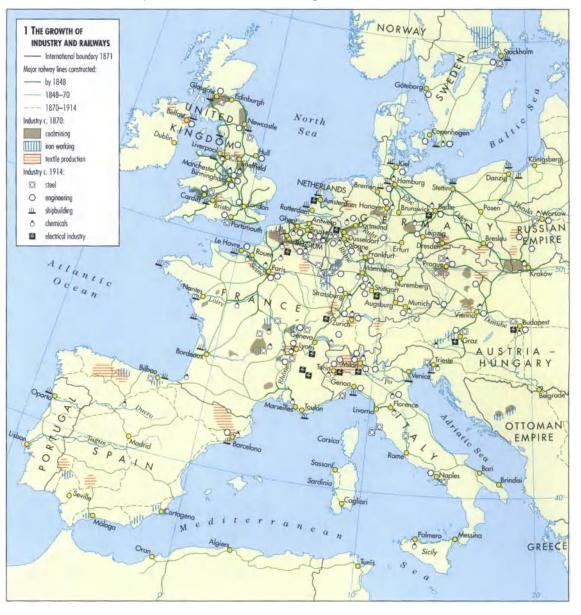
he industrialization of Europe is considered to have started in the 1830s, some decades after the beginning of the Industrial Revolution in Britain in the late 18th century. Much debate has centred on whether British industrialization "spilled over" into Europe (and if so, to what extent), or whether European countries accumulated their own technological and manufacturing knowledge. There is no question that there were substantial flows of skilled labour, entrepreneurs, capital and technology from Britain, and later from France and Germany, to the less industrialized parts of Europe. However, although the basic model of industrialization remained British, each country developed its own national characteristics. Substitutes were found for the particular resources that Britain possessed but which other countries lacked, more organized banking systems supplied finance to accelerate growth, and more aware governments supplied the ideologies and incentives to motivate growth. As a result, industrialization in the countries of continental Europe was more state-driven and more revolutionary in character than in Britain. The culmination of this model was the abrupt industrialization of the USSR under the Soviet system from 1917 onwards.

#### **REGIONAL DEVELOPMENT**

In the first half of the 19th century many of Europe's modern nation-states were yet to come into existence.

Germany and Italy were still fragmented into small political entities, while at the other extreme lay dynastic empires that spanned several nationalities, such as the Habsburg Austrian Empire, the tsarist Russian Empire (which included Poland), and the Ottoman Empire (which included much of the Balkans). The process of industrialization often took place in the context of shifting political allegiances and the forging of national identities. Political alliances and wars, such as the Franco-Prussian War of 1870–71, introduced border changes that were often somewhat haphazard in economic terms. On the other hand, some of the German states used economic unification – initially in the form of a customs union (Zollverein) in 1834 – as a step towards political union in 1871 (pages 176–77).

Industry in its early stages was predominantly confined to a number of rather circumscribed regions. Some, such as the region just west of Kraków and a large area of northern Europe, cut across national boundaries (map 1). The existence of coal and iron was the most important criterion for determining the speed at which regions developed, but locally available resources were also important, especially the supply of skills in textile regions. Some of the emerging industrial regions subsequently faded, such as the areas around Le Havre, Leipzig and Dresden, while some new ones emerged, such as that bordering the Ruhr in Germany. In general, industrialization can be said to have come to



► The development of the European rail network followed the 19th-century pattern of industrialization, starting in northern France, Belgium, the Netherlands and northern Germany, and spreading to Spain, Italy and Austria-Hungary as the century progressed. The availability of resources such as coal and iron ore largely determined the sites for the development of new heavy industries, but elsewhere long-standing home-based manufacture of textiles was transformed into factory-based manufacture, by the use water-power if coal was not readily available. regions rather than to nations. Even at the beginning of the 21st century, much industrial activity in Europe is dominated by regional "clusters" of activity, rather than by a general spread of industrialization to all corners.

#### **DEVELOPMENT OF INDUSTRY**

The pattern of European industrialization (starting in northwest Europe and moving northwards, southwards and eastwards) tends to support the idea that it was based on that of Britain. It is certainly beyond doubt that the technological advances developed in Britain, for example in textile machinery and steam engines, did not need to be reinvented. However, the technology often needed to be modified to suit local conditions. For example, the type of steam engine most popular in Britain (developed by James Watt) consumed too much coal for its use to be worthwhile in regions where coal was more expensive than in Britain. As a result, water-wheels and the more efficient water turbines were often used to power machinery in France and Italy. Similarly, in the textile industry it was found that machinery developed for the manufacture of woollen and cotton cloth in Britain was not as suitable for the finer textiles of France and Spain.

The scattering of industrial areas encouraged the growth of railway systems, to facilitate the delivery of raw materials to manufacturers and the distribution of manufactured goods to customers. The first track was laid in northern Europe in the 1840s, and the network had reached all corners of Europe by 1870 (map 1). In countries such as Spain and Italy the railway was envisaged as the catalyst that would set in motion the process of industrialization, but in these countries, which were among the last to industrialize, the building of railway lines had little appreciable effect. In general, railways were successful at connecting already industrializing areas, rather than fostering the growth of new areas.

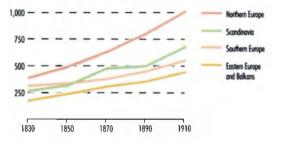
#### THE SPEED AND IMPACT OF INDUSTRIALIZATION

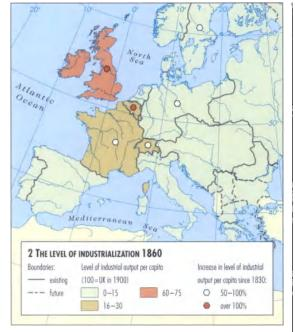
The impact of new industries and new technologies can be gauged from the levels of industrialization achieved, measured in terms of the volume of industrial production per person (maps 2 and 3). In 1830 the figure for Britain was more than twice as high as in any other European nation except Belgium, and even as late as 1913 Britain remained ahead, although it was rapidly being caught by Switzerland, Belgium and, of course, Germany, whose steel production had by this time outstripped that of Britain (pages 216–17). Indeed, while Britain had a 13.6 per cent share of the world industrial output in 1913, Germany, with its much larger population, had 14.8 per cent, and was thus second only to the United States in terms of its industrial might.

The most obvious effect of industrialization was on economic growth and on the living standards of the populations of the industrialized countries. While industrialization had developed first in countries whose societies were relatively

▼ The degree of industrialization in Europe is clearly reflected in the growth of countries' Gross National Product (GNP). The nations of northern Europe (including Denmark) pulled away from the rest of Europe in terms of their national wealth. The Scandinavian countries of Norway, Sweden and Finland all had a lower GNP per capita than those of southern Europe in 1830, but had outstripped them by 1910 as a consequence of a period of intense industrialization late in the 19th century.

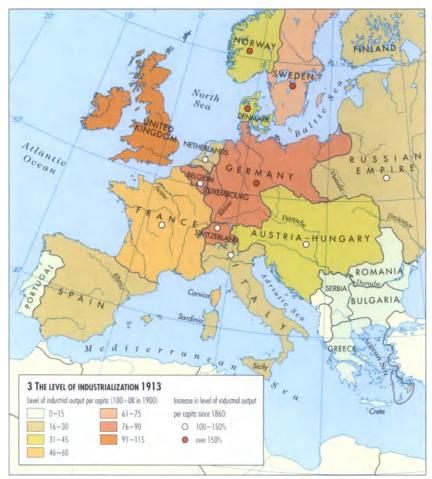
#### RELATIVE GROWTH IN GNP PER CAPITA ACROSS EUROPE 1830-1910





egalitarian, such as Belgium and France, it often had the effect of widening social inequalities for some years. The national income per head, the most common indicator of overall prosperity and growth, rose throughout Europe (graph), but its steepest increase was in northern Europe, where industrialization took its strongest hold. So, despite the squalor and misery of industrial regions and cities, it seems that industrializing nations as a whole, and certain sectors in particular, enjoyed long-term economic benefits. ■ Britain, with its head start, steamed ahead of the rest of Europe in terms of industrial output per capita in the first half of the 19th century, but Belgium, with readily available sources of coal and iron ore, also experienced an increase in output of more than 100 per cent. Elsewhere in northern Europe, and in Switzerland, industrialization made considerable headway, although the intense industrialization of northern France and Germany is not reflected in the per capita figures of those countries, since the majority of the population was still engaged in agricultural production.

▼ Countries underwent their main periods of industrialization at different times. Belgium experienced a spurt early on and then again at the turn of the century, while others, in particular the Scandinavian countries, were relatively late developers. Germany also started comparatively slowly but increased the volume of its industrial production per person by 240 per cent between 1880 and 1913.



### **REVOLUTION AND REACTION IN EUROPE** 1815–49

► The Congress of Vienna resulted in several major boundary changes. France had its borders returned to those of 1792, Poland was divided once again and 39 German-speaking states were organized into the German Confederation, dominated by Prussia, which was given half of Saxony. Austria lost its possessions in northwest Europe to the Dutch in the newly created United Netherlands, but was given much of northern Italy by way of compensation.

▼ During the 1820s and early 1830s rebellions broke out across Europe, with liberals calling for an end to absolute monarchy in Spain and Portugal and in the Italian peninsula. The Greeks, with the help of the French, British and Russians, drave the Ottomans from Morea. The Russians also intervened to crush rebellion in Poland in 1830, having defeated their own Decembrist Revolution in 1825. The French brought about a degree of constitutional reform following the replacement of Charles X by Louis Philippe in 1830, and Belgium achieved independence from the United Netherlands the same year.



**P** ollowing their initial victory over Napoleon in 1814, the major European powers met at the Congress of Vienna (1814–15) to decide on the future political map of Europe. The Congress was dominated by three principles: territorial compensation for the victors, the restoration and affirmation of the ruling royal dynasties, and the achievement of a balance of power between the major European states. As a result of their deliberations the German Confederation was formed, replacing the Holy Roman Empire (map 1). Elsewhere, national boundaries were redrawn, often with little regard to ethnic groupings, thus planting the seeds of nationalist tensions.

There was a shared conviction that the spread of republican and revolutionary movements must be prevented. In September 1815 Russia, Austria and Prussia formed a "Holy Alliance", agreeing to guarantee all existing boundaries and governments and to uphold the principles of Christianity throughout Europe. The alliance was subsequently joined by the other major European powers – with the exception of Britain, the Pope and, not surprisingly, the Ottoman sultan – and over the next 40 years there were several occasions when the autocratic rulers of Europe took military action to suppress uprisings in states other than their own.

#### **REVOLUTIONARY ACTIVITY IN THE SOUTH**

In 1820 there was an explosion of revolutionary activity in Spain. Following the defeat of Napoleon, a liberal constitution had been introduced in 1812, but this had been annulled by King Ferdinand VII on his return from exile in 1815. In 1820 his authority was challenged by an army revolt, supported by riots across Spain (*map 2*), with the result that the liberal constitution was re-established.



Insurrections in Naples, Piedmont and Portugal in the summer of 1820 also attempted to introduce constitutional forms of government, and initially met with some success. However, Tsar Alexander I of Russia persuaded the Austrians and Prussians to support him in threatening military intervention, and in March 1821 Austria sent an army to crush the revolts in Piedmont and Naples. In December 1825 Russia faced revolutionary action on its own soil when a group of military officers tried unsuccessfully to prevent the accession to the tsardom of Nicholas I, preferring his more liberal-minded brother. The following year the continuing instability in Portugal prompted the British to intervene, in this instance with the intention of aiding the preservation of its constitutional government.

In Greece a revolution broke out in 1821 with the aim of shaking off Ottoman rule and uniting the whole of the ancient Hellenic state under a liberal constitution. The Ottomans enlisted support from the Egyptian viceroy Muhammad Ali, whose troops seized a large area of the country by 1826, when Russia, France and Britain intervened to defeat the Muslim forces. However, the London Protocol of 1830, which proclaimed Greek independence, fell far short of the aspirations of the revolutionaries in that it only established a Greek monarchy in southern Greece, under the joint protection of the European powers (*map 3*).

#### UNREST IN THE NORTH

By 1830 revolutionary passions were rising in France. King Charles X dissolved an unco-operative Chamber of Deputies and called an election, but when an equally anti-royal Chamber resulted, he called fresh elections with a restricted electorate. Demonstrations in Paris during July forced him to abdicate in favour of Louis Philippe, whose right to call elections was removed. His reign, known as the "July Monarchy", saw insurrections as industrial workers and members of the lower middle class, influenced by socialist and utopian ideas, demanded an increased share of political power, including the vote.

Nationalist resentment at decisions taken at the Congress of Vienna led to insurrection in both Belgium and Poland in the 1830s. In Belgium, which had been given to the United Netherlands in 1815, riots broke out in 1830 and independence was declared in October. In the kingdom of Poland, an area around Warsaw that had been given to the Russian tsar, a revolt by Polish nationalists resulted in a brief period of independence before the Russians crushed the movement in 1831, and subsequently attempted to destroy Polish identity in a campaign of "Russification".

Britain also experienced a degree of social unrest. A mass protest in Manchester in 1819 was crushed and 11 people were killed by troops in what became known as the "Peterloo Massacre". Inequalities in the electoral system provoked a strong movement for reform, which resulted in the Great Reform Bill of 1832. This expanded the electorate by 50 per cent and ensured representation from the newly developed industrial centres. Further calls were made by the Chartists for universal suffrage, with petitions presented to Parliament in 1838 and again in 1848.

#### THE REVOLUTIONS OF 1848

By 1848 many of the European countries were suffering from an economic crisis; the failure of the potato and grain crops in 1845–46 was reflected in the price of food. There was political discontent at different social levels: peasants demanded total abolition of the feudal system, industrial workers sought improvements in their working conditions, and middle-class professionals wanted increased political rights. In Italy and Germany there were growing movements for unification and independence (pages 176–77).

Revolutionary agitation began in Paris in February 1848, forcing the abdication of Louis Philippe and the establishment of the Second Republic. It then spread across central Europe (*map 3*). The Habsburg Empire, faced with demands for a separate Hungarian government, as well as demonstrations on the streets of Vienna, initially gave in to the



demands of the Hungarian nationalists and granted them a separate constitution. This, however, was annulled some months later, leading to a declaration of independence by Hungary. The Austrian response was to quell the revolt in 1849 with the help of Russian forces (*pages 174–75*).

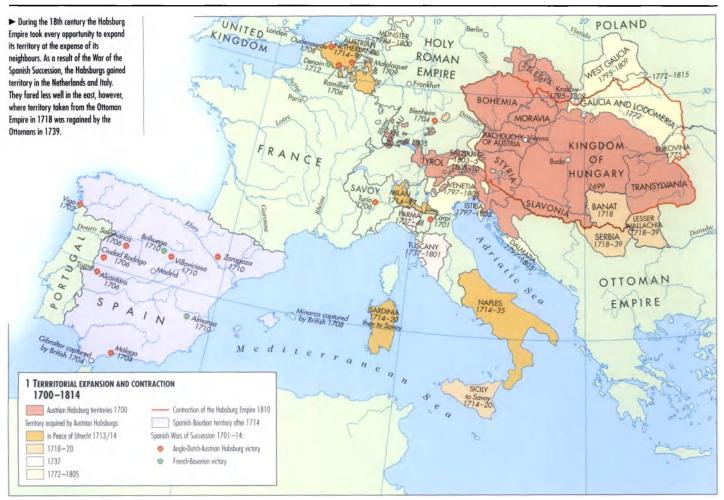
Discontent in Austria spilled over into the southern states of the German Confederation, and liberals in Berlin demanded a more constitutional government. As a result, the first National Parliament of the German Confederation was summoned in May 1848.

#### FROM REVOLUTION TO REACTION

In June 1848 struggles between the moderate and the radical republicans culminated in three days of rioting on the streets of Paris. In crushing the rioters the more conservative factions gained control, a trend that was repeated in Prussia, where royal power was reaffirmed. The second half of 1848 was marked by waves of reaction that spread from one city to another. The restoration of Austrian control over Hungary was achieved partly by playing off against each other the different ethnic groups within the empire. However, despite the suppression of the 1848 revolutionaries, most of the reforms they had proposed were carried out in the second half of the century, and at least some of the nationalist movements were successful.

▲ Rebellions broke out across Europe during 1848, inspired by the success of the French in abolishing their monarchy in February. The Habsburgs faced rebellions in Hungary and in the Italian cities of Milan and Venice, which were supported by Piedmont. Although the revolutions in Italy, Germany and Hungary were all defeated, the liberal constitutions, unification and independence they were seeking did eventually come about.

### THE HABSBURG EMPIRE: EXPANSION AND DECLINE 1700–1918



The Spanish Habsburg dynasty ended in 1700 with the death of Charles II. King Louis XIV of France supported the claim to the Spanish throne of Philip, Duke of Anjou, who was his infant grandson and the great-nephew of Charles. The British and Dutch, fearing French domination, supported the claim of the Austrian Archduke Charles, and the War of the Spanish Succession (1701–14) ensued (map 1). The outcome, formalized in the Peace of Utrecht (1713/14), was a compromise under which Philip attained the Spanish throne on condition that he renounced any claim to France, and the Austrians gained control of territory in Italy and the Netherlands.

During the 18th century the Austrian Habsburgs were the major dynastic power in central Europe. They were threatened, however, when on the death of Charles VI of Austria in 1740 other crowned heads of Europe refused to recognize his daughter Maria Theresa as his successor. In the resulting War of the Austrian Succession (1740–48), Bavaria, France, Spain, Sardinia, Prussia and Saxony joined forces against Austria, the Netherlands and Britain in an unsuccessful attempt to oust Maria Theresa.

#### **Reform of the monarchy**

During her long reign (1740–80) Maria Theresa embarked on transforming the diverse Habsburg dominions into a centralized nation state, and initiated many progressive reforms in the spheres of education, law and the Church. Her minister, Hagwitz, put the Habsburg finances on a more stable footing, and these reforms reduced the rivalry between ethnic Germans and Czechs. When Joseph II succeeded his mother in 1780, he was able to build on her centralizing policies, and although his most radical reform – that of the tax system – was abolished by his successor, Leopold II, before it was given a chance to work, Joseph is generally considered to have been a strong and enlightened monarch. In the years immediately after the French Revolution of 1789, and during the period of Napoleon's leadership, the Habsburg Empire became involved in a succession of wars against France (*pages 166–67*), as a result of which it temporarily lost much of Austria, as well as territories in northern Italy and along the Adriatic. Under the peace settlement negotiated at the Congress of Vienna in 1815, the Habsburgs renounced their claim to the Netherlands in exchange for areas in northern Italy (*map 2*).

Austria was by this time largely under the control of Foreign Minister Metternich, who used his influence to persuade the other major European powers to assist Austria in crushing revolts in Spain, Naples and Piedmont. His own methods involved the limited use of secret police and the partial censorship of universities and freemasons.

#### THE REVOLUTIONS OF 1848-49

The years 1848 and 1849 saw a succession of largely unsuccessful uprisings against the absolutist rule of the Habsburg monarchy (*pages 172–73*). Although reforms of the legal and administrative systems (known as the "April Laws") were set to take effect in Hungary later that year, they did not apply to the rest of the Habsburg territories.

The unrest started in Vienna in March 1848 (as a result of which Metternich was dismissed) and spread to Prague, Venice and Milan. A Constituent Assembly was summoned to revise the constitution, but its only lasting action was to abolish serfdom. By the autumn the unrest had reached Hungary as a number of ethnic groups within the empire (map 3) made bids for greater national rights and freedoms. In December the ineffectual Ferdinand I abdicated in favour of his nephew, Francis Joseph. Not feeling bound by the April Laws, Francis Joseph annulled the Hungarian constitution, causing the Hungarian leader Louis Kossuth to declare a republic. With the help of the Russians (who



▲ During her 40-year reign Empress Maria Theresa centralized control of the Habsburg territories through improved administrative systems, and won popular support with her social reforms.

feared the spread of revolutionary fervour), and the Serbs, Croats and Romanians (who all feared Hungarian domination), the Austrian army succeeded in crushing the revolt in 1849 (map 4).

From 1849 onwards an even more strongly centralized system of government was established. Trade and commerce were encouraged by fiscal reforms, and the railway network expanded. Coupled with peasant emancipation – for which landowners had been partially compensated by the government – these measures led to a trebling of the national debt over ten years. Higher taxes and a national loan raised from wealthier citizens led to discontent among the Hungarian nobles, who wished to see the restoration of the April Laws. In 1859 war in the Italian provinces forced the Austrians to cede Lombardy (map 2).

#### CRISIS AND CHANGE

Several factors combined in the 1860s to create a period of crisis for the Habsburg Empire. It was becoming clear that Prussia, under Bismarck, presented an increasing threat, but Austria was unable to keep pace with military developments because of the insistence of the international banks that it balance its budget. Unrest in Hungary was presenting a threat to the monarchy, and also making it difficult to collect taxes and recruit for the army. A centralized government was unacceptable to the Hungarian nobility, but provincial government would be unworkable because of ethnic conflict. Austria was forced to reach a constitutional settlement with Hungary in 1867, forming the Dual Monarchy of Austria-Hungary. Although Francis Joseph was crowned head of both, and there were joint ministries for finance, foreign policy and military affairs, each nation had an independent constitution and legislature.

Encouraged by the constitutional change of 1867, many of the ethnic groups within the Dual Monarchy became increasingly vocal in their demands for the right to promote their language and culture, if not for outright autonomy. In Hungary, although other languages were not actually repressed, a knowledge of Hungarian was necessary for anyone with middle-class aspirations. Croatia was granted partial autonomy within Hungary in 1878, but continued to be dominated by its larger partner. There were also demands for greater autonomy from the Czechs in Austria, which were resisted by the German-speaking majority.

▼ Throughout the 19th century the ethnic minorities within the Habsburg, and subsequently the Austro-Hungarian, Empire did not generally seek independence. Instead they sought to gain greater local autonomy within a reformed monarchy.





RUSSIA

ROMANIA

OTTOMAN

EMPIRE

(Cluj)

**4 REVOLUTION IN THE AUSTRIAN EMPIRE 1848-49** 

Military campaign of:

Croats 1848

Austrians 1849

Russians 1849

Austrian Empire

X

Boundary of Hungary

Centre of revolution

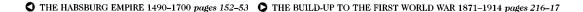
Battle with date

#### THE RISE OF SERB NATIONALISM

PRUSSIA

Bosnia, predominantly inhabited by impoverished peasants, was administered by the Austro-Hungarian Empire under terms agreed at the Congress of Berlin in 1878. It was annexed in 1908 in order to protect Habsburg trade routes to and from the Dalmatian coast. The resulting incorporation of a large number of Serbs into the empire was actively opposed by Serbian nationalists and was to contribute to the outbreak of the First World War in 1914. Following the defeat of the Austro-Hungarians in the war, the Treaty of Saint-Germain (1919) broke up the empire, granting autonomy to its constituent nations and reducing Austria and Hungary to less than a quarter of their former area. ▲ In 1815 the Austrian Habsburgs regained territory they had gained and then lost during the Napoleonic Wars. However, they were forced to give it up in the mid-19th century during the process of Italian unification, and in 1867 were persuaded to grant Hungary equal status to that of Austria.

◄ The unrest in Hungary in 1848 and 1849 was largely an expression of Magyar nationalism, and as such was opposed by those from minority ethnic groups, in particular the Croats. In 1849, with Louis Kossuth appointed president of an independent republic of Hungary, the Austrians accepted Russian assistance, offered in the spirit of the Holy Alliance, and the rebek were eventually crushed at the Battle of Timisoara.



# THE UNIFICATION OF ITALY AND OF GERMANY 1815–71



▲ In 1859, following a war waged by Piedmont and France against the Austrian Habsburgs, Lombardy was liberated from Austrian rule. The autocratic rulers of Florence, Parma and Modena were also overthrown and provisional governments set up under Piedmontese authority. France was granted Savoy and Nice by Piedmont.

In May 1861 Garibaldi answered requests for support from Sicilian revolutionaries and landed an army in western Sicily. He proceeded to rout the Neapolitan army in a series of battles and to proclaim himself ruler of the Kingdom of the Two Sicilies. The Piedmontese, anxious to unify the whole of Italy, despatched an army southwards to take the Papal States, and Garibaldi wos persuaded to hand over his authority in the south to King Victor Emmanuel II.

Venetia was ceded by Austria to Italy, following Austria's defeat of 1866 at the hands of the Prussians, whom Italy had supported. Rome and its surrounding territory was seized by Italy in 1870. mong the most important developments in 19thcentury Europe was the unification of Italy and Germany as nation-states – a process that fundamentally altered the balance of power in the continent. Although nationalist feeling had been stimulated by the French Revolution of 1789, and was originally associated with liberal ideas, unification was actually the result of diplomacy, war and the efforts of conservative elites rather than of popular action. German unification was promoted by Prussia, the most powerful German state, in order to protect its own domestic political stability; in Italy, Piedmont played this role for similar reasons.

#### ATTEMPTS TO UNIFY ITALY

The Napoleonic Wars (pages 166–67) had a dramatic effect on Italy. Napoleon redrew boundaries and introduced French political and legal ideas. At the Congress of Vienna in 1814–15 the major European powers attempted to reverse these changes by restoring deposed leaders, including members of the Habsburg dynasty, and giving conservative Austria effective control of Lombardy and Venetia in northern Italy (map 1). These developments were a major setback for Italian nationalists, who sought to remove foreign interference and unite Italy. The movement for national unification, or Risorgimento, continued to grow, despite the suppression of revolts in the 1820s and early 1830s (pages 172–73). A major figure in this movement was



▲ The Congress of Vienna in 1814–15 restored boundaries within Italy that had been lost under Napoleon's rule. It also restored members of the conservative Austrian Habsburg dynasty to power in Modena, Parma and Tuscany.

the idealist Giuseppe Mazzini, who hoped the people would overthrow their existing rulers, both Italian and foreign.

In 1848 a wave of revolutionary fervour swept the cities of Europe – including those in Italy, where the rebels attempted to dispense with Austrian domination and to persuade local rulers to introduce constitutions. King Charles Albert of the kingdom of Sardinia hoped to defuse the revolutions by expelling the Austrians from Lombardy and Venetia, but military defeats at Custozza and Novara forced him to abdicate in 1849 in favour of his son Victor Emmanuel II. In Rome, Venice and Florence republics were briefly established, but France intervened to restore Pope Pius IX to power and the Austrians reconquered Lombardy and restored the conservative rulers of central Italy.

#### THE RISE OF PIEDMONT

Moderate nationalists concluded that the best hope for Italian unification lay with Piedmont, which was economically advanced and had introduced a relatively liberal constitution. The Piedmontese prime minister, Count Camillo di Cavour, had already decided that foreign help would be needed to remove Austrian influence and achieve unification, and reached a secret agreement with Napoleon III of France at Plombières in 1858. Accordingly, when Cavour embarked on a war with Austria in 1859 France supported him; Austria was defeated and forced to cede Lombardy to Piedmont (map 2).

Piedmont's subsequent role in uniting Italy was partly a response to the actions of Giuseppe Garibaldi, one of the radicals who had created the Roman Republic in 1848. In 1860 Garibaldi led an expedition of republican "Red Shirts" (also known as Garibaldi's Thousand) through the Kingdom of the Two Sicilies, whose conservative ruler he defeated (map 2). Piedmont, anxious to preserve its constitutional monarchy, sent a force to annex the Papal States. Garibaldi then transferred the territory he had conquered to the Piedmontese king, who became head of the unified kingdom of Italy proclaimed in 1861. The remaining territories of Venetia and the Patrimony of St Peter were annexed during the subsequent ten years.

#### THE GERMAN CONFEDERATION

Before the Napoleonic Wars Germany consisted of over 300 states, loosely bound in the Holy Roman Empire. In 1806 Napoleon dissolved the empire, replacing it with a new Confederation of the Rhine comprising states in southern and western Germany, but excluding Austria and Prussia. The Confederation became a French satellite; its constitution was modelled on that of France and it adopted the Napoleonic legal code. It was dissolved after the defeat of the French at the Battle of Leipzig in 1813 (pages 166–68).

The German Confederation, created as a result of the Congress of Vienna in 1814–15, included 39 states, the largest and most powerful being Austria and Prussia (*map 3*). A *diet* (parliament), presided over by Austria, was established at Frankfurt, but plans to create a federal army and achieve constitutional harmony among the states failed.

As in other parts of Europe, 1848 saw a wave of revolutionary activity in Germany (pages 172–73). Following unrest in Berlin, the Prussian king, Frederick William IV, introduced constitutional reforms and seemed sympathetic towards German unification. Middle-class German nationalists established a parliament at Frankfurt which drew up a constitution for a future German Empire. However, they were divided over whether to pursue a "Greater Germany", to include Catholic Austria, or a smaller grouping, dominated by Protestant Prussia. The parliament fell apart in July 1849 and by the end of the year the old order had been restored in both Germany and the Austrian Empire.

Although Austria and Prussia tried to co-operate during the 1850s, Prussia was already outstripping Austria in economic terms (*pages 170–71*). In 1834 Prussia had established a Customs Union (Zollverein) that bound the economies of the north German states closely, while excluding Austria (*map 4*). Industrialization made Prussia the richest German state, and increased its military power relative to that of Austria.

German unification can be seen as the annexation by Prussia of the smaller states of the Confederation. Following Prussia's display of military strength in France in 1870–71 the southern states acceded to Prussian demands for a unified Germany.

#### THE EXPANSION OF PRUSSIA

The leading role in German unification was played by Otto von Bismarck, the Prussian Chancellor between 1862 and 1871. Bismarck, who had come to see Austrian and Prussian interests as incompatible, sought to secure Prussian influence over northern and central Germany, and to weaken Austria's position. He hoped that success in foreign affairs would enable him to control Prussia's liberals. In 1864 Austria and Prussia jointly ousted Denmark from control of the duchies of Schleswig and Holstein, but the two powers increasingly competed for control of the German Confederation. When Bismarck engineered a war with Austria in 1866 (Seven Weeks War), most German states supported Austria. Prussia, however, enjoyed advantages in military technology and defeated Austria quickly, signalling the end of the German Confederation and making German unification under Prussian leadership more likely.

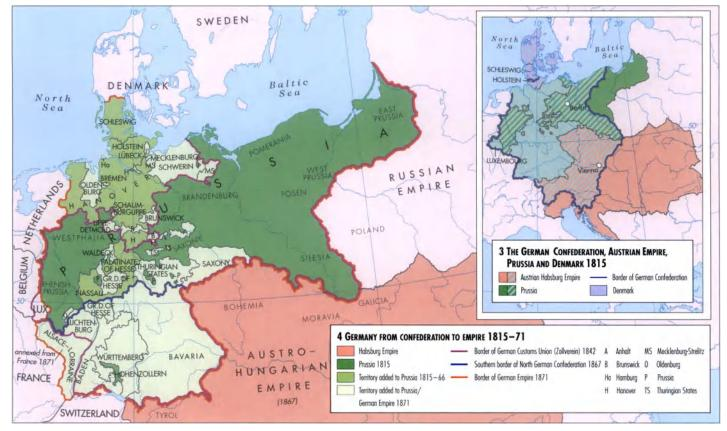
In 1867 Bismarck secured the creation of a North German Confederation (map 4). Each member state retained some autonomy, but the Prussian king, William I, became the Confederation's president, responsible for defence and foreign policy. Although the south German states were apprehensive about Prussian domination, Bismarck used their fear of the territorial ambitions of Napoleon III of France to persuade them to ally with Prussia. Bismarck needed to neutralize France if he was to achieve German unification on his terms, and he therefore provoked a war over the succession to the Spanish throne. In the resulting Franco-Prussian War (1870–71) France was decisively defeated, losing the largely German-speaking areas of Alsace and Lorraine to Prussia.

In January 1871, in the Hall of Mirrors at Versailles, the German Empire was declared, merging the south German states with the North German Confederation. The new empire had a federal constitution, leaving each state with some powers, but the Prussian king became emperor and most government posts were put into Prussian hands. With well-developed industrial regions in the north and east (*pages 170–71*), a united Germany represented a powerful new economic force in Europe.



▲ During 1870–71 the Prussians, under Kaiser William I and Chancellor Bismarck, defeated the French army and laid siege to Paris. This display of strength convinced the southern German states to join with the North German Confederation in a unified Germany – dominated by Prussia.

▼ The German Confederation was established following the end of the Napoleonic Wars in 1815. It comprised 39 German-speaking states, by far the largest of which was Prussia, and included states under the control of the Habsburg Empire.

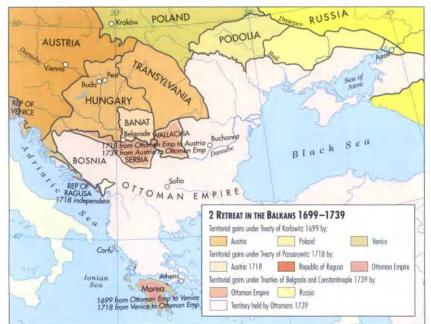


## THE DECLINE OF THE OTTOMAN EMPIRE 1683–1923

The decline of the Ottoman Empire is often said to date from the massive defeat of the Ottomans outside Vienna in 1683, but despite the territorial losses resulting from the subsequent Treaty of Karlowitz in 1699, the 18th-century Ottoman state remained the biggest political entity in Europe and western Asia (map 1). Although the effectiveness of the empire's prestige troops, the Janissaries, was weakened by increasing internal unrest, Ottoman forces were able to hold Serbia. They also got the better of their old Renaissance opponent, Venice, by recovering the Morea in 1718 (map 2).

Between 1699 and 1739 the Ottomans lost large areas in the Balkans, although they regained the Morea from Venice in 1718, and Serbia and Wallachia from the Austrian Habsburgs in 1739.

During the 18th century the major European states became more of a threat to the Ottomans. There were largescale Russian encroachments around the Black Sea in the

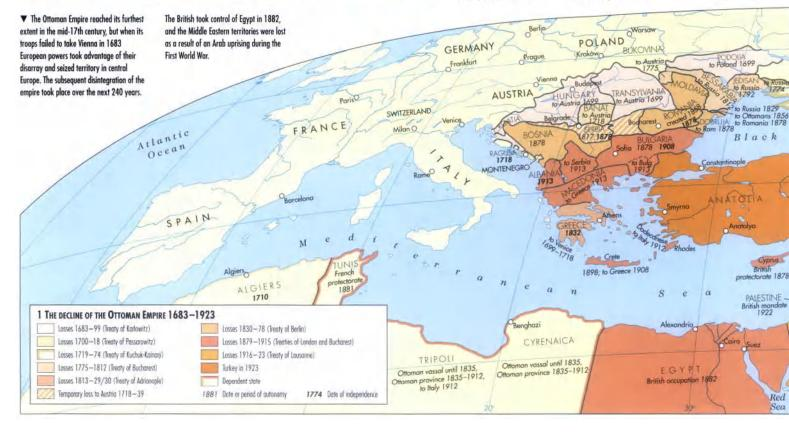


later part of the century, and in 1798 a French army under Napoleon Bonaparte made a devastating, if shortlived, surprise attack on Egypt, the empire's richest Muslim province. It was clear that the weaponry and the military capacity of the European states were moving ahead of those of their Islamic counterparts. At the same time, Europe's ideological conflicts reverberated among the Ottoman Empire's Christian subjects, encouraging bids for separatism and liberty which usually had Russian backing. Whole communities in the Caucasus switched their allegiance from the Ottoman (and Persian) states to the Russian Empire, and disaffection spread among the prosperous and previously co-operative Greeks of the empire's heartlands. In 1821 the western Greeks struck out for independence, and by 1832 they had won a mini-state (map 1).

#### THE SLIDE INTO DEPENDENCY

The Ottoman state responded to its losses with a programme of expensive remilitarization, as well as political and economic reform and development, funded precariously from what were now seriously reduced revenues. The strategy for survival was to replace the empire's traditional patchwork of cultural and religious communities with a new model Ottoman society in which there was one legal system, one citizen status and one tax rating for all. This was progressive, liberal 19th-century policy, but it attacked vested interests in the provinces and among the Muslim clergy.

The reform movement engendered a limited revival of international confidence in the Ottomans. During the Crimean War of 1853–56, British and French armies fought to defend Ottoman interests against Russian military escalation in exchange for an Ottoman commitment to equality of status for its Muslim and non-Muslim subjects. This was a deal the Ottoman state was unable to honour; twenty years after the Crimean campaign, the Ottoman authorities were still employing ill-disciplined troops to contain unruly Balkan Christians, provoking an international outery and eventually the resumption of full-scale war with Russia. Under the agreement reached at the Congress of Berlin in 1878, the region's political map was redrawn (*maps 1 and 3*). "Turkey in Europe" became a much-reduced presence.





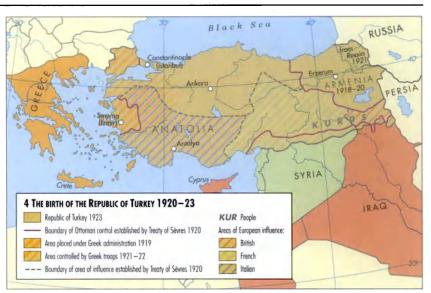
#### ▲ Following Russia's defeat of the Ottomans in 1878, the Treaty of Berlin awarded an area of the Caucasus to Russia.

This land was returned in 1921 by Bolshevik Russia to those fighting for the establishment of the Turkish Republic .

#### THE RISE OF THE "YOUNG TURKS"

The new sultan, Abdul Hamid II, swiftly shelved the constitution he had adopted as the price of survival in 1876. He ruled in the tradition of the Ottoman dynasty – as a despot. His empire had two faces: a westward-facing and cosmopolitan Constantinople, run by European-educated officials who might also be slave-owners, governing a society that faced east. The empire's political geography was now predominantly Middle Eastern, and Abdul Hamid was keen to exploit





his status as caliph (senior ruler in the Islamic world) which gave Ottoman agents access to Muslim communities worldwide, including those living under the British Raj.

Pan-Islamic policies met widespread, if covert, criticism from those within the Ottoman elite who would have preferred a state with a nationalist Turkish identity to one with a more diffuse Ottoman or Islamic facade. The empire's fault lines were exposed by a new political force: the Committee of Union and Progress (CUP), a successful, originally conspiratorial, pressure group dominated by Turkish nationalist army officers, commonly nicknamed the "Young Turks". The CUP was committed to the retention of "Turkey in Europe" and relatively dismissive of the empire's Middle Eastern provinces and peoples. In 1908 they forced the sultan to renew the long-suspended constitution of 1876, and the following year deposed him in favour of his more pliant brother.

The CUP set out with democratic ideals but found that these were incompatible with the empire's ethnic divisions. Showpiece general elections served chiefly to demonstrate the voting power of the minorities, particularly the Arabs. CUP administration survived only by becoming increasingly dictatorial, particularly when it faced a new round of territorial losses. It was in an attempt to remedy this situation that the leader of the CUP, Enver Pasha, with German military assistance, took the Ottoman Empire to war in 1914.

Between 1914 and 1916 the empire survived a series of Allied invasions (pages 218-19). Casualties were immense and the loyalty of the empire's minority populations was suspect, with thousands of Christian Armenians massacred for their pro-Russian sympathies. Apathy and disaffection among the empire's Arab Muslims was even more dangerous. In 1916 the Hashemi "sharif", governor of Mecca, raised a desert army which, allied with the British, successfully detached all remaining Arab provinces from Turkish control.

#### THE BIRTH OF THE NEW TURKEY

Post-war schemes for dismembering the empire and reducing the Ottoman sultanate to puppet status were built into the Treaty of Sèvres (1920), which the sultan's administration in Constantinople meekly accepted, thereby losing any last shred of credibility. An alternative Turkish nationalist government was set up at Ankara, led by Mustafa Kemal, later named "Atatürk" (Father of the Turks). By 1923 the Ankara regime had won diplomatic and military recognition from all its former antagonists, including the Greeks, who had been defeated by Kemal's forces in 1922.

The Sèvres agreement was replaced by the more generous Treaty of Lausanne (1923), which legitimized Ankara's right to govern an independent Turkish Republic in a region broadly corresponding to modern Turkey. The Ottoman sultanate was abolished by the treaty and the archaic caliphate followed it into extinction in 1924.

▲ The Treaty of Sèvres (1920) stripped the Ottomans of the remains of their empire, and divided Anatolia into Europear "spheres of influence", leaving only a small portion to be directly ruled by the sultan. The Greeks, who saw the Turkish defeat as an opportunity to claim territory in western Anatolia with a substantial Greek population, had dispatched troops to Smyrna in 1919. Between 1920 and 1922 their troops established a firm grip on the region. During this time, however, Turkish nationalists became increasingly organized under the leadership of Mustafa Kemal, and in August 1922 a Turkish nationalist army attacked the Greek forces and drove them from Anatolia in disarray. The other European powers, recognizing the overwhelming Turkish support for Kemal, withdrew, and the Republic of Turkey was founded in 1923.



▲ As President of Turkey (1923–38), Mustafa Kemal ("Atatürk") instigated a series of reforms that created a modern secular state from the remains of the Ottoman Empire.

### **RUSSIAN TERRITORIAL AND ECONOMIC EXPANSION 1795–1914**

▼ Between 1795 and 1914 Russia sought to expand its territory in all possible directions but met with resistance from Austria, Britain and France when it threatened their interests in the Balkans in the 1850s. Expansion to the south and east was intermittent up until the 1880s, when it was halted by British power and by internal financial difficulties. To the east, the Russian Empire extended even onto the continent of North America, as far as northern California, until Alaska was sold to the Americans for \$7.2 million in 1867. To the southeast, Russia continued to exert its influence in Manchuria and Mongolia in the early years of the 20th century, despite its defeat at the hands of the Japanese in 1905.

During the 19th century Russia continued a process of territorial expansion that had begun in the 1460s but which was now largely confined to Asia. Victory over Napoleon Bonaparte in 1815 brought the acquisition of the western part of Poland ("Congress Poland") and confirmation of earlier gains in Finland in 1809 and Bessarabia in 1812 (map 1). However, this marked the end of expansion to the west and in fact Romania soon cut its ties with Russia and in 1883 made an alliance with Germany and Austria. In the southwest the Transcaucasian territories were acquired between 1801 and 1830 and the route to them finally secured by the conquest of Chechenia – completed in 1859 – and Cherkessia in 1864.

In Central Asia, Russia seized large areas, often moving in where there was a political vacuum it could fill and perhaps resources it could exploit (although it failed to actually exploit them until the 1920s). The conquests began

**EMIGRATION TO ASIATIC** 

in the 1820s and accelerated from 1853 onwards. In 1885, however, Russian troops clashed with Afghan forces at Pendjeh and came up against another imperialist power, Britain, which sent a stern warning that Afghanistan was not for the taking.

In the mid-19th century Russia also turned its attention to the eastern end of Asia, acquiring the regions north and south of the Amur River. This enabled it to establish Vladivostok – the vital warm-water port that gave yearround maritime access to the Far East. The Trans-Siberian Railway – built between 1891 and 1904 – linked Vladivostok to Moscow, and brought the potential for trade with the Far East. It tempted Russian policymakers to take over Manchuria in order to provide a more direct route to the coast, despite warnings from economic pressure groups that they should be concentrating on expanding internal markets in Siberia. The dream of eastern expansion reached both its apogee and its catastrophe in the Russo-Japanese War of 1904–5, which resulted in a humiliating defeat for Russia. The limits of the empire were thus finally set.



#### **ECONOMIC DEVELOPMENT**

The economic development of the Russian Empire (map 2) was continuous throughout the 19th century and into the 20th century, but four periods can be distinguished. First there was slow and steady growth from 1800 to 1885, interrupted by setbacks in the 1860s when the iron industry in the Urals was adversely affected by the emancipation of the serfs. (Many who had been forced to work in the mines fled from the region on being freed.) Then, from 1885 to 1900, there was rapid government-induced growth, with a one-sided emphasis on railway building and heavy industry. Economic stagnation, prolonged by the effects of the revolution of 1905–7 (map 3), constituted the third period. The final period, from 1908 to 1914, was a time of renewed economic growth on a broader front.

It was during this last period that the big rush to emigrate to Siberia began, stimulated by the government itself, with the intention of solving the problem of land shortage in European Russia that had contributed greatly to the rural disturbances of 1905–7. Emigration to Siberia increased rapidly (graph) and the population of Siberia rose from 5.7 million in 1897 to 8.2 million in 1910. Settlement was concentrated along the Trans-Siberian Railway, which provided a link back to the west for a developing capitalist agriculture and the gold, copper and coal mines.

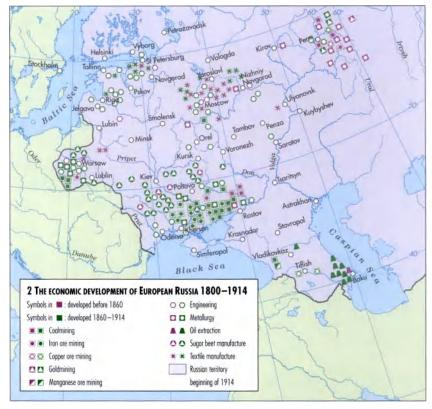
#### THE 1905 REVOLUTION

Russia's economy expanded in the 1890s with little attention to infrastructure and a complete refusal to link economic with political changes. This created tremendous tensions in the Russian social fabric, which were exacerbated by the government's repressive measures and its attempts at a gigantic foreign-policy diversion. "What we need to stem the revolutionary tide," said the reactionary, anti-Semitic Minister of the Interior Plehve in 1903, "is a small, victorious war". However, the result of the Russo-Japanese War of 1904–5 was precisely the opposite: the "revolutionary tide" nearly swept away the whole tsarist system. Only the loyalty of parts of the imperial army at the decisive moment, in December 1905, saved the situation for Nicholas II.

The revolution of 1905 (or, more accurately, 1905–7) started under liberal slogans, and indeed the demand for representative popular government on the Western model was a common denominator throughout. It developed, however, into something much more threatening than a mere change of political regime. The workers who went on strike in 1905 set up councils, or "soviets", in every major city of the Russian Empire (map 3). These institutions acted as local organs of power, initally side by side with the old authorities, and in some cases led armed revolts that aimed at the complete overthrow of the imperial government. They were to resurface in 1917, with a decisive impact on Russian and world history.

The revolution of 1905 was not simply an urban movement of Russian workers and intellectuals. Agriculture had been neglected by the state in its drive for industrialization, and since the emancipation of the serfs in 1861 it had experienced either stagnation or a slight improvement, interrupted by the dreadful famine of 1891. It is hardly surprising that the peasants lost patience. The peasant revolts of 1905–7 were the first large-scale risings since the 18th century, and they forced the government into an abrupt change of policy (the Stolypin Reforms of 1906–10). This was, however, ultimately ineffectual, since the government carefully side-stepped the peasants' major grievance: the issue of gentry landholding. The peasant movement would revive with a vengeance in 1917 (pages 222–23).

The non-Russian nationalities also revolted in 1905, demanding autonomy or independence, depending on their level of social and national maturity. These demands would also resurface in 1917, leading to the complete disintegration of the Russian Empire, although the formation of the Soviet Union in 1922 delayed the establishment of independent national states on the territory of the former Russian Empire for nearly 70 years.



▲ Industrial expansion occurred mainly in engineering, metabworking and mining, with the development of engineering around Moscow and lextraction around Baku particularly noticeable. Overall, the period 1800–1914 saw a clear shift in the centre of economic gravity from the Urals to the Ukraine and Poland. ▼ During the years of revolution, 1905–7, urban revolt was widespread across European Russia, with strikes and armed uprisings. In some cities workers organized themselves into soviets. Revolts also took place in large cities in Siberia and Central Asia, where there was a substantial Russian or Ukrainian population. Rural revolt, on the other hand, was most intense in the Ukraine and to the south of Moscow, in provinces where land was held in common by the peasants and redivided every 20 years according to family size. This led to a strongly developed sense of community, making the peasants sympathetic to socialist revolutionary agitators.



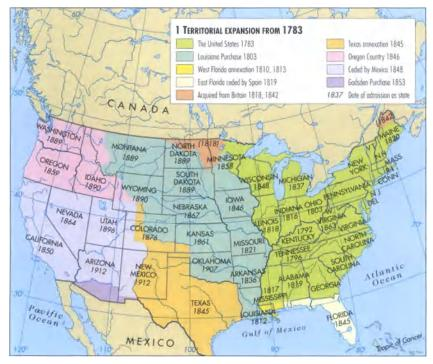
## THE WESTWARD EXPANSION OF THE UNITED STATES 1783–1910



▲ The expedition of Meriwether Lewis and William Clark in 1804–6 succeeded in its quest to find a route from the Mississippi to the Pacific. Like so many pioneering journeys in the West, it relied heavily on the local knowledge of Native Americans. Socajawea (pictured here with Clark) – a Shoshone woman who had lived with the Mandan – was particularly valuable to the venture as a translator. Throughout the 19th century American pioneers moved inexorably westwards across the Appalachian Mountains in search of good farmland and new opportunities. Either through diplomacy, conquest or purchase, millions of acres of new territory came under United States control to form the transcontinental nation that we recognize today. This enormous landmass was swiftly occupied by settlers, and as these new areas gained large populations they were admitted to the Union as states.

In 1783 the new nation extended from the Atlantic coast westwards as far as the Mississippi River (map 1). Its territory was subsequently enlarged in two great expansionist movements. Firstly, with great astuteness, Thomas Jefferson bought a great swathe of the Midwest from France in 1803 for a meagre \$15 million. The "Louisiana Purchase", as it was known, instantly doubled the size of the United States. West Florida was annexed in 1813, while under the Adams-Onis Treaty of 1819, Spain ceded all of East Florida to the United States and gave up its claim to territory north of the 42nd parallel in the Pacific northwest.

The second wave of expansion involved the acquisition of Texas, Oregon and California. In 1835 American settlers in Texas staged a successful revolt against Mexican rule, winning the Battle of San Jacinto in 1836, and the Republic of Texas was born. The Mexican War (1846–48) between the United States and its weaker southern neighbour resulted in the Treaty of Guadalupe Hidalgo (1848), which gave the United States not only California but a huge region in the southwest (map 1).

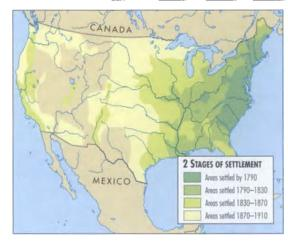


#### ▲ The United States expanded westwards to the Pacific by a series of financial deals, negotiated settlements and forcible annexations. As each new territory was colonized by American settlers and a viable government formed, it became eligible for admission to the Union as a state and entitled to representation in Congress.

For many years, Britain had contested America's claims to the Oregon Country. Its Hudson's Bay Company controlled the region but, in the face of growing American immigration in the west of the region, Britain surrendered most of the area south of the 49th parallel to the United States in the Oregon Treaty of 1846 (map 2). With the Gadsden Purchase in 1853, the United States owned all the territory of its present states except for Alaska (purchased from Russia in 1867) and Hawaii (annexed in 1898).

#### **EXPLORERS OF THE WEST**

At the beginning of the 19th century part of the impetus to venture west came from the desire to increase trade – not only with the Native Americans but also with Asia. Reports from the expedition of Lewis and Clark (1804–6) (map 3) provided valuable information about the natural wealth of



▲ Settlement took place in a number of stages, often as a result of the displacement of people from areas within the United States caused by political and economic developments. Many European economic migrants also became American pioneers.

the West. Zebulon Pike (1804–7) explored the sources of the Mississippi and visited Colorado and New Mexico, while Stephen H. Long (1817–23) investigated lands near the Red and Arkansas rivers. As well as these government agents, traders and fur trappers, such as Jedediah Smith, travelled extensively between the Missouri and the Pacific coast. It was they who opened the Santa Fe Trail between New Mexico and Missouri in 1821, while "mountain men", hunting in the Rockies in the 1820s, spread word of the riches to be found there.

#### WESTWARD MIGRATION

The American people flowed west in several distinct migration waves (map 2). The War of 1812 against Britain led to many people overcoming their fear of opposition from Native Americans and travelling westwards to find new agricultural land. Thousands of newcomers established small farms in what was known as the "Old Northwest" (now part of the Midwest). Most of the first settlers were southerners who had been displaced by the growth of the plantation system with its slave labour force. By 1830 their settlements filled southern Indiana and Illinois and were overrunning Missouri. In the following decade newcomers from the northeast settled around the Great Lakes, and by 1840 almost all the Old Northwest had been carved into states. Many pioneers had also moved into the newly acquired territory of Florida and into the land bordering the Gulf of Mexico. Most settlers here came from the southeast, looking for fields where they could grow cotton. Small farmers had been followed by large-scale planters, who brought slaves to the region - the majority from the eastern states. Once settlers had occupied the entire area, pioneers began to push beyond the Mississippi.

Many Americans believed in "manifest destiny", the idea that America was destined by God and by history to expand its boundaries over the whole of North America. After 1843, each spring, eager adventurers gathered at Independence, Missouri to organize wagon trains to travel the overland Oregon Trail across the Great Plains (map 3). This early trickle of settlement was hugely accelerated by the discovery of gold in California in 1848. When gold fever swept the nation, more than 100,000 "Forty-Niners" poured into California. Although relatively few found gold, many stayed on as farmers and shopkeepers.

Utah was settled not by profit-seeking adventurers but by Mormons searching for an isolated site where they could freely worship without persecution. The journey of the Mormons to the shores of Great Salt Lake in 1847 was one of the best-organized migrations in history.

Much of the West remained unsettled even after the frontier reached the Pacific Ocean. During the Civil War (1861-65) pioneers settled in the region between the Rocky Mountains and the Sierra Nevada, and after the war ranchers and farmers occupied the Great Plains west of the Mississippi. Cattle ranching on the open ranges involved driving herds over long distances along recognized trails (map 3), from the pasture lands to the railhead and on to market. However, the "cattle kingdom" was short-lived. The pastures became exhausted, and the Homestead Act of 1862 encouraged farmers to move from the east onto free or low-cost land. The settlers enclosed the pasture lands, barring the roving cattle herds. This settlement was greatly facilitated by the new east–west railroads (pages 186–87).

#### THE NATIVE AMERICANS

As the pioneers moved westwards they ruthlessly took over land from Native Americans and fighting often broke out (map 4). The US government sent in support for the settlers and federal troops won most encounters of the so-called Indian Wars (1861–68, 1875–90). Settlement of the West largely brought an end to the traditional way of life of the Native Americans. Farmers occupied and fenced in much of the land, and white settlers moving west slaughtered buffalo herds on which many Native Americans depended for their survival. At the same time, the federal government pushed more and more Native Americans onto reservations.

In the short period of one century, the United States expanded from being an infant rural nation confined to the Atlantic coast to a transcontinental powerhouse, with a large rural and industrial population. This territorial expansion occurred at a phenomenal speed and settlement proceeded rapidly, despite formidable physical and human obstacles. Having established its own internal empire from the Atlantic to the Pacific, the USA was now in a position to challenge European supremacy on the world stage.





▲ During the 18th century the Delaware Native Americans made a slow westward migration and in 1830 the Indian Removal Act also forced the southern tribes westward. Demands by white settlers for more land led to the establishment of Indian reservations and a series of bloody conflicts.



## THE AMERICAN CIVIL WAR 1861–65

#### **CASUALTIES OF THE CIVIL WAR**





CONFEDERATE: Total area represents 800,000



▲ The Union was able to muster many more troops than the Confederacy, and suffered a smaller proportion of casualties. Overall, 20 per cent of soldiers in the Civil War died — the majority of them as a result of disease.

▼ Although it was the issue of slavery that prompted the Southern states to secede from the Union, the situation was not clearcut, with four of the Union states — Delaware, Maryland, Missouri and Kentucky — permitting slavery. Kansas joined the Union as a free state in 1861. The American Civil War was fought between the Northern states (the Union), who wished to maintain the United States of America as one nation, and the Southern states (the Confederacy), who had seceded to form their own nation. The causes of the war included the longstanding disagreements over slavery and its expansion into the new territories, as well as conflicts over economic disparities between North and South and the division of power between the federal government and individual states.

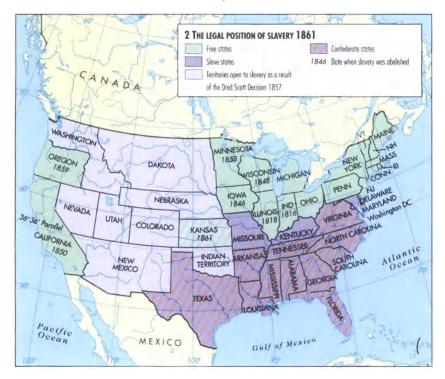
Although slavery had been a marginal issue in the founding of the Republic, abolitionists began to attack this Southern institution in the early 19th century. Following the Missouri Compromise of 1820, which forbade slavery in the Louisiana Purchase (pages 182–83) north of 36° 36', many thought that slavery would gradually die out as the tobacco industry declined. After 1830, however, the opening up of virgin lands in the Deep South to the cotton economy (map 1), coupled with the ever-increasing demand of European textile mills for raw cotton, suddenly enhanced the value of slave labour.

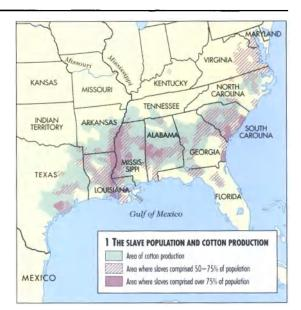
#### THE SECTIONAL DIVIDE

American politics began to divide according to sectional interests, focusing on the status of slavery in the new western territories. The Compromise of 1850 forbade slavery in California (map 2), while the Kansas-Nebraska Act of 1854 opened up these two territories to slavery – leading to much violence in Kansas.

Against this background, the Republican Party was formed to prevent further expansion of slavery, although in the controversial Dred Scott decision in 1857 the Supreme Court ruled that Congress could not exclude slavery from the territories.

The issue of slavery came to the forefront during the presidential election of 1860. The Republican candidate, Abraham Lincoln, was hostile to slavery and opposed its extension to new territories, although he had pledged not to interfere with it where it already existed. Following his election as President in 1860, however, South Carolina immediately seceded from the Union, a decision followed by Georgia, Florida, Alabama, Mississippi, Louisiana and Texas. These seven states formed the independent Confederate States of America early in 1861 and they would be joined by four more (Virginia, North Carolina, Tennessee and Arkansas) once war was declared.





▲ The census of 1860 revealed that there were nearly four million slaves in the southern United States, the majority of whom were agricultural workers. They were considered vital to the profitability of cotton production, which had expanded to meet an increased demand from the rapidly industrializing countries of western Europe.

#### THE OUTBREAK OF WAR

War broke out on 12 April 1861 when Southern forces opened fire on federal-owned Fort Sumter. Arguing that secession was illegal and that the Union must be preserved, Lincoln took this as a declaration of war. Given the South's dependence on European imports, the strategy of the North was to starve the South into submission by encirclement and blockade (map 3).

The Confederacy won some early victories in 1861–62, successfully repelling Union attempts to capture their capital at Richmond, Virginia. The Union was forced (in particular by the defeat at the First Battle of Bull Run in July 1861) to disband its militia in favour of a new army of 500,000 volunteers. As the war progressed, however, both sides were forced to introduce conscription to raise troops.

While the Union cause seemed imperilled in the east, in the southwest Union forces were successful in their attempt to seize control of the Mississippi, culminating in the capture of New Orleans, the largest city and most important port in the Confederacy. The Confederate attempt to invade Maryland in September 1862 was thwarted at the Battle of Antietam. This encouraged President Lincoln to sign the Emancipation Proclamation on 1 January 1863, which freed all slaves in the Confederacy. Although it did not apply to Union states in which slavery was still permitted (map 2), it nevertheless gave the conflict a new moral purpose: to preserve the Union and abolish slavery. Freedom for the slaves took place gradually as the Union armies moved southwards, and the Proclamation helped break down the opposition to recruitment of African-American soldiers. By the war's end, 186,000 of them had served in Union armies, albeit in segregated regiments under the command of white officers and at vastly reduced levels of pay.

As the war progressed, the Union's greater manpower and superior economic and industrial resources began to prevail. The Union victory at Gettysburg, Pennsylvania in July 1863 proved to be the major turning point. The Confederacy was never strong enough again to undertake another major offensive. The next day the Confederate garrison of Vicksburg, Louisiana, which had been besieged by the Unionists since mid-May, surrendered. Not only had the Confederacy suffered huge and irreplaceable losses in the east, but it was also now split in two, with Union troops controlling the Mississippi. The second half of 1863 saw further decisive battles in the west in the Tennessee campaign, with the Confederate forces being driven back into Georgia.



THE FIRST MODERN WAR

paigns. The first, centred on Virginia, saw some of the fiercest fighting of the war (map 3 inset), with no real victory for either side, although this war of attrition gradually depleted the human and material resources of the Confederates. In the second Union campaign Atlanta was captured, followed by General Sherman's "scorched earth" march through Georgia to Savannah and then north through the Carolinas, which caused much devastation and famine in its wake. Wilmington, the Confederate's last remaining seaport, was effectively closed down at the beginning of 1865 as a result of the Union naval blockade of Southern ports. At the outset of the war, the Confederacy had believed that the demand from Britain and France for cotton would force them to enter the war on its behalf. As the war progressed, however, the two countries decided not to risk intervention for a losing cause.

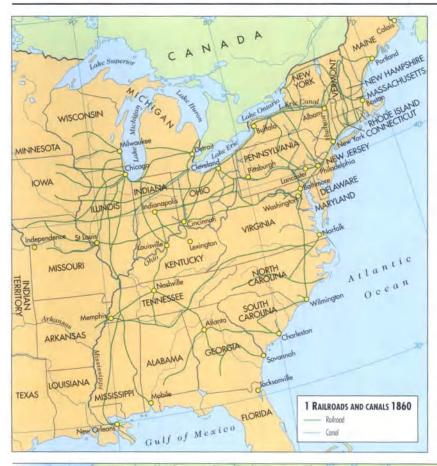
The Confederate General Robert E. Lee was forced to evacuate Petersburg and Richmond, and surrender to General Ulysses S. Grant at Appomattox Court House on 9 April 1865, effectively ending the war. By the end of May, the last Confederate forces had laid down their arms.

In many ways the Civil War was the first "modern" war. It was fought by mass citizen volunteer and conscript armies, rather than by professional soldiers. Railroads played a crucial role in the movement of troops and raw materials, while telegraphs were used for military communication as well as for virtually immediate Press reporting. The war also saw the first use of rudimentary iron-clad battleships, machine-guns, trench systems and dugouts.

The Civil War was fought at the cost of enormous loss of life (pie charts), but it had the ultimate effect of preserving the United States of America as one nation by settling the dispute over the division of power between the federal government and individual states in favour of the former. It also effectively ended the institution of slavery, although it did little to resolve the problem of race relations, which reached a climax a century later (pages 240-41). Furthermore, as the final decades of the 19th century were to reveal, the Civil War brought many economic benefits to the North, under whose leadership the United States had developed, by the end of the century, into the world's greatest industrial power.

▲ Most of the fighting in the Civil War took place on Southern territory, with the Confederates adopting defensive tactics on familiar terrain, and the Union side forced to maintain lengthy supply lines. The Union side devised the "Anaconda Plan", by which they first encircled the Southern states by land and sea, and then split them up by seizing control of the Mississippi River in the spring of 1863 and marching through Georgia in the winter of 1864-65.

# THE INDUSTRIAL GROWTH OF THE UNITED STATES 1790–1900



Distance of the 19th century the United States was transformed from a simple agrarian republic into a modern industrial nation. This process of industrialization occurred in two main phases. In the first, from 1800 to the Civil War (1861–65), developments in transportation and manufacturing, and an increase in population, resulted in a capitalist commercial economy. In the second phase a dramatic acceleration in the rate of change after 1865 led to the creation of the modern American industrial superpower.

#### EARLY INDUSTRIALIZATION

Changes in transportation provided the main catalyst for industrialization: improved national communication created larger markets and greatly facilitated the movement of goods, services and people. The earliest manifestation of this development was the laying down of hard-surfaced roads, known as turnpikes, mainly in New England and the mid-Atlantic states. During the "Turnpike Era" (1790–1820) more than 3,200 kilometres (2,000 miles) of road were constructed, the earliest being the Lancaster Pike (1794) between Philadelphia and Lancaster, Pennsylvania. The most famous turnpike, the government-financed National Road, had crossed the Appalachian Mountains from Maryland to Virginia by 1818 and reached Illinois by 1838. These roads provided an early stimulus to economic development and westward expansion.

The turnpikes were followed by advances in river and lake transportation. The first of the commercially successful steamboats started operating on the Hudson River in 1807, but these ships became more widely used further west, travelling up and down the Ohio and Mississippi rivers and

 The development of canal and railroad systems, coupled with the navigation of rivers by steamboats, enabled a two-way trade flow whereby raw materials from the west and south were transported to the east and returned as manufactured goods.



their tributaries. The steamboats stimulated the agricultural economies of the Midwest and the south by providing quick access to markets for their produce at greatly reduced prices, and enabled manufacturers in the east to send their finished goods westwards.

The first half of the 19th century also witnessed widescale building of canals. In 1816 there were only 160 kilometres (100 miles) of canal; by 1840 this figure had risen to 5,321 kilometres (3,326 miles) (map 1). The Erie Canal was completed in 1825, connecting Albany, New York to Buffalo on Lake Erie, thereby giving New York City direct access to the growing markets of Ohio and the Midwest via the Great Lakes, and to the Mississippi via the Ohio River.

The first railroad was opened between Baltimore (which funded the project) and Ohio in 1830. Other cities followed Baltimore's example, and, with the markets of Ohio, Indiana and Illinois in mind, 5,324 kilometres (3,328 miles) of track had been laid by 1840 - a figure which trebled over the next ten years. In the 1860s federal land grants encouraged railroad building to link together all parts of the nation and enable the quick and inexpensive movement of goods and people over great distances (map 1).

The introduction of the telegraph in 1837 further enhanced the speed of communication. By 1861 there were 80,000 kilometres (50,000 miles) of telegraph cable in the United States, connecting New York on the Atlantic with San Francisco on the Pacific coast.

#### **DEVELOPMENTS IN MANUFACTURING**

Alongside developments in transportation, the early 19th century also saw the transition from craftwork in homes and in small shops to larger-scale manufacturing with machines. Domestic US manufacturing began to flourish when imports were scarce during the War of 1812 against Britain. The textile industry spearheaded these developments, with Francis Lowell founding, in 1813, the first mill in North America that combined all the operations of converting raw cotton into finished cloth under one roof: a "factory" system based on machine technology. These early forms of manufacturing were concentrated in the east and mainly processed the products of American farms and forests.

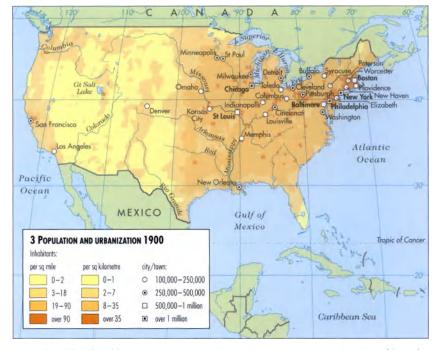
A primary factor in the industrial growth of the United States was an abundance of raw materials (map 2). In addition, the country benefited from a large and expanding labour force, which also provided a vast domestic market for industrial goods. By 1860 its population had reached 31.5 million, exceeding that of Britain.

#### INDUSTRIALIZATION AFTER THE CIVIL WAR

In 1860 American industry was still largely undeveloped. Most industrial operations were small in scale, hand-crafting remained widespread and there was insufficient capital for business expansion. This situation changed fundamentally after the Civil War (pages 184-85), with the rapid development of new technologies and production processes. Machines replaced hand-crafting as the main means of manufacturing, and US productive capacity increased at a rapid and unprecedented rate. Industrial growth was chiefly centred on the north, while the south largely remained an agricultural region.

More than 25 million immigrants entered the United States between 1870 and 1916 (bar chart). Mass immigration, coupled with natural growth, caused the population to more than double between 1870 and 1910 to reach 92 million. In the new industrialized nation great cities and an urban culture flourished (map 3).

In the late 19th century mass industrialization was stimulated by a surge in technological innovation and improved factory production methods, enabling goods to be produced faster, in greater quantity and thus more cheaply than ever before. The typewriter was introduced in 1867, followed by the cash register and the adding machine. Electricity was first used as a power source in the 1870s, while international telegraph cables and the invention of the telephone assisted communication in the latter part of the century.

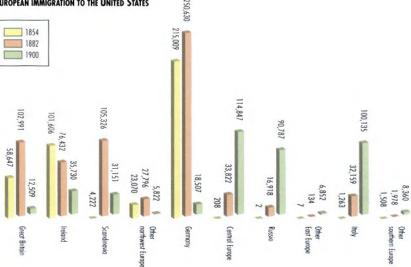


Railroad-building likewise increased at a dramatic rate, providing a great stimulus to coal and steel production and rivalling the steamboat and canal barge as a means of transportation. By the 1880s a nationwide network of railroads enabled goods to be distributed quickly and cheaply throughout the country, often over great distances from the point of production (map 2).

The highly profitable railroads provided the model for the development of the modern corporations that financed and directed this great industrial expansion. In order to eliminate cut-throat competition between companies and to encourage capital investment for further expansion and greater efficiency, enterprises were increasingly consolidated into large-scale units, often monopolies, owned by limited liability shareholders. The federal government helped to create an entrepreneurial climate in which business and trade could flourish without undue hindrance.

As a result of these developments the United States was transformed, by the end of the 19th century, from an essentially agrarian economy into a country in which half of its now culturally diversified population lived in its evergrowing cities. It had replaced Britain as the world's leading industrial power, and was thus set to dominate the global economy in the 20th century.

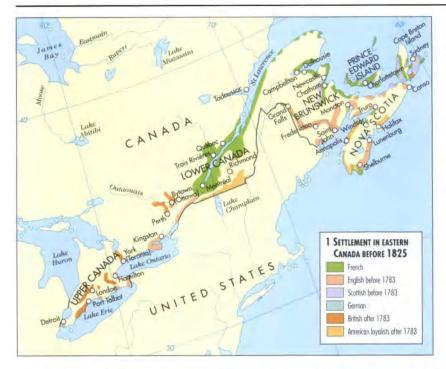
#### **EUROPEAN IMMIGRATION TO THE UNITED STATES**



▲ By 1900 the population of the United States had reached 76 million, half of whom lived in the large cities that had grown in the northern industrial region.

The pattern of migration to the United States was influenced partly by political and economic developments in Europe. Before the 1890s most immigrants came from northern and western Europe, in particular from Ireland following the Potato Famine in the 1840s, and from Germany, By 1900 the majority of migrants were from central and eastern Europe, Russia and Italy.

## THE DEVELOPMENT OF CANADA 1763–1914



▲ Since the 17th century French-speaking Canadians had largely settled along the St Lawrence River. However, in the 1770s and 1780s American Loyalists, escaping from the newly formed United States, migrated to the southwestern part of the old province of Quebec and to the British colony of Nova Scotia, necessitating the creation of another colony. New Brunswick.



▲ In 1792 Alexander Mackenzie led an expedition from Lake Athabasca to find an outlet to the Pacific Ocean. The explorers braved the rapids of the Peace and Fraser rivers before emerging on the west coast of North America at Bella Coola the following year.

Expansion west into the prairies and along the west coast during the 19th century was preceded by journeys of exploration, which were often undertaken by fur traders. The completion of the Canadian Pacific Railroad in 1885 provided a huge boost to trade across Canada, and numerous settlements developed along its route.

uring the 18th century territorial rivalry between the French and British in North America gradually increased, coming to a head in the Seven Years War of 1756-63. Although the British initially suffered defeats, their troops rapidly gained the upper hand after the appointment of General Wolfe in 1757 and by 1760 they had effectively defeated the French. France surrendered Canada to Britain in the Treaty of Paris in 1763, and Britain found itself in the unprecedented situation of having a colony with a large white population of approximately 6,500, who were non-English-speaking and Roman Catholic. The British parliament passed the Quebec Act in 1774, which greatly enlarged the territory of Quebec (pages 164-65), guaranteed freedom of religion to French Canadians (at a time when Roman Catholic subjects in Britain were effectively excluded from political participation), and recognized the validity of French civil law. These measures succeeded in securing the loyalty of the Canadians at a time of increasing discontent in the British colonies elsewhere in America. During the American Revolution (1775–83) (pages 164–65) attempts by the Thirteen Colonies first to secure Canadian support, and then to invade the region, failed.

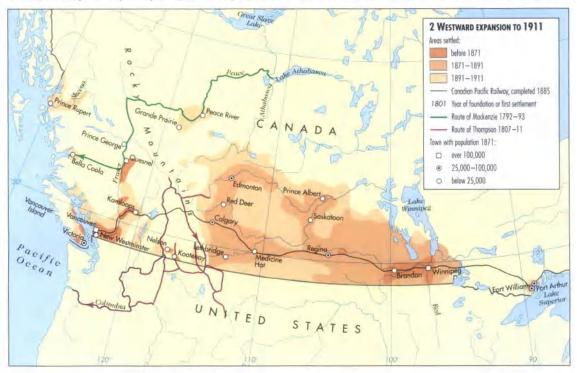
The creation of the United States of America had significant repercussions for Canada. It not only defined the Canadian–American border (with Britain giving up all land south of the Great Lakes) but also fundamentally altered the composition of Canada's population. Between 40,000 and 60,000 Americans who remained loyal to the British crown flooded into Canada during and after the war, creating the basis for Canada's English-speaking population (*map 1*).

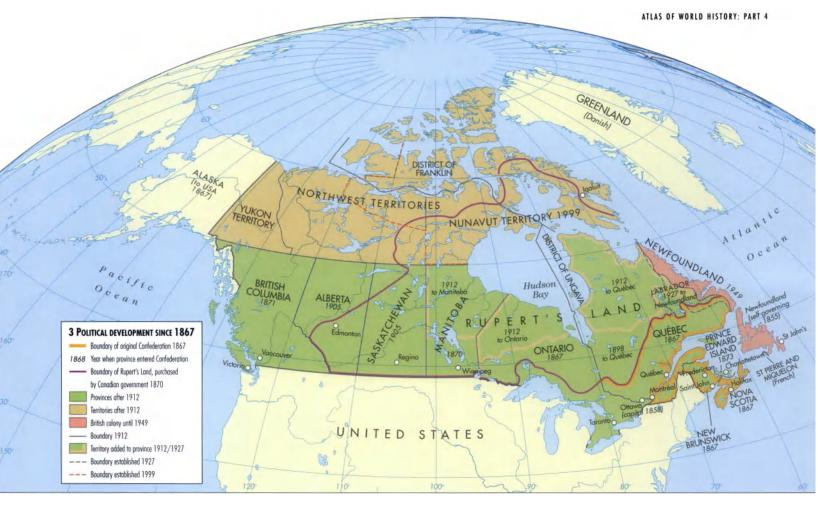
#### THE CONSTITUTIONAL ACT OF 1791

The loss of the Thirteen Colonies encouraged Britain to tighten its rule over its remaining North American possessions. Acknowledging the bicultural nature of the Canadian population and the loyalists' desire for some form of representative government, the Constitutional Act of 1791 divided Quebee into two self-ruling parts – English-speaking Upper Canada (now Ontario) and French-speaking, largely Catholic, Lower Canada (now Québee) – dominated by a British governor and an appointed legislative council. There were also significant English-speaking pockets in Lower Canada, most notably the dominant merchant class in Montreal and farmers in the eastern townships. Canadian independence was further secured when repeated American invasions were repelled in the War of 1812.

#### WESTWARD EXPANSION

Canada's survival as an independent country ultimately depended on population growth and economic development. In the east, internal communications were improved in the first half of the 19th century through the construction of roads and canals. Canada's western Pacific regions had been opened up in the last decades of the 18th century by explorers such as Alexander Mackenzie (map 2), Simon Fraser and David Thompson, with fur traders and the British Hudson's Bay Company (which also controlled vast tracts in the northeast of the country) following swiftly behind. In the central region, south of Lake Winnipeg, settlement was encouraged by the Scottish philanthropist Lord Selkirk, who set up the Red River colony for Scottish





immigrants in 1812. Two British colonies were founded on the Pacific coast: Vancouver Island (1849) and British Columbia (1858), which united in 1866.

#### FROM UNION TO CONFEDERATION

Canadian discontent with oligarchic rule led to two short rebellions in both Upper and Lower Canada in 1837 and 1838, forcing Britain to reassess how best to keep Canada within the empire and how to unite the French and English Canadians. The resulting Act of Union of 1840 combined Upper and Lower Canada into the new Province of Canada and by 1848 Canadians had gained a degree of self-government. Under this system, however, both Canada West and Canada East (formerly Upper and Lower Canada respectively) had equal representation in the province's legislative assembly. This did little to ensure national unity and encouraged political stalemate; further problems arose after 1850, when the population of Canada West exceeded that of Canada East, with the former unsuccessfully demanding representation by population.

During the 1850s and 1860s calls grew to dissolve this ineffectual union and to replace it with some form of federal government by which each part of Canada could control its own affairs while a central government protected national defence and common interests. Constitutional change was also spurred on by external events. Britain increasingly wanted Canadians to shoulder the burden of their own defence, while Canada felt increasingly threatened by fears of an anti-British American invasion during the American Civil War (1861–65) and by the reality of raids across its borders in the 1860s by Fenians (Irish Americans demanding Irish independence from Britain). After conferences in Charlottetown and Québec (1864), the British North America Act was signed by Queen Victoria in 1867.

This act created the largely self-governing federation or Dominion of Canada under the British crown, with a constitution based on the British parliamentary system. It initially comprised only four provinces (map 3), with a population of 3.5 million people, only 100,000 of whom lived west of the Great Lakes. The driving ambition of the "Fathers of the Confederation" was to unite all of the remaining British colonies in North America in order to achieve the economic and social development necessary for a viable nation, especially in the face of ongoing American expansionism.

In 1870 the government vastly extended Canadian territory by purchasing Rupert's Land from the Hudson's Bay Company (map 3); while the company retained its trading station and forts, it gave up its monopoly of the area which had long been difficult to enforce. The province of Manitoba was created in the same year, following the Red River Rebellion by settlers of mixed French and Native American ancestry, led by the métis Louis Riel. In 1871 British Columbia joined as Canada's sixth province after the promise of a transcontinental railroad (completed in 1885) linking it to eastern Canada (map 2). Similar financial incentives enabled Prince Edward Island to become the seventh province in 1873, although Newfoundland remained a proud self-governing colony until 1949.

Realizing that population growth was necessary for national survival, the Canadian government actively promoted immigration from the British Isles and the United States and, towards the end of the century, from central and eastern Europe; this once more changed the cultural and ethnic mix of Canada's population. The new settlers moved primarily to unoccupied lands on the prairies (map 2), which enabled the provinces of Alberta and Saskatchewan to be created in 1905. In 1912 the remaining parts of the former Hudson's Bay Company lands were added to Québec, Ontario and Manitoba.

#### TENSIONS BETWEEN THE BRITISH AND FRENCH

The position of French Canadians as a cultural minority within the Confederation led to ongoing tension, exacerbated by Canada's decision to send volunteer troops to fight for the British Empire in the Boer War (1899–1902). The situation reached crisis point when, in 1917, the Canadian parliament introduced conscription. Ironically, the fact that 55,000 Canadians lost their lives fighting for the empire in the First World War led ultimately to the transformation of Canada into a fully independent sovereign nation under the Statute of Westminster in 1931.

#### A Between the establishment of the original four provinces of the Dominion of Canada in 1867 and the outbreak of the First World War in 1914, the political map of Canada changed dramatically. As the population grew in the newly settled territories, provinces were created and federated to the central avvernment in Ottawa. In 1912 Manitoba and Ontario were greatly enlarged to the north, with the annexation of land from the Northwest Territories. Further boundary changes occurred in 1927, when the colony of Newfoundland was enlarged at the expense of Québec, and in 1999, when the Nunavut Territory – administered by its majority Inuit inhabitants -- was created.

## **INDEPENDENCE IN LATIN AMERICA AND THE CARIBBEAN 1780–1830**

n 1800 (map 1) few people, either in Europe or the Americas, could have anticipated that 25 years later all of Spain's mainland American colonies would be independent republics. Several colonial rebellions had occurred during the late 18th century, but they had all been defeated, and should not be interpreted as antecedents of independence. The most significant of these uprisings, in Peru, was interesting for what it revealed about the fundamental allegiances of Spanish American creoles (those of Spanish descent, born in the colonies). In 1780 a creole revolt against Spanish tax increases was superseded by an anti-Spanish rebellion among the American Indians, led by Tupac Amaru. The small minority of creoles hastily jettisoned their own protest in favour of helping the colonial authorities to suppress this revivalist Inca movement - at the cost of 100,000 lives, most of them Indian.

#### **CREOLE ALLEGIANCE**

▼ In 1800 the majority of Latin America was under Spanish control, administered by vicerovs and captains-general. The Portuguese were still in control of Brazil and the British ruled in Guiana, where they had temporarily expanded to take over the adjacent Dutch territory (now Surinam). The French had taken control of Santo Domingo from the Spanish but were to lose it in 1809. They had already lost the colony of Saint Domingue in 1804, when it became independent Haiti. The Spanish territory was rich in minerals and included Potosi. the silver-mining capital of the world, although its resources were by now on the verge of being exhausted.

The creoles' fear of the African, Indian and mixed-race peoples, who made up approximately 80 per cent of Spanish America's population in the late 18th century, meant that many of them looked to Spain to defend their dominant social and economic position. This rationale was strengthened after a slave revolt in the French Caribbean colony of Saint Domingue in 1791 led to the founding, in 1804, of Haiti, the first African-Caribbean republic in the Americas. Most creoles calculated that their interests ultimately depended on Spain, despite an expanding list of grievances against the mother country. It was not until Napoleon invaded Spain in 1808, and installed Joseph Bonaparte in place of the Bourbon King Ferdinand, that some creoles began to reconsider their options. They were presented with three main choices: to support Joseph Bonaparte; to declare allegiance to the provisional Spanish





#### ▲ Venezuelan-born Simón Bolívar was involved in two failed insurrections before his successful campaigns against the Spanish in New Granada in 1817–22, resulting in the creation of a new Republic of Gran Colombia.

During this time José de San Martín, aided by Bernardo O'Higgins, had been liberating Chile. Leaving O'Higgins behind as president of the new state of Chile, San Martín travelled north to take Lima and to attempt to liberate what was to become Peru. In 1822 he was forced to seek help from Bolivar, and in September 1822 retired from command. Bolivar subsequently completed the liberation of Peru at the Battle of Junín. In this he was aided by Antonio José de Sucre, who went on to win the final battle against the Spanish at Ayacucho in 1824.

The following year Bolivar made a triumphal visit to the region, during which he established the independent republic of Bolivia, which was named in honour of the "Great Liberator". Bolivar himself returned to Colombia but was unable to hold together the republic he had created, and in 1830 (the year of his death) it broke up into the three modern-day states of Venezuela, Colombia and Ecuador. authorities that rapidly developed in resistance to French rule in the name of Ferdinand; or to establish autonomous ruling authorities. It was the third option that was adopted by most creoles, even though they took care to emphasize that this was a temporary measure until Ferdinand regained the Spanish throne.

Creoles were, however, dissatisfied with Spanish rule on two main counts: commercial monopoly and political exclusion, both of which stemmed from attempts in the second half of the 18th century by the Bourbon kings to extract more revenue from the colonies. Spain's commercial monopoly had been tightened up, and Spanish Americans were unable to exploit legally what they perceived as lucrative trading opportunities in the British and US markets. Taxes had been increased and collection vigilantly enforced. A new system of colonial administration had been introduced that interfered with well-established informal mechanisms for allocating power and resources within Spanish American societies. Bourbon absolutism aimed to strengthen the position of peninsulares (Spaniards born in Spain) at the expense of Spanish Americans. By the end of the 18th century, creoles accounted for a far smaller proportion of the upper levels of the colonial bureaucracy than in 1750.

182

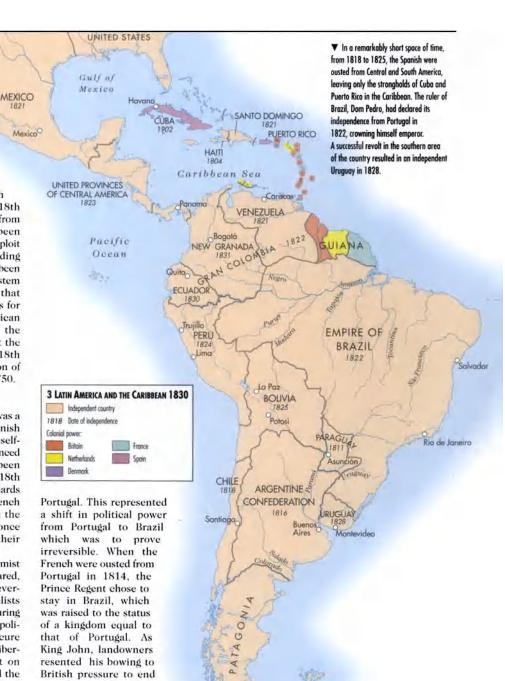
#### INDEPENDENCE FROM SPAIN

During the first two decades of the 19th century there was a gradually developing sense among elite creoles in Spanish America that their interests might best be served by selfgovernment. This redefinition of their position was enhanced by an incipient sense of national identity that had been developing within creole communities throughout the 18th century - an idea of being distinct not only from Spaniards but also from each other. The political ideas of the French Enlightenment, although probably less influential in the development of independence movements than was once thought, were certainly of importance to some of their leaders, notably the Venezuelan, Simón Bolívar.

During the 1810s, as Spain oscillated between reformist liberalism and absolutism, Spanish Americans first declared. and then fought for, their independence (map 2). Nevertheless, the battles between republicans and royalists remained fairly evenly balanced until events in Spain during 1820-21 provided the final catalyst to the creation of a political consensus among creoles that was needed to secure independence. Once it had become clear that Spanish liberalism, which returned to power in 1821, was bent on restoring the pre-1808 relationship between Spain and the American colonies, commitment to independence became widespread throughout Spanish America - with the exception of Peru, where memories of the Tupac Amaru rebellion remained vivid. Peru was eventually liberated in 1824 by Bolívar's troops, after the retreat of the Spanish had been initiated by an invasion from the south led by the Argentine José de San Martín. By 1826 the last royalist troops had been expelled from South America, and Spain's empire in the Americas was reduced to Puerto Rico and Cuba (map 3).

#### INDEPENDENCE FROM PORTUGAL

Brazil's independence was partly the result of colonial grievances, although less severe than those felt by Spanish Americans. However, in overall terms, it was even more attributable to events in Europe than was the decolonization of Spanish America. The Portuguese monarchy implemented milder versions of the Bourbon reforms in the late 18th century, but in general the local elite played a far greater role in governing Brazil than their counterparts in Spain's colonies. The main event which triggered an increasing awareness of Brazil's distinct identity was the Portuguese Prince Regent's establishment of his court in Rio de Janeiro in 1808, after he had fled from Napoleon's invasion of



rebellion. It was attempts by the Portuguese government in 1821 to return Brazil to its pre-1808 colonial status that was the main cause of its declaration of independence in 1822 under Pedro I - the region's only constitutional monarchy. Brazil was unique in that it won its independence largely without the damaging consequences of civil war and economic collapse that occurred elsewhere in the region. In Spanish America mineral production plummeted to less than a quarter of its level before its independence struggles, industrial output declined by two-thirds, and agriculture by half. Socially, independence brought relatively little change. The corporate institutions of Spanish colonialism remained intact, the Church remained strong, and militarism was strengthened. Creoles simply took over the property abandoned by fleeing Spaniards and established themselves as a new oligarchy, which regarded the masses with at least as

much disdain as their Spanish predecessors had done.



▲ Simón Bolívar was instrumental in the liberation from Spanish rule of much of South America, However, he failed in his attempts to hold together the Republic of Gran Colombia, and died disillusion

the slave trade, while

merchants were unhappy about increasing British

penetration of the Brazilian

market, but these issues were

causes of disaffection rather than

### LATIN AMERICA AND THE CARIBBEAN POST-INDEPENDENCE 1830–1914

O Belé

Do Paulo

oG

0

UNITED STATES

OF BRAZIL

1888

Mato Grosso

1870 to Brazi

Asunción

URUGUAY

1853

Montevic

1870 10 Brazil

1895 id L

1 SOUTH AMERICA 1830-1914

Confederation of Peru and

Bolivia 1836-39

1885 Date slavery abolished

Primary products

cocoa
 coffee

4-

O sugo

🕑 cereals

0

O tobocco

C copper

Z mangan

🔶 tin

Silver

nitrates

e quano

🛋 sheeo

Pr cattle

A timber

rubber

bananas

cotton

Railways 1910

PARAGUAY

1905 to Braz

Caracas

1905 M

NEZUELA

BOLIVIA

1861

ARGENTINA

1853

Rosoria

0

Falkland Islands

1833 to Brito

Cordobo

0

-

Ó

6

0

Sucre

Potos

Canal Zone

OMBIA

90-1922 to

0

War of the Pacific

> CHILE 1825

> > 2

Valparaiso

Valdivia

Santiag

PANAMA

0

PERU 1854

9

The newly independent republies of Spanish America faced formidable challenges of reconstruction in the years following their wars of independence. The first problem was territorial consolidation. Their boundaries were roughly based on colonial administrative divisions, but none was clearly defined, and nearly all Spanish-American countries went to war to defend territory at some point during the 19th century (map 1). The only nation on the continent that consistently expanded its territory at the expense of its neighbours was Brazil.

#### FOREIGN INTERVENTION

Foreign powers were active in the region throughout this period, and acted as a significant constraint on the ability of the new states to consolidate their sovereignty. Spain was 0 too weak to do much beyond defending its 0 remaining eolonial possessions, but it 0 fought two wars over Cuban independence Bahic (1868-78 and 1895-98) before US military intervention in 1898 led to the Spanish-American War and the secession of Cuba and Puerto Rico to the United States. Following a three-year military occupation Cuba was declared an independent republic, albeit with a clause in its constitution (the "Platt Rio de Ja Amendment") stipulating the right of the USA to intervene in its internal affairs. Mexico, which achieved independence in 1821 following a civil war, subsequently lost large amounts of territory to the USA. It was briefly ruled by the Austro-Hungarian, Maximilian von Habsburg, as emperor (1864-67), supported by French troops. Britain had colonies in Guiana and British Honduras, and consolidated its commercial and financial dominance throughout most of the region, especially in Brazil and Argentina.

#### ECONOMIC DEVELOPMENTS

Throughout the 19th century Latin American economies remained dependent on the export of raw materials (maps 1, 2 and 3), continuing patterns of production established in colonial times. Although there has been considerable debate about the wisdom of this policy, in practice they had little choice. The colonial powers had left behind scant basis for the creation of self-sufficient economies, and the independent states simply did not have the resources necessary for such development. Attempts were made to encourage industrialization in Mexico, Colombia and Brazil in the 1830s and 1840s, but they all succumbed to competition from European imports.

The export of primary products brought considerable wealth to Latin America, especially once the development of steamships and railways in the 1860s had modernized transportation. In the last quarter of the 19th century Latin American economies were able to benefit from the overall expansion in the world economy fuelled by European and US demands for raw materials and markets for their manufactured goods (pages 208-9). At the time it made economic sense for Latin America to exploit its comparative advantage in the world market as a supplier of raw materials. Although this strategy later proved to be flawed, it did result in rapid economic growth and a wave of prosperity among Latin American elites in what became known as "la belle époque" of Latin American development (c. 1880-1914). On the eve of the First World War, the region was producing 18 per cent of the world's cereals, 38 per cent of its sugar and 62 per cent of its coffee, cocoa and tea.

▲ In the years following independence most countries became involved in wars over their boundaries. Argentina lost the Falkland Islands to the British in 1833, but secured Patagonia in 1881. Both Peru and Bolivia lost out to Chile in the War of the Pacific in 1879, surrendering territory rich in nitrates and, in Bolivia's case, an outlet to the sea.



#### ELITIST POLITICS

Politics in 19th-century Latin America was entirely an elite affair, with electoral contests typically involving at most ten per cent of the population and dominated by rivalry between liberals and conservatives. Most of the republics had adopted liberal constitutions based on that of the United States, but these were to prove an inadequate blueprint for the authoritarian reality of Latin American politics.

The major challenge in most countries was to consolidate central state authority over remote and often rebellious areas. Until well into the 1850s local leaders, known as *caudillos*, raised armies to fight for their interests, holding sway over their followers by a combination of charisma, blandishment and brutality. In these circumstances, many liberal statesmen found themselves obliged to pursue distinctly illiberal policies. As the century wore on, Latin American liberalism, which came to power in most Latin American countries during the 1850s and 1860s, took on an increasingly conservative cast. One distinctive legacy of liberalism was an appreciable reduction in the wealth of the Catholic Church, particularly in Mexico, although liberals did not succeed in diminishing the religious devotion of the majority of the populations.

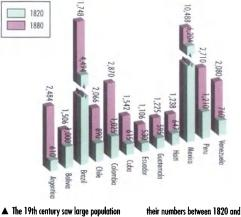
#### SOCIAL CHANGES

Conditions barely improved for the Latin American masses. Indeed, American Indians had good reason to feel that their plight had been less onerous under colonial rule, when they had at least enjoyed a degree of protection from the Spanish crown against encroachments on their communal lands. The attempts of liberal governments to turn Indian peasants into smallholders by forcibly redistributing their lands left most Indians worse off, particularly those in Mexico.

Slavery was abolished in Central America as early as 1824 (map 3), and in the Spanish South American republics during the 1850s (map 1), but it continued in Portuguese-dominated Brazil, where a weak emperor was reluctant to antagonize the powerful plantation owners. Brazil did not pass legislation to end the trade in slaves until 1850 and it took until 1888 – the year before Brazil declared itself a republic – for slavery itself to be abolished. Even in conditions of allegedly "free" labour, however, the lack of alternative work meant that many former slaves had little choice but to join a floating rural proletariat, subject to seasonal work in exchange for pitiful wages.

During the middle part of the 19th century the populations of most Latin American countries more than doubled (*bar chart*), and by the end of the century Latin America's integration into the world economy was beginning to bring about changes in the socio-economic structure which independence had not. Urbanization, industrialization and their consequences continued from the 1880s onwards. The late 19th century saw the emergence of a middle class based

LATIN AMERICAN POPULATION IN 1820 AND 1880 (in thousands)



increases in most Latin American countries. Many countries experienced a doubling of

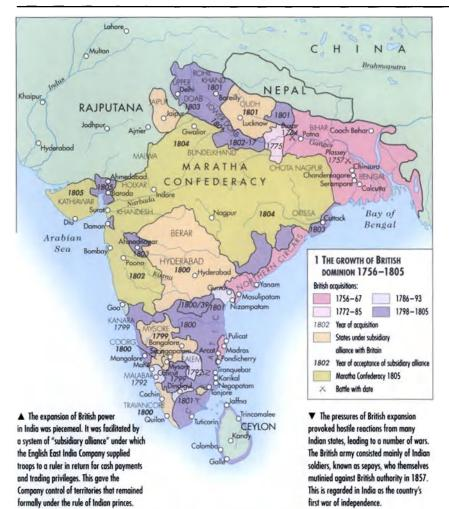
their numbers between 1820 and 1880, while the population in the economically successful Argentina quadrupled. on professionals and state bureaucrats. Trade unions among the working classes – most of which were organized by European immigrants to Argentina or Brazil – first became active during this period, and public education programmes were initiated in the larger countries. It was not until after the First World War, however, that the political consequences of all these socio-economic changes were to manifest themselves.

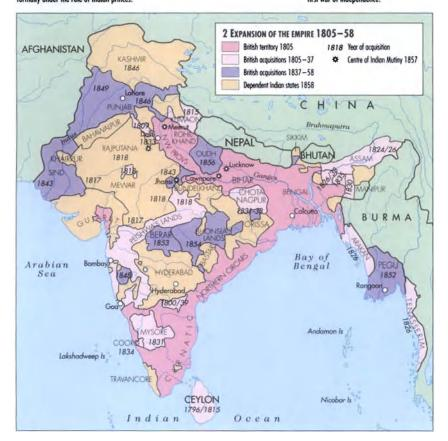


▲ Mexico was substantially reduced in size during the mid-19th century. It lost Texas to an independence movement in 1836 and California, New Mexico and Arizona after being defeated in the 1846–48 war with the United States. (Mexicans rarely need reminding that the California Gold Rush began in 1849.) Further territory was ceded in 1850 and again in 1853, as a result of the Gadsden Purchase. ▼ Most of Central America and the larger Caribbean islands had gained independence by 1910. The smaller islands remained European colonies, while the United States retained control of Puerto Rico.



### THE BRITISH IN INDIA 1608–1920





n English East India Company fleet first reached India in 1608 and, over the course of the next century, the Company developed its trade steadily around the coasts of the subcontinent. It quickly established trading posts, known as "factories", starting at Surat in 1619 and followed by Madras in 1634, Bombay in 1674 and Calcutta in 1690.

Although originally entering the "Indies" trade in pursuit of spices, the Company made most of its fortune from cotton textiles, whose manufacture was highly developed in India. However, until the second quarter of the 18th century, there was little to suggest that the British presence in India heralded an empire. Europeans in general were economically outweighed by indigenous trading and banking groups and were politically subordinate to the great Mughal Empire (pages 144–45).

The turning point, which was to lead to British supremacy in India, came only in the mid-18th century when the Mughal Empire began to break up into warring regional states, whose needs for funds and armaments provided opportunities for the Europeans to exploit. Another factor was the growing importance of the English East India Company's lucrative trade eastwards towards China, which enhanced its importance in the Indian economy, especially in Bengal.

#### BRITISH-FRENCH RIVALRY

Conflicts between the European powers started to spill over into Asia, with the French and British beginning a struggle for supremacy that was not finally resolved until the end of the Napoleonic Wars in 1815. In southern India from 1746 the British and French backed rival claimants to the Nawabi of Arcot. In the course of their conflict Robert Clive, who rose from a clerkship to command the English East India Company's armies and govern Bengal, introduced new techniques of warfare borrowed from Europe. These not only prevailed against the French but opened up new possibilities of power in the Indian subcontinent.

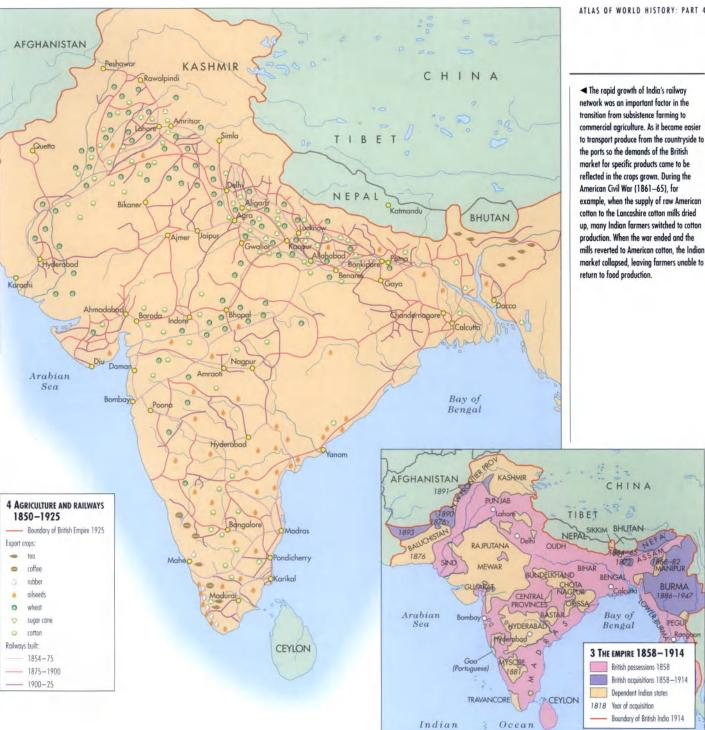
In 1756 Siraj-ud-Daula, the Nawab of Bengal, reacted to the growing pretensions of the British by sacking their "factory" at Calcutta and consigning some of their officers to the infamous "Black Hole". Clive's forces moved north in response and defeated Siraj-ud-Daula's army at Plassey in 1757 (map 1). This created an opportunity for the conversion of the Company's economic influence in Bengal into political power; the defeat of the residual armies of the Mughal emperor at Buxar in 1764 completed this process.

However, it was to take another 50 years for the British to extend their dominion beyond Bengal, and a further 100 years for the limits of their territorial expansion to be established. First, they faced rivalry from other expanding Indian states which had also adopted the new styles of warfare, most notably Tipu Sultan's Mysore (defeated in 1799) and the Maratha Confederacy (defeated in 1818). It was not until the annexation of Punjab in 1849 that the last threat to the Company's hegemony was extinguished  $(map \ 2)$ . Even after this, the process of acquisition was continued: smaller states that had once been "subsidiary" allies were gobbled up and Baluchistan and Burma were brought under British control, in 1876 and 1886 respectively, as a means of securing unstable borders (map 3). Nor was political stability within the empire in India achieved with any greater ease. Most notably, in 1857 the "Great Mutiny" of Indian soldiers in the Bengal army saw the British lose control of the central Ganges Valley and face rebellion in the heartland of their empire.

#### EFFECTS OF BRITISH RULE

The carrying forward of the imperial project in the face of so many problems was a reflection of the importance attached to India by the British. In the course of the 19th century it became "the jewel in the crown" of the British Empire, to which it was formally annexed in 1858 when the English East India Company was dissolved. Although there was little "white" settlement and most of its economy





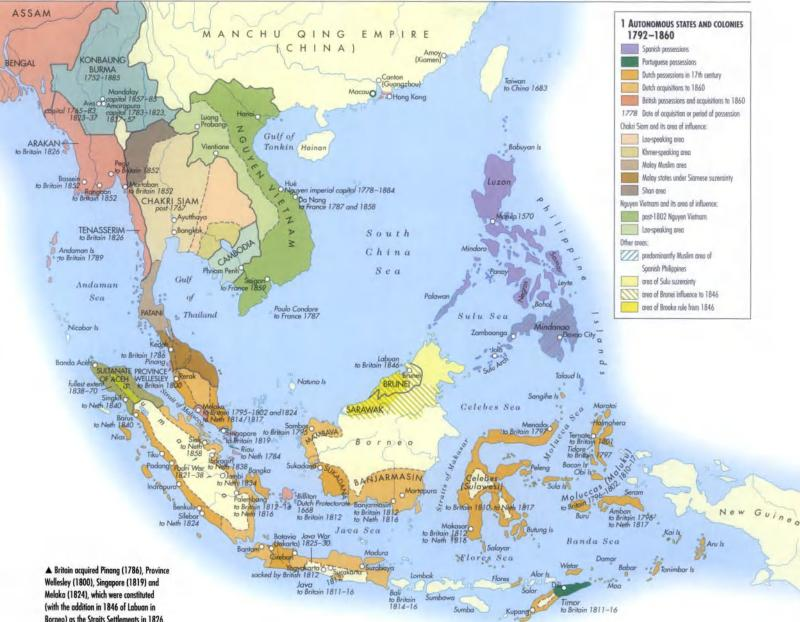
and key social institutions remained in indigenous hands, India was manipulated to yield singular advantages to Britain. Its most significant role was to supply a large army which was extensively used for imperial defence around the world. In addition, India became a captive market for the products of Britain's industrial revolution, a major exporter of agricultural commodities and an important area for the investment of British capital, especially in the rapidly expanding railway network (map 4).

What effects British rule had on India remains a controversial question. The agricultural economy grew, with expanding foreign trade and British capital providing the rudiments of a modern transport infrastructure. However, the once-great textile industry declined and few other industries rose to take its place. Ambiguity also marked British social policy. A strong imperative, especially from the 1840s onwards, was to "civilize" India along Western lines, introducing "scientific" education, a competitive market economy and Christian ethics. However, a conservative view held by some in the British administration in India warned against disturbing "native" custom. After the Mutiny, such conservative counsels won out and were reinforced by a deepening British racism, which denied equal rights to Indian subjects of the British monarch.

The reactions of Indian society to British rule were extremely mixed. Some groups mounted a ferocious defence of their traditional rights, but others responded positively to what they regarded as modernizing trends, especially taking up Western education. For such groups, the racism of the late-Victorian British and their turning away from earlier liberal ideals proved disappointing and frustrating. An Indian National Congress had been formed in 1885 to advance the cause of Indians within the empire. However, by the early 1900s it had already begun to reject the politics of loyalism and to express more fundamental objections. As the shadow of the First World War fell across the Indian landscape, the British Empire, which had succeeded in bringing India into the 19th century, was fast losing its claims to lead it through the 20th. In 1920-22, shortly after the war, Mahatma Gandhi launched the first of the mass civil disobedience campaigns which signalled the beginning of the end of British rule in India.

▲ As the frontiers of Britain's empire in India slowly stabilized, over a third of the subcontinent remained governed by Indian rulers, although the British used trade and defence agreements to exert their influence over these areas

### SOUTHEAST ASIA IN THE AGE OF IMPERIALISM 1790–1914



Borneo) as the Straits Settlements in 1826, in order to service its trade with China. Its conquests in Lower Burma following the Second Anglo-Burmese War (1852) including Pegu and the seaports of Martaban, Bassein and Rangoon - were designed to protect India's eastern frontier. Meanwhile, the victory of the Dutch over Wahhabi-influenced Muslim reformers in western Sumatra in the Padri War (1821-38) enabled them to undertake limited expansion along the east and west coasts of Sumatra. Dutch authority was established in Jambi (1834), Indragiri (1838), Singkil and Barus (1839-40), but attempts to move further north were thwarted by the combination of the resurgent power of the Sultanate of Acèh and the influence of the mainly British and Chinese merchants in the Straits Settlements.

The outbreak of the Revolutionary and Napoleonic Wars in Europe in April 1792 marked the beginning of a more intense European imperial involvement with Southeast Asia – an involvement which reached its peak between 1870 and 1914. By then nearly the whole of Southeast Asia was under European rule, the major exception being Chakri-ruled Siam (modern Thailand).

#### BRITISH, DUTCH AND SPANISH COLONIALISM

Britain's emergence as the leading commercial and seaborne power in the region was confirmed after 1795 when its naval forces, operating from Madras and Pinang in the Strait of Malacca, captured Dutch East India Company possessions throughout the Indonesian archipelago. By 1815 Britain controlled Java and the Spice Islands (Moluccas), and was soon to establish itself in Singapore (1819) and in Arakan and Tenasserim in Lower Burma following the First Anglo-Burmese War (1824–26) (map 1). Although Java was handed back to Holland in 1816, Dutch power in Indonesia remained totally dependent on British naval supremacy until the Second World War.

Commercially and militarily Britain owed much to India. British India (pages 194–95) provided the troops for its colonial conquests in Southeast Asia, and Bengal opium was the mainstay of Britain's lucrative trade with China (pages 198–99). Between 1762, when the English East India Company was granted a permanent trading post in Canton (Guangzhou), and the 1820s, when Assam tea production began, total Bengal opium exports increased 1,500 per cent from 1,400 to 20,000 chests per annum, and exports of Chinese tea tripled from 7,000 to over 20,000 tonnes. Britain's interest in Southeast Asia in this period was driven by its need to find trade goods saleable in Canton in exchange for tea, and by its desire to protect its sea lanes.

Elsewhere, before the 1860s, European expansion was slow. Dutch control of fertile Java was only consolidated following the bitterly fought Java War (1825–30), and Dutch finances only improved following the introduction of the "Cultivation System" (1830–70). This required Javanese peasants to grow each crops (mainly sugar, coffee and indigo) for sale at very low prices to the colonial government. By 1877 this had produced 832 million guilders for the Dutch home treasury, which represented over 30 per cent of Dutch state revenues. In the Philippines, Spanish power was checked in Muslim-dominated Mindanao and Sulu by the strength of the local sultans, while on the main island of Luzon, the seat of Spanish colonial authority since the late 16th century, the emergence of an educated mixedrace – Filipino-Spanish-Chinese – elite, known as the *ilustrados* ("the enlightened ones"), began to challenge the political predominance of the Iberian-born friars and the Madrid-appointed colonial administrators.

#### SOUTHEAST ASIAN RESISTANCE

The existence of newly established dynasties and kingdoms, especially in mainland Southeast Asia, complicated the task of the European colonialists. From the mid-18th century onwards Burma, Siam and Vietnam had all experienced extensive political renewal under the leadership of new dynasties. This encompassed a revitalization of Theravada Buddhism and Confucianism; the subjugation of minority populations to new state-sponsored forms of culture, religion, language and governance; the development of Chinese-run revenue farms and commercial monopolies; and the limited acquisition of Western military technology.

The principal reason for the British annexation of Lower Burma between the 1820s and 1850s was to check the expansionist policies of a succession of Konbaung monarchs. French involvement in Indochina, which began with the capture of Da Nang in 1858, was spurred by the anti-Catholic pogroms initiated by the Vietnamese emperor Minh-mang (r. 1820–41) and his successors.

The political and cultural self-confidence of the Southeast Asian rulers went hand in hand with rapid economic and demographic growth. After a century of stagnation, the exports of Southeast Asia's three key commodities (pepper, coffee and sugar) increased by 4.7 per cent per year between 1780 and 1820, with Acèh alone accounting for over half the world's supply of pepper – 9,000 tonnes – by 1824. In the same period the region's population more than doubled to over nine million. This meant that when the Europeans began to move in force against the indigenous states of Southeast Asia after 1850, they encountered fierce resistance. It took the Dutch 30 years (1873–1903) to overcome Acèhnese resistance, and when the British eventually moved into Upper Burma in

November 1885 and overthrew the Konbaung monarchy, it required another five years of sustained operations to "pacify" the remaining guerrilla fighters.

In the Philippines the energies unleashed by the emergence of indigenous resistance movements proved too much for the incumbent colonial administration. Two years (1896–98) of armed struggle by the *ilustrado*-led Filipino revolutionaries brought the Spanish administration to its knees and facilitated the intervention of the United States, which acquired the Philippines from Spain in the Treaty of Paris (December 1898). However, three more years were to pass before the military forces of the Philippine Republic were finally subdued in a series of bitter campaigns which required the deployment of over 60,000 American troops.

#### NATIONALIST MOVEMENTS

Apart from the Chakri monarchs in Siam (whose power lasted until 1932) none of the Southeast Asian dynasties survived the height of Western imperialism intact ( $m\alpha p 2$ ). Instead, new Western-educated elites emerged to take their place, eventually demanding political rights and recognition of what they saw as legitimate nationalist aspirations.

Between 1906 and 1908 the foundation of the Young Men's Buddhist Association in Rangoon and the "Beautiful Endeavour" (Boedi Oetomo) organization of Javanese medical students in Batavia (Jakarta) led to the development of more radical forms of nationalism. In Vietnam this took the form of the anti-French agitation of the "Confucian scholar activists", such as Phan Chu Trinh and Pham Boi Chau, both of whom advocated the use of violence against the colonial state. Meanwhile, Japan's victory over tsarist Russia in 1904-5 (pages 200-1) had given the lie to the myth of Western superiority. The fact that Western colonial authority rested for the most part on very small numbers of troops and armed police - 42,000 for a population of 62 million in the case of the Dutch in Indonesia - made it vulnerable both to external attack and internal subversion. The rise of Japanese militarism during this period and the emergence of increasingly well-organized Southeast Asian nationalist movements sounded its death knell.



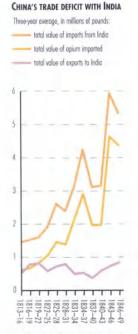
▲ Prince Dipanagara (1785–1855), leader of the Javanese forces against the Dutch in the Java War (1825–30), attempted to restore Javanese control of the island and to enhance the role of Islam. Widely revered as a Javanese "Just King", he ended his days in exile in Celebes (Sulawesi).

▼ The heyday of Western imperialism in Southeast Asia was brief, but it left a problematic legacy. The introduction by the colonialists of Western-style bureaucracies, education, capitalist means of production and communications systems – especially the telegraph (which was introduced into Southeast Asia in 1870–71), railways and steamships – led to the demise of older monarchical forms of authority and the rise of Western-educated, nationalist elites.



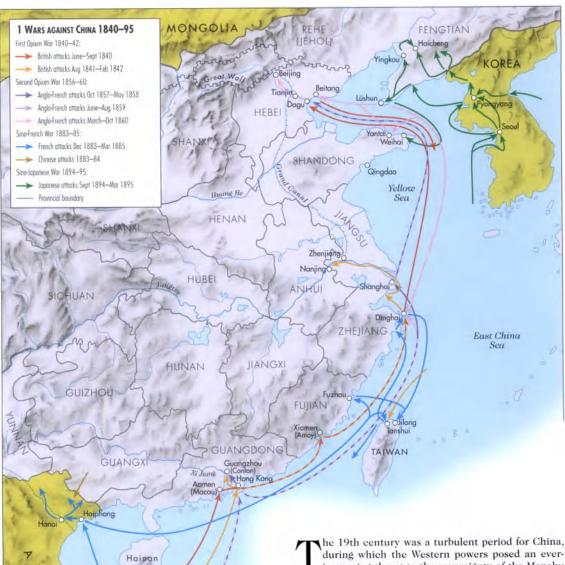
### LATE MANCHU QING CHINA 1800–1911

► The First Opium War was the British response to attempts by the Qing rulers to restrict trade to the government-monitored custom houses of Canton (Guangzhou), and to ban the damaging import of opium. British gunships bombarded Chinese ports along the full length of its coast in 1840 and again in 1841-42, even venturing up the Yangtze to Nanjing, until the Chinese agreed peace terms which allowed for the opening up of "treaty ports" (map 2). Not satisfied with the outcome, however, the British joined forces with the French in 1856 to exact further concessions in the Second Opium War. China was defeated again by the French in 1885, and lost control of Korea to the Japanese in 1895.



▲ Throughout the period 1800–37 the total value of imports from the English East India Company increased steadily, while Chinese exports remained fairly static. Opium imports grew during this period, leading the Chinese to impose restrictions and the British to use force in order to protect their market. Following the defeat of China in the Opium War of 1840–42, the value of opium imported more than doubled.

► During the Sino-Japanese War of 1894-95 the Chinese defenders were easily overcome by the more modern weaponry of the invading Japanese. As a result of its defeat, China was forced to cede the island of Taiwan to Japan.





V

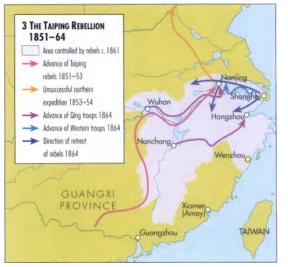
1

The 19th century was a turbulent period for China, during which the Western powers posed an everincreasing threat to the sovereignty of the Manchu dynasty. With most of South and Southeast Asia already colonized, China represented the final target in the Asian world.

China had enjoyed sizeable surpluses in trade with the West since the 17th century, exporting increasing amounts of raw materials - in particular tea, sugar and raw silk - in the face of growing competition from Japan and India. However, it had also become economically dependent on the West, as it had few precious metals and needed the inflow of silver from foreign trade to facilitate the expansion of its internal trade. In 1760 the Manchu Qing government had restricted the activities of foreign traders to just four ports, thus facilitating the collection of duties from these traders. By the late 18th century this had led to a system under which Canton (Guangzhou) was the sole port for foreign trade and all activities had to go through the governmentmonitored chartered trading houses (cohung). Westerners attempted, but failed, to persuade the Qing government to reform its restrictive policies, and it became clear that such policies could not be shaken off by peaceful means as long as Qing sovereignty remained intact.

#### THE OPIUM WARS

Western traders soon found ways to get around the *cohung* system, and smuggling was widely practised. More significantly, the British discovered an ideal commodity to sell in China: opium. In the China–India–Britain trade triangle, China's tea exports were no longer offset by silver bullion but by opium, and from the beginning of the 19th century a balance of trade rapidly developed in favour of the English



▲ During the Taiping Rebellion the Qing lost control of much of China's most fertile region, resulting in a 70 per cent drop in tax revenues. The Qing army was largely unsuccessful against the rebels, which were only crushed with the aid of Western troops.

East India Company (graph). China's hard-earned silver began to flow out in large quantities, causing severe deflation in the economy. The Manchu Qing, who did not want to see the resulting loss of tax revenue, responded by imposing a total ban on the opium trade. This triggered the invasion, in 1840, of British gunships, against which the Qing armed forces proved to be no match. The First Opium War (map 1) came to an end in 1842 when, under the Treaty of Nanjing, the victorious British secured the lifting of the ban on the opium trade and the opening up to trade of the "treaty ports" (map 2). The state monopoly was over.

The events of 1840 heralded the end of China as a world power in the 19th century. British and French allied forces extracted further concessions from China in the Second Opium War in 1856–60 ( $map \ 1$ ), while the Russians annexed around 1 million square kilometres (386,000 square miles) of Chinese Siberia north of the River Amur, and further territory in Turkestan. Furthermore, China's control over its "vassal states" in Southeast Asia was weakened when Annam became a French colony after the Sino-French War in 1883–85, and China was forced to relinquish control of Korea after the Sino-Japanese War in 1894–95 ( $map \ 1$ ).

These successive military and diplomatic defeats cost the Chinese Empire dearly in terms of growing trade deficits and of mounting foreign debts, mainly incurred by war reparations. China was forced to adopt what amounted to a free-trade policy. By the end of the 19th century a series of treaties had resulted in the country being largely divided up by the foreign powers (map 2). Although China remained technically independent, its sovereignty was ruthlessly violated – a situation that led to the anti-foreign, anti-Christian Boxer Rebellion of 1899–1901.

#### INTERNAL STRIFE

Partly as a result of the numerous concessions made to the foreign powers, there was an upsurge in nationalism and in the widespread antipathy to the Qing rulers, who originated from Manchuria and were therefore not considered "Chinese". In the struggle for their own survival, the Qing rulers leaned increasingly towards the West, relying on Western troops, for example, to help suppress the Taiping Rebellion (map 3). However, while employing the support of the West delayed the demise of the Manchu Qing government for half a century, in the long term it proved a fatal strategy. In 1911 the Nationalists, who until then had been only loosely organized, rose up in armed rebellion (map 4). The revolution began in Hankou on 10 October 1911, and although the Qing troops recaptured the city on 27 November, the movement to secure independence had by

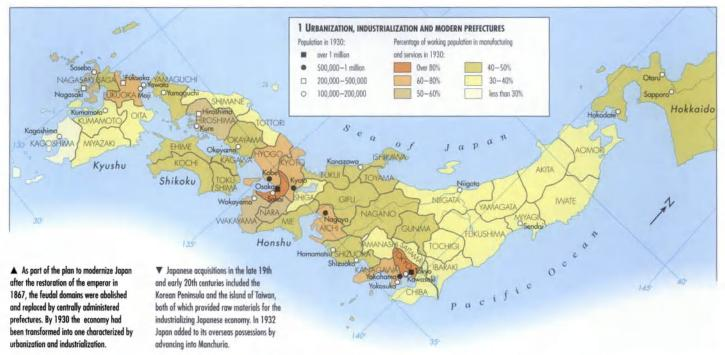




this time already spread across southeast and central China. Bowing to pressure from the Western powers, whose trading interests were likely to be disrupted by civil war, the Qing emperor signed a truce with the rebels on 18 December, which stipulated his abdication and the elevation of his general, Yuan Shikai, to the position of President. The independent provinces recognized Nanjing as their new capital, and elected the Nationalist leader Sun Yat-sen as provisional President on 1 January 1912, although he stepped down on 14 February in favour of Yuan Shikai. ▲ By the end of the 19th century China was effectively "carved up", with all its major ports and trading centres allocated by treaty to one or other of the major Western powers. In order to ensure a constant supply of goods for trading, the Western powers also exercised their influence over large areas of the Chinese hinterland. In addition, Britain was granted a lease on the territory of Hong Kong and the Portuguese gained the territory of Macau.

◄ The 1911 revolution started with the Nationalists seizing control of Hankou on 10 October. Similar uprisings in most of the major cities then followed rapidly. Only in the northeast, and in the province to the southwest of Beijing, were rebellions successfully put down by Qing troops. Following the truce of 18 December, Emperor Xuantong abdicated, and control of Beijing passed to Generol Yuan Shikai. The Nationalists subsequently established their capital in Nanjing.

## THE MODERNIZATION OF JAPAN 1867–1937





The collapse of the Tokugawa regime in 1867 initiated a period of momentous change in Japan, in which society, the economy and politics were transformed. After more than 200 years of isolation, in the 20th century Japan emerged onto the world stage as a major power.

The new leaders believed that to achieve equality with the nations of the West, Japan had to pursue an aggressive foreign policy, and for this it needed a viable and modern military capability, backed up by a modern industrial sector. It would be a mistake to exaggerate the role of the state in the transformation of Japan into a modern industrial power. However, the government played a leading role in setting the tone for change and in laying the framework within which non-government enterprises could take the initiative.

#### A NEW CONSTITUTION

The new government moved swiftly, rapidly disbanding the old caste hierarchy, abolishing the domains (*pages 140–41*), and ruling the country from the centre through a system of prefectures (*map 1*). All this was done in the name of the emperor, who had been the focus of the anti-Tokugawa movement. However, disagreement within the new ruling oligarchy, and problems in dismantling the social, economic and political structures of the Tokugawa government, meant that the new imperial constitution did not take effect until 1890. The constitutional structure arrived at involved maintaining a balance of power between the various elites: the emperor, the political parties within the diet (legislative assembly), the privy council, the military and the bureaucracy. This system remained in place until 1945, with different groups dominant within it at different times.

Democratic participation was limited. Universal male suffrage was not granted until 1925, women were barred from political life, and there were draconian restrictions on labour activity as well as on ideologies and organizations deemed to be potentially subversive. The concept of the "family state" was promoted, according to which the emperor – said to be descended from ancient deities – was the benevolent patriarch of the Japanese. Any criticism of the "emperor-given" constitution was regarded as treason.

Three emperors reigned under this constitution: the Meiji Emperor (r. 1867–1912), who became identified with the national push for change; the Taisho Emperor (r. 1912–26), who was mentally impaired and made no lasting impact; and the Showa Emperor (Hirohito), who took over as regent from his father in 1921, and reigned in his own right from 1926 until his death in 1989.

#### **MODERNIZATION OF THE ECONOMY**

In their efforts to compete with the West, Japan's leaders studied and imitated Western economies, borrowing ideas as they saw fit. The legal and penal systems and the military were all remodelled along Western lines. Financial and commercial infrastructures were "westernized", and transport networks were improved; railway mileage, for example, expanded rapidly (*map 2 and graph*). A system of compulsory education was implemented from the turn of the century. Agricultural output (based on rice) increased substantially, and then levelled off from the First World War (1914–18) onwards, but there was sustained growth in commercial agricultural products, especially silk cocoons.

Up to 1914 manufacturing remained largely focused on handicraft production of traditional products for the domestic market, which in turn enabled capital accumulation for the growth of larger-scale, mechanized production. By the end of the Meiji period, factory-based silk reeling and cotton spinning were both major export industries, and the first heavy industrial plants had been established. The First World War gave a major boost to manufacturing growth, and after 1918 the industrial structure was transformed. By 1930 the percentage of the population in many prefectures working on the land or in fishing had fallen substantially (map 1). The relative contribution of agriculture to the Gross National Product had declined dramatically. The service sector had grown, and light industry (especially textiles), while remaining crucial in exports, had been gradually overtaken by heavy industry.

During the 1920s and 1930s some industrial sectors came to be dominated by business groupings called *saibatsu*, who controlled multiple enterprises and huge assets. Some *saibatsu* came under fierce attack in the wake of the Depression (1929–33), when falling prices and general instability brought agricultural crisis in some areas, and increasing internal political conflict. Despite the growth of the Japanese economy in the 1930s, living standards were squeezed and the distribution of benefits was unequal.

#### JAPAN AND THE WORLD

One of the most pressing concerns of the new government was to rid the country of the "unequal treaties" imposed on Japan by the Western powers towards the end of the Tokugawa period. These treaties, forcing Japan to open its ports to trade with the West, had been an important contributory factor in the collapse of the Tokugawa regime. Japan eventually achieved a revision of the treaties in 1894,

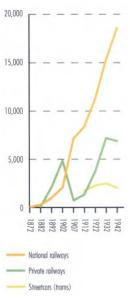


and in 1902 an alliance was concluded with Britain. Relations with her neighbours were rarely harmonious, however, as Japan gradually encroached on their sovereignty (map 3). Conflict with China over interests in Korea brought war between the two countries in 1894–95, resulting in a Japanese victory and the acquisition of Taiwan (Formosa). Tension with Russia culminated in the war of 1904–5. Although the Japanese victory was less than clearcut, it gave Japan a foothold in Manchuria and the freedom to annex Korea as a colony in 1910. In all its overseas territories, but particularly in Korea, Japanese rule was harsh. After the First World War (1914–18) the League of Nations mandated the former German colonies of the Caroline, Marshall and Mariana islands (except for Guam) to Japan.

Relations with China remained tense as Japan sought to obtain increasing concessions in the wake of the 1911 Revolution, and to strengthen her control of Manchuria, regarded by the Chinese as an integral part of China's territory (*pages 224–25*). In 1927 Japanese troops in Manchuria were involved in the murder of a leading warlord, and in 1931 engineered an "incident", in the wake of which the Japanese army, acting initially without the sanction of Tokyo, occupied the territory. The following year the puppet state of Manchukuo was established. Tension between Japan and China finally erupted into full-scale war in 1937.

◄ In the Battle of Tsushima Strait in May 1905 (map 3) the Russian fleet was overwhelmed by the Japanese under the command of Admiral Heihachiro Togo. Russian losses of men and ships vastly exceeded those of the Japanese and as a result of this humiliation, and other losses on land, the Russians conceded defeat in September 1905.

### GROWTH OF RAILWAY MILEAGE 1872-1942



▲ The nationalization of much of the railway system in 1906 more than trebled the extent of Japan's state-owned lines.

▼ The rapid development of a railway network was one feature of the dramatic changes in transport and other parts of the infrastructure that occurred from the 1870s.



### THE DEVELOPMENT OF AUSTRALIA AND NEW ZEALAND SINCE 1790

The history of both Australia and New Zealand long predates the arrival of Europeans in the late 18th century. Australia had been inhabited by its Aboriginal population for around 60,000 years, while New Zealand had been home to the Polynesian Maori (who called it Aotearoa) for around 1,000 years. During the 17th century Dutch explorers charted the western and northern coasts of Australia, and in 1642 Abel Tasman sighted Van Diemen's Land (later Tasmania) and followed the coastline of New Zealand (map 1). In 1769–70, during his first Pacific voyage, James Cook charted the coast of New Zealand and landed on the eastern coast of Australia, which he claimed for Britain.

The first British colony was founded at Port Jackson (Sydney) in January 1788, with the arrival of around 750 convicts, guarded by just over 200 marines and officers. (Over the subsequent 60 years a further 160,000 convicts would be shipped out to penal colonies established all round the eastern and southern coasts.) As the land immediately around Sydney was unsuitable for agriculture, the colony relied heavily on intermittent supplies of foodstuffs shipped out from England throughout the 1790s.

#### THE GROWING ECONOMY

Initially, economic activity in Australia was confined to whaling, fishing and sealing, but in the early 1820s a route was developed to the inland plains and, with access to vast expanses of pastoral land, newly arrived free settlers turned to sheep-rearing. The wool they exported to Britain became the basis of Australia's economy, and further colonies based on this trade were established over the next three decades in Tasmania, Victoria, Western Australia and Queensland.

The ever-increasing demand for pasture brought the settlers into conflict with the Aboriginal population. As well as seizing land and using violence against the Aborigines, the settlers carried with them alien diseases such as smallpox and influenza. These imported diseases had disastrous consequences for the indigenous population, whose numbers certainly declined (to an extent that can only be estimated) and would continue to do so until the 1930s (*bar chart*).

Large-scale immigration of non-convict, mainly British, settlers accelerated from the 1830s, as more agricultural territory was opened up (map 2). It was further encouraged by gold strikes in the 1850s. The development of overseas trade, dependent on coastal ports, and the expansion of mining industries helped to foster an increasingly urban society. Australia's population grew dramatically from 405,000 in 1850 to 4 million by the end of the century.

The Australian colonies developed political systems based on that in Britain, and most became self-governing during the 1850s. The creation of the Commonwealth of Australia in 1901 promoted freer trade between the states within this federation and facilitated a joint approach to defence. However, one of the first measures taken by the Commonwealth was to adopt the "white Australia policy", designed to exclude non-white immigrants.

#### WHITE SETTLERS IN NEW ZEALAND

New Zealand was initially treated by the British as an appendage of New South Wales. It only became a separate colony following the controversial Treaty of Waitangi in 1840, which provoked decades of conflict between the white settlers and the Maori, mainly because the treaty, which gave sovereighty to Britain, was not clearly translated for the Maori chiefs who agreed it. While the Maori population declined, the settler population grew dramatically during the second half of the 19th century. Wool and gold formed the basis of the colony's economy, and with the invention of refrigerated shipping in the 1870s the export of meat became increasingly important (map 3). Tension over land triggered the Maori Wars of 1860 to 1872, after which large areas of Maori land were sold or confiscated by the government.

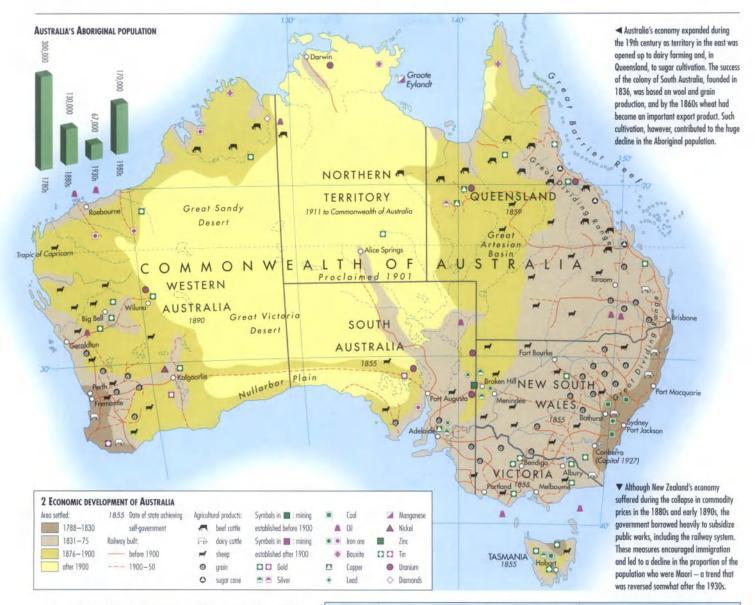
New Zealand evolved quickly to responsible government, and a central parliament, including Maori representatives, was established in 1852. By 1879 the country enjoyed almost universal male suffrage, and women obtained the vote in 1893. In 1907 New Zealand became, like Australia, a self-governing dominion within the British Empire, although its economy remained heavily dependent on British markets.

#### BREAKING TIES WITH BRITAIN

Until the 1950s both Australia and New Zealand retained close political ties with Britain, fighting alongside Britain in the two world wars. Britain's inability to defend the region adequately during the Second World War, however, encouraged both countries to enter into defensive arrangements with the United States, leading to the ANZUS Pact of 1951.



▼ Early exploration of Australia and New Zealand was confined to the coastline, which was explored and charted by James Cook in the 18th century and, at the beginning of the 19th century, by separate expeditions around Australia under the leadership of Matthew Flinders from Britain and the Frenchman Nicholas Baudin. In the mid-19th century explorers ventured into Australia's inhospitable interior. Without the survival techniques of the Aboriginal population many perished from lack of water (most famously, Burke and Wills). In New Zealand, however, Dieffenbach and Brunner both took Maori guides, who were largely responsible for the white men's survival.

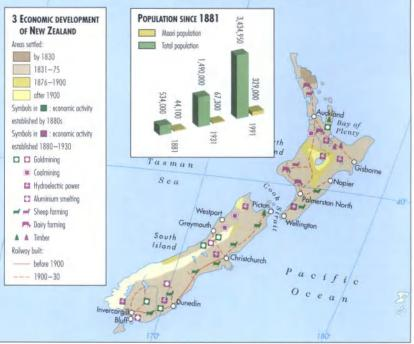


Economic ties with Britain also declined after 1945, especially once Britain joined the European Economic Community in 1973. Australia and New Zealand have increasingly focused on economic diversification and in developing ties with the United States, Japan and other countries of the "Pacific Rim" (pages 242–43).

#### MAORI AND ABORIGINAL RIGHTS

One of the most important recent political developments has been campaigns in both New Zealand and Australia to achieve fairer treatment for the Maori and Aboriginal populations. A cultural reawakening among the Maori was evident by the beginning of the 20th century (in the Ratana movement), and Maori political campaigning began in earnest in the 1920s and 1930s. Participation in the Second World War, urbanization and reviving population figures (*bar chart*) helped strengthen Maori assertiveness, and in the 1970s legislation was introduced to address grievances dating back to the Treaty of Waitangi. It took another 20 years and further protests, however, before any land was returned to the Maori, most of whom inhabit North Island.

Australia's Aborigines had begun to assert their identity and demand an end to discrimination during the 1930s, but it was not until 1967 that they won equal citizenship. In the early 1970s the federal authorities began to promote the return of land to Aboriginal communities, but although the number of Aborigines is rising, they remain the most disadvantaged sector of Australian society.



### AFRICA 1800-80

In the mid-19th century European traders operated from bases on the coast supplied with goods by the Africon trading network. In the south the dominant Zulu nation caused the dispersal of other ethnic groups throughout the region.

Madeira

ORO

athurst BUNDU

FUTA





▲ The city of Timbuktu served for centuries as a trading post for trans-Saharan caravans. By the 19th century it had declined in importance but was still a focus of curiosity for Europeans, for whom travel in the region was made dangerous by Muslim antipathy to Christians. In 1853-54 the German explorer Heinrich Barth spent some time there in the course of an extensive expedition (map 3), and the illustration above was published in his account of his travels.

Couto Melillo ALGIERS Me TUNIS anary Is Mogador O Charl TRIPOLI Gha Timbukt DARFUR KAARTA BORNO WADAI El Fasher SEGU MOSS Vanzo SUDAN SOKOTO Go ILORIN ASANTE DAHOMEY ETHLOPIA GOLD COAST Fernando Póo Cong Principe São Tomé Equato KIKUYU t the beginning of Annobón RWANDAE the 19th century the ngweg BURUNDI GWE NYAMWEZI TEKE interior of the African con-KUBAKasong tinent was little known to outsiders, although there had been contact with Kala NGONI the wider world since antiquity, espe-IMBAGALA LUNDA cially through trading activity. The MBUNDU BEMBA NGON North African coastal region was firmly integrated into Mediterranean trading Bengu systems, while well-established trans-ANGOLA BISA TO1010 Saharan trading routes (map 1), based on exchanges of slaves, salt, gold and MADAGASCAN cloth, secured the dominance of Islam NDEBELE from the north coast to West Africa. As the century progressed, trade in West Africa continued to be orientated to the north, but the Atlantic slave trade, initiated by the Portuguese in the 16th century, became an increasing focus of SWAZI ZULU economic activity. It is estimated that over 12 million slaves were despatched to the Americas between 1450 and 1870, of whom a quarter NATAL COLONY were exported during the 19th century. The

political, social and economic reverberations of European competition for slaves along the west and central African Atlantic coast extended far into the interior. Slaves were exchanged for firearms, metal goods, beads and other manufactured goods. With the formal abolition by Britain of the slave trade in 1807 (and despite the defiance by other European countries of this ban for many years after), ivory, rubber, palm oil, cloth, gold and agricultural products assumed ever greater importance as trading commodities.

In East Africa trading activities were somewhat less developed, as was urbanization and the formation of states. Nevertheless, Indian Ocean ports such as Mombasa, Bagamoyo, Kilwa and Quelimane were important in bringing Bantu-speaking Africans into commercial contact with Arabs, Indians and Portuguese (map 1). The slave trade in this region remained relatively unaffected by its formal illegality until the latter part of the 19th century.

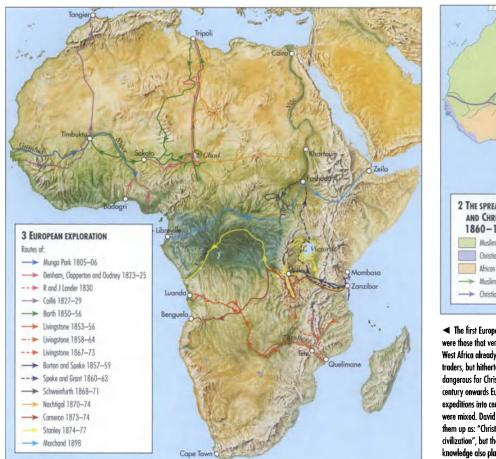
#### ENCROACHMENTS BY EUROPEANS

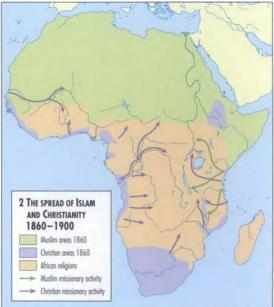
At the start of the 19th century the European presence in Africa was largely restricted to the coastal regions of northern, western and southern Africa. The French invaded the Algerian coast in 1830 and also established a

presence on the west coast. Spain had been in control of the Morocean ports of Ceuta and Melilla since the 16th century. The Portuguese were in possession of large parts of Angola and Mozambique. In West Africa, British interests were expanding into the hinterland from the slave-trading regions of present-day Sierra Leone, Nigeria and Ghana. British influence in the region was consolidated after 1807, when the Royal Navy took on the role of enforcing an end to the slave trade and merchants extended the domain of legitimate commerce. A major area of British expansion was in southern Africa, where the Cape Colony was wrested from Dutch control in 1806. The frontiers of this settler society expanded throughout the 19th century and a second British colony, Natal, in the east of the region, was established in 1845.

#### AFRICAN POLITICS

Dynamic changes occurred, sometimes intensified by European contact, at other times with little reference to encroachment from the outside. In southern Africa the mfecane migrations, occasioned by the rise of the Zulu state





◄ The first European "explorers" in Africa were those that ventured into regions in West Africa already well known to Berber traders, but hitherto considered too dangerous for Christians. From the mid-19th century onwards Europeans made expeditions into central Africa. Their motives were mixed. David Livingstone summed them up as: "Christianity, commerce and civilization", but the pursuit of scientific knowledge also played a part. ▲ During the 19th century the two main religions — Christianity and Islam competed for domination of the African interior. The Muslim religion spread south from North Africa (although the Coptic Christians held out in Ethiopia) and inland from Arab trading bases in East Africa. The Christian churches sent out missionaries from European colonies in the south, east and west of the continent, with the Catholics and Protestants vying for converts.

during the 1820s, caused a massive dispersal of population throughout the region and resulted in the emergence of several new polities or nations, such as those of the Kololo, the Ndebele, the Swazi and the Ngoni (map 1). This political turbulence was exacerbated by the arrival in the southern African interior from the 1830s onwards of migrant Boer Voortrekkers, attempting to escape control by British colonists. They sought to establish independent states, largely in territory depopulated as a result of the *mfecane*, although they came into conflict with the Zulu in Natal, most spectacularly at the Battle of Blood River in 1838. Many moved on again when the British annexed the republic of Natal in 1845.

In West Africa the advance of Islam, associated with the Fulani *jihad* of 1804, resulted in the disintegration of longestablished kingdoms, such as the Yoruba empire of Oyo and the Bambara state of Segu, though the Fulani were resisted in Borno. By the 1860s the Fulani caliphate of Sokoto was pre-eminent in the region, having absorbed much of Hausaland into its aegis.

In Egypt the autocratic modernization strategy adopted by Muhammad Ali in the early decades of the century transformed this province of the Ottoman Empire into an independent state in all but name; Egyptian authority was extended southwards and the Sudan was invaded in 1820–22 in order to secure the upper Nile and find a more reliable source of slaves.

Around Lake Victoria in East Africa, the kingdoms of Buganda, Bunyoro and Karagwe were linked by the trading activities of the Nyamwezi to the Swahili- and Arabdominated coastal region, extending outwards from Zanzibar. To the north, in Ethiopia, the ancient Christian state centred on Axum was fragmented and in disarray until the mid-19th century. Thereafter, under the leadership of John IV and Menelik II, the Ethiopian Empire underwent consolidation and expansion; Ethiopia has the distinction of being the only African state to have successfully resisted 19th-century European colonial occupation.

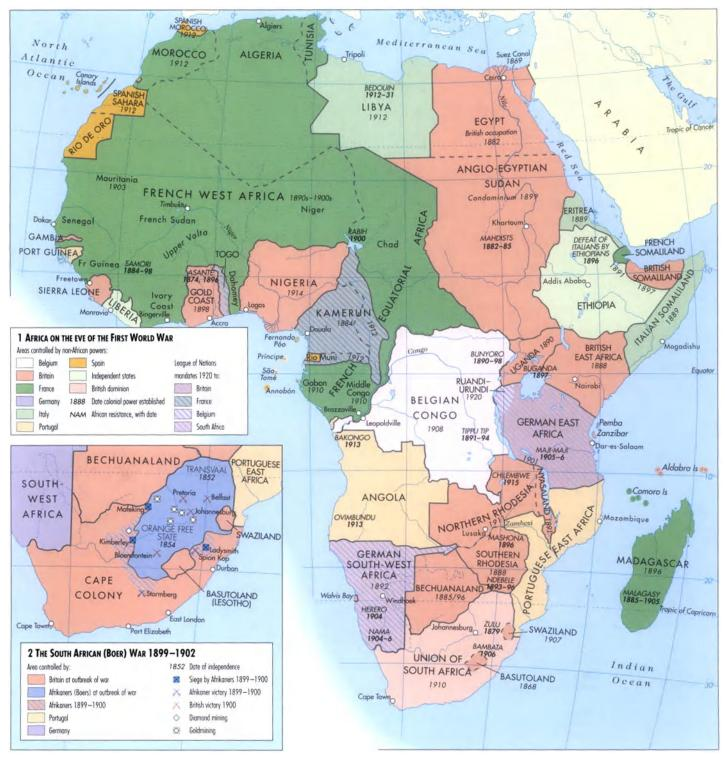
#### **RIVAL RELIGIONS**

The creation and expansion of new states and societies, whether originating from within Africa or from external forces, were accompanied by cultural change and accommodation. Religion was a key aspect of such change (map 2). In North and West Africa, conquest and the spread of Islam were closely associated, although one did not presuppose the other. Christianity had been present in North Africa from the 2nd century and, though checked by the rise of Islam, had become firmly established in Coptic Ethiopia. Efforts to convert other parts of Africa to Christianity had been led by the Portuguese from the 15th century. It was in the 19th century, however, that intense Catholic and Protestant proselytization occurred; some, indeed, see missionaries as crucial precursors of European colonialism. Christianity did not, however, replace indigenous African religious traditions in any simple manner. Adaptation and coexistence was more the norm and, in many instances. African forms of Christianity emerged that would later serve as an important ideology in mobilizing resistance to European colonialism.

#### EUROPEAN EXPLORERS

Along with trading and missionary activity, explorers played an important role in "opening up" Africa to Europe (map 3). At the start of the 19th century the interior of Africa was barely known to the outside world. Expeditions, whether motivated by scientific and geographic curiosity or the search for natural resources and wealth, attracted considerable popular interest in Europe; the exploits of travellers and explorers were celebrated both in terms of individual achievement and as sources of national pride. Among the best-known 19th-century expeditions were those that explored the sources of the Nile, the Congo, the Zambezi and the Niger. The exploration and mapping of Africa proved of considerable importance to the drawing of colonial boundaries in the late 19th century.

## THE PARTITION OF AFRICA 1880–1939



▲ The South African (Boer) War of 1899–1902 was one of the longest and costliest in British imperial history. In the initial phase the Afrikaners secured notable victories, but in 1900 their main towns were captured by the British. General Kitchener finally defeated them by burning their farmsteads and imprisoning civilians in concentration camps. In the Peace of Vereeniging (May 1902) the Afrikaners lost their independence. In 1910, however, the Union of South Africa gained independence under the leadership of the Afrikaner general Louis Botha. Between 1880 and 1914 the whole of Africa was partitioned between rival European powers, leaving only Liberia and Ethiopia independent of foreign rule (map 1). The speed of the process was bewildering, even more so when one considers that most of the African landmass and its peoples were parcelled out in a mere ten years after 1880. European competition for formal possession of Africa was accompanied by intense nationalist flag-waving and expressions of racial arrogance, contributing in no small manner to the tensions that resulted in the outbreak of the First World War.

Many explanations have been given for the partition of Africa. Some lay particular stress on economic factors: the attractiveness of Africa both as a source of raw materials

#### ▲ The partition of Africa was formalized at the Berlin Conference of 1884—85, attended by all the major European nations. It was agreed that a nation that was firmly

#### established on a stretch of coast had the right to claim sovereignty over the associated hinterland on which its trade depended for the supply of goods.

and as a virtually untapped market for finished goods during Europe's "second" industrial revolution. Others view the partition of Africa in terms of intra-European nationalist rivalry, emphasizing the prestige associated with possession of foreign territory and the ambitions of individual statesmen and diplomats. Another explanation relates to geopolitical concerns, in particular the strategic designs of military and naval planners seeking to preserve lines of communication, such as the route to India through the Suez Canal (opened 1869) and around the Cape. A variant of this theory emphasizes conditions on the ground, claiming that European powers were sucked further and further into Africa as a result of local colonial crises and trading opportunities. Technological advances (including the telegraph), as well as more effective protection against disease, facilitated the "scramble for Africa".

One of the first examples of colonists fighting for freedom from European domination occurred following the discovery of diamonds and gold in territory controlled by Afrikaner farmers (descendants of Dutch settlers, known to the British as "Boers"). Prospectors of all nationalities flooded into the region, and Britain was concerned about a possible alliance between the Afrikaners and the Germans to the west. In October 1899 the Afrikaners took preemptive action, besieging British troops massing on their borders (*map 2*). British reinforcements won several major battles, but the Afrikaners then adopted guerrilla tacties which were eventually overcome by the ruthless approach of General Kitchener.

#### **RELATIONS BETWEEN AFRICANS AND EUROPEANS**

The partition of Africa cannot be satisfactorily understood without taking into account the dynamics of African societies themselves. In some instances colonial expansion was made possible by indigenous leaders who sought to enrol Europeans as convenient allies in the struggle to establish supremacy over traditional enemies. Trading and commercial opportunities encouraged certain groups of Africans to cement ties with Europeans. Some African leaders proved adept at manipulating relationships with European powers to their own advantage, at least in the short term; elsewhere, land or mineral concessions were made to Europeans in the hope that full-scale occupation could be averted.

In a number of celebrated instances (map 1), Africans resisted the initial European colonial advance, or rose in rebellion soon after. Common informal means of resistance included non-payment of taxes, avoidance of labour demands, migration, or membership of secret religious societies. Usually, Africans sought some sort of accommodation with the advancing Europeans in order to avoid outright confrontation. Appearances are therefore deceptive: although the map indicates European possession of virtually all of Africa by 1914, in many areas control was notional. Portuguese control of Mozambique and Angola was especially tenuous. In non-settler societies and beyond major towns and centres, many Africans were more or less able to ignore the European presence and get on with their own lives.

#### LABOUR MARKETS AND TRADE

Perhaps the surest measure of the intensity of colonial rule is the extent to which Africa was integrated into the world economy (map 3). In southern Africa, the discovery and exploitation of diamonds and gold created huge demands for African labour. Migrant workers came from as far afield as Mozambique, Northern Rhodesia and Nyasaland. Demands for agricultural labour threatened the viability of independent African cultivators in the region, although in some areas – as in the case of cocoa production in the Gold Coast and Nigeria, for example – colonial systems relied on indigenous peasant cultivators, who were frequently able to prosper from their participation in export markets. Forced labour was widely used by agricultural concession companies in Mozambique and Angola, and by the rubber plantations of the Belgian Congo.

#### COMMUNICATION INFRASTRUCTURE

Railway networks werre built that linked coastal ports to the hinterland and served as a major stimulus to trade and commodity production. Railways proved particularly important for the development of mining as well as for commercial agriculture. They were also vital for the supply of labour and were crucial for the economic development of the region.

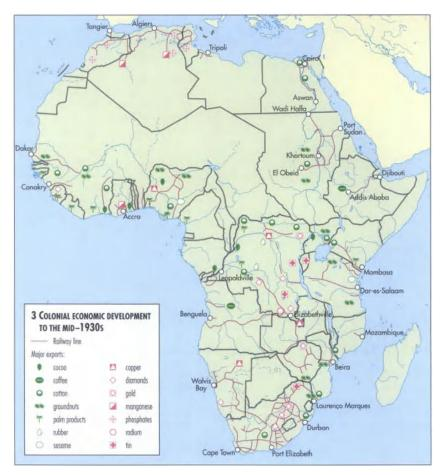
After the initial phase of railway construction, roadbuilding programmes, especially in the inter-war years, brought some of the most remote areas into direct contact with the colonial economy. The arrival of trucks stimulated the re-emergence of an African merchant class, particularly in West Africa. Rapid urbanization, a remarkable feature of the colonial era, was stimulated by the development of transport links and of internal and external trade.

#### **EDUCATION AND RELIGION**

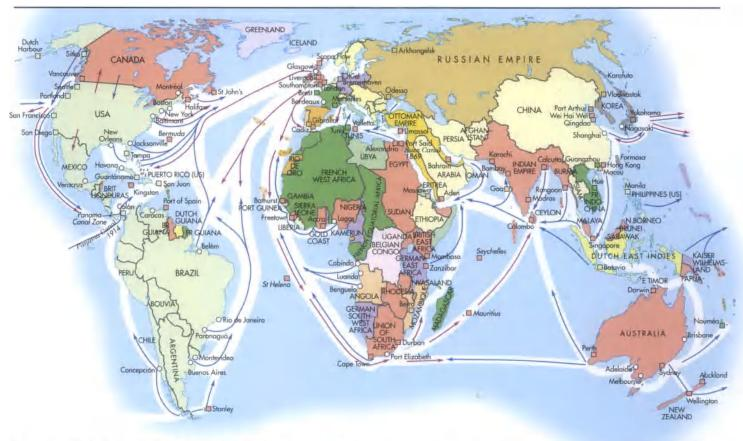
In much of colonial Africa the spread of education was closely linked to religious change. Christianity in particular underwent exponential growth. The spread of Western education, building on earlier missionary endeavours, tended to be geared to the requirements of colonial regimes – providing skilled workers, clerks and petty officials. Many Africans eagerly embraced education, often as a means of social advancement. Thus, the spread of literacy opened up new horizons and possibilities that could not easily be controlled by the colonial powers. It is striking that many of the early African nationalists were the products of mission education – men who became politicized when the opportunities opened up by their education were denied them by the inequalities inherent in colonial rule.

Education and Christianity were not, however, universally welcomed by Africans. While offering social mobility to many, these agencies also threatened the power of traditional elites. Frequently, forms of Christianity evolved which combined African belief systems and traditions with Western ones. The Bible also offered fertile ground for reinterpretation in ways that challenged European rule.

Colonialism was the source of great and profound changes: economic, political, social, cultural and demographic. Significant and wide-ranging as these changes were, however, innovations were seldom imposed on a blank slate. Rather, colonial institutions were built on existing structures and moulded according to circumstances. Far from capitulating to alien rule, many African societies showed great resilience and adaptability in surviving it. ▼ The export of raw materials from Africa affected agriculture and labour markets throughout the continent. Although mining operations and large plantations were controlled by colonists, small-scale peasant production did survive in many places and benefited from export markets. Railways were crucial to economic development, in particular for the transportation of mineral ores. Their effect, however, was mixed: because they tended to disturb more traditional forms of transport, the areas they bypassed often suffered economically.



## WORLD TRADE AND EMPIRES 1870–1914




▲ The strengthening of colonial rule was linked to a number of economic and political factors, including the need for raw materials to supply rapidly industrializing economies and the desire to find new markets for manufactured goods. The late 19th century witnessed dramatic changes, not only in the world economy but also in the relationship between the manufacturing countries and those regions of the world from which raw materials were obtained. The volume of international trade more than trebled between 1870 and 1914 (*bar chart 1*) alongside large-scale industrialization in Europe and the United States, and the spread of colonial rule, particularly in Asia and Africa. By 1913 Britain had been replaced by the United States as the world's leading manufacturing nation, but it still handled more trade than any other country (*bar chart 2*). London remained the world's leading financial centre through its operation of the international gold standard, which defined the value of the major currencies and so facilitated trade.

#### TRANSPORT AND COMMUNICATIONS

The enormous expansion of international trade was greatly helped by technological developments, especially in transport and communications. Sailing ships gave way to larger and faster steam vessels, which required coaling stations strategically placed around the globe (map 1), and merchant shipping fleets expanded to cope with the increased volume of trade. Voyages between continents were facilitated by the opening of the Suez Canal (1869) and the Panama Canal (1914). Railways also helped to increase trading activities, notably in North America and Asiatic Russia. The electric telegraph network made business transactions between continents easier (map 2). These technological developments also encouraged massive migrations, including that of 30 million Europeans who emigrated to North America during the 19th and early 20th centuries.

The creation of wealth in the industrialized countries led to growing interest in investing some of that wealth in the developing countries. By financing railway building or mining development in these areas, industrial economies helped to increase imports of food and raw materials, and to create larger export markets for their manufactured goods. Britain, France, other European countries and later the United States made substantial overseas investments



(map 2 and pie chart), and were anxious to safeguard these from political instability and from rivals.

#### FACTORS INFLUENCING IMPERIAL EXPANSION

In the late 19th century the world economy was becoming more integrated, with different regions increasingly dependent on one another. Inevitably, competition between states intensified, spilling over into the political sphere. Britain's early lead as the first industrial power was linked, by many observers, to the expansion of the British Empire from the late 18th century onwards, above all in India. Other countries tried to emulate Britain by building up empires of their own. As business conditions worsened in the 1870s and 1880s, a growing number of countries also sought to protect their home markets, imposing tariffs to limit the influx of foreign goods. The attraction of untapped markets in Africa and Asia intensified as a result.

Political factors in Europe also contributed to the growth of imperialism. National prestige was always a major consideration, but it became even more so as international rivalries heightened (*pages 216–17*). The newly formed countries of Germany and Italy, as well as the declining state of Portugal, saw the acquisition of colonies as a way of asserting their status as world powers. Overseas expansion also helped to divert attention from the domestic social problems created by industrialization and population growth. Further motivation was provided by Christian missionaries, who were effective in lobbying governments to defend their activities overseas.



▲ There was a particularly sharp increase in world trade between 1900 and 1910, with the build-up of armaments by Britain and Germany — and the associated demand for raw materials — a contributory factor.

1890

1913

187

Political and economic changes taking place within non-European societies created important opportunities for the European powers to increase their influence. Local "elites" – groups who became wealthy through trade and collaboration with European powers – often facilitated the colonization of an area. Territory was sometimes acquired in order to protect existing colonial interests from rivals, or because it was particularly valuable for strategic, rather than economic, reasons. Often, however, the colonizing powers found that in order to support a limited initial claim it became necessary to expand inland from coastal bases and establish further trade links.

Although no single factor can explain the growth of imperialism in this period, the results were nevertheless far-reaching, as evidenced by the "scramble" for overseas territories in the 1880s and 1890s. By 1914 nearly all of Africa had been divided up between the European powers – chiefly Britain, France and Germany – which had also extended their control of Southeast Asia and the Pacific. China, also highly prized by the Western powers because of the enormous potential market it represented, escaped formal partition only because the Western powers could not devise a means of dividing it that was acceptable to all of them. Even here, however, European influence was strengthened following victory for Britain and France in the "Opium Wars" of 1840–42 and 1856–60 and the opening of "treaty ports" (pages 198–99).

The European powers were not alone in their enthusiasm for overseas expansion. After defeating Spain in the war of 1898, the United States inherited many of the former Spanish colonies, notably the Philippines and Puerto Rico. Japan, too, lacking economic resources to fuel its rapid modernization, increasingly looked to China and Korea. It was the Europeans, however, who gained most from this phase of imperialism. By 1914 the British Empire covered a fifth of the world (map 1) and included a quarter of the world's population, while the second-largest empire, that of France, had expanded by over 10 million square kilometres (4 million square miles) since 1870.

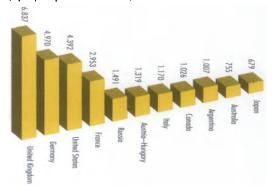
Although this phase of activity generated great tension among the colonial powers, aggravating their already existing mutual suspicions and feelings of insecurity, it was accomplished without direct conflict between them. (The partition of Africa, for example, was largely the result of diplomatic negotiation at the Berlin Conference of 1884–85.) The actual process of laying effective claim to territories was, however, often accompanied by extreme violence against indigenous populations, in campaigns of so-called colonial "pacification".

#### THE CONSEQUENCES OF COLONIAL RULE

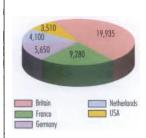
Imperial control had far-reaching consequences for the new colonies. Their economies became more dependent on, and more vulnerable to, fluctuations in international trade. Transport and other infrastructures tended to be developed to meet the needs of colonial, rather than local, needs. Artificial colonial boundaries frequently included different ethnic or linguistic groups, sowing the seeds of future divisions. Initially, the social and cultural impact of colonial rule was limited, but Western education, medicine and religion eventually led to a devaluing of indigenous cultures. Although the colonial powers lacked the resources to employ force on a routine basis, they maintained their dominance of a region by repeated assertions of their superiority, alliances with local interest groups and occasional displays of firepower.

#### 2 THE VALUE OF FOREIGN TRADE 1913

(exports plus imports in millions of dollars)



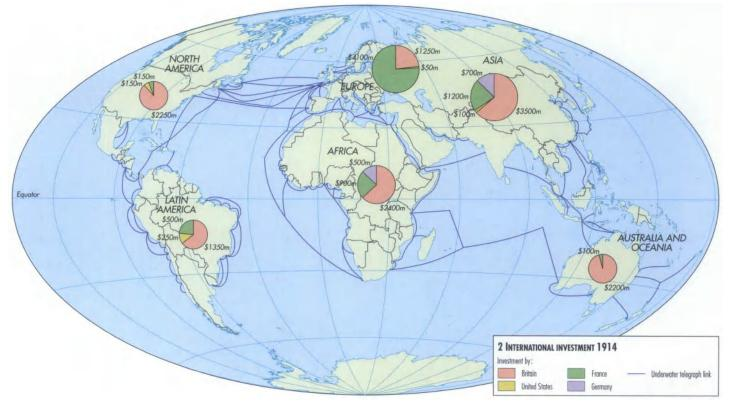
#### FOREIGN INVESTMENT IN 1914 (in millions of dollars)



▲ European overseas investment was considerable. Its aim was to ensure a continuing supply of raw materials and to stimulate new markets for finished products. The United States, which was less reliant on overseas trade, made a comparatively small investment given the size of its manufacturing output.

◄ In 1913 the United Kingdom was still the largest trading economy, with Germany second. The United States was by this time the world's leading manufacturer, but with its rich supplies of raw materials and enormous internal market it had less need for external trade.

▼ By 1914 an extensive intercontinental telegraph network facilitated the conduct of overseas business and enabled stock markets to communicate with each other. European nations not only invested in their colonial possessions in Africa and Asia, but also in projects in North and South America and in other European countries.



### WORLD POPULATION GROWTH AND URBANIZATION 1800–1914

▼ Population growth in the 18th and 19th centuries was unevenly distributed. Europe's population trebled, with Britain experiencing a near fourfold increase. The United States saw the most spectacular growth, caused by settlers flooding into the country, although the number of Native Americans, already decimated by war and foreign diseases, continued to decline.

High population growth around the world was matched by the development of large conurbations. In 1800 there were some 40 cities in the world with a population of between 100,000 and 500,000, of which nearly half were in Asia. By 1900 many of these had more than doubled in size and new cities had sprung up in the United States. There were now about 80 cities with a population of between 250,000 and 500,000, but only just over a fifth of these were to be found in Asia. It is estimated that between 1500 and 1800 the world's population more than doubled, from 425 to 900 million. Then, from around 1800 the rate of increase began to accelerate so that the world's population almost doubled in just 100 years, reaching over 1,600 million in 1900. This dramatic increase was unequally distributed around the world (map 1). In some regions it was caused by a a higher birth rate, in others by a decline in the death rate, but in most cases it was due to a combination of the two.

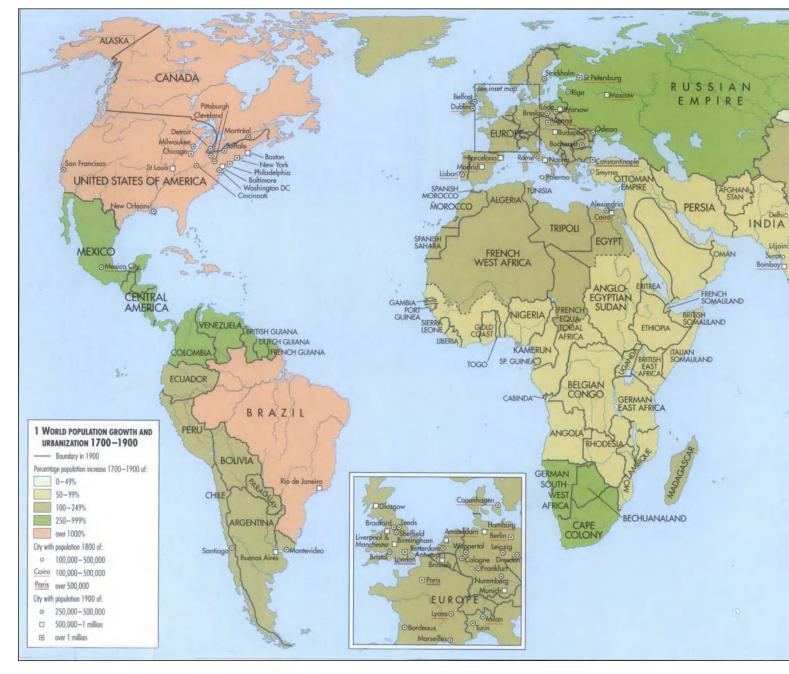
#### FACTORS CONTRIBUTING TO POPULATION INCREASE

The birth and death rates in each country were affected by a range of socio-economic factors. One of the main ones was the increasing supply of food, which reduced the number of people dying from malnutrition, and improved people's overall health, causing them to live longer. The Agricultural Revolution in 18th-century Europe had led to the use of more efficient farming techniques, which in turn had increased food production. The expansion of the international economy and improvements in transport also contributed to improved food supplies by enabling large quantities of cheap food to be transported from North America and elsewhere to Europe.

Industrialization was another major factor in the population growth of the 19th century. Although initially it created a new urban poverty, in most industrial countries the living standards of the working classes rose from the mid-19th century onwards as new employment opportunities became available. Medical advances made childbirth less dangerous, and the increasing use of vaccination helped prevent major epidemics. While in western Europe the use of birth control led to a drop in the birth rate from the 1880s onwards, at the same time birth rates in Asia began to rise.

#### **INTER-CONTINENTAL MIGRATION**

One consequence of the rise in population was an unprecedented intercontinental migration of people (map 2). Although it is usual to distinguish between "voluntary" migrants – including those seeking improved economic prospects – and "involuntary" migrants – such as those ensnared in the slave trade – for many individuals the motives for emigrating were mixed. They might involve both



"push" factors, such as poverty at home, and "pull" factors, such as the availability of work in the country of destination. Between the 1880s and the outbreak of the First World War in 1914 around 900,000 people entered the United States alone each year, the majority settling in the industrializing north and east of the country (*pages 186–87*). Before the 1890s most of these migrants came from northern and western Europe, but subsequently the majority came from central and southern Europe. Europeans were particularly mobile during this period, settling not only in the United States but also in Latin America, Canada, Australasia, South Africa and Siberia.

Migration on this unprecedented scale was facilitated by the revolution in transport, which substantially reduced the cost of transatlantic travel, and by the investment of European capital overseas, which created opportunities for railway building and economic development. Chinese migrants settled in Southeast Asia, Australia and the United States, to work in mines and plantations or to build railways. Pressure on resources in Japan also led many of its citizens to emigrate to Manchuria and the Americas.





#### INCREASING URRBANIZATION

In addition to witnessing a large increase in overall population levels, the period 1800-1914 saw an increasing concentration of the world's population in cities (map 1). This was due both to population growth and, especially in Europe and the United States, to the development of new industries in the towns. At the same time, technological change in agriculture, particularly in Europe, led to a contraction in the demand for labour in rural areas.

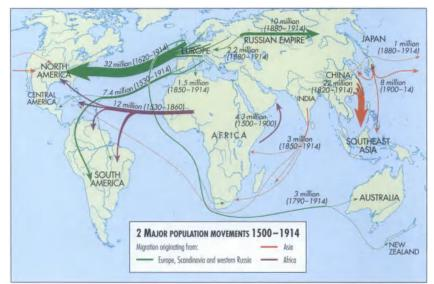
At the beginning of the 19th century the country with the most rapid rate of urbanization was Britain, with 20 per cent of the population of England, Scotland and Wales living in towns of over 10,000 people (as against 10 per cent for Europe as a whole). By 1900 around 80 per cent of Britain's population lived in towns of over 10,000 people, and London's population had increased to over 5 million. However, despite the fact that by 1900 many large cities had developed around the world, the majority of people still lived in rural areas.

Urban infrastructures were often unable to meet the new demands being made on them, leading to inadequate housing stock, water supplies and sewage disposal. Such conditions were a factor in the cholera epidemics that affected many European and North American cities from the 1840s to the 1860s. As a result, measures to improve public health were introduced in the 1850s, and the last major European outbreak of cholera was in Hamburg in 1892. Improvements in transport, especially in the railway system, encouraged the building of suburbs, which greatly eased the problem of urban overcrowding. Rapid industrialization gave rise to urban growth that was frequently uncontrolled and unplanned. The overcrowded housing that resulted often led to squalor and disease.

▼ As the wider world became known to Europeans, many of them left their native countries in search of a better life for themselves and their families. The earliest of these European migrations was to the Americas. Around 30 million people left Europe between 1815 and 1914 bound for the United States, driven across the Atlantic by rising unemployment at home in times of economic depression and, in the case of ane million frish emigrants, the disastrous potato famine of the mid-1840s.

Sometimes migrants left Europe in order to avoid persecution of various forms, as was the case with the Russian Jews, who from the 1880s were the target of officially encouraged pogroms. Later European settlers headed for South Africa and beyond, to Australia and New Zealand. Elsewhere in the world millions of Chinese and Japanese migrated in search of work, the majority to Southeast Asia but a sizeable number to the west cast of North America.

The slave trade caused a massive involuntary migration of Africans to the Americas and also to Arabia.



### 20<sup>TH</sup> CENTURY AND BEYOND

The 20th century is often portrayed as a time of barbarism, when increasingly powerful weapons killed on an enormous scale, oppressive dictatorships flourished and national, ethnic and religious conflicts raged. Yet it was also a time when people lived longer, were healthier and more literate, enjoyed greater participation in politics and had far easier access to information, transport and communication networks than ever before.



The world in 1900 was dominated by the nation-states of Europe, of which the most powerful were Britain, France, Russia, Austria-Hungary and Germany. The country with the greatest industrial output in 1900 was the United States, which for the first half of the century chose to remain outside the struggle for supremacy between the European nations. Power, however, increasingly shifted away from Europe. The colonial empires which underpinned it disintegrated and the



United States became the leading world power in the second half of the century.

The first half of the century was dominated by the Russian Revolution of 1917 and the two world wars. The wars resulted in unprecedented numbers of casualties. Eight and a half million people died fighting in the First World War of 1914-18, with perhaps up to 13 million civilians dying from the effects of war. During the Second World War as many as 60 million people are believed to have died, a quarter of whom were killed in Asia and the Pacific (map 1). Of the total number of casualties in the Second World War it is estimated that half were civilians. The scale of the killing was largely due to the increasingly lethal power of weaponry. This reached so terrifying a peak with the invention and use of the atomic bomb at the end of the Second World War that thereafter the major powers sought to prevent local conflicts from escalating into major international wars.

#### THE COLD WAR

After 1945 there was no reduction in bitter international conflict, but it took a new form. The war in Europe was fought by an alliance of the communist Soviet Union with the capitalist states of Europe and the United States against the fascist regimes in Germany and Italy. Following the defeat

▼ The devastating Japanese attack on the US fleet in Pearl Harbor, Hawaii, on 7 December 1941 marked the point at which the Second World War became a truly global conflict.

The two world wars were responsible for perhaps more than 80 million deaths. The First World War was essentially a European territorial dispute

which, because of extensive

European empires, spread as far afield as Africa and Southeast

Asia. The Second World War also started as a European conflict,

but spread to the Pacific when

Japan seized territory. In the inter-war period disputes broke out over territory in South

America and East Asia, but

colonial powers to become

elsewhere the reluctance of the

embroiled in territorial disputes

maintained an uneasy peace.

of fascism, the United States and Soviet Union emerged as bitterly opposed superpowers with the resources to develop huge arsenals of nuclear weapons. From 1947 a "Cold War" developed between them and their allies, in the course of which they gave support to opposing sides in conflicts in, for example, Korea, Vietnam, Angola and the Middle East, while the two superpowers remained formally at peace. The collapse of communism in Eastern Europe and the Soviet Union in 1989–91 brought the Cold War to an end.

#### LOCAL CONFLICTS

While there was no global war in the second half of the century, there were many local wars (*map 2*), which were waged with increasing technological expertise and precision. Some were wars of independence from colonial powers, most of which had given up their empires by 1970. Other conflicts, such as the Korean War (1950–53) and Vietnam War (1959–75), were struggles for national control between communists and non-communists, each side backed by one of the superpowers. The United Nations, established in 1945 with the aim of stabilizing international relations, failed to bring about world peace, but helped to avert or negotiate the end of some conflicts.

Some of the most persistent campaigns of violence during the 20th century were conducted by powerful governments against people of the same nation but of another political persuasion, social class, ethnic group or religious belief. In the Soviet Union under Stalin (1929–53) tens of millions of people were sent to their deaths in forced-labour camps. In Argentina and Chile in the



1970s thousands of political opponents of the government simply "disappeared", while in Cambodia in 1975–79, Pol Pot's brutal experiment in social restructuring resulted in the death of over one million people.

"Ethnic cleansing" was a term first used to describe events in the Balkans in the 1990s, but it is a concept that regularly scarred the 20th century. The Ottoman Turks deported an estimated 1.75 million Armenians from eastern Anatolia during the First World War. In Europe under the Nazis, between the mid-1930s and 1945, six million Jews, along with other minority groups, died in concentration and death camps.

< The opening of the gates in the Berlin Wall - symbol of the post-1945 East-West division of Europe and of the Cold War heralded the end of communism in Europe. Mass demonstrations and political pressure from the Soviet president, Mikhail Gorbachev, forced the East German government to announce the relaxation of border restrictions. On the night of 9 November 1989 thousands of East Berliners flooded through the border to the West, many of them taking the opportunity of demonstrating their contempt for the East German authorities by dimbing on, and breaking down, the Berlin Wall.

✓ As European colonial control was largely destroyed between 1945 and 1970, new nationstates were created. One result was an increase in localized wars, largely arising from boundary disputes, and in civil wars caused by conflicts between different ethnic groups or between those with conflicting religious or political beliefs. An estimated 25–30 million people died in these wars, two-thirds of whom were civilians.





▲ Voting in government elections, which at the beginning of the 20th century was the prerogative of only a small proportion of the world's population, is now considered a fundamental civil right for both men and women. Democracy reached South Africa in April 1994, when the black population was allowed to vote in state elections for the first time.

#### HEALTH AND WEALTH

During the 20th century enormous improvements in social and economic conditions took place, although the improvements were not evenly distributed around the world. Those countries in Europe, North America and Asia that had gone through a process of industrialization in the previous century reaped the benefits, especially in the more stable economic environment of the years between 1945 and the early 1970s, when there was a general improvement in the standard of living for the majority of their citizens. In other countries, most notably those in Southeast Asia, rapid industrialization took place from the 1970s.

Advances in medical technology transformed the lives of people in, for example, Europe, North America and Japan, but were by no means widely available outside the most affluent nations. The dramatic decline in infant mortality rates and increased life expectancy in many countries during the second half of the 20th century can largely be ascribed to improved living standards, of which better medical care was just one part.

The world's population doubled between 1940 and 2000 (to reach six billion), with 90 per cent of the total growth in the 1990s taking place in the non-industrialized regions of the world. Population increases were often accompanied by rapid urbanization, frequently unplanned and unsupported by improvements in the urban infrastructure. Such rapid demographic change caused increasing social pressures, which could lead to social instability and conflict.

The supply of food and water became an overtly political issue during the later 20th century. Political and environmental factors resulted in periods of famine in some regions of the world, notably sub-Saharan Africa, while in Western Europe and North America improvements in agricultural technology and subsidies led to gluts of certain foods, which were then stored to prevent falling prices. By the end of the century the increasing demand for water was threatening to lead to conflicts as, for example, the damming or diversion of a river by one country caused water shortages in others.

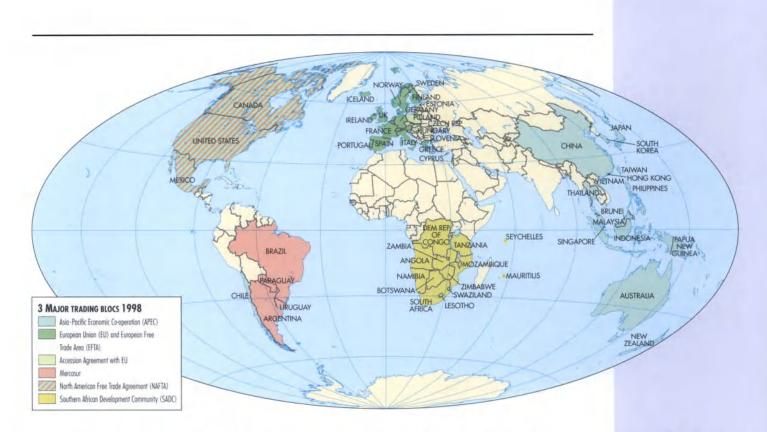
#### THE WORLD ECONOMY

The First World War profoundly changed European politics and society and destabilized the Europeandominated world economic system. This led to reduced levels of trade and high unemployment – problems which reached crisis point in the Great Depression of 1929–33 and were still there at the outset of the Second World War in 1939.

Following the war, international agreements and institutions were established to prevent further crises and to stabilize and expand world trade. Partly in consequence, the period from the late 1940s until the early 1970s was an economic "golden age" for the industrialized countries. This economic boom came to an end when oil prices soared in the 1970s. Both rich and poor countries suffered the consequences as unemployment rose to levels comparable with those of the inter-war years. Many developing countries were encouraged to take out huge loans, the

▼ During the 20th century a growing number of women became actively involved in politics. Their role was largely confined to the grassroots level, with the number of women holding government posts remaining low. However, as with this woman speaking out against the detention of political prisoners in Indonesia in 1995, they often found a voice in protest politics.





repayment of which had a detrimental effect on their subsequent economic and social development.

#### THE SPREAD OF DEMOCRACY

Although at the beginning of the 20th century a number of countries had elected governments, in none of these was there universal suffrage - the right of every adult citizen to vote. A few countries had granted the vote to a high proportion of adult men, but only New Zealand had extended the vote to women. As the century progressed, representative democracy and universal suffrage spread to all continents, although it was frequently fragile as, for example, when military rulers seized control in some Latin American countries in the 1970s, or in several African countries in the 1980s and 1990s. Authoritarian communist governments, which had ruled in the Soviet Union for over 70 years and in Eastern Europe for over 40 years, collapsed in 1989-91, bringing democratic institutions to more than 400 million people. At the end of the century, however, the fifth of the world's population who lived in the People's Republic of China (established by the Communist Party in 1949 after a long civil war), together with citizens of many Middle Eastern countries, still did not enjoy full political rights.


#### GLOBALIZATION AND NATIONALISM

The defining feature of the closing decades of the 20th century and the start of the 21st century was considered by some to be "globalization", with multinational corporations moving their operations around the world in accordance with their needs, and individuals travelling and communicating with one another across frontiers with unprecedented ease.

However, it was questioned whether what was occurring was globalization or the "Americanization" of developing economies and of many aspects of international culture. Others stressed the significance of the new regional economic groupings which had emerged in the second half of the century (*map 3*).

An equally strong feature was nationalism – expressed both by nations attempting to avoid domination by superpowers, and by groups within nation-states who felt oppressed on economic, religious or ethnic grounds. It was accompanied by the growth of religious extremism and terrorism. The attacks on the United States on September 11, 2001, were a dramatic indication of the threat posed to the global community by international terrorist groups. ▲ Since the Second World War there has been a worldwide trend towards the creation of trading blocs between neighbouring states and erstwhile enemies.

▼ Skyscrapers have become an increasingly dominant feature of American cities since the end of the 19th century, symbolizing the enormous wealth of the United States and its position as the world's most powerful nation. The photo shows the financial district of San Francisco.



# THE BUILD-UP TO THE FIRST WORLD WAR 1871–1914

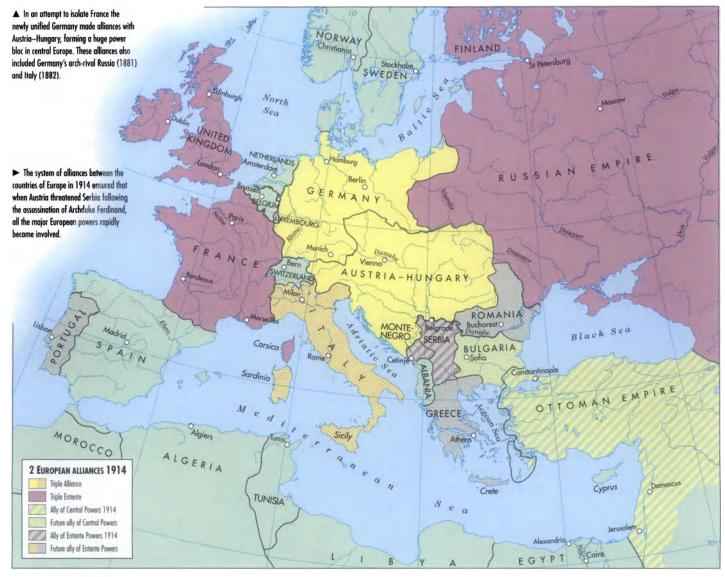


fter the defeat of Napoleon in 1815 Europe underwent a period of domestic transformation and upheaval that permanently altered its make-up. New nation states such as Italy were created, while the great multi-ethnic empires of the Ottomans and Austria–Hungary began to weaken. For much of the 19th century a balance of power existed in which no single European nation was strong enough to dominate, or attempt to dominate, the whole continent. This balance could not, however, endure for ever.

#### THE RISE OF GERMANY

The great European powers that had fought the Napoleonic Wars – Britain, Prussia, Russia, Austria and France – were growing at different rates. The most startling change occurred in the centre of Europe. Prussia, which had been the smallest of the great powers, had by 1871 been replaced by a formidable, dynamic Germany, which single-handedly defeated the Austrian Empire in 1866 and then France in 1871 (resulting in the annexation of Alsace and Lorraine) (map 1). The rise of Germany effectively altered the continent-wide balance of power.

The Industrial Revolution had changed the basis of national strength, making a country's production of coal, iron and steel, and the sophistication of its weaponry, even more important than the size of its population. Between 1871 and 1913 Germany moved from being the second strongest to being the leading industrial power in Europe (*bar charts*) – an economic strength that from 1890 was combined with a



confrontational and heavy-handed foreign policy. In 1881 the German Chancellor, Count Otto von Bismarck, had concluded an alliance with Russia and Austria–Hungary, known as the "Three Emperors' Alliance" – a move intended to keep France isolated. To counterbalance this alliance with Russia (a country that might more realistically be seen as a threat), he also entered into a "Triple Alliance" with Austria–Hungary and Italy in 1882 (map 1). After Bismarck's fall in 1890, however, German foreign policy became increasingly concerned with the desire for expansion, both in Europe and further afield, in Africa and Southeast Asia. The Germans felt that unless they acquired a large and profitable empire they would eventually be left behind by their giant rivals: Russia, the British Empire and the United States.

## THE DOUBLE ENTENTE

Meanwhile, France, which had been alternately fearful and resentful of German strength since the loss of Alsace and Lorraine in 1871, broke out of its isolation in 1894 by making an alliance with Russia. Neither country was a match for Germany on its own. France had neither sufficient population base nor industrial resources, while Russia, still relatively undeveloped industrially, could not properly utilize its enormous population and resources, as was demonstrated in the Russo-Japanese War of 1904–5 (*pages 200–1*).

The Franco-Russian alliance (the "Double Entente") was a first step towards the creation of an anti-German coalition, but if Germany's growing power was to be effectively opposed, Britain had to be included. For much of the 19th century Britain had tried to distance itself from European affairs - a policy sometimes termed "splendid isolation". With a massive and growing global empire and the world's first industrialized economy, Britain saw little profit in actively intervening on the Continent. At the end of the century, however, its isolation seemed considerably less palatable as its economic dominance disappeared with the industrialization of other European countries and the United States. Meanwhile, the criticisms levelled at its role in the South African (Boer) War (1899-1902) (pages 206-7) showed that much of Europe (and a sizeable proportion of the British people) resented its imperial domination.

## THE TRIPLE ENTENTE

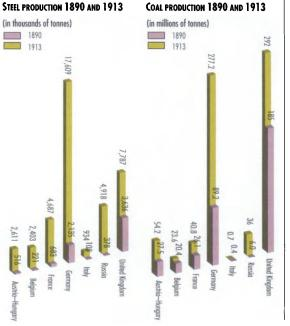
It was by no means certain that Britain would side with the Franco-Russian alliance. France and Russia had been considered Britain's greatest enemies during most of the 19th century, and in 1901 the British and German governments discussed signing an alliance of their own. However, as German power continued to grow, Britain signed an entente with France in 1904 and with Russia in 1907. Neither of these agreements was in fact a formal pledge of British mili-tary support for France and Russia in the event of a German attack, but Britain's resolve was hardened by the growth of the German navy; urged on by Admiral Alfred von Tirpitz, the Germans had, since 1898, been building up their naval strength, and by 1909 it seemed possible that they could achieve naval supremacy. Since naval supremacy had always been one of the cardinal elements of British policy, the British government, led by its very anti-German Foreign Secretary Sir Edward Grey, reacted by dramatically increasing production of British battleships. The subsequent naval construction race, won by the British, increased the rivalry between the countries and made it more likely that Britain would intervene if Germany went to war with France and Russia.

## THE BALKANS

This still did not mean that war was inevitable. For the first part of 1914 Europe seemed peaceful. The issue that broke this calm was a crisis in the Balkans (map 3), an area of southeastern Europe that had been under Ottoman rule for centuries (pages 178-79). During the second half of the 19th century Serbia, Bulgaria, Bosnia-Herzegovina and Albania all agitated for independence. Austria–Hungary and Russia both coveted these areas, and in 1908 Austria annexed Bosnia into its empire. Russia was forced to accept this arrangement

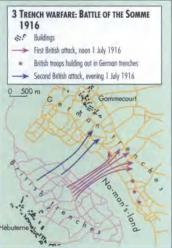


because of German support for Austria. Bosnia was a multiethnic area populated by Croats, Serbs and Muslims of Turkish and Slavic descent. Serbian nationalists opposed Austrian rule in Bosnia, seeking to include the region in a larger Serbian national state. When Archduke Franz Ferdinand, heir to the Austrian throne, visited Sarajevo, the capital of Bosnia, in June 1914, he and his wife were assassinated by a Serbian nationalist. Austria's response was to set about crushing Serbian nationalism permanently. The Russians opposed Austrian attempts to dominate Serbia, while Germany promised to support any move the Austrians made. When the Russians duly mobilized their entire armed forces, the Germans and then the French called up their armies. As military goals became central to each nation's policies, the outbreak of the First World War became inevitable. ▲ In October 1912 Montenegro, Greece, Serbia and Bulgaria declared war on the Ottoman Empire. As a result, the Ottomans relinquished almost all their lands in southeast Europe in 1913, to the advantage of the victorious states. A second war then erupted between Bulgaria and Serbia over territory in Macedonia – a war which Serbia won, supported by Montenegro, Romania and the Ottoman Empire. These two Balkan Wars, in creating a militarily strong and ambitious Serbia, inflamed existing tensions between Serbia (supported by Russia) and Austria–Hungary and thus contributed to the outbreak of the First World War.



✓ Between 1890 and 1913 all the major industrialized nations of Europe increased their production of steel, but Germany outstripped them all with a massive 700 per cent increase. Coal, vital to the process of industrialization, was also mined in increasing quantiles. This development of heavy industry was a necessary precondition for the manufacture of modern weapons, notably battleships.

## THE FIRST WORLD WAR 1914–18



▲ After the Germans' initial attack had been repulsed by the Entente Powers, both sides dug an extensive network of trenches, often only a few hundred metres apart. Modern artillery and machine-guns made these trenches easy to defend and difficult to attack. On the first day of the Battle of the Somme, I July 1916, when the British attempted to break through German lines, 20,000 British troops lost their lives, with 1,000 killed in two attacks on the short sector between Hébuterne and Gommecourt alone.

► While the outcome of the First World War was finally decided on the Western Front, fighting took place in many areas of Europe and the rest of the world. On the Eastern Front the Russians, after some initial success, were forced back by an army equipped with modern weaponry for which they were no match. The Italians became bogged down in a small area of northeast Italy, but were finally driven back following the Battle of Caporetto in October 1917. Troops of the Ottoman Empire became involved in fierce fighting with those of the British Empire in the Tigris Valley. The Arabs assisted the Entente Powers by staging a revolt against the Ottomans, eventually driving them northwards as far as Damascus.



O n 1 August 1914 the German army crossed the Belgian border and the First World War began. The armies of the Triple Entente (Britain, France and Russia) implemented plans drawn up in preparation for any German aggression. The French "Plan 17" called for a lightning invasion of Alsace-Lorraine on Germany's western border, and the Russians began the task of assembling their massive army and launching it against Germany's eastern frontier (map 1). The Germans had devised their famous "Schlieffen Plan", according to which the German army would move through Belgium into France, sweeping around Paris and encircling the French army (map 2) before the slower-moving Russians could muster their forces on the Germans' Eastern Front.

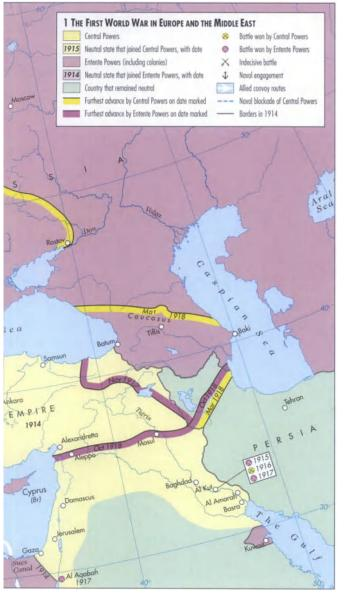
If executed properly the Schlieffen Plan might have resulted in a German victory in 1914, but although the German army made quick progress through Belgium, their Chief of General Staff, von Moltke, became increasingly concerned about Russian strength and transferred troops away from France to the Eastern Front. The Germans therefore had to turn south sooner than intended, allowing the French army to throw all available troops against their exposed flank on the Marne River (map 2). This "miracle" of the Marne was the first crucial turning point of the war.

The Schlieffen Plan was a political, as well as military, failure for the Germans. By invading Belgium, the Germans

had ignored long-standing treaties guaranteeing that country's neutrality, and convinced the British of the need to enter the war. Germany thus found itself hemmed in on two sides by the Entente Powers, with only the support of Austria–Hungary, and later Turkey and Bulgaria.

## THE WESTERN FRONT

Stalemate quickly ensued on the Western Front, as the Germans, British and French built long lines of trenches stretching from the Swiss border, through northern France to the English Channel. Long-range artillery pieces, accurate rifles and, most importantly, machine-guns gave the defenders a crucial advantage over the attacking forces. Industrialization and a well-developed railway system (pages 170-71) also meant that more ammunition and other vital supplies were available than ever before and that large armies could be transported from area to area as the situation dictated. For the next three years the Western Front was a brutal killing field (bar chart). The destructive nature of modern warfare was particularly demonstrated in 1916 when the Franco-German struggle over Verdun and the British offensives on the Somme led to the slaughter of 1.7 million men (map 3). The following year the French offensives against the retrenched German position on the Siegfried/Hindenburg line caused such heavy French casualties that there was mutiny among French troops.



## FIGHTING AROUND THE WORLD

The picture on other fronts was more fluid, but just as bloody. On the Eastern Front a large Russian army was heavily defeated at the Battle of Tannenberg in August 1914 (map 1), and although the Russians saw limited success in 1915, ultimately their large, but poorly organized, forces were pushed back. The Germans made deep advances into European Russia in 1916, and by 1917 the morale of the Russian army and of its people was beginning to crack. The ensuing Russian Revolution and the triumph of the Bolsheviks led to Russia signing an armistice agreement with Germany at the end of 1917 (pages 222–23).

In the Middle East fighting also moved back and forth over a considerable area. Initially, the Entente Powers fared badly, with British, Australian, New Zealand and French soldiers being pinned down and forced to withdraw from the Gallipoli Peninsula during 1915 and early 1916, and a British Empire force from India surrendering to the Ottomans at Al Kut in April 1916. Soon, however, the tide began to turn. An Arab uprising against Ottoman rule in the summer of 1916 pushed the Ottomans out of much of the Arabian Peninsula, and in December 1917 the British captured Jerusalem. Despite these victories, the events in the Middle East had no decisive influence on the outcome of the First World War, which could really only be decided on the battlefields of Europe.



In Africa fighting broke out in all German colonies, but was most protracted in German East Africa where, in 1916, British, South African and Portuguese forces combined under General Smuts to counter the German forces.

In 1915 the Italian government, a signatory of the Triple Alliance (*pages 216–17*), joined the Entente Powers, following promises of Austrian territory. In the next two years hundreds of thousands of Italians were slaughtered before an Austrian–German force inflicted defeat on the Italian army at the Battle of Caporetto in October 1917.

## THE ENTRY OF THE UNITED STATES

By 1917 the fortunes of the Entente Powers within Europe were at a low ebb, and a German victory seemed a distinct possibility. A disastrous German foreign and strategic policy was, however, to throw away their chance of victory.

It had been assumed by both sides before the war began that large fleets of battleships would engage in a decisive battle for naval supremacy. As it turned out, neither the Germans nor the British were willing to expose their surface fleets unduly, and only one large sea battle took place: the Battle of Jutland in 1916. It was a rather confused affair, with the Germans inflicting the greatest damage but being forced back to port. In the end it changed very little.

In preference to surface fighting, the Germans turned early in the war to submarine warfare as a means of cutting off vital imports to Britain. By sinking merchant ships without warning, however, the Germans inflamed US opinion. At first, after the sinking of the liner SS *Lusitania* in 1915, the Germans backed off, but in February 1917, in a dangerous gamble, they renewed their unrestricted submarine warfare around the British Isles. They were hoping to knock Britain out of the war before the United States could intervene – a rash gamble that failed when the Americans declared war on Germany on 6 April 1917.

### THE FINAL PUSH

Following the signing of the Treaty of Brest-Litovsk with the Russians on 3 March 1918, the Germans were able to concentrate their resources on the Western Front. Between March and July 1918 the German army hurled itself against the French and British lines, making significant breakthroughs and advancing further than at any time since 1914. German resources were not, however, sufficient to finish the job. As US troops and supplies flooded into Europe, the German advance petered out, and the German army began to crumple in the face of a counteroffensive. Unable to increase their supply of men and weapons, the Germans realized that they had lost the war. They approached the Entente Powers for peace terms – and at 11.00 am on 11 November 1918 the fighting ceased.

▲ The original German "Schlieffen Plan" to encircle Paris from the northwest would almost certainly have resulted in a rapid victory. Instead, the German army was forced to retreat following the successful Marpe offensive by the French, and the two sides dug themselves in for a war of attrition that was to last four years. In March 1917, anticipating the Nivelle offensive by the Entente Powers, the Germans withdrew to the Siegfried/Hindenburg Line. A German offensive in 1918 was initially successful, but their much smaller army was overstretched, while the Entente Powers were now reinforced by US troops. The Germans were driven back until, in November 1918, they were forced to request a truce.

▼ The two sides were unevenly matched in terms of the number of men they mobilized. The proportion of casualties (which includes those wounded, killed, reported missing in battle or dying from disease, and prisoners of war) was also uneven, with the Entente Powers suffering a casualty rate of 52 per cent against that of 67 per cent for the Central Powers.

## **TROOPS AND CASUALTIES**





As a result of the Paris Peace Conference of 1919 the Austro-Hungarian Empire was dismantled. Most of it was formed into small nation-states, including the new state of Czechoslovakia. In the south, however, several ethnically distinct regions were amalgamated with previously independent states to form Yugoslavia, under the domination of Serbia. Germany lost territory in the east to the recreated Poland, while a demilitarized area was established along Germany's border with France. The newly formed Union of Soviet Socialist Republics, threatened by antirevolutionary forces, was in no postition to resist moves to carve up territory on its western borders.

The First World War changed the map of Europe and the Middle East for ever. Centuries-old empires (map 1) were destroyed and new national states were created. The most important event in establishing the new Europe was the Paris Peace Conference (January-June 1919), which resulted in the Treaty of Versailles. The conference was called by the victorious Entente Powers after Germany had asked for an armistice in November 1918. Most of the countries involved in the war were represented in some way, but the decision-making power was held by the delegations of the "Big Three": the British, led by Prime Minister David Lloyd George, the French, led by Premier Georges Clemenceau, and the United States, led by President Woodrow Wilson.

The negotiations were delicate and often stormy. In a desire to destroy German power, the French called for the division and disarmament of Germany and for such huge reparations that the German economy would have been crippled for decades. The Americans, on the other hand, sought to establish a stable Europe and a new League of Nations to guarantee global security. They believed that the peace should be based on President Wilson's famous "Fourteen Points" and should be as magnanimous as possible. The British were stuck in the middle: they wished to see a reduction in German power, but were wary of weakening the Germans so much that they would be completely under French domination or unable to trade. (Germany had been Britain's main European pre-war trading partner.)

## THE TREATY OF VERSAILLES

The Treaty of Versailles, when signed in June 1919, represented a compromise between these different positions. The provinces of Alsace and Lorraine were given to France, while a large slice of eastern Germany was given to the re-established Polish state (map 2). The German city of Danzig, which was surrounded by countryside populated by Poles, was made a "Free City". Germany was also subjected to humiliating internal restrictions: the Rhineland, Germany's industrial heartland, was to be demilitarized (leaving it open to the threat of French invasion), while the German air force was ordered to disband, the army reduced to 100,000 men and the navy limited to a small number of warships. The treaty also stripped Germany of its imperial possessions in Africa and the Pacific, but since this empire had added little to German national strength, its loss did little to weaken it.

For all of its losses, Germany fared much better than its closest ally, Austria–Hungary. This multi-ethnic empire was broken up by the Treaty of Saint-Germain (1919) into a host of smaller national states (map 2): Poland, Czechoslovakia, Romania, Yugoslavia, Austria and Hungary. Italy, which had entered the war in 1915 because of the promise of booty from Austria-Hungary, was rewarded with a sizeable chunk of new territory.

## **RUSSIAN TERRITORIAL LOSSES**

The greatest territorial losses of any country in Europe were those suffered by Russia, which had, under the tsar, been allied to France and Britain, but lost the war against Germany on the Eastern Front. After the Bolshevik revolution of 1917 and the ensuing Russian Civil War (pages 222–23), the Soviet regime found itself incapable of holding on to much of its empire in Europe. Finland and the Baltic states of Estonia, Latvia and Lithuania soon won their independence, while the province of Bessarabia was added to Romania (map 2). The greatest loss of Russian territory was to the newly created Poland, which gained further territory as a result of a brief war with Russia in 1921.

As a result of the Paris Peace Conference, nine new states (including Austria and Hungary) were constructed from various parts of Germany, Austria–Hungary and Russia. Whether or not this was a good thing for the European balance of power remained to be seen. Both Germany and the Soviet Union were eager to regain much of the territory they had given up against their will. In southeast Europe, meanwhile, a variety of different nationalities that had been held in check by Austria–Hungary were now exposed to a whole new set of tensions.

### THE LEAGUE OF NATIONS

The Versailles treaty also called for the establishment of a League of Nations, an idea championed by President Wilson of the United States. Unfortunately, the American public was not persuaded of its necessity, and after a bitter debate in the Senate the United States decided to stay out of the League and refused to ratify the Treaty. The British and the French had been unable to master German might without American aid, and despite its losses Germany retained the potential to dominate Europe – demonstrated by the recovery in its industrial output during the 1920s.

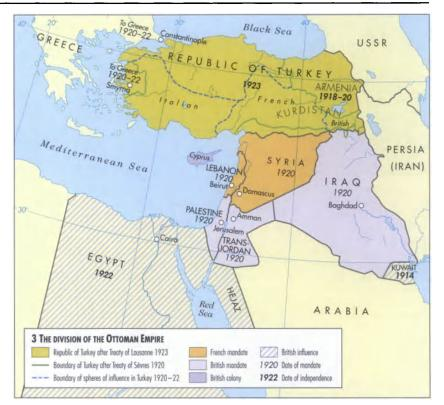
## THE DISMANTLING OF THE OTTOMAN EMPIRE

The First World War finally broke up the Ottoman Empire but still left much of the Middle East in limbo. Most of the region was assigned to British or French control (map 3)



▲ In the 1920s France, anxious to isolate Germany within Europe, created a series of alliances with some of the newly created eastern European states. The most

significant alliance of the 1920s was the "Little Entente", intended to provide mutual protection to the boundaries of its signatories, and a united foreign policy.



under League of Nations mandates. Even areas that gained nominal independence – Egypt and the new Arab kingdoms – were heavily reliant on Britain for their defence and development. The one state that grew in strength during the immediate post-war period was, surprisingly, Turkey. Shorn of its imperial burdens, the Turks, led by Atatürk, countered an invasion attempt by Greece in 1922, brutally quelled Armenian nationalists sympathetic to the Greeks, drove out the British and French and established the Turkish Republic in 1923 (pages 178–79).

## THE LONG-TERM OUTCOMES OF THE PEACE

The Versailles treaty has been harshly criticized and, indeed, has been seen as one of the fundamental causes of the Second World War. In 1923, in response to Germany's inability to pay war reparations, the French moved their army into the Rhineland. The German mark collapsed in value and by 1924 Germany was gripped in a cycle of hyperinflation that saw some people taking home their pay packets in wheelbarrows. By the late 1920s, however, Europe seemed to be on the way to establishing a new equilibrium; the economies of all the major European countries had recovered and were experiencing strong growth.

The French saw the new eastern European states as a potential future bulwark against Germany and were eager to knit them into a defensive alliance system (map 4). For a while the strategy seemed quite successful, as eastern Europe developed a new stability. Czechoslovakia evolved into a democracy, Poland became a nation-state capable of defeating the Soviet Union and establishing friendly relations with its neighbours, while Yugoslavia seemed able to accommodate a multi-ethnic population. Perhaps if the prosperity of the 1920s had continued for longer, eastern Europe might have become stable enough to survive German and Russian attempts to take back their lost lands.

The Great Depression that started in 1929, and affected the economy of every country in Europe to some extent, brought to an end Europe's brief period of co-operation and recovery. This financial crisis served as the catalyst for the rise to power of the German Nazi party (*pages 230–31*), which swept aside the settlement laid out in the Versailles treaty and ended attempts to find peaceful solutions to Europe's complex problems. ▲ The Treaty of Sèvres (1920) divided the defeated Ottoman Empire into British and French mandates in the Middle East, intended as temporary administrations leading eventually to independence. Kuwait, nominally independent, remained strongly influenced by Britain, as was Egypt. Large areas of Turkey were placed under European control, until Turkish resistance forced the withdrawal of all foreigners and led to the founding of the Republic of Turkey in 1923.



▲ President Woodrow Wilson of the United States arrived at the Paris Peace Conference advocating a liberal approach to world affairs, including an end to colonial rule and the setting up of a League of Nations to maintain world peace. While the other victorious powers forced him to compromise on some of his aims, the League of Nations was included in the Treaty of Versailles. To Wilson's disappointment, however, the United States Senate rejected American involvement in such an organization and refused to ratify the treaty.

# THE RUSSIAN REVOLUTION 1917–39



▲ In the period immediately after the Bolshevik Revolution of 1917 Lenin (*left*) and Stalin (*right*) worked closely together, and in 1922 Stalin was appointed Secretary-General of the Communist Party, while Lenin remained head of the government. Shortly before his death, however, Lenin made it clear that he did not regard Stalin as a suitable successor — information that Stalin ignored and repressed in his drive to become leader of the Soviet Union.

► After sweeping away the Provisional Government in November 1917 the Bolsheviks faced widespread opposition both within and outside Russia. The Treaty of Brest-Litovsk in March 1918 ended the way with Germany but led to a civil war in which the Entente Powers initially supported the "Whites" (anti-Bolsheviks) against the "Reds" (the Bolsheviks). Admiral Kolchak formed an Eastern Front in Siberia and in 1919 advanced beyond the Volaa. In the south, resistance was led by Denikin but he was brought to a halt short of Orel. In the north, Yudenich led his troops to the suburbs of Petrograd, but was then driven back. Wrangel, taking over what was left of Denikin's forces, defended the area around Sevastopol for some time but was finally forced to withdraw in November 1920.

Meanwhile, the Poles were attempting to gain as much as they could of Lithuania, White Russia (Byelorussia) and Ukraine. They got as far as Kiev but then had to withdraw as the Red Army advanced in turn towards Warsaw. When the Poles regained the initiative Lenin decided to sue for peace and, under the Treaty of Riga in October 1920, 10 million Ukrainians and Russians were assigned to Polish rule. By the end of the year military operations were over and the communist (Bolshevik) government was in control of what was left of Russia. The Russian Revolution – one of the formative events of the 20th century – was precipitated by pressures arising from the hardships experienced during the First World War. A popular uprising in March 1917 led to the abdication of Tsar Nicholas II and the creation of a liberal Provisional Government, which was soon forced to share power with the socialist Petrograd Soviet of Workers' and Soldiers' Deputies. As the revolution spread, soviets sprang up in many cities, peasants seized land from the gentry and soldiers deserted. A dual system of government developed, with the soviets largely controlling those leaders who took their authority from the Provisional Government.

During the subsequent months the ideological rift between the two bodies widened, with the Provisional Government delaying the setting up of a Constituent Assembly (which was to decide on major economic and political policies), concentrating instead on a continued war effort. The Petrograd Soviet, meanwhile, came increasingly under the influence of the Bolshevik movement, led by Lenin, which secured popular urban support with its slogans "peace, bread and land" and "all power to the soviets". In November 1917 the Bolsheviks carried out a successful coup, seizing control of the Winter Palace, seat of the Provisional Government. Lenin then set about establishing a dictatorship of the proletariat and a one-party system.

## CIVIL WAR

The new Bolshevik government arranged an armistice with the Central Powers in December 1917, formalized in the Treaty of Brest-Litovsk in March 1918. Under the terms of the treaty Russia relinquished control of its western territories. Anger at these losses and at the closure of the recently elected Constituent Assembly fuelled opposition to the retitled Communist (Bolshevik) Party. Civil war broke out, during which anti-communist "White" armies and foreign interventionists opposed the Red Army, led by Leon Trotsky (map 1). The Red Army was initially pushed back, but its military superiority over the comparatively disunited White armies enabled it to regain control of Central Asia, the Caucasus and Ukraine, although territory was lost in the war with Poland in 1920. This war did not spread the revolution into Europe, as Lenin had hoped it would. Outside Russia proletarian support for communism was limited (map 2) and when the Soviet Union was founded in 1922 it was confined to the territories of the old empire.

In order to back up the efforts of the Red Army, Lenin took rapid steps to impose nationalization and centralization in a process known as "war communism". However, revolts by peasants in the spring of 1921 forced him to introduce the New Economic Policy (NEP), based on concessions to the peasantry and a semi-market economy. Although the



NEP enabled Lenin to consolidate power, many convinced communists saw it as a slide towards a capitalist society. Lenin, at his death in January 1924, thus left two

3 THE SOVIET UNION 1928-39 O Town founded before 1917 (1939 agrites)

Symbols in m : developed before 1928

Symbols in 🔳 : developed 1928—39 🔳 🔲 Coalmining and lignite mining

Baltic Se

AND

🖸 🖸 Goldmining

Iron mining
 Copper mining

Atlantic Ocean

Town founded 1917-39 (1939 nomes)

•

A A 0i

风

Iron and steel manufacture
 Chemicals, textiles, engineering

Main area of forced collectivization 1928-33

rents Sea

8

Aral

shill

Principal labour camp in the 1930s

Kolyma forced labour region

Railways before 1928

---- Railways after 1928

conflicting models of socialist advance: war communism and the NEP. The struggle for power among his closest followers was to be fought out partly on the issue of which policy should be taken as the true Leninist line.

## STALIN'S RISE TO POWER

The struggle was won by Stalin, who outmanoeuvred rivals such as Trotsky and Bukharin. Faced with foreign hostility, and convinced that the revolution should achieve an industrial, proletarian society, Stalin launched his drive to eatch up with the West in ten years with a return to the centralization and utopianism of the civil war years. The First Five Year Plan was adopted in 1928, its aims being to develop heavy industry, which had been devastated during the civil war, and collectivize agriculture. Industrial advance was indeed impressive, although at the cost of enormous waste, inefficiency and suffering, as wildly over-optimistic targets for output were set. The population of the big cities nearly doubled between 1928 and 1933, and the urban infrastructure could not keep pace. Targets concentrated on heavy industry, and although they were not met, the economy was transformed. In the Urals, the Donbass and Kuzbass coalfields, the Volga area and Siberia, huge new metallurgical enterprises were developed (map 3). Magnitogorsk, the Turksib railway (between Tashkent and Semipalatinsk), the Dneprostroi hydro-electric complex and the White Sea Canal all date from this time. They were also all built partially with prison camp labour, for the First Five Year Plan saw a vast expansion of the concentration camps of the civil war. The secret police were deeply involved in the economy. The forcible establishment of collective farms, with the

deportation to Siberia of kulaks (rich peasant farmers) helped control the peasantry. It was, however, an economic disaster, leading to a catastrophic famine. Opposition to the speed and force of the changes led to the great terror of

10

60

1937–38, with show trials of party leaders and the deportation of millions of citizens to labour camps across the country. The scale of the famine, the horrors of collectivization, and the extent of the terror were not revealed to the Soviet public until the late 1980s. In 1939 the Stalin cult of personality was at its height and, to many sympathisers in Europe, this was indeed a brave new world.

E

1

KUZE

SO

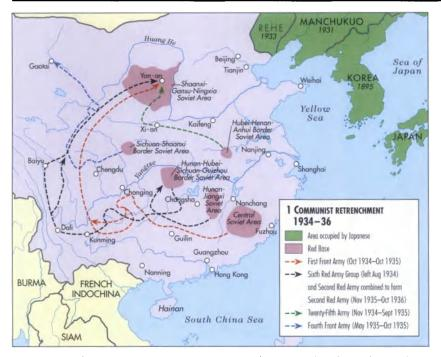


▲ The First World War and civil war had a devastating effect on Russia's industrial output, reducing it by 1920 to one-fifth of its 1913 level. Manufacturing had recovered by 1928 when the First Five-Year Plan was launched. This succeeded in transforming the Soviet economy, creating hundreds of new mining, engineeering and metallurgical enterprises in established industrial areas, and new factories in the empty lands of the non-Russian republics.

◄ The Bolsheviks assumed that their revolution would spark off revolutions across Europe, and in 1918—19 it looked for a while as if this would happen. A soviet republic in Hungary, led by Bela Kun, survived five months in 1919, and others in Bavaria and Slovakia lasted four and three weeks respectively. The Spartakist uprising under Rosa Luxemburg in Berlin in January 1919 was crushed by the new Weimar Republic and further insurrections in German towns were unsuccessful. Strikes spread across Europe from northern Italy to the Baltic, but the European revolution the Bolsheviks hoped for failed to materialize.

## 223

## THE REPUBLIC OF CHINA 1911–49



▲ From 1934 to1936 the Communists organized a series of retrenchments in the face of Kuomintang attacks. From their southern bases they embarked on lengthy journeys to the north, by way of the mountainous west. The most famous known as "the Long March" - was that undertaken by the First Front Army, led by Mao Zedong. The casualty and drop-out rate on the marches was high: of 300,000 soldiers who set out, only 30,000 arrived in Yan-an. The Fourth Army (led by a political rival of Mao) was denied access to Yan-an and sent away to remote Gaotai, where it suffered heavy losses after confronting some well-equipped Kuomintang troops. Meanwhile, the Japanese, with the help of their Manchu collaborators, were firmly in control of Manchuria (which they renamed Manchukuo) and were poised to launch a full-scale invasion and occupation of the rest of China in 1937.

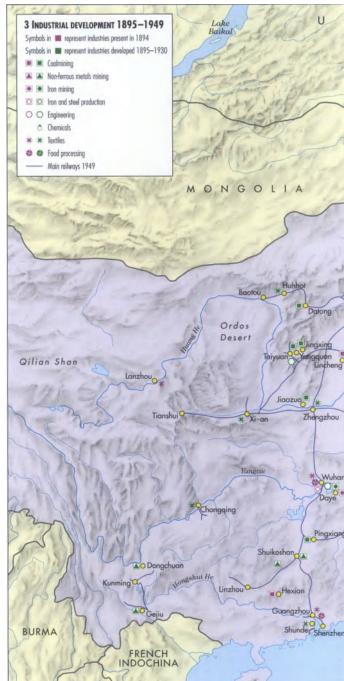
he Revolution of 1911, which had seen the overthrow of the last Manchu Qing emperor and the establishment of the first Republic, failed to solve any of China's economic or social problems (pages 198-99). The most important and urgent goals for the new government were the unification and defence of the country, but they were not easily achieved. The presidential term of the revolutionary leader Sun Yat-sen lasted for barely six weeks after his inauguration in January 1912, and in December 1915 President Yuan Shikai attempted to restore the monarchy by crowning himself emperor. The attempt was a failure, as was that made by General Zhang Xun and the dethroned Qing Emperor Xuantong in 1917. Both attempts, however, provided opportunities for local warlords to re-establish their power at the expense of central government. Over the next 30 years, although a fragile equilibrium existed between the various warlords and other interest groups, the Chinese Republic was in virtual anarchy.

## CIVIL WAR

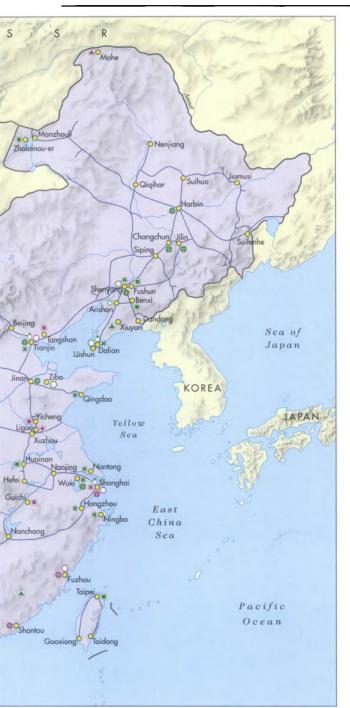
The first North–South War broke out in 1917 and resulted in a chain reaction that led to full-scale civil war and the establishment of a number of governing regimes across the country. To challenge the authority of the northern warlords, Sun Yat-sen formed his own southern governments in Guangzhou in 1917, 1921 and 1923. He also set about creating a united Nationalist Party (Kuomintang) and forging links with the still very small Communist Party, which was growing under the control of the Comintern (an international communist organization founded in Moscow in 1919). In 1924 Sun Yat-sen was invited to Beijing to discuss the possible unification of China, but he died there in March 1925 without concluding an agreement, and the second North–South War began the following year.

The Kuomintang was nominally unified at the end of 1928 under the leadership of Chiang Kai-shek, and gradually gained control of strategic regions. It was not, however, until the end of 1930 that real unification of the party was achieved through the military defeat by Chiang of a rival faction. For Chiang and the Kuomintang the next main task was to deal with the Communists, who now had an effective command structure and were armed. They were also entrenched in their main "Red Bases" in rural areas in the south and had considerable influence over the urban population (map 1).

Despite the fact that both the Kuomintang and Communists had a nationalist goal, they were more often



enemies than allies, competing for the same power. Most early Communists were also radical nationalists, and many had been heavily involved in the activities of the Kuomintang under Sun Yat-sen, making them doubly threatening to Chiang's regime. Consequently, immediately after the unification of the Kuomintang, Chiang launched five military campaigns to encircle and suppress the Communists in a rural area of Jiangxi province, where the communist "Central Soviet Area" was located. In October 1934 he finally succeeded in overpowering the Communists, forcing them to abandon their Jiangxi base and, under the leadership of Mao Zedong, embark on the gruelling Long March to the north. During 1935 Chiang's army was equally successful in expelling units of the Red Army from other Red Bases in the central region of the country, so that by 1936 the Communists who had survived the journey were confined to an area in the province of Shaanxi around the city of Yan-an.



▲ Despite the political and economic turmoil of the first half of the 20th century, China still developed a railway network. Together with the country's system of navigable rivers, the railways provided transport for the manufactured goods and metal ores produced by the Chinese businesses that thrived as foreign firms, hit by the Great Depression of 1929–33, failed or withdrew from China.

### JAPANESE AGGRESSION

Chiang's strategy was similar to that of any new ruler: to eliminate political and military competitors and reunite the country. During the 1930s, however, his aims were largely frustrated by domestic and international conditions. In particular, as Japan developed its imperialist policy towards mainland East Asia, successive Japanese governments turned their attention on a weak and fragmented China. From 1894 to 1944 they launched a series of invasions: on Beijing in 1900, Shandong in 1914, Manchuria in 1931 and Rehe in 1933, followed by a full-scale assault on east and southeast China from 1937 to 1944 (pages 234–35).

The Communists, from their stronghold in Yan-an, turned their attentions to fighting the Japanese. They proved themselves a dynamic and efficient political and military force, and took the opportunity to play the nationalist card and thus rebuild their popularity. By contrast, Chiang's concentration on suppressing his domestic rivals was by now out of tune with the wishes of the general populace - so much so that in December 1936 two of Chiang's top military commanders mutinied in order to shift Chiang's attention to fighting the Japanese. This became known as the "Xi-an Incident", and resulted in the first example of cooperation between the Kuomintang and Communists since the death of Sun Yat-sen. In January 1941, however, the Kuomintang troops ambushed and annihilated the main force of the Communist-controlled New Fourth Army, thus demonstrating just how fragile this co-operation was

The war against the Japanese (1937–45) created opportunities for communist propaganda, recruitment and military training which proved to be invaluable when the civil war between the Kuomintang and Communists was resumed immediately after the Japanese surrender. This time the Communists were unbeatable: in their three main military campaigns in the second half of 1948, the Kuomintang were finally overpowered (map 2). The Communists gained control of the mainland, the Kuomintang fled to Taiwan, and the People's Republic was established in October 1949. Putting the unification of China before the defence of China had cost the Kuomintang dearly.

## **ECONOMIC EXPANSION**

During the period between the 1911 Revolution and the birth of the People's Republic of China in 1949, the Chinese economy struggled to survive the civil wars, the Japanese occupation of large areas of the country and the mismanagement of the Kuomintang. Some indigenous industrial growth did occur along the coast and main waterways (map 3). This was largely due to the impact of the First World War (1914–18) and the Great Depression (1929–33), when the industrial powers relaxed their grip on the Chinese market, creating opportunities for local businesses to become established. Furthermore, while the Western gold standard collapsed during the Depression (pages 228–29) – resulting in severe financial crises in the West – China, which had its own silver standard, remained largely unaffected.



▲ Sun Yat-sen trained as a doctor in the early 1890s, but he subsequently turned his attention to revolutionary activity and was exiled between 1896 and 1911 before becoming the first President of the Republic of China in 1912.

▼ In 1945, at the end of the Second World War, the Communists (backed by Soviet troops) were the first to move into areas previously colonized by the Japanese. They quickly established a strong foothold in the northeast (both militarily and in terms of popular support) from which to launch their offensive against the Kuomintang, who had spent much of the previous eight years in the southwest. Fierce fighting ensued for three years, with only a temporary truce in 1946. Despite US backing, Chiang Kai-shek and the Kuomintang forces were eventually forced to retreat to Taiwan.



## LATIN AMERICA 1914–45



▲ Venustiano Carranza was leader of the conservative faction in the Mexican Revolution, and came to power in the face of apposition from the more radical Emiliano Zapata and "Pancho" Villa. Although elected to the presidency in 1917 on the basis of proposed agrarian and social reforms, his government's failure to meet its promises led to his overthrow and execution in 1920.

► Following the declaration of war on Germany by the United States in April 1917, most Central American and Caribbean states, heavily under the influence of the USA, followed its lead. On the other hand, none of the countries of South America went further than breaking off diplomatic relations – with the exception of Brazil, which sent naval units to assist the Allies and contributed substantial amounts of food and raw materials to the war effort.

In the Second World War nearly all Central American and Caribbean countries declared war on the Axis powers at the same time as the USA, and Mexico followed soon afterwards. By February 1942 all the countries of South America except Argentina and Chile had severed relations with the Axis powers, aligning themselves with the Allies as "associated nations". While most declared war over the next two years, some hung back until, by early 1945, it became clear that failure to do so could lead to exclusion from the projected United Nations. The first half of the 20th century saw many major changes in the economic and social structure of the countries of Latin America. Export-led growth based on the production of primary products (mostly minerals or agricultural goods), which had resulted in appreciable economic expansion before 1914, was shown to be severely flawed. At the same time the oligarchies whose sociopolitical dominance had been well-nigh absolute for most of the 19th century found their control of the state challenged by an emerging middle class. Meanwhile the majority of the population, who had previously been excluded from participation in the state, began to feature in both cultural and political debates. Finally, the dominant imperial power of the 19th century – Britain – was displaced by the United States.

## VULNERABLE ECONOMIES

The problems underlying Latin America's dependence on the production of raw materials were initially felt as a result of the dislocation of world trade during the First World War (1914–18). Latin America, which at this stage relied largely on foreign banks for supplies of credit and on foreign shipping for transporting its goods, found itself isolated from international finance and trade. Production fell, imports (including food) were in short supply, and there was a high level of mass unrest. The disadvantages of export-led growth became increasingly clear: Latin American economies, especially the smaller ones, found themselves over-reliant on one or two products, the prices of which were vulnerable to fluctuations in the weather, the emergence of new centres of production or substitute products and raw materials.

Economic growth tended to follow a "boom-bust" cycle, which made it difficult for countries to plan ahead or allocate resources rationally. The Wall Street Crash of 1929 and the ensuing Great Depression (*pages 228-29*) led to the collapse of the world market on which Latin America had relied for its exports. In the 1930s Latin American countries could do little more than try to defend themselves against the effects of the Depression. However, a consensus began to develop – at least in the more advanced economies (Argentina, Brazil, Chile and Mexico) where a limited industrial base oriented towards the internal market had already evolved – that Latin America needed to adopt an economic strategy of urgent industrialization.

## POLITICAL CHANGE

The early 20th century saw the first active participation by the Latin American middle classes in political life. These



disparate groupings of Guadalajara professionals, Mexico City small business owners. bureauerats and industrialists lacked the economic power their counterparts in 19th-GUATEMA century Europe enjoyed as a result Son Solvador of the leading role they played in industrialization. Even so, governments that reflected the expanding political role of the middle classes came to power in most of the leading countries during this period, for example in Argentina (1916), Chile (1920), Peru (1919) and Mexico (1920). Their challenge to oligarchic power was incomplete and compromised - except in Mexico, which in 1910-20 experienced the world's first major social revolution of the 20th century. The outcome was to consolidate the political and economic dominance of a bourgeoisie committed to capitalist modernization. The revolution destroyed the political position of the oligarchy, and their economic strength was eroded over the next two decades by means of a programme of agrarian reform that redistributed large landed estates.

USA

MEXICO

In all the major Latin American countries during the early decades of the 20th century, the issue of how to incorporate the majority of the population into national life began to be debated. Immigration and internal migration meant that the poor were becoming increasingly visible in the rapidly expanding towns and cities (map 1). Intellectuals and politicians, in particular those from the middle classes, became increasingly aware of the political importance of the poorer sections of society. National identities based on "the people" were proposed: images of American Indians and gauchos (Argentine cowboys) were celebrated as national archetypes. This did not necessarily mean that the poor themselves were treated any better, although measures were taken in Mexico to improve the lot of the Indians.

## INCREASING US INFLUENCE

The Spanish-American War of 1898, which had resulted in the ejection of Spain from Latin America by the United States, signalled the rise of the United States as an imperial power in the region (map 2). Although Washington was reluctant to adopt a 19th-century style of colonialism (only Puerto Rico was governed as a colony), the United States consolidated its dominance in both trade and investment



in raw material production, especially minerals. By the end of the 1920s it had effectively displaced the European powers from Mexico, Central America and the Caribbean.

During the Second World War the US administration ensured the production of raw materials necessary to the Allied war effort by means of Lend-Lease aid agreements. Consequently, by 1945 the United States had also secured hegemony in South America. Increasing US dominance in Latin America during this period is reflected in the fact that, whereas many Latin American states had remained neutral in the First World War (map 3), most followed the United States into the Second World War after the Japanese bombing of Pearl Harbor in December 1941 (map 4). By this stage it was apparent to the governments of Latin America that only the United States could launch an effective defence of the western hemisphere.

## THE RISE OF THE MILITARY

Salvado

One final change that occurred during this period, which was to have a major effect on Latin American politics after the Second World War, was the rise of the military. With the consolidation of central state control in most countries during the late 19th century, the armed forces had begun a process of professionalization, mostly with the help of European advisers, which by the 1920s had given them a strong sense of corporate identity. Military coups took place in Argentina, Brazil and Peru in 1930. At this stage the military was content to intervene only briefly in the political process, but it was increasingly acquiring the conviction - subsequently to prove so detrimental to the maintenance of democracy in Latin America - that it alone was the institution which could best serve the national interest.

▼ At the beginning of the 20th century the United States professed itself reluctant to become a colonial power along the lines of some European countries in Africa and Asia. However, it was anxious to protect its own economic interests in the Caribbean and Central America. The "Platt Amendment" a clause in the Cuban Constitution of 1901 and in the treaty of 1903 between the United States and Cuba, entitled the United States to intervene in Cuban internal affairs - a right it exercised on more than one occasion. Elsewhere, it moved swiftly to repress regimes it felt might jeopardize favourable trading arrangements.





CUBA

ONDURAS

VICARAGUA

PANAMA

125

Medelling

Calio

HAT

Bogotá 🔿 差

DOMINICAN

REPUBLIC

Caribbean Sea

680

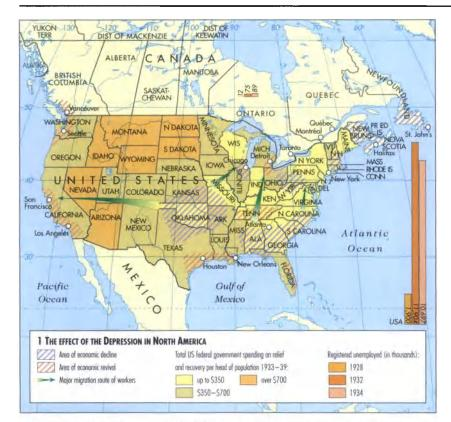
FNF7UFIA

Caracas

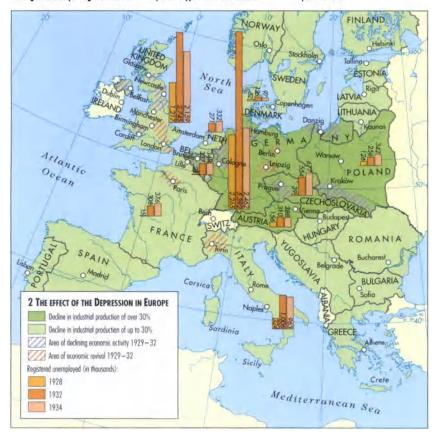
▲ During the period 1920-50 the capital cities of all Latin American countries increased in size by between 100 and 300 per cent. Rapid urbanization was caused in part by the large number of European

immigrants, but also by the movement of people from rural areas into the cities. By 1950 over 50 per cent of the populations of countries such as Uruguay, Argentina, Chile and Venezuela lived in urban areas.

## THE GREAT DEPRESSION 1929–33



▲ The Depression caused industrial production in the United States and Canada to decline by over 30 per cent, leading to massive unemployment, particularly in the United States. People migrated in search of work, some of which was a direct result of US-government spending under the New Deal launched in 1933. It is noticeable, however, that the highest expenditure per capita was not necessarily in those areas most depressed, such as the Deep South, but in areas where the Democrat government was most anxious to win political support at the next election. ✓ Every country in Europe experienced a drop in industrial production during the Depression, with the northeast being worst hit. In Germany dissatisfaction with the high unemployment rate provided a platform on which Hitler and the Nazi Party came to power in 1933.



he Great Depression of 1929–33 was the most severe economic crisis of modern times. Millions of people lost their jobs, and many farmers and businesses were bankrupted. Industrialized nations and those supplying primary products (food and raw materials) were all affected in one way or another. In Germany and the United States industrial output fell by about 50 per cent, and between 25 and 33 per cent of the industrial labour force was unemployed.

The Depression was eventually to cause a complete turnaround in economic theory and government policy. In the 1920s governments and business people largely believed, as they had since the 19th century, that prosperity resulted from the least possible government intervention in the domestic economy, from open international economic relations with little trade discrimination, and from currencies that were fixed in value and readily convertible. Few people would continue to believe this in the 1930s.

## THE MAIN AREAS OF DEPRESSION

The US economy had experienced rapid economic growth and financial excess in the late 1920s, and initially the economic downturn was seen as simply part of the boom-bust-boom cycle. Unexpectedly, however, output continued to fall for three and a half years, by which time half of the population was in desperate circumstances (map 1). It also became clear that there had been serious over-production in agriculture, leading to falling prices and a rising debt among farmers. At the same time there was a major banking crisis, including the "Wall Street Crash" in October 1929. The situation was aggravated by serious policy mistakes of the Federal Reserve Board, which led to a fall in money supply and further contraction of the economy.

The economic situation in Germany  $(map \ 2)$  was made worse by the enormous debt with which the country had been burdened following the First World War. It had been forced to borrow heavily in order to pay "reparations" to the victorious European powers, as demanded by the Treaty of Versailles (1919) (pages 220–21), and also to pay for industrial reconstruction. When the American economy fell into depression, US banks recalled their loans, causing the German banking system to collapse.

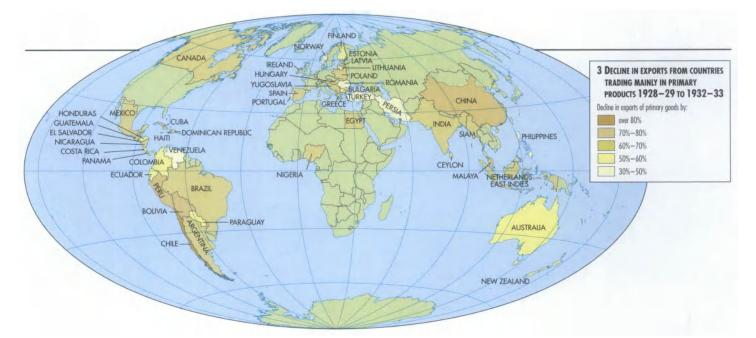
Countries that were dependent on the export of primary products, such as those in Latin America, were already suffering a depression in the late 1920s. More efficient farming methods and technological changes meant that the supply of agricultural products was rising faster than demand, and prices were falling as a consequence. Initially, the governments of the producer countries stockpiled their products, but this depended on loans from the USA and Europe. When these were recalled, the stockpiles were released onto the market, causing prices to collapse and the income of the primary-producing countries to fall drastically (map 3).

## New interventionist policies

The Depression spread rapidly around the world because the responses made by governments were flawed. When faced with falling export earnings they overreacted and severely increased tariffs on imports, thus further reducing trade. Moreover, since deflation was the only policy supported by

## PERCENTAGE OF INDUSTRIAL WORKERS UNEMPLOYED IN 1933





economic theory at the time, the initial response of every government was to cut their spending. As a result consumer demand fell even further.

Deflationary policies were critically linked to exchange rates. Under the Gold Standard, which linked currencies to the value of gold, governments were committed to maintaining fixed exchange rates. However, during the Depression they were forced to keep interest rates high to persuade banks to buy and hold their currency. Since prices were falling, interest-rate repayments rose in real terms, making it too expensive for both businesses and individuals to borrow.

The First World War had led to such political mistrust that international action to halt the Depression was impossible to achieve. In 1931 banks in the United States started to withdraw funds from Europe, leading to the selling of European currencies and the collapse of many European banks. At this point governments either introduced exchange control (as in Germany) or devalued the currency (as in Britain) to stop further runs. As a consequence of this action the gold standard collapsed (map 4).

## **POLITICAL IMPLICATIONS**

The Depression had profound political implications. In countries such as Germany and Japan, reaction to the Depression brought about the rise to power of militarist governments who adopted the aggressive foreign policies that led to the Second World War. In countries such as the United States and Britain, government intervention ultimately resulted in the creation of welfare systems and the managed economies of the period following the Second World War.

In the United States Roosevelt became President in 1933 and promised a "New Deal" under which the government would intervene to reduce unemployment by work-creation schemes such as street cleaning and the painting of post offices. Both agriculture and industry were supported by policies (which turned out to be mistaken) to restrict output and increase prices. The most durable legacy of the New Deal was the great public works projects such as the Hoover Dam and the introduction by the Tennessee Valley Authority of flood control, electric power, fertilizer, and even education to a depressed agricultural region in the south.

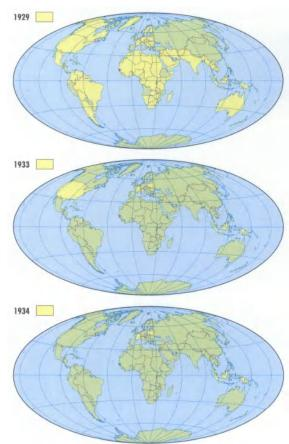
The New Deal was not, in the main, an early example of economic management, and it did not lead to rapid recovery. Income per capita was no higher in 1939 than in 1929, although the government's welfare and public works policies did benefit many of the most needy people. The big growth in the US economy was, in fact, due to rearmament.

In Germany Hitler adopted policies that were more interventionist, developing a massive work-creation scheme that had largely eradicated unemployment by 1936. In the same year rearmament, paid for by government borrowing, started in earnest. In order to keep down inflation, consumption was restricted by rationing and trade controls. By 1939 the Germans' Gross National Product was 50 per cent higher than in 1929 – an increase due mainly to the manufacture of armaments and machinery.

## THE COLLAPSE OF WORLD TRADE

The German case is an extreme example of what happened virtually everywhere in the 1930s. The international economy broke up into trading blocs determined by political allegiances and the currency in which they traded. Trade between the blocs was limited, with world trade in 1939 still below its 1929 level. Although the global economy did eventually recover from the Depression, it was at considerable cost to international economic relations and to political stability.

## 4 COUNTRIES ON THE GOLD STANDARD 1929-34



▲ Countries around the world that supplied raw materials for the factories of the industrialized nations were hit by the drop in production during the Depression. Chile, for example, saw its exports drop by over 80 per cent, and India and Brazil suffered a fall of over 60 per cent.

◄ The gold standard linked currencies to the value of gold, and was supported by almost every country in the world. From 1931, however, countries began to leave the standard, leading to its total collapse by 1936. Although at the time this was seen as a disaster, it actually presented opportunities for recovery in many countries, allowing governments to intervene to create economic growth.

# THE RISE OF FASCISM 1921–39



▲ Benito Mussolini started his political life as a socialist and was imprisoned for his opposition to Italy's expansionist activities in Libya in 1911–12. By the 1920s, however, he had changed his views and used his considerable rhetorical powers to whip up popular support for his fascist policies of nationalism, anti-socialism and state control of industry and the economy.

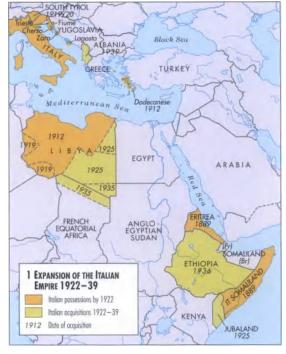
► The Treaty of Versailles of 1919 assigned the disputed Saar region to League of Nations protection, and denied Germany military access to the Rhineland, the region of western Germany bordering France. However, a plebiscite in Saarland in 1935 produced 90 per cent support for German rule, and in 1936 Hilter ordered troops into the Rhineland as a gesture of defiance.

In March 1938 the German Anschluss (annexation) of Austria was achieved with support from Austrian fascists, and in October, following the Munich Pact (drawn up by Britain, France, Germany and Italy), Germany took over all regions of Czechoslovakia with a population more than 50 per cent German. The Czech government (by then under a dictatorship) ceded the rest of Bohemia–Moravia in March 1939, with Slovakia becoming a German puppet state. On 1 September the Germans began their attack on Poland, and the British and French declared war. They did not, however, send troops to aid Poland, which, attacked from the east by the Soviet Union and heavily outgunned, was forced to surrender.

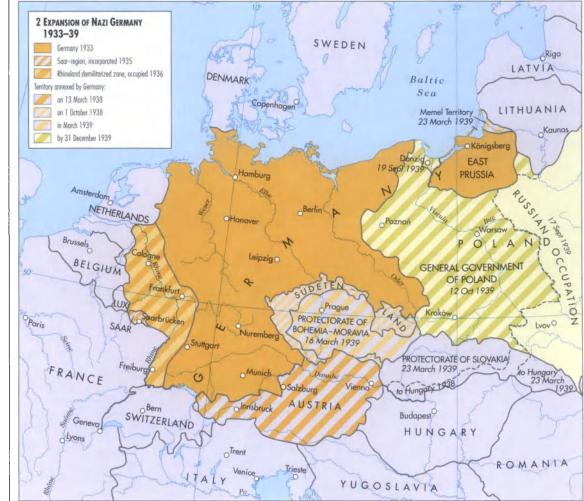
In the years between the two world wars, a political and socio-cultural phenomenon known as fascism arose in Europe. Its exact form varied from country to country, but it was most commonly characterized by chauvinistic nationalism coupled with expansionist tendencies, anticommunism and a ruthless repression of all groups presumed dissident, a mass party with a charismatic leader who rose to power through legitimate elections, and a dependence on alliances with industrial, agrarian, military and bureaucratic elites.

## FASCISM IN ITALY

Fascism first gained prominence in Italy, where the National Fascist Party (PFI) was founded by Mussolini in 1921. Mussolini possessed a talent for arousing enthusiasm and giving a sense of power and direction to a society in crisis. Through coercion, indoctrination and the creation of the cult of himself as "Il Duce" (the leader), he was able to balance the different interests of his supporters. His nationalist rhetoric attracted war veterans, while his promise to deal with the threat of revolutionary socialism won the support of the lower middle classes and a proportion of the peasantry. Some workers saw the fascist syndicates as an appealing alternative to socialist unions, while landowners and industrialists made large donations to fascist groups because they battered peasant and labour organizations into submission. Most importantly, the political establishment tolerated fascism and helped pave the way for Mussolini's rise to power; with the much celebrated "March on Rome" in 1922, Mussolini, now Prime Minister, signalled the beginning of a new era.



▲ As part of his plan to revive Italian national pride, Mussolini sought to create an Italian empire comparable to those of Britain and France. He not only expanded Italy's Libyan territory, but in 1935 launched a successful assault on Ethiopia. He also extended Italy's territories on the eastern Adriatic coast.



Mussolini's foreign policy wavered between aggression and conciliation. In 1923, two weeks after capitulating to the British over the "Corfu incident", he occupied Fiume (map 1), before concluding a treaty of friendship with Yugoslavia in a failed attempt to break the "Little Entente" (pages 220–21). In 1935 Italy formed an accord with France and joined in condemnation of German rearmament before invading Ethiopia in October 1935, thereby alienating itself from both Britain and France. A rapprochement with Germany was inevitable, and in 1936 the "Rome–Berlin Axis" was formed. Italy joined Germany in assisting the Nationalists in the Spanish Civil War, further alienating itself from the rest of Europe, and in May 1939 signed the "Pact of Steel" with Germany. In April 1939 it attacked Albania.

## FASCISM IN GERMANY

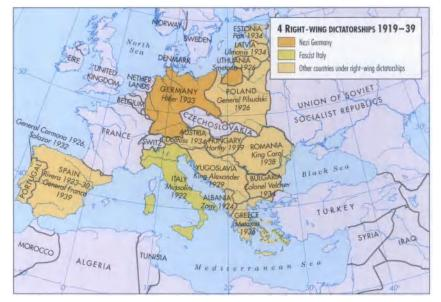
Hitler's rise to power in 1933 can be seen partly as a product of the harshness of the Treaty of Versailles (1919), which placed an economic noose round the neck of the Weimar Republic. The Great Depression in the early 1930s (*pages* 228–29) weakened the Republic further, while Hitler's National Socialist German Workers' Party (the "Nazis") was increasing its support. In 1932 it became the largest single party and Hitler was appointed Chancellor in January 1933.

Hitler's absolute belief in the superiority of the "Aryan race" led to a series of legislative measures (1933–38) aimed at excluding Jews from German government and society, culminating in a programme of extermination: the "Final Solution" (pages 232–33). The regime's emphasis on ideological conformity led to heavy censorship, while the Nazis mobilized the German youth to provide a new base of mass support. The first phase of Hitler's economic plans aimed to reduce the level of unemployment, while in the second phase Germany was intended to achieve self-sufficiency both in industry and agriculture, a goal by no means realized.

Hitler's foreign policy was, however, more successful  $(map\ 2)$ . With the backing of an army that had been increased to more than twice the size allowed by the Treaty of Versailles, he managed to end German isolation in Europe through the Anglo-German Naval Pact of 1935 and to remilitarize the Rhineland in 1936. In 1938 Austria was virtually incorporated into the Reich, as was the German-populated Sudetenland – an act accepted by Britain and France with the signing of the Munich Agreement in September 1938. Further gains took place in March 1939,



▲ During the Civil War Spain became a battleground for fascist Germany and Italy (which backed the Nationalists) and the communist Soviet Union (which backed the Republicans). Semi-fascist Portugal allowed German supply lines across its territory.



and the signing of the Pact of Steel with Italy in May 1939 was followed by the Non-Aggression Pact with the Soviet Union in August. Confident that Britain would not intervene, Hitler invaded Poland on 1 September 1939. The Second World War had begun.

### THE SPANISH CIVIL WAR

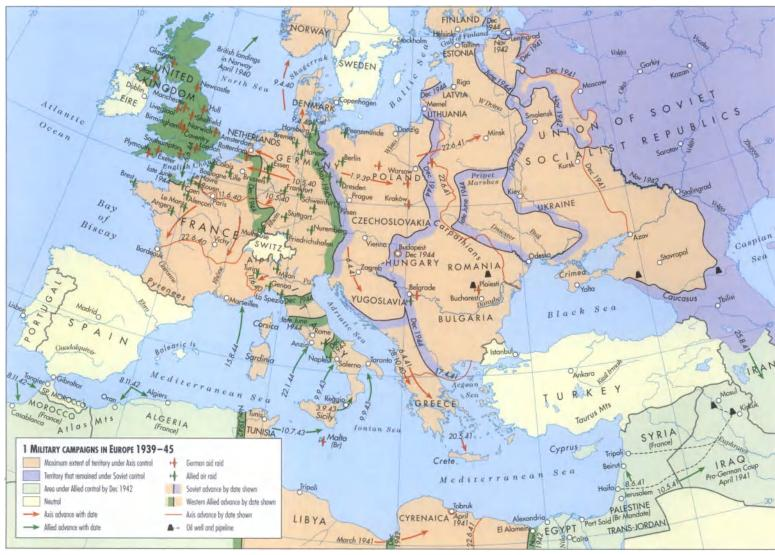
The Spanish Civil War (1936-39) arose following the collapse in 1930 of Miguel Primo de Rivera's seven-year dictatorship, and the three-year rule of the left-wing Prime Minister Azaña, whose egalitarian reforms provoked bitter opposition on the part of the Establishment. In 1933 Azaña's government was succeeded by a series of centre-right coalition governments, which dismantled his reforms and resulted in social unrest. By the time of the 1936 elections Spain was polarized into two political camps, each consisting of a broad alliance: the Popular Front (Republicans) made up of socialists, communists, liberals and anarchists and the National Front (Nationalists) - comprising monarchists, conservatives and a confederation of Catholics. The Popular Front won the elections and Azaña formed a new government, intending to reintroduce all his earlier reforms. The army resolved to take action against the Republic. General Franco, previously exiled by Azaña to the Canaries, invaded Spain from Morocco and laid siege to Madrid in November 1936 (map 3). He was supported in his campaign by the fascist Falange, a party founded in 1933 by de Rivera.

The conflict attracted international interest, with Italy and Germany supporting the Nationalists and the Soviet Union the Republicans. The German bombing of the Basque town of Guernica caused an international outcry, but neither Britain nor France was prepared to confront Hitler over his assistance to Franco. When the Soviet Union decided to end its assistance to the Republicans, a Nationalist victory was assured. By spring 1939 Franco's government was recognized by most of Europe, and Spain entered an era of ruthless repression.

### **RIGHT-WING DICTATORSHIPS**

In the 1920s and 1930s a number of right-wing dictatorships were established in Europe, both in agrarian and industrialized societies (map 4). They were undoubtedly influenced in their rhetoric and practice by the German and Italian models, but were also shaped by each country's indigenous features. Many of these dictators were uncharismatic figures, who actually regarded fascist movements and organizations as a threat to their rule. Only the Nazi dictatorship, with its aggressive expansionism, racism, and nationalist and militarist ideology, represented the full expression of fascism. ▲ During the 1920s and 1930s right-wing dictatorial regimes were established across Europe and the Iberian Peninsula. However, many dictators, such as Horthy in Hungary and King Carol of Romania, regarded fascist organizations as a threat to their rule. Even in Spain, under General Franco's regime, the influence of the fascist Falangists was replaced by the traditional bastions of order: army, Church and monarchy.

## THE SECOND WORLD WAR IN EUROPE 1939–45



▲ During the Second World War almost the whole of Europe came under Axis control. After Germany's invasion of western Europe, and its attempts to bomb Britain into submission, for three years the war was concentrated on the Eastern Front, with German troops sweeping across the western Soviet Union. During 1942, however, they became bogged down, with losses in the north outweighing gains in the south. In February 1943 the Soviet Union broke the siege of Stalingrad and the Germans were forced to retreat. At the same time, their forces in North Africa were also fleeing to the safety of Italy. The Germans fought a strong rearguard action, however - in the east, in Italy and, from June 1944, in western Europe, with the Allied troops eventually meeting up just west of Berlin in May 1945.

The war in Europe (1 September 1939 – 7 May 1945) was not one war but many. It began as a struggle for supremacy in Europe, but soon engulfed North Africa, the Atlantic and the Soviet Union. In December 1941, with Japan's attack on Pearl Harbor and Germany's declaration of war against the United States (*pages 234–35*), the conflict became truly global.

The French and British decision to contest Hitler's bid for European hegemony, after his invasion of Poland, took the Nazi leader by surprise. The practical implications were, however, limited. Belated rearmament meant that France and Britain could do little to prevent Germany and the Soviet Union dismantling Poland under the German-Soviet Non-Aggression Pact of 23 August 1939. Nevertheless, the Allies - at this stage, Britain, France and the Polish government in exile - were confident that Hitler could be forced by economic pressure into compromise. The initial sevenmonth period of calm, known as the "Phoney War", thus favoured the Allies, but a spate of spectacular military operations in the spring and summer of 1940 saw first Denmark and Norway fall to the Germans, then Belgium and the Netherlands (map 1). France was brought to its knees in six weeks. Puppet regimes, or direct rule from Germany, were imposed on the occupied territories, while an area of France, plus its overseas empire and fleet, was allowed to form the "Vichy" regime under Marshal Pétain (map 2).

During the next year Berlin consolidated and extended its political influence and control. Hitler's fascist partner, Mussolini, brought Italy into the war on 10 June, and the "Axis" was further strengthened with the signing of the Tripartite Pact between Germany, Italy and Japan on 27 September. The Balkan states soon became German satellites (map 2), and the remaining neutrals were forced to grant substantial economic concessions. Berlin, however, failed to achieve its strategic objectives. Against expectations, Britain refused to sue for peace and withstood the Blitz over the autumn of 1940. Unable to mount an invasion of Britain, the German foreign ministry and navy embarked on an "indirect strategy" against Britain.

Germany's submarine fleet was given the task of severing Britain's tenuous communications with the neutral United States. However, although the U-boats cut deep into Britain's reserves and posed a danger until the early summer of 1943, the indirect strategy failed to meet German expectations. Moreover, Italian efforts in 1940–41 to carve out a Mediterranean empire complicated rather than complemented Germany's war plans. Britain's maritime and imperial resources allowed it to inflict a series of humiliating setbacks on Italian forces in Egypt and Greece. Hitler was compelled to come to the aid of his ally and was drawn into campaigns of little strategic importance and marginal economic benefit, which ultimately delayed his invasion of the Soviet Union by several weeks.

## THE EASTERN FRONT

On 22 June 1941 Hitler began his attack on the Soviet Union (long regarded as the Nazis' principal ideological opponent, despite the 1939 pact). As well as massive military casualties, over three million Soviet prisoners of war were deliberately killed, through starvation or overwork,



▲ During the final months of the war a race took place between the Western Allies and the Soviet Union for control of German territory. The two armies eventually met west of the German capital Berlin and the Austrian capital Vienna. They agreed to divide these symbolically important cities into zones of occupation, with the Soviet Union controlling the surrounding territories and thus holding the upper hand.

and millions of civilians were enslaved in German farms and factories, where many of them died. By the time winter set in, German forces had reached the suburbs of Moscow, encircled Leningrad and controlled huge swathes of Soviet territory (map 1).

The Soviet Union was ill-prepared to meet the German onslaught. As military resistance crumbled, industrial plant was relocated away from the advancing German forces. Aid was forthcoming from Britain and the United States, and although it was not critical, it did cover important shortfalls in transportation and communications. On learning that Japan had decided against attacking the Soviet Union in the east, Stalin transferred troops from Siberia to meet the German attacks in 1941. Better prepared for the harsh climatic conditions, the Soviet forces counterattacked the following spring, and while Germany made impressive gains in the south, in an effort to control the Soviet Union's oil resources, the retaking of Stalingrad by the Soviets in February 1943 marked a turning point. Soviet success at the massive tank battle of Kursk in July began Germany's long retreat westwards, which ended when Berlin fell to Soviet forces two years later. In terms of the number of casualties suffered and of the resources expended, the Second World War in Europe was predominantly a struggle between the Soviet Union and Germany.

## THE "FINAL SOLUTION"

The war against the Soviet Union allowed Hitler to set in train the second component of his racial war: the elimination of European Jewry and those considered "defective". During 1942 death camps were erected in the occupied territories to exterminate Jews, gypsies, homosexuals and other "racial enemies" (map 2). By the end of the war some six million Jews, along with hundreds of thousands of other victims, had been gassed in the death camps, or starved, executed or worked to death in concentration camps. Of those that survived the camps, many died as they were forced to march away from the advancing Allies.

## THE DEMAND FOR A SECOND FRONT

Given the enormity of the struggle facing the Soviet Union, Stalin demanded immediate support from his western allies. In practical terms, however, there was little that could be done. Until late 1943 the contribution of Britain's strategic bombing offensive was meagre, and was maintained largely to placate Soviet demands for a second front. In November 1942, however, Anglo-American forces landed in French Morocco and Algeria and, in conjunction with British forces in Egypt, drove the Axis back to Tunisia (map 1). After five months of fighting, the two Allied pincers met outside Tunis and finally ejected Axis forces from North Africa by mid-May 1943.

Against the wishes of the Soviet Union and the United States, both of whom favoured landings in northern France, Britain insisted on mounting landings in Sicily and Italy. While these campaigns knocked Italy out of the war, they failed to provide a strategic breakthrough into central Europe. Competing strategic priorities and the U-boat menace to the Atlantic convoys meant that it was only in June 1944 that the Western Allies felt sufficiently confident to create a second front by landing troops in Normandy.

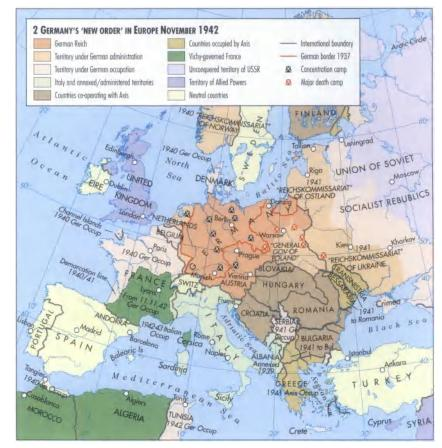
German defences did not, however, crumble. Despite the Allies' massive economic, military, intelligence and technical superiority, dogged German resistance forced the Allies to fight every step of the way. In the face of inevitable defeat, an opposition cabal tried to assassinate Hitler in July 1944, but was quickly crushed. Indeed, only in the Balkans and France did armed resistance to German domination meet with any real success. Nazi Germany had to be ground down by aerial bombardment and huge land offensives.

The political consequences of the total defeat of Germany were enormous. Mutual suspicions between the Allies quickly emerged as thoughts turned to the post-war world and the division of the spoils (map 3). Culturally, the war dealt a blow to western European civilization and confidence from which it has struggled to recover. Though it began, and was largely fought, in Europe, the Second World War spelt the end of European influence across the globe.

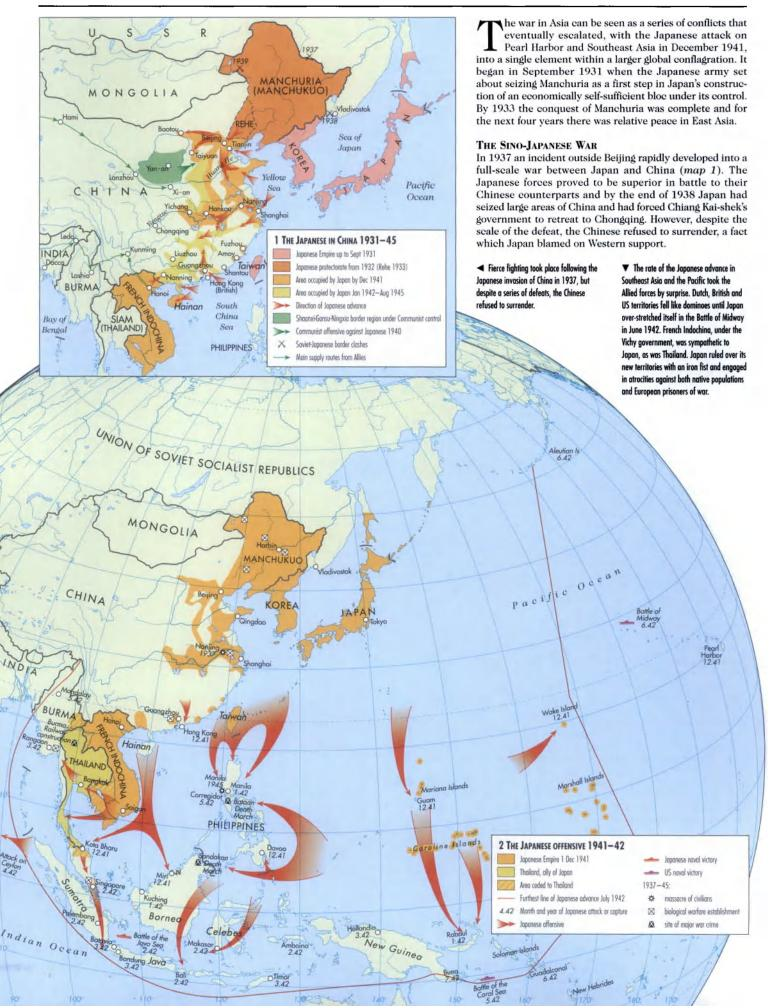


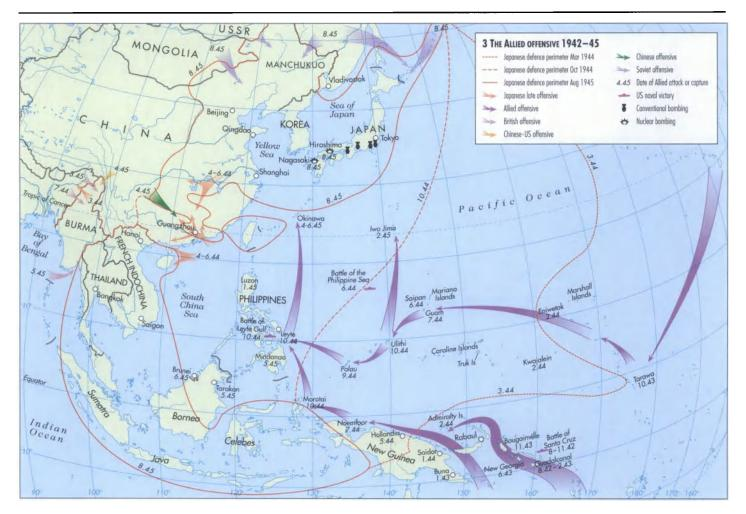
▲ Despite the non-aggression pact with the Soviet Union, signed by Foreign Minister von Ribbentrop in August 1939, Nazi Germany still regarded the communist Saviet Union as its natural enemy, and launched an attack in the summer of 1941. This poster offered the German people the stark choice of "Victory or Bolshevism".

▼ Nazi Germany retained control in its conquered territories by installing puppet governments in the Balkans and its own administrations in Poland and the vestern Soviet Union. Italian and German troops jointly occupied Greece until the Italian surrender in 1943. Concentration and death camps were constructed, to which "undesirables", and in particular Jews, were transported from across Europe.



## THE WAR IN ASIA 1931–45





Japan's answer to this problem was to try to use the war in Europe to its own advantage. In the summer of 1940, following the German offensive into western Europe (pages 232–33), Japan sought, through diplomatic means, greater access to the raw materials of the Dutch East Indies, French Indochina and Thailand. At the same time, in an effort to deter the United States from intervening in East Asia, it signed the Tripartite Pact with Germany and Italy. In response, the United States and Britain introduced a policy of economic sanctions, culminating, in July 1941, in an embargo on oil exports to Japan. Faced with complete economic collapse or war with the Allies, the Japanese chose the latter and on 7 December 1941 launched a rapid offensive into the western Pacific and Southeast Asia in the hope of establishing an impenetrable defensive perimeter.

## THE PACIFIC WAR

The speed and effectiveness of the Japanese attack, symbolized most notably by the assault on Pearl Harbor, took the US, British and Dutch forces by surprise and led to a series of humiliating defeats for the Western Allies in the first six months of the war. In February 1942 the British fortress at Singapore surrendered and by May the last US garrison in the Philippines had capitulated (*map 2*). Japan's victories led it to portray itself as the "liberator" of Asia from European imperialism. During the course of the war nominally independent states were established in Burma and the Philippines, and Japan's ally Thailand was allowed to annex areas of Indochina, Burma and Malaya. In reality, however, Japan ruled over its newly conquered territories with an iron fist and engaged in atrocities against the native population and European civilian detainees and prisoners of war.

The euphoria of victory was shortlived. In June 1942 Japan suffered its first major reverse when its naval expedition to seize the island of Midway ended in disaster with the loss of four aircraft carriers. From this point Japan was on the defensive and was out-manoeuvred strategically by the United States, which, through its "island-hopping" campaign in the western Pacific, was able to isolate the major Japanese bases such as Truk and Rabaul (map 3). In addition, Japan's war effort was undermined by the fact that it lacked the resources to replace its losses, with US submarines cutting the supply routes to Japan.

By 1945 it was clear that Japan was on the retreat, but the Americans feared that it would still cost many more lives to bring about its defeat. This was confirmed when the invasion of Okinawa in the spring of that year led to 10,000 American casualties. At first it was hoped that conventional bombing of Japanese cities and Soviet entry into the war in Asia would persuade Japan to capitulate, but by the summer hopes had turned to the use of the newly developed atomic bomb. The dropping of atomic bombs in early August on Hiroshima and Nagasaki – which resulted in the death of 140,000 people – and the Soviet invasion of Manchuria, proved to be the final blows for Japan, and on 15 August Emperor Hirohito announced the country's surrender.

Although Japan's attempt to carve out an empire had been defeated, the region did not return to the pre-war status quo. In Southeast Asia the war helped to inspire the rise of indigenous nationalism, which in turn laid the seeds for the wars of national liberation that were to continue into the 1970s (pages 250–51). In China the ineffectiveness of Chiang Kai-shek's regime and its dismal war record led many to look to the Chinese Communist Party as an alternative government and eivil war soon erupted (pages 254–55). For the United States the war demonstrated the importance of the western Pacific to its national security and led to a permanent commitment of American forces to the region. Japan, meanwhile, eschewed militarism and sought economic expansion by peaceful means. ▲ It took the Allies more than three years to regain territory that had fallen to Japan over a six-month period. Indeed, when Japan surrendered on 15 August 1945, following the dropping of atomic bombs on Hiroshima and Nagasaki, its troops still occupied a large part of Southeast Asia.

## THE SOVIET UNION AND EASTERN EUROPE 1945–89



▲ Nikita Khrushchev emerged victorious from the struggle for power that followed Stalin's death in 1953, and went on to denource Stalin's "reign of terror". He was deposed by conservative elements within the party in 1964 and his grandiose agricultral schemes and confrontational foreign policy, which had led the world to the brink of nuclear catastrophe during the Cuban Missile Crisis of 1962, was subsequently criticized.

▼ The 15 constituent republics of the Soviet Union were formed in the 1920s and 1930s, largely along ethnic lines. They were dominated by the Russian Federation, by far the largest and wealthiest of the republics. Russia was itself divided for administrative purposes into regions that had various degrees of local autonomy. The Soviet Union emerged from the Second World War victorious, but devastated by the loss of 26 million people. Despite territorial gains in the west (map 1) there was a severe shortage of labour, aggravated by the deportation to Siberia or Central Asia of returning prisoners of war, intellectuals from the newly gained territories and whole nations accused of collaboration with the Germans (including the Volga Germans, Crimean Tatars and Chechen-Ingush). The post-war Soviet Union consisted of 15 soviet republics, some of which also contained autonomous republics, regions and national areas (map 2).

After 1945 Stalin sought to re-establish control of the Soviet Union. Collective farms that had been destroyed during the war were reinstated, efforts were made to develop heavy industry, and the government returned to the use of terror as a way of controlling the population. Stalinism was extended wholesale to Eastern Europe, and by 1948 communist parties were in full control throughout the region (map 1). The economic development of the Eastern bloc was regulated from 1949 onwards by the Council for Mutual Economic Assistance (COMECON) and defence aims were unified in 1955 with the signing of the Warsaw Pact. Only Yugoslavia, where Tito had come to power independently of the Red Army, developed a non-Stalinist form of communism.

## KHRUSHCHEV AND BREZHNEV

Stalin died in March 1953 and by 1956, following a secret speech criticizing Stalin, Khrushchev had triumphed over his rivals. Political prisoners were released from the labour camps, and fresh emphasis was placed on the importance of agriculture, housing and the production of consumer goods. In order to achieve this economic change of direction at least partial decentralization was considered necessary. At the same time, Khrushchev poured money into nuclear and space research: the *Sputnik* satellite was launched in 1957, and in 1961 Yuri Gagarin made the first manned space flight.

The results of this new approach were mixed. Increased liberalization led to dissident movements in Russia and revolts across Eastern Europe. In 1956 both Poland and Hungary rose against Soviet rule. In Poland the Communist Party, under Gomulka, persuaded Khrushchev that a reformed communism would not threaten party control, but Hungary, which wanted to leave the Warsaw Pact, was invaded. Khrushchev improved relations with Yugoslavia, but his policies led to a split with China by 1960. Despite Khrushchev's successful visit to the United States in September 1959, relations with the West were soured by





▲ In 1948 communist parties, supported by the Soviet Union, were in control in Eastern Europe, and from then on communication between East and West was limited. Yugoslavia refused to align itself with the Soviet Union, Albania broke its economic ties in 1961, and from 1968 Romania developed a degree of independence.

the shooting down of a US reconnaissance plane over the Soviet Union in 1960, the building of the Berlin Wall in 1961, and the siting of Soviet nuclear missiles in Cuba in 1962 (pages 242-43).

Khrushchev was ousted by the Politburo in 1964, but economic reforms continued under Brezhnev and Kosygin until the invasion, in 1968, of Czechoslovakia, where Dubček threatened the Communist Party's monopoly on power. The Soviet Union then settled into a period characterized by a return to a centralized economy, with quotas that enforced quantity rather than quality. With the growing competition in armaments and space technology, and the Soviet Union's intervention on the side of the socialists in the Afghan Civil War, the Cold War intensified.

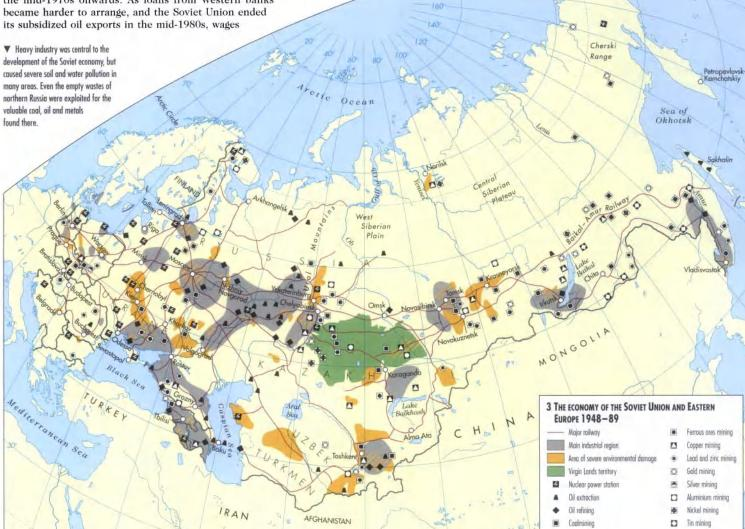
## ECONOMIC DEVELOPMENT

The post-war period saw a whole series of grandiose plans for scientific management of the economy. Although Stalin's plan for the "Transformation of Nature", through windbreaks and shelter belts across the Ukraine, was shelved in 1953, Khrushchev's "Virgin Lands" scheme to grow maize across northern Kazakh SSR (map 3) was implemented. The resulting soil erosion ruined 40,000 square kilometres (15,440 square miles) of land and forced the Soviet Union to import grain. His scheme of the early 1960s for supranational economic sectors across Eastern Europe, with the north concentrating on industry and the south on agriculture and raw materials, failed due to Romanian nationalism and caused Albania to establish closer links with China. A plan in 1971 for a giant computer grid to manage the whole Soviet economy was never implemented, and neither was the scheme to build a canal system that would have reversed the flow of several Siberian rivers in order to irrigate Central Asia.

Since 1917 "progress" had been envisaged as smoking factory chimneys and increased industrial production. However, Soviet economic growth rates of 5-6 per cent in the 1960s dropped to 2.7 per cent in 1976-80, and to 0 per cent in the early 1980s. Defence costs, the Afghan War and support for the countries of Eastern Europe were more than the economy could sustain. Rising expectations and a widespread black market led to labour unrest. Subsidies on food and housing took up large parts of the budget, and poor-quality consumer goods left people with little on which to spend their wages, resulting in money being put into private savings instead of back into the economy.

There were, however, successes in military and space technology, and in drilling for oil and natural gas, although exploitation of the Eastern bloc's rich mineral resources led to serious pollution - both in industrial areas and in previously untouched landscapes (map 3). The dangers inherent in using poorly built and inadequately managed nuclear power to generate electricity were brought home to the world by the explosion at the nuclear power plant at Chernobyl in 1986, although a larger, but unreported, nuclear accident had already occurred in 1957 at the test site "Chelyabinsk 40" in the Urals.

In Eastern Europe economic decline also set in from the mid-1970s onwards. As loans from Western banks became harder to arrange, and the Soviet Union ended



in Poland fell by 17 per cent in the period 1980-86. In Yugoslavia wages fell by 24 per cent over the same period. Declining living standards, environmental issues, pollution and related health concerns heightened demands for a release from Soviet domination.

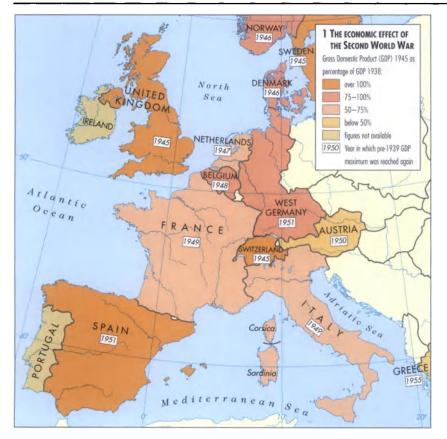
## MIKHAIL GORBACHEV

When Gorbachev came to power in 1985 it was clear that the economy needed radical reform and that the cost to the environment and to people's health had been catastrophic. Pipelines were leaking oil into the permafrost across northern Russia, and most of Russia's major rivers were polluted, in particular the Yenisei estuary around Norilsk. Grand projects, such as the building of the Baikal-Amur railway, had enabled the development of further mining enterprises, but in so doing had contributed to the destruction of the fragile ecosystem of Siberia. Damage to Lake Baikal from industrial effluent was an issue on which a growing green lobby focused, as was the drvingup of the Aral Sea, which lost 75 per cent of its volume and 50 per cent of its area between 1960 and 1989 due to overuse of its tributaries for irrigation.

Gorbachev's policies of glasnost (openness), perestroika (restructuring) and democratization initiated reforms that were to lead to the withdrawal of Soviet troops from Afghanistan in 1989, and to the ending of Soviet control of Eastern Europe.

180

## WESTERN EUROPE SINCE 1945



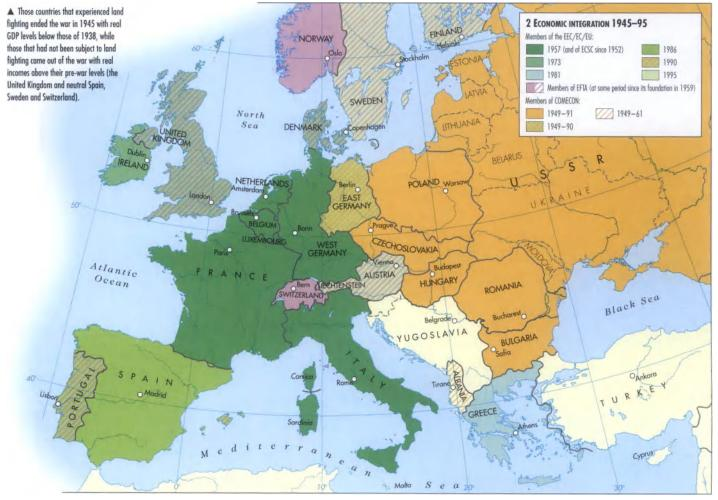
In the five decades after the end of the Second World War Western Europeans experienced an unprecedented increase in material prosperity. This was the outcome of almost uninterrupted economic growth which, by the end of the 20th century, had led to average per capita incomes more than three and a half times as high as in 1950, with the income gap between "rich" and "poor" countries within Western Europe much smaller than in the immediate postwar years. This rise in the material standard of living was associated with the increasing integration and interdependence of the European economies and their reliance on economic links with the rest of the world, underpinned by a profound structural transformation in which the relative importance of the agricultural sector declined. It was also associated with increasing political integration.

## PROBLEMS OF POST-WAR ECONOMIC RECONSTRUCTION

At least 40 million people died throughout Europe during the Second World War and there was extensive damage to factories, housing, transport and communications systems. In 1945 Western European countries were faced with implementing the transition from war to peace, reconstructing industries and re-establishing international trade and payments. The length of time it took for pre-war output levels to be restored largely corresponded to the amount of damage inflicted on individual economies by the war (map 1).

The immediate post-war period saw severe food shortages and a large number of displaced people. Economic

▼ The European Economic Community (EEC) was set up by the Treaty of Rome in 1957 and was renamed the European Community (EC) in 1967. As a first step towards stabilizing European currencies, the European Monetary System came into force in 1979. The Treaty of European Union was signed at Maastricht in February 1992, and the single European currency system (Euro) was launched on 1 January 1999.



recovery was soon got under way. A major constraint, however, was that Western Europe relied heavily on imports, especially from the United States, but had neither the currency reserves nor export dollar earnings to pay for them. To preserve their foreign currency reserves, European governments restricted imports from neighbouring countries, resulting in a low level of intra-European trade. In order to combat these problems and build Europe into a strong trading partner for the future, the United States announced the European Recovery Program (ERP or Marshall Plan). From 1948 to 1951 ERP funds enabled the countries of Western Europe to continue importing goods from the United States, and thus helped speed up the process of economic recovery. In return the United States put pressure on Western Europe to build and maintain constitutional democracy as a bulwark against the spread of communism and the revival of fascism.

Perhaps the most significant contribution of the ERP was the revitalization of intra-European trade through its support, in 1950, of the European Payments Union (EPU). This restored limited convertibility between European currencies while allowing member countries to maintain controls on imports from the dollar area. By 1958 the EPU had fulfilled its role, but the rapid expansion in trade had resulted in the increasing integration of the European economies – a process that many sought to take further.

### **EUROPEAN INTEGRATION**

Early French post-war plans for reconstruction called for the expansion of the national steel industry, while relying on unrestricted access to coal from the German Ruhr area. In 1950 France suggested the formation of a common market for coal and steel. With the "Benelux" countries, West Germany and Italy, it negotiated the Treaty of Paris which, in 1951, created the European Coal and Steel Community (ECSC). Its success encouraged member states to push economic integration further to create a customs union and common market - the European Economic Community (EEC) - which began to operate in 1958. This increased the liberalization of internal trade and provided access to a larger market, while offering a protective shield against non-members; it also enabled the implementation of common policies. The EEC grew, via the European Community (EC), into the European Union (EU) of 15 countries in 1995 (map 2). In 2004 this was enlarged by the addition of a further ten countries.

In 1959 the United Kingdom, which at that point had not signed up to the EEC, founded the European Free Trade Association (EFTA), and was joined initially by six other countries (map 2). Unlike the EEC/EC/EU, with its supranational institutional arrangements, EFTA was intergovernmental in nature. Yet with many of its members eventually joining the economically and politically more powerful Community, EFTA gradually lost its significance.

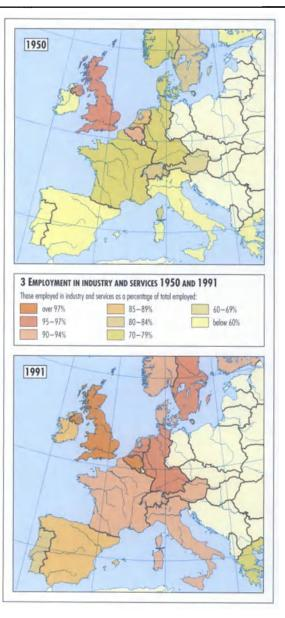
## ECONOMIC GROWTH IN POST-WAR EUROPE

Between 1950 and the mid-1990s all of Western Europe experienced an increase in material prosperity (*bar chart*), despite variations in the rates of economic growth between countries. Moreover, by 1994 the gap in per capita income between the poorest and the richest economies was much smaller than in 1950. After 1973 practically all these economies experienced a slow-down in growth whose extent, however, differed between countries.

Western Europe's post-war growth was closely associated with changes in the employment structure that saw a large -scale shift of resources out of agriculture and industry, especially into services (*map 3*).

## **POST-WAR POLITICS**

Closer economic integration was accompanied by gradual, though incomplete, political convergence. Institutions of parliamentary democracy had never previously been firmly established in southern Europe. The army-backed dictatorship of General Franco in Spain lasted until his death in




1975, but was followed by the restoration of the monarchy of King Juan Carlos, and free elections in 1977. Greece experienced a bitter civil war, a military coup in 1967, and seven years of dictatorship that gave way to a democratic system only in 1974. Democracy did not come to Portugal until 1985. Elsewhere in Western Europe democratic systems did not escape problems. Post-war France went through frequent changes of government until stability was achieved under Charles de Gaulle in the 1950s. Italy not only had many short-lived governments throughout the second half of the 20th century but endured a serious crisis of corruption at all levels of government in the 1990s.

The 1960s saw short-lived left-wing activism, especially in Italy and Germany. In Germany the environmentalist Green movement had limited electoral success in the 1970s. The challenge to consitutional democracy in the 1980s and 1990s came from extreme right-wing, essentially racist, movements, which were most successful electorally in France and Italy. Through most of the period from 1945 to the end of the century, power swung like a pendulum, or was shared, between moderate social democratic or Labour parties and moderate conservative parties. This was the case under voting systems based on proportional representation that encouraged negotiation between political groupings and, as in Britain, a "first-past-the-post" adversarial system that encouraged competition between them.

## During the second half of the 20th century employment patterns changed across Europe with the decline of the agricultural sector and the rise, in particular, of service industries.

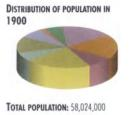
AVERAGE ANNUAL GROWTH OF GDP PER CAPITA THROUGHOUT WESTERN EUROPE



▲ Western Europe experienced particularly rapid economic growth from 1950 until the early 1970s. The large productivity gap separating Europe and the United States in the late 1940s was rapidly reduced, and repair to war-damaged economies and changes in economic policy also created growth. The price of raw materials remained low and there was little competition from the Asian economies. From the early 1970s onwards, however, although the Western European economies continued to grow, they did so at a much slower rate.

## THE UNITED STATES SINCE 1900

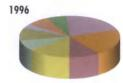
♥ After the Second World War people began to migrate from the industrialized northeast and Midwest to the Pacific region, where hightechnology industries were being developed. By the end of the century California was not only the most populous state but also an international economic powerhouse.



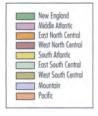
1941



TOTAL POPULATION: 131,595,000



TOTAL POPULATION: 265,285,000



Since 1900 there have been many dramatic changes in the nature of society in the United States. In 1900 the population was around 76 million, of whom more than half lived in either the northeast or Midwest (*pie charts*). Over 87 per cent were white and just over 10 per cent were African American. The life expectancy of an American born in 1900 was 47 years, and only 4 per cent of the population was over 65 years old. A large percentage still lived on farms, and in the years before the motorcar the railroads served as the lifeblood of the nation.

Over the coming decades great social, racial, technological and economic changes were to create a very different country. By the end of the century there were more than 270 million Americans. They were more racially diverse, more spread out (map 1), lived longer (76 years on average), were older (nearly 13 per cent were over 65) and generally richer (with an average Gross National Product per capita over five times that of the world average).

During the 20th century huge numbers of Americans migrated to the west and southwest in search of new jobs and greater opportunities. This mobility of labour helped the USA to remain a more flexible and productive economic power than other countries and was part of a realignment in the economy which saw the percentage employed in services increase from 40 to 76 per cent between 1920 and 1998. Meanwhile, employment in agriculture fell from 25 to 5 per cent and in industry from 35 to 19 per cent.

## IMMIGRATION AND CIVIL RIGHTS

Immigration to the USA reached a peak in the early years of the 20th century, but from the 1920s onwards a more restrictive approach was adopted. A quota system was introduced for each nationality, based on the percentage of the existing US population of that nationality. This enabled northern European immigrants to be favoured at the expense of those from other regions of the world.

In 1965 the quota system was replaced by a permitted annual total of immigrants. There was an increase in the number of Hispanic Americans (people originally from Latin America, Cuba and Puerto Rico) in US society. By the end of the century they made up over 10 per cent of the population and were the fastest-growing group in the country. The size of other ethnic groups also increased dramatically, in particular those from Japan, the Philippines, South and Southeast Asia. The Native American population also grew in the last decades of the century, although less dramatically: at the end of the 20th century they made up around 1 per cent of the population.

In 1900 African Americans were politically and socially marginalized, the majority living on farms in the Deep South  $(map\ 2)$  where their parents or grandparents – if not they themselves – had been slaves. While they were supposedly guaranteed equal rights by the constitution, most southern states, politically dominated by whites, enforced segregation. In many places they were discouraged from voting by poll taxes, literacy tests and other intimidatory tactics.

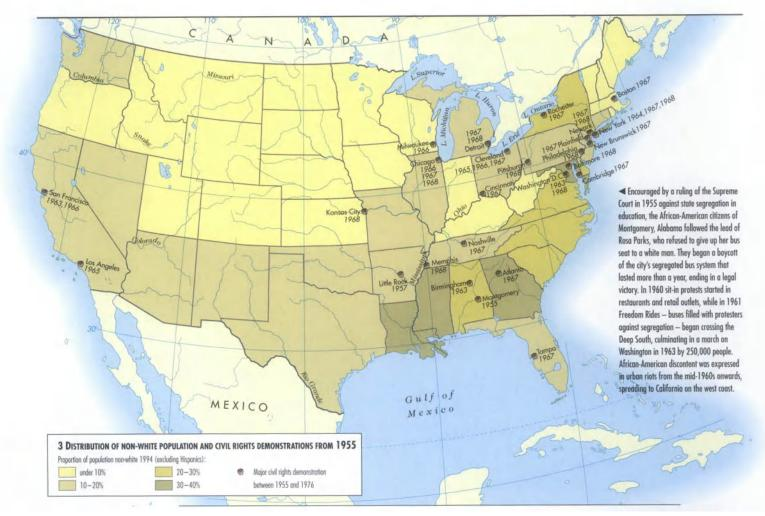
The industrial boom of the early 20th century, coupled with two world wars, created a need for factory workers in the northeast and Midwest. Many African Americans migrated there to find work and established neighbourhoods, with their own traditions and cultures, in cities such as New York, Detroit and Chicago. Their political power was still curtailed and, with the famous exception of Henry Ford's automobile plants, African Americans were usually given less prestigious and lower-paid jobs than whites.

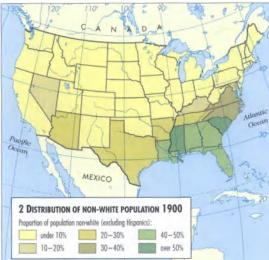
The Civil Rights movement began in the 1950s with pressure both from above and below. In 1954 the famous Supreme Court decision Brown v Board of Education attacked the notion of state segregation. In the 1950s African Americans protested against enforced segregation and in Montgomery, Alabama they forced the town authorities to let them sit with whites on town buses (map 3). Subsequently, not only the South but the USA as a whole was forced to confront the issue of racial inequality. The 1960s were particularly turbulent, with legal victories for equality being won in the face of continuing racism.

## **POLITICAL DEVELOPMENTS**

These social changes acted as a catalyst for some important political changes in the USA. At the beginning of the 20th century the country's two major political parties, the Republicans and the Democrats, were more sectional groupings – often with competing interests – than ideological entities. The Democrats were loyally supported by the bulk of southern whites, for reasons stretching back to Republican rule during the Civil War, and were also often backed by a large number of farmers from poorer western states and different ethnic coalitions in the large cities. By







▲ In 1900 African Americans remained concentrated in the southern states. Native Americans were scattered throughout the West, on reservations and territories to which they had been forcibly resettled in the 19th century. Hispanic Americans lived mainly in states that had been part of Mexico before 1848. By the end of the 20th century the population of many states had become more ethnically diverse (map 3). The non-white percentage of the population in the northeastern industrial regions, and in California, Texas and New Mexico, had increased markedly, partly as a result of internal migration, but also due to a large influx of migrant workers, many of whom were illegal immigrants. Successive US governments have placed restrictions on immigration, starting with the law of 1862 prohibiting Chinese immigration. However, illegal immigrants continue to find their way into the country, the majority crossing the border from Mexico, while others brave the dangers of the sea crossing from Cuba. contrast, the backbone of the Republican Party was the middle-class business community and farmers in the northeast and Midwest, though the party also garnered a large part of the working-class vote. There were other, smaller, parties, including the Socialists, but they invariably performed poorly at election time.

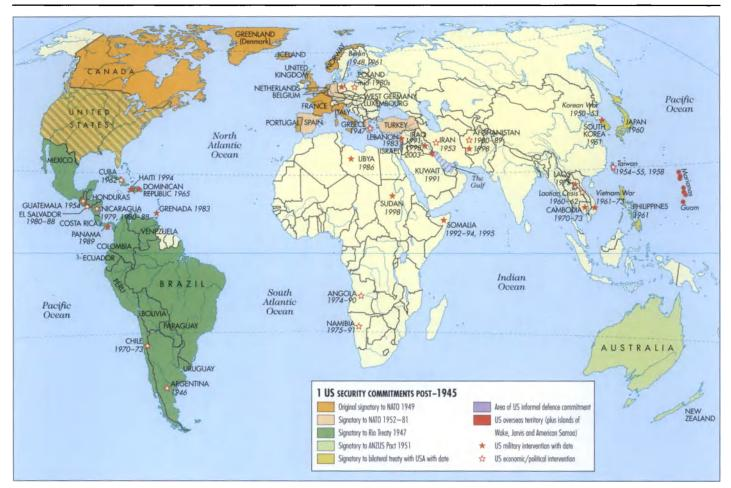
The situation began to change significantly during the era of the Great Depression (1929-33) and the subsequent New Deal policies of Democrat President Franklin D. Roosevelt (pages 228-29). Previously, African Americans had, when allowed to vote, almost always supported the Republicans (the party of Abraham Lincoln), but Roosevelt's massive increases in government social spending caused both they and many working-class white voters to switch allegiance to the Democrats. As a result, the Democrats took over the Republicans' previous role as the natural party of government, and from the 1930s regularly won a majority of the seats in Congress, especially in the House of Representatives. However, during the 1980s a reverse migration of southern whites, often evangelical Christians, into the Republican Party created a situation of approximate balance. The parties have now developed more distinctive ideologies, with the Republicans on the whole supporting fewer taxes, less government regulation and smaller government welfare plans than the Democrats.

Many of the changes that have occurred since 1900 have led to an ongoing and emotional debate about what exactly it means to be "an American". The traditional idea of a "melting pot", whereby immigrants were expected to shed many of their old customs in order to become fully American, has been challenged, particularly on the Left, by the idea of a "great mosaic". Ethnic minorities are now encouraged by some to maintain their separate identities, although other factions have fought this idea, believing that it could undermine the cohesion of the American nation.



▲ The Reverend Martin Luther King started his political life as leader of the Montgomery bus boycott. His policy of passive resistance, to which he adhered in the face of criticism from more militant African-American leaders, was based on the teachings of Gandhi. He was a powerful orator, famous for his "I have a dream" speech, first delivered in 1963. Despite important legislative victories won by the civil rights movement, protests became increasingly violent in the mid-1960s – a situation that was exacerbated when Dr King was assossinated in 1968.

## THE ROLE OF THE UNITED STATES IN THE WORLD SINCE 1945



▲ As the United States has become more powerful economically it has extended its area of involvement beyond the American continent to Africa, Southeast Asia and Europe. Although it has sometimes considered it necessary to employ force to defend its interests, in many instances economic backing or, conversely, the threat of trade sanctions has been sufficient to achieve its objectives. t the end of the Second World War the United States dominated the globe. It not only had the world's largest navy and air force, but it also dwarfed all other national economies. With most major European and Asian countries devastated by war, the United States produced half of the world's goods in 1945. The question facing the United States was what it should do with its tremendous power.

Before the Second World War US foreign policy had been unpredictable. With much of the country firmly isolationist, there was no national consensus as to what part the United States should take in world affairs. Most Americans seemed content to play a dominant role in North, Central and South America (*pages 226–27*) but had little interest in intervening in conflicts elsewhere. After the Second World War many of those responsible for US foreign policy, such as President Truman and Secretary of State George Marshall, considered isolationism was untenable given the strength of the Soviet Union.

Although the United States and the Soviet Union had been allies during the war, this relationship had been forced on them by necessity and a huge ideological rift still existed. In the period following the end of the war the Soviets increased their domination of Eastern Europe (*pages 236–37*), and many Americans worried that if the USA withdrew its forces from Western Europe the USSR would eventually dominate the whole continent. The USA, committed to free enterprise, and hitherto dependent on Europe for a large part of its export trade, was alarmed at the prospect of communist governments restricting trade with the non-communist world. Likewise, the Soviet government, led by Stalin, was suspicious of a Western Hemisphere dominated by the USA, and expressed doubt that capitalism and communism could peacefully coexist for long.

## THE COLD WAR YEARS

The perceived threat posed by the Soviet Union eventually proved decisive in the development of the United States into an economic and military world power. President Truman committed the USA to a policy of "containment", involving resistance to the spread of communism anywhere in the world. In 1949 the USA played a key role in the formation of the North Atlantic Treaty Organization (NATO) (map 1), which committed it to defending Western Europe. By this time the "Cold War" between the USA and the USSR was a reality and would continue to dominate international relations for the next four decades (pages 244-45).

There was a slight thaw in relations during the 1970s, when the USA (under presidents Nixon, Ford, and Carter) and the USSR (under General Secretary Brezhnev) adopted a policy of "detente", whereby the two countries tried to establish closer links of mutual understanding. However, this policy proved very controversial in the United States; many saw it as a capitulation to communism and called for greater confrontation with the USSR. In 1980 Ronald Reagan, one of the harshest critics of detente, was elected US president. He committed his country to rolling back the "evil empire", as he described the Soviet Union, and began the largest peacetime military build-up in the history of the United States.

Reagan and his advisers gambled that they could bankrupt the Soviet Union without causing all-out war and without damaging the US economy. In the end the policy seemed to work. The USSR, even though it devoted a far larger proportion of its economy to military expenditure than did the USA, found it impossible to match the advanced technology of its rival. By 1989 Soviet president Mikhail Gorbachev recognized that drastic changes were needed in order to reduce international tension and expand the Soviet economy. Gorbachev's liberalization led ultimately to the break-up of the Soviet Union in December 1991 (*pages 262–63*), as a result of which the United States lost its major adversary and the Cold War came to an end.

## INTERVENTION WORLDWIDE

The policy of the United States during the Cold War was eventually successful in destroying Soviet power, but it had



▲ In February 1945, Churchill, Roosevelt, and Stalin met at Yalta to discuss plans for the post-war division of Europe. As the leading superpower, the USA realized that its pre-war isolationist policy was no longer tenable, and that it had a major role to play in the reconstruction of Europe and in the encouragement of democratic regimes.

damaging repercussions for US international relations in some parts of the world. The USA often felt it necessary to overthrow or undermine regimes largely because they were influenced by communist ideas, while at the same time supporting manifestly corrupt and oppressive right-wing regimes considered friendly to the USA. Cuba, Guatemala, El Salvador, Nicaragua and Panama all had their governments either supported or besieged according to whether they were perceived by the US government as loyal or threatening (map 1). The most extreme example of US intervention was the Vietnam War. President Kennedy committed US ground troops to Vietnam in the early 1960s in an effort to "save" Vietnam and its neighbouring countries from communism (pages 250-51), but even with more than 500,000 troops fighting in Vietnam the US government could not "save" a people who did not wish to be saved. During the war 60,000 US military personnel and two million Vietnamese lost their lives, with millions more Vietnamese left wounded, orphaned, and homeless.

## TRADING LINKS AND GLOBALIZATION

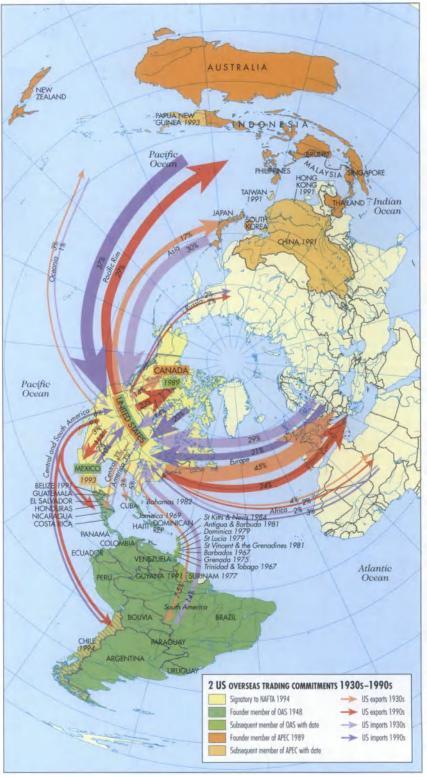
The United States strengthened trade with its American neighbours during the second half of the 20th century, and also looked westwards to the rapidly growing economies of Southeast Asia and East Asia. Various trade agreements reflected this shift of focus: the founding of the Organization of American States (OAS) in 1948, the signing of the North American Free Trade Agreement in 1992 (effective from 1994), and the founding of the Asia-Pacific Economic Cooperation Organization in 1989 (map 2). In the 1990s, US economic recovery encouraged the nation to play a leading role in the push towards more open global trading markets.

## THE WAR ON TERRORISM

On 11 September 2001, terrorists piloted two passenger aircraft into the World Trade Center, New York City. Millions watched on television as the towers collapsed. A third aircraft destroyed part of the Pentagon in Virginia, and a fourth jet crashed in Pennsylvania. More than 3,250 people died in the attacks. The United States produced evidence linking the attacks with Osama bin Laden, a Saudi dissident based in Afghanistan and leader of al-Qaeda, a loose network of terrorist groups.

On 8 October 2001, after building an international coalition against terrorism, US President George W. Bush launched air strikes against Afghanistan, targeting al-Qaeda bases and the Taliban government, which had refused to hand over bin Laden. In December 2001, Afghan opposition forces, backed by US and British special forces, overthrew the Taliban regime and an interim government took office. President Bush pledged a huge increase in US military spending to continue the "war on terrorism".

As part of this war, a US-led invasion of Iraq was launched on 20 March 2003. The regime of Saddam Hussein collapsed within three weeks and the invaders became an occupying force. This was still in place when a democratically elected Iraqi government was formed in 2005.





## ▲ The North American Free Trade Agreement (NAFTA), a tariff-free treaty between the USA, Canada, and Mexico signed in 1994, was followed by even more ambitious attempts to create wide free-trade areas. Both the Organization of American States (OAS) and the Asia-Pacific Economic Co-operation (APEC) Organization proclaimed their intention of establishing free trade between their member states, in 2005 and 2020 respectively.

■ On September 11, 2001, terrorists piloted two hijacked passenger aircraft into the twin towers of the World Trade Center, New York City. The towers collapsed, killing over 3,250 people — a higher number of fatalities than at Pearl Harbor in 1941.

## THE COLD WAR 1947–91



▲ The phenomenal force of the nuclear bomb, which had been so effectively demonstrated in Hiroshima and Nagasaki in August 1945, dominated the Cold War years, with both sides building up huge arsenals of weapons. In 1963, in the wake of the near-disastrous Cuban Missile Crisis, the United States and the Soviet Union agreed a test-ban treaty. However, despite the Strategic Arms Limitation talks, which culminated in the signing of treaties in 1972 (SALT I) and 1979 (SALT II), and the Strategic Arms Reduction Talks (START), which opened in 1982, the destructive capacity of the two superpowers continued to arew.

► At the end of the Second World War Korea, previously a Japanese colony, was divided along the 38th parallel. North Korea came under the control of a communistinspired, Soviet-backed regime, while South Korea was supported by the USA. In June 1950 North Korean troops advanced across the 38th parallel in a bid to unify the country. They had nearly gained control of the entire peninsula when United Nations (mostly US) troops landed both in the southeast of the country and at Inchon, behind North Korean lines.

The UN troops advanced almost to the border with China, which reacted to this apparent threat to its territory and launched an attack in support of the North Koreans. For the next two months the UN troops were on the defensive, but by June 1951 they had driven the Chinese and North Koreans back to a line north of the 38th parellel. Protracted negotiations followed, with a truce eventually being signed in July 1953. The war had resulted in an estimated four million casualties. The Cold War was an ideological, political and diplomatic conflict in the years 1947–91, between the United States and its allies on the one hand and the communist bloc led by the Soviet Union on the other. Characterized by extreme tension and hostility, it had a detrimental effect on international relations in this period.

At the Yalta Conference in February 1945 the United States, the Soviet Union and Britain had agreed that free elections would be held throughout Eastern Europe. It soon became apparent, however, that the Soviet Union under Stalin intended instead to fill the political vacuum in Eastern Europe with communist governments loyal to Moscow. By 1948 the governments of Poland, East Germany, Hungary, Romania, Bulgaria and Czechoslovakia had been transformed from multiparty coalitions, as envisaged by the Yalta Declaration, to governments composed entirely of communists who adhered strictly to the ideologies, policies and practices of the government in Moscow (pages 236–37). The "Iron Curtain", dividing the communist regimes from the rest of Europe, had fully descended.

## THE TRUMAN DOCTRINE

Despite these events in Europe, President Truman of the USA hoped that some form of co-operation with the USSR could continue. In February 1947, however, when the British announced that they were no longer able to provide economic and military support for the Greek and Turkish governments, the USA felt compelled to intervene. Not to do so might allow Greece, in particular, to fall to the communists, thus creating a threat to US global interests and national security. The result was the "Truman Doctrine",



which stated that the USA would oppose any further expansion of communist territory and would provide a financial package to help Greece and Turkey defend themselves from external interference. This was followed by the Marshall Plan, which provided \$13.5 billion in economic aid to the war-torn countries of Europe. It was hoped that this would combat the spread of communism across the continent, but it was only partially successful because the states in Eastern Europe refused, or were prevented by Moscow from accepting, Marshall Aid.

## THE DEEPENING OF THE WAR

Following the announcement of the Truman Doctrine, the Cold War deepened (map 1) with the Berlin Blockade of 1948–49, a communist uprising in Malaya in 1948, and the formation of the People's Republic of China in 1949, when the Chinese communists, led by Mao Zedong and supported by the USSR, finally defeated the US-backed forces of Chiang Kai-shek (pages 254–55). All these crises encouraged the creation of a string of Western military alliances to deter any further expansion of communist territory, beginning with the formation of the North Atlantic Treaty Organization (NATO) in 1949.

In the same year the USSR produced its first atomic bomb, and the Cold War took on a new character. From the point of view of the NATO countries the tension was increased, while the USSR, knowing that it could match NATO in nuclear capacity, gained in confidence. In 1955 it established with other Eastern European countries a military alliance known as the Warsaw Pact. Despite, or because of, the huge arsenal of nuclear weapons stockpiled by both sides, none was ever used in warfare. Indeed, the Cold War never resulted in actual combat between US and Soviet troops, the risk of nuclear weapons becoming involved being far too high. Instead, it took on the form of an arms race and later a space race - and the provision of economic aid and military equipment to other countries in order to gain political influence and thus strategic advantage. In some cases both sides intervened to defend their own ideology, and in a few cases one of them sent in troops.

The Korean War of 1950–53, when communist North Korea invaded South Korea, was one of the largest and bloodiest confrontations of the Cold War (map 2). It marked the beginning of over 12 years of intense global tension and rivalry between the superpowers, which culminated in the Cuban Missile Crisis of 1962 (map 3). The discovery by the USA of Soviet missiles being assembled on communist-led Cuba, within easy range of the US mainland, led to the gravest crisis of the Cold War. It almost resulted in a third world war, the tension easing only when the Soviet leader, Nikita Khrushchev, agreed to withdraw the missiles.

## THE THAWING OF THE WAR

Over the next 20 years both superpowers attempted to ease tensions and "thaw" the Cold War. The resulting "detente" produced superpower summit meetings and agreements to reduce nuclear arsenals. Meanwhile, competition between the superpowers continued in Vietnam where, between 1964 and 1973, the US deployed hundreds of thousands of troops to fight communist North Vietnamese forces who were attempting to unify their country (*pages 250–51*).

In 1979 detente was abruptly ended when the USSR invaded Afghanistan, producing a new period of tension and hostility between the superpowers, and a fresh arms race. This lasted until 1985 when the new Soviet leader, Mikhail Gorbachev, began to de-escalate the Cold War by reviving summit meetings and arms negotiations with the USA. He also began a process of internal reform in the USSR itself and gradually relaxed the Soviet grip on Eastern Europe. This resulted in the collapse of communism throughout the Eastern European bloc following the "People's Revolutions" of 1989 and 1990 (pages 264–65), and the dissolution of the Soviet Union (pages 262–63). With the demise of the USSR and the formal dissolution of the Warsaw Pact in 1991, the Cold War came to an end.



▲ In 1962 US reconnaissance flights detected evidence that the Soviet Union was building nuclear missile bases on Cuba, within range of the US mainland. A US naval

blockade, and a tense period during which nuclear war appeared likely, eventually resulted in the USSR, under Khrushchev, agreeing to dismantle the nuclear bases.

Europe, but the two sides' opposition to each

other was played out in conflicts - some of

a military nature - all over the world.

and economic confrontation between the

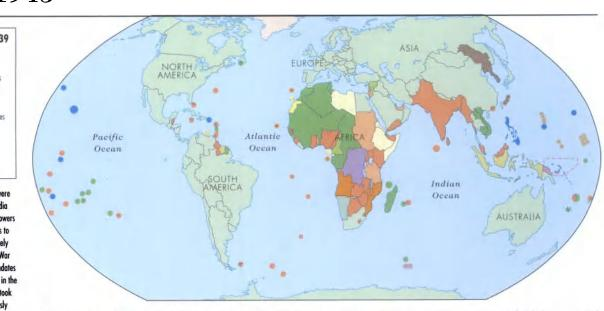
two superpowers and their allies. The area

of highest tension was along the "Iron

## THE BREAKDOWN OF EMPIRES SINCE 1945



► In 1939 large areas of the world were still under colonial rule, although in India and Africa, in particular, the colonial powers depended on indigenous political rulers to administer at the local level. Immediately after the conclusion of the First World War the League of Nations established mandates according to which countries victorious in the war, such as Britain and France, undertook to administer regions that had previously been colonies of Germany or the Ottoman Empire, with eventual independence as the ultimate goal. Japan was the only country to expand its empire during the inter-war period, moving into Manchuria in 1931 as a prelude to its full-scale assault on China in 1937.



B efore the Second World War the European colonial empires seemed largely secure (map 1). Despite independence movements in India (pages 248-49) and French Indochina (pages 250-51), and the growth of trade unions and early political movements in Africa and the Caribbean, colonial rule was widely expected to continue well into the 21st century. Yet within 20 years of the war's end most colonies had become independent, leaving only a few outposts whose future had still to be resolved (map 2).

The war's corrosive effects on colonialism were initially seen most clearly in Asia. Some colonies, such as Malaya and French Indochina, experienced invasion and occupation by Japanese forces, unleashing anti-colonial nationalism which could not be reversed after the war. The African colonies, meanwhile, became vital sources of military manpower and raw materials for the Allied war effort, the mobilization of which involved economic and social change. Colonial governments were forced to depart from their traditional approach of working through local political rulers and to adopt a more interventionist approach. This laid them open to local criticism of wartime restrictions, food shortages and many other hardships – grievances that often escalated into early forms of political protest.

Paradoxically, although the war weakened most of the colonial powers, it also increased their desire to utilize colonial resources to assist their own economic recovery after the war. The colonial powers sometimes used force in the face of growing local resistance to their rule, as seen in the unsuccessful attempts by the French and Dutch to re-establish control of Indochina and Indonesia respectively, and in Britain's ultimately successful campaign to defeat a communist insurrection in Malaya.

## THE INEVITABILITY OF INDEPENDENCE

Much of sub-Saharan Africa became independent between 1956 and 1962. Partly responding to the "winds of change" of African nationalism, Britain accelerated its plans for decolonization, and most of its African colonies became independent in the early 1960s (*map 2*). The major obstacle proved to be the resistance of white settlers to African





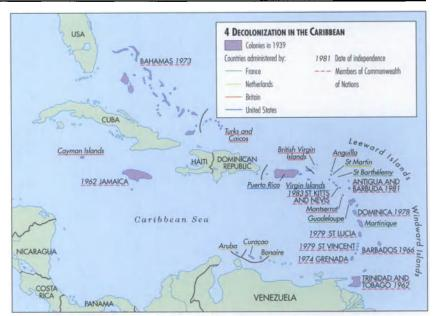
majority rule in East and Central Africa, and Zimbabwe's legal independence was delayed until 1980. By the 1970s only the Portuguese dictatorship seemed determined to retain its African colonies, fighting a series of protracted wars against guerrilla movements. The financial and human cost to Portugal was enormous, provoking a military coup and revolution in 1974, with the new government committed to rapid decolonization.

After 1945 colonialism increasingly became an international issue. Both the United States and the Soviet Union had traditionally been hostile to European colonial rule and had put pressure on their wartime allies, Britain and France, to make a commitment to reform. In the immediate post-war period the colonial powers attempted to raise the living standards of the indigenous peoples in their colonies, hoping thus to appease both local feeling within the colonies and the international community. As the Cold War intensified (pages 244-45), the superpowers competed for influence in the developing world, both in ex-colonies and in colonies soon to become independent. Moreover, the United Nations, now responsible for the territories mandated by the League of Nations, became an important forum for criticism of colonialism. Arguments for faster decolonization intensified as former colonies themselves became members of the UN.

An important factor by the early 1960s was the desire to avoid costly, and probably unwinnable, wars against colonial nationalist movements. The long and bloody Algerian War (1954–62), as a result of which France lost control of Algeria, had demonstrated the perils of opposing demands for independence. Furthermore, such conflicts risked escalating the Cold War if the communist bloc offered support to the forces fighting for independence.

Another consideration was the shifting pattern of international trade. By the late 1950s economic integration in Western Europe (*pages 238*–39) was giving rise to serious doubts about the likely returns from large-scale colonial investment. Moreover, as the French demonstrated, it was possible to decolonize while preserving many of the advantages, commercial and otherwise, of formal colonial rule. A major consideration influencing British and French policymakers, therefore, was the hope that their respective colonies would opt after independence to join the Commonwealth of Nations (*map 3*) or the French Community. The





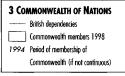
great majority of former British colonies did choose this form of continuing association, so that decolonization seldom represented an abrupt change in relationships. Despite the effective collapse of the French Community in 1960, France has maintained close economic, diplomatic and military links with many of its former possessions.

### SMALL ISLAND STATES

Decolonization posed the question of whether small island states, particularly those in the Caribbean  $(map \ 4)$  and the Pacific, could achieve viable independent nationhood. One solution was to group small territories together into larger political units. The Federation of the West Indies was formed in 1958 after many years of negotiation, although British Guiana and British Honduras opted not to join. However, when its larger, more prosperous members, Jamaica and Trinidad and Tobago, gained separate independence in 1962 the Federation was dissolved. Other island territories, such as Gibraltar, had originally been acquired for their strategic value, but this declined as Britain wound down its overseas defence commitments in the late 1960s and early 1970s.

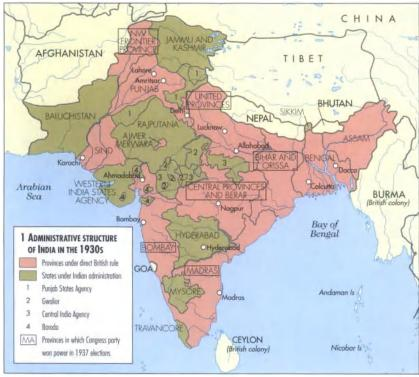
The remaining European dependencies  $(map \ 2)$  are mostly small territories, often islands. In some cases, notably the Falkland Islands/Malvinas (claimed by Argentina) and Gibraltar (claimed by Spain), the issue of sovereignty remains unresolved. In the case of Hong Kong and Macau, the return of sovereignty to China was agreed through negotiated settlements. Some small islands, especially in the Caribbean and Pacific, have opted for a limited form of independence, retaining association with their former colonial power in matters such as defence and diplomacy, while others, including many islands in French Polynesia, have rejected offers of independence. ▲ Because of their small size, many of the Caribbean islands are not economically viable as independent states. Attempts to form an economic and political union, known as the Federation of the West Indies, failed when the larger ex-colonies opted out, leaving islands such as Montserrat to be administered as British dependencies. All the ex-British colonies in the Caribbean opted to join the Commonwealth of Nations on achieving their independence.

▼ The expansion of the British Commonwealth (the Commonwealth of Nations) in 1947 to include India and Pakistan enabled the organization to evolve into a multi-ethnic grouping, which nearly all Britain's former colonies decided to join. South Africa left the Commonwealth in the face of condemnation of its policy of apartheid, but rejoined in 1994. Pakistan left in 1972 in protest at the admission of Bangladesh to the Commonwealth, but rejoined in 1989. In 1997 the first countries not previously British colonies – Cameroon and Mozambique – were admitted.





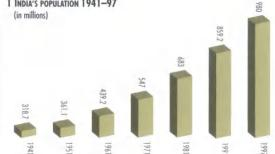
## SOUTH ASIA **SINCE 1920**

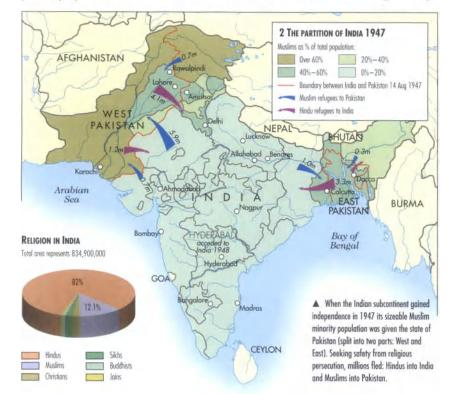


▲ The administration of India in the 1930s was undertaken in some areas by the British, but in others by local Indian rulers and agencies. In the 1937 elections the Congress Party won political control in provinces across the country.

India's population increased significantly in the second half of the 20th century, trebling in under 55 years. Its growth rate also accelerated, so that by the end of the century the population was increasing by 25 per cent every ten years.

1 INDIA'S POPULATION 1941-97





uring the 1920s and 1930s a struggle developed between Britain, determined to maintain control over its empire in India, and the growing force of Indian nationalism. Political reforms in 1919, which were ostensibly a step towards eventual self-government, gave elected Indians limited responsibility in provincial government, but failed to satisfy nationalists. Indian protests centred on the campaigns of non-violent civil disobedience organized by the nationalist leader, Mohandas Gandhi, seeking Indian self-rule. Gandhi, and the largely Hindu Indian National Congress Party, mobilized nationwide mass support, undermining British authority and causing alarm among India's large Muslim minority. By the late 1920s Congress was demanding complete independence. Britain's response was to combine repression (involving the detention of nationalist leaders - among them Gandhi and Jawaharlal Nehru) with constitutional reforms in 1935. These gave substantial power to autonomous provincial governments, while keeping overall control in British hands. In the 1937 provincial elections, Congress won power in a number of provinces (including the largely Muslim North West Frontier Province) (map 1).

The Second World War transformed the situation. In India Britain suspended talk of constitutional change until after the war and Congress ministers resigned in protest at India's involvement in the war without prior consultation. The cost of mobilizing India's economy to support the war effort was high, and was paid for by the victims of the Bengal famine of 1943 in which over one million people died. In 1942, faced by a possible Japanese invasion, Britain offered India independence after the war, in return for its wartime support. Congress replied with the massive "Ouit India" protest campaign, which resulted in its leaders being imprisoned until 1945. Meanwhile, the Muslim League committed itself to forming a separate Muslim state (Pakistan).

By 1945 Britain, lacking the will or the resources to rule by force, sought to accelerate India's independence. Britain hoped to maintain Indian unity through a federal structure, but Congress insisted on a strong, centralized government, while the Muslim League demanded greater provincial autonomy. In the face of violence between the Hindu and Muslim communities, Congress agreed to the partition of India, with the creation of a separate Pakistan from the mainly Muslim western provinces and Bengal. In August 1947 India and Pakistan became independent (map 2), and millions of Hindu and Muslim refugees subsequently sought safety in the two new states. At least one million people died in attacks and reprisal killings carried out by one or other of the opposing religious groups. Despite the mass migration, India's population still includes a substantial proportion of Muslims (pie chart).

## INDIA SINCE INDEPENDENCE

Since independence India has remained the world's largest democracy. During the premiership of Nehru (1947-64), his government introduced five-year plans, and controlled foreign and private enterprise, in an effort to increase agricultural and industrial production. Given India's rapidly growing population (bar chart 1) it was imperative to boost food production and the late 1960s saw the beginnings of a "green revolution", in which modern farming techniques were employed with some success (bar chart 2). Attempts were made to attack poverty and social underprivilege, although measures to emancipate women and the lower castes were seen as challenging traditional Hindu values.

In 1966 Nehru's daughter, Indira Gandhi, became prime minister. Her attempts to tackle mass poverty and encourage birth control alienated conservative opinion. She was found guilty of electoral corruption in 1975 and declared a state of emergency. Briefly imprisoned in 1978, Mrs Gandhi regained power in 1980. During the 1980s communal tensions re-emerged, with minority groups demanding greater recognition (map 3). Growing Sikh separatism led to Mrs Gandhi's assassination by Sikh extremists in 1984. Tensions also emerged between the central government and India's Naga, Tamil and Muslim communities.

## PAKISTAN AND BANGLADESH

Pakistan began life as two ethnically distinct territories physically separated by India (map 2). The country faced poverty and political division, aggravated by West Pakistan's attempts to assert its dominance over East Pakistan. Whereas India was a leading force in the non-aligned movement, Pakistan aligned itself with the Western nations. While the Indian army remained non-political, Pakistan's army, which first seized power in 1958, often intervened in politics. During the 1960s the economic gap between West and East Pakistan widened. In East Pakistan separatism developed under Sheikh Mujib-ur-Rahman, whose Awami League triumphed in the 1970 elections. When West Pakistan sent troops to restore order in 1971, civil war broke out and India intervened on Mujib's behalf. Pakistan was defeated and an independent Bangladesh was created in January 1972. Continuing political instability and military interventions have since added to Bangladesh's problems of mass poverty.

Zulfikar Ali Bhutto's modernization programme in the early 1970s alienated many in Pakistan, and in 1977 he was ousted in a military coup led by General Zia-ul-Haq, who sought to create a more Islamic state. Through subsequent periods of military rule and democracy, the country faced the problems of Islamic fundamentalism and separatism.

## SRI LANKA

The British colony of Ceylon contained, in addition to its majority Buddhist Sinhalese population, a large Hindu Tamil minority. When it became independent in 1948 government attempts to make Sinhalese the official language alienated the Tamil minority, who campaigned for autonomy. In 1960 Mrs Sirimavo Bandaranaike became the world's first woman prime minister. She changed the country's name to Sri Lanka in 1972 and pursued radical socialist policies. Her successor, Junius Jayawardene, reversed this trend and tried to appease the Tamil community. However, in 1983 longstanding ethnic tensions erupted into a prolonged civil war which Indian military intervention in 1987 failed to end.

## TERRITORIAL DISPUTES

Since independence, South Asia has witnessed several major territorial disputes (map 3). Relations between India and Pakistan were soured by their rival claims to Jammu and Kashmir. Immediately after the formation of India and Pakistan, from which Kashmir initially remained independent, the new Pakistan government sent troops to lav claim to the predominantly Muslim state. The Hindu maharaja, Sir Hari Singh, immediately acceded the state to India, who sent troops in his support, forcing the Pakistanis into a partial withdrawal. The United Nations intervened and ruled in 1949 that a plebiscite should take place, but the two sides failed to reach agreement on how this should be administered. In 1965 serious fighting between India and Pakistan culminated in a Soviet-arranged truce, and in 1972 each country accepted that the dispute should be solved bilaterally. Violent protests in Kashmir for greater autonomy have, however, persisted since the 1980s.

Territorial disputes between India and China escalated after China absorbed Tibet in 1959. In October 1962 China invaded India in Arunachal Pradesh, forcing Indian troops to retreat before a ceasefire was arranged. These regional tensions have led both India and Pakistan to maintain large armies and to develop nuclear weapons. In 2002 there was a threat of war between the two countries over Kashmir.





▲ The dynastic tradition in South Asian politics has led to several women holding positions of power. Sirimavo Bandaranaike took control of the Sri Lankan Freedom Party following her husband's assassination and became the warld's first woman prime minister in 1960. She served a further term during the 1970s and in 1994 was appointed for a third by her daughter Chandrikk Kumaratunga, who was then serving as president.

◄ Since independence in 1947 India and Pakistan have continued to dispute control of Jammu and Kashmir. China also claims a small area of this mountainous region. Elsewhere, border disputes have occurred between India and China, and between Bhutan and China. In 1971 East Pakistan broke away from West Pakistan to form the independent state of Bangladesh, and both Pakistan and India have experienced claims for autonomy from people within their borders, among them the Baluchis in Pakistan and the Nagas in Assam.

The subcontinent's most serious separatist activity has been that of the Tamils in Sri Lanka, where an estimated 65,000 people were killed in a 20-year civil war before the declaration of a ceasefire in 2002.

▼ Improvements in agricultural practices in India, known as the "green revolution", led to marked increases in productivity from the 1960s to the 1980s, with the amount of wheat harvested more than trebling.

1975-79

Rice When

**2 AGRICULTURAL PRODUCTION** 

IN INDIA 1961-84

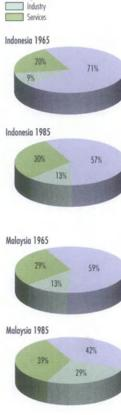
(in millions of tonnes)

980-84

## SOUTHEAST ASIA SINCE 1920

## **CHANGES IN THE LABOUR FORCE**

Agriculture



▲ As elsewhere in the world, Southeast Asia has seen a substantial increase in the number of people employed in services and industry in recent decades, at the expense of agriculture.

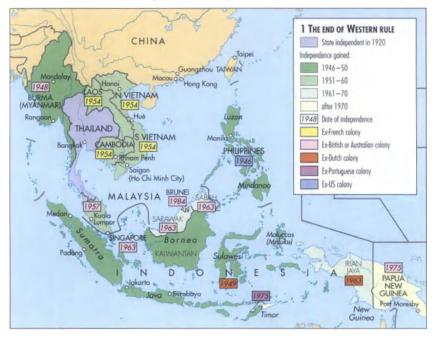
▼ The Federation of Malaysia was formed in 1963 but Singapore, an original member, left in 1965. Brunei remains self-governing. The Republic of Indonesia, formed in 1949, has occupied East Timor since 1975. In 1920 Thailand was the only country in Southeast Asia that was not under Western colonial administration, although indigenous anti-colonial movements had been established in most parts of the region, even if in rudimentary form. The next 55 years were to be dominated by the struggle for self-determination – a process which differed markedly from country to country (map 1).

At one extreme was the peaceful transfer of power in the Philippines, which had become a colony of the United States at the conclusion of the Spanish–American War in 1898. The United States, with its strong anti-colonial tradition, was uncomfortable with its new responsibilities and moved rapidly to transfer political and administrative powers to Filipinos. In 1935 it established the Philippine Commonwealth, granting the Filipino government control of internal affairs, and promising full independence on 4 July 1946. To a large degree, the process of decolonization was driven by the colonial power itself.

At the other extreme was the turbulent situation in French Indochina and the Dutch East Indies, where anticolonial agitation was, for much of the 1920s and 1930s, vigorously suppressed by colonial administrations. Between the two extremes was Burma, where, under pressure from the constitutional advances being made in India (*pages* 248–49), the British transferred some administrative responsibilities to the Burmese in the early 1920s.

The Western colonial presence in Southeast Asia was shattered by the Japanese military advance into the region between December 1941 and April 1942 (pages 234–35). The fiercely anti-Western sentiments expressed by the Japanese, and their effective destruction of the myth of white supremacy, influenced the political aspirations of the indigenous populations of the region. Following the Japanese surrender in August 1945, the Dutch and French faced severe opposition to their attempts to re-establish control over their former colonies. In the Dutch East Indies a fierce military and political battle was waged between the Dutch and the forces of the newly declared Republic of Indonesia until, towards the end of 1949, the United States – acting through the United Nations – put pressure on the Dutch to withdraw.

Burma achieved independence early in 1948, but was almost immediately riven by ethnic and political splits. In 1962 it became a military-led state in which all dissent was ruthlessly crushed. British rule in Malaya came to an end by peaceful negotiation in 1957, although from 1948 to 1960 British and Commonwealth troops were involved in the suppression of a major communist rebellion in the country.

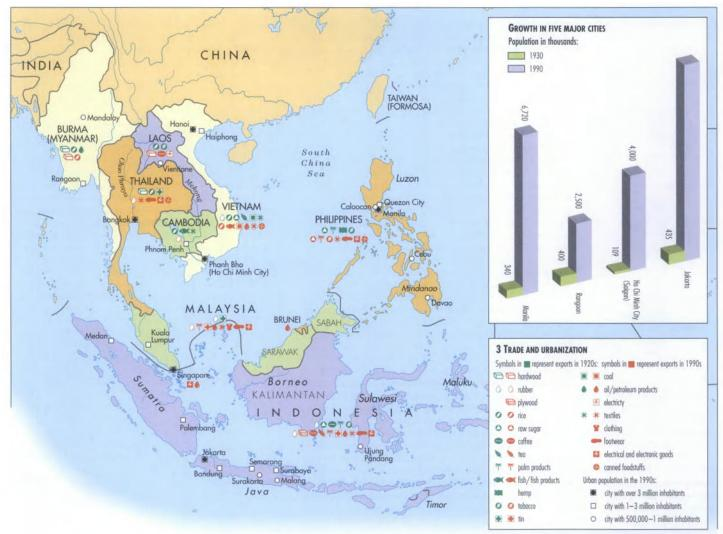




▲ Vietnam's struggle for independence from the French resulted, in 1954, in the division of the country into communist North Vietnam and US-backed South Vietnam. North Vietnam attempted to overthrow the southern regime and reunify the country. The United States, anxious to prevent the spread of communism, became militarily involved in the 1960s but was eventually defeated by the Vietcong's guerrilla tactics.

## THE VIETNAM WAR

In French Indochina the anti-colonial struggle was to last much longer. Open conflict between the French and the Vietminh, in effect the Indochinese Communist Party, broke out in December 1946, after negotiations to reconcile the ambitions of French colonialists and Vietnamese nationalists had failed. After a long, draining guerrilla war, the French forces were defeated at Dien Bien Phu in 1954. (The Vietnamese were the only people in Southeast Asia to achieve the withdrawal of a colonial power by military victory.) However, at the Geneva Conference which opened in May 1954, the Communists failed to secure a united Vietnam under their control. Instead, they were forced partly by pressures imposed by China, the Soviet Union, and the United States - to accept a temporary division along the 17th parallel pending elections in 1956 (map 2). From 1955 a strongly anti-communist government was established in



the South, under the leadership of Ngo Dinh Diem, and was soon receiving massive US economic and military support. In the late 1950s communist North Vietnam began the armed struggle to overthrow the southern regime, funnelling supplies of men and arms down the Ho Chi Minh Trail – in reality a shifting complex of jungle routes – into the South.

The United States first committed ground troops to Vietnam in 1965, although much of its military might took the form of mass bomber raids from bases in Thailand and aircraft-carriers in the South China Sea against the Ho Chi Minh Trail and urban centres in North Vietnam. In early 1968, while celebrations were underway for the lunar New Year (Tet), the communist Vietcong launched fierce attacks against urban centres across South Vietnam - the "Tet Offensive". However, despite some striking successes including Vietcong fighting their way into the compound of the US Embassy in Saigon - the offensive failed to dislodge the southern regime and its ally. In 1970, in an attempt to protect its forces in the south, the United States launched an invasion into eastern Cambodia with the aim of destroying the communist sanctuaries there. It was now clear, however, that the United States could not defeat the Vietcong and, following strong domestic pressure, US forces were withdrawn from Vietnam by the end of March 1973. In April 1975 communist troops entered Saigon, the southern regime collapsed, and Vietnam was united under communist rule.

## THE POST-COLONIAL ERA

The period since the mid-1960s has seen an extraordinary economic transformation in large parts of Southeast Asia. From being principally exporters of agricultural products and minerals, Thailand, Malaysia, Singapore, Indonesia and, to some degree, the Philippines, have developed a substantial industrial base, exporting finished manufactured goods – including electrical and electronic goods, clothing and footwear – to markets across the world (map 3). This was largely achieved through heavy investment by East Asian, European and American multinational companies, which took advantage of Southeast Asia's low wage costs. High economic growth rates were sustained over a number of decades, with a particularly rapid spurt in the late 1980s.


The industrialization of Southeast Asia was mirrored by the rapid pace of urbanization. Cities expanded rapidly (*bar chart*), with the result that a high proportion of the population now live in shanty towns surrounding the prosperous commercial centres. Rapid economic growth created fortunes for Southeast Asia's tycoons, with the large urban middle class and those living in rural areas also benefiting.

Southeast Asia's long boom was brought to a sudden halt in the middle of 1997. Beginning with the Thai baht, many of the region's major currencies came under intense speculative pressure and were forced to devalue. Stock markets plunged and banks crashed. In the wake of the financial meltdown unemployment soared and large sections of the population faced severe economic hardship. The causes of the crisis differed from economy to economy, but the overcommitment of largely unregulated banks, widespread corruption and unsustainable budget deficits by governments with over-ambitious spending plans were clearly important factors.

The economic crisis had serious political consequences in 1998. Riots in Indonesia in May led to the end of President Suharto's 30-year period in power, and in Malaysia a split in the dominant political party, coupled with popular protest against corruption, provoked a serious challenge to the prime minister, Mahathir bin Muhammad. ▲ Southeast Asia has for centuries been a provider of raw materials to Western and Japanese manufacturers. While exports of agricultural products (including hardwoods from its rapidly diminishing rainforests) continue, Malaysia, Indonesia, the Philippines and Thailand have also developed into producers of manufactured goods, in particular electrical and electronic products. As their industrial sector has expanded so have their cities, with people flooding in from agricultural regions in the hope of finding relatively well-paid employment in manufacturing and expanding service industries.

## JAPAN SINCE 1945

## THE CHALLENGE OF AN AGEING POPULATION



▲ During the 1960s Japan benefited from a youthful and rapidly growing working population, but the children of the post-war "baby boom" will eventually reach retirement age. Social and financial adjustments will be required in order to provide a decent standard of living for a large population of pensioners. Defeat in the Pacific War (1941–45) left Japan without an empire and with an industrial economy in ruins. The Allied (predominantly American) occupiers moved swiftly to incorporate democratic reforms into a revised constitution. The emperor was retained as a ceremonial figure, but power was exercised by a legislature elected by universal suffrage. The great industrial combines (*xaibatsu*) that had dominated the pre-war economy (*pages* 200–1) were broken up, labour unions were legalized, and the power of rural landlords was destroyed by wholesale land reforms that favoured small family farms.

The reforming zeal of the occupying authorities was, however, of little immediate significance to most ordinary Japanese, for whom the economic hardships of war and its aftermath were compounded by the repatriation of millions of former soldiers and colonists, and the post-war "baby boom". The failure of the economy to recover sufficiently to meet the day-to-day needs of the population soon led to revisions in economic policy, and these changes were reinforced by the political fallout from the victory of the Communists in China and the outbreak of war on the Korean Peninsula in 1950 (pages 244-45). By the time the United States administration ended in 1952, Japan had been redefined as a bastion of anti-communism in East Asia, and expenditure of around \$3.5 billion by the United States military during the Korean War had stimulated the economy into growth.

## ECONOMIC EXPANSION

Over the next two decades Japan enjoyed an extraordinary period of economic expansion. Industrial production had recovered to pre-war levels by 1955, and during the 1960s average annual growth rates exceeded 10 per cent. This success, which became a model for other Asian economies, rested on a fortuitous combination of external and internal circumstances. Japan's deficiencies in mineral resources were of little importance in an era when cheap raw materials could be acquired easily from overseas. The United States offered a ready market for manufactured exports, made more competitive by an increasingly undervalued currency. It also provided access to industrial expertise for Japanese technologists. Foreign policy focused overwhelmingly on trade promotion, although one important territorial issue was resolved with the return of Okinawa to Japanese sovereignty by the United States in 1972.

The "family state" of pre-war times was replaced by a "developmental state", in which a stable political regime under the conservative Liberal Democrats allowed major industrial groupings to re-emerge under the guiding hand of an elite bureaucracy. Large-scale movements of population from the countryside to the cities (*map 1*) guaranteed a supply of youthful and well-educated workers for Japan's factories; labour relations based on company unions and employment for life helped to

CHUGOKU

YUSHU

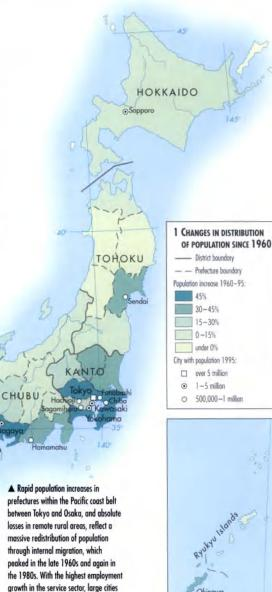
Ok

SHIKOKU

secure support for economic growth as the primary goal of the nation. A high rate of savings ensured adequate supplies of capital. As wealth accumulated, domestic demand became an increasingly important source of growth.

By the late 1960s it was apparent that such unrestrained economic expansion had environmental costs, with outbreaks of illnesses caused by industrial pollution – such as "Minamata Disease" and "Yokkaichi Asthma" – serious enough to attract international attention. Labour shortages in Japan's cities reinforced pressure for industry to relocate or raise productivity (map 2). Trade friction with the United States and a sharp revaluation of the yen preceded the oil crisis of 1973–74 (pages 272–73). Japan's vulnerability to disruption in the supply of an energy source on which it had become almost wholly dependent was exposed amid panic buying of daily essentials by the public, rapid inflation and the temporary cessation of growth.

Japan responded quickly and effectively to these challenges. Energy-intensive heavy industries were obliged to raise their efficiency and clean up their effluents or move overseas, as Japan felt the effect of competition from Korea and the other emerging industrial economies in East Asia. Small, fuel-efficient cars were suddenly in demand, and



have been popular destinations for economic migrants.

252

▼ In the 1960s Japanese manufacturing

was largely dominated by heavy industries

manufacturing, were increasingly important.

In the 1980s new industries, such as those

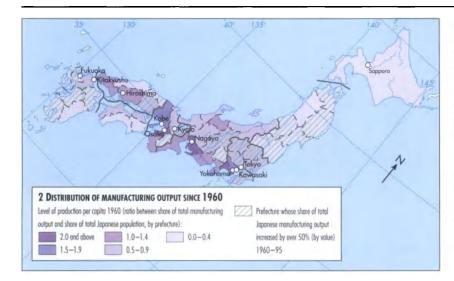
electronic equipment, experienced a boom and continued to expand in the 1990s.

producing semiconductors and other

such as steel production and shipbuilding.

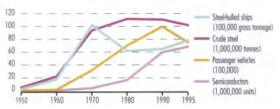
By the 1970s, however, more profitable

industries, in particular vehicle



◄ The major industrial regions in Japan were established before the Second World War. Investment was concentrated there in the 1960s to take advantage of the existing infrastructure. However, labour shortages, high land prices and pollution controls in large cities, plus competition from overseas, fuelled a relocation of industry within Japan to areas that had not previously proved attractive to investors.

THE CHANGING BALANCE OF INDUSTRIAL PRODUCTION



exports responded quickly, until the threat of protective tariffs from countries in North America and Europe on cars exported from Japan forced Japanese car manufacturers to increase their production in these regions. Industry shifted towards "knowledge-intensive" sectors such as electronics (graph), in which Japan established international standards and dominated world markets. Growth did slow from the heady rates of the 1960s, but still averaged over 4 per cent per annum in 1974 to 1985, and Japan was able to weather the second oil crisis of 1978.

### FOREIGN RELATIONS AND TRADE

As the 1980s progressed, relations with the United States became more problematic. The cost to the United States of protecting Japan during the Cold War was high, while Japan grew ever richer on burgeoning trade surpluses. The United States became sensitive to the effect of imports from Japan on job prospects at home. It put restraints on trade in manufactured goods between the two countries, and pressure on Japan to open up its markets to US farm produce, such as rice. Japanese agriculture itself was by now heavily subsidized and plagued by inefficiencies linked to the small farms inherited from the land reforms of the 1940s. It attempted, unsuccessfully, to adapt to competition from imports by changing the crops that it produced.

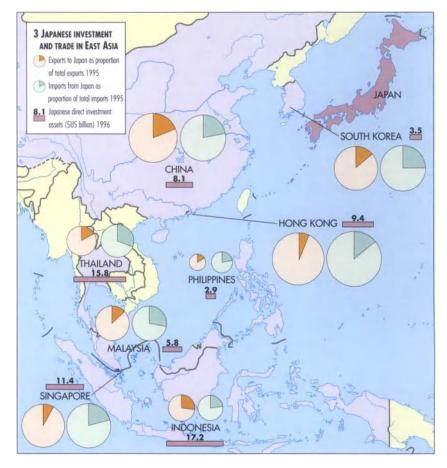
The Plaza Agreement of 1985, between the United States, Japan, France, Germany and the United Kingdom, sought to resolve global trade imbalances by expanding Japan's domestic demand. The rapid appreciation of the yen was also expected to make Japanese products less competitive in international markets and to boost imports to Japan. Yet again, however, Japanese industry responded by shifting up a gear: in a flurry of direct investment in East and Southeast Asia, manufacturers sought to avoid high Japanese wages by moving production overseas (map 3).

This process was known as "hollowing out". It was matched by a rapid expansion in Japan's foreign aid, the aim of which was to support infrastructural improvements in neighbouring countries. This facilitated production of, and created additional demand for, Japanese products in these countries. Japan became the centre of a regional manufacturing system tied together by trade flows of raw materials, components and manufactured goods. Tokyo was transformed into one of the world's three great financial centres. Investments at home and overseas were buoyed up by low interest rates and the willingness of banks to lend against property assets, which soared in value. This speculative "bubble economy" finally burst in the early 1990s as land prices collapsed, obliging the government to shore up the ailing banking sector. The banks' problems were compounded by the subsequent economic crisis in Southeast Asia (pages 250-51) as loans to finance new factories in Thailand, Indonesia and elsewhere turned sour.

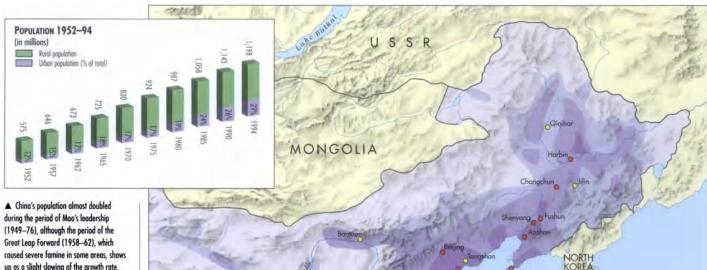
In the latter half of the 1990s Japan, with the world's highest life expectancy, was beginning to adjust to social changes brought about by a population in which the proportion of older people was growing (*bar charts*). Its politicians were attempting to relax bureaucratic control of domestic markets and to continue the reform of its financial systems. Such changes were a necessary counterpart to the growing climate of openness in Japan's trade and financial relations with the outside world.

The popular opposition to military participation in the Gulf War of 1991, and Japan's inability to counter the threat posed by North Korean missiles, indicated the mismatch between Japan's status as a pre-eminent global economic power and its low political and military profile. The occupation by Russia of the islands to the northeast of Japan also remained a sensitive issue at the end of the century.

▼ The "hollowing out" of the Japanese economy, which saw Japanese direct investment in Asia increase tenfold between 1985 and 1990, added a new dimension to Japan's economic ties to other countries in the region, which had previously been dominated by imports of raw materials, and exports of products manufactured in Japan.



# THE PEOPLE'S REPUBLIC OF CHINA SINCE 1949



caused severe famine in some areas, shows up as a slight slowing of the growth rate. Attempts were made during the 1970s to restrict the size of families, culminating in a law passed in 1979 (generally considered to have failed) limiting married couples to one child. As in many other developing countries, a falling death rate has ensured that, despite a reduced birth rate, the population continues to grow - officially at around 1 per cent per year, although this takes no account of a large, mobile unregistered population, mainly to be found in rural China. The country's urban population has grown steadily as a proportion of the total, except for the period of the Cultural Revolution (1966-72), when it declined.

INDIA

BURMA

China has the largest population of any country in the world. At the time of Mao's death in 1976 the majority were clustered, as they had been for centuries, in the rich agricultural regions, with around 20 per cent of the population in cities.



▲ In the mid-1960s Mao Zedong successfully reasserted control over the Communist Party by empowering Chinese youth in his Cultural Revolution. The Little Red Book, containing Mao's political axioms, became a symbol of revolutionary zeal, not only in China but also around the world.

the People's Republic of China was founded on 1 October 1949, following the defeat of the Japanese invaders and the unification of the country under a single government. The immediate priorities were to establish law and order, implement land reforms, balance the state budget, stabilize prices and nationalize industry. Having gained public support for these essentially nationalistic policies, from the mid-1950s onwards Chairman Mao Zedong began to introduce communist reforms. Initially, the communist programme was heavily influenced by the Soviet Union, with whom China had signed a pact in 1950. It involved wholesale rural and urban collectivization, with the assets of large property owners being taken over by the state. Those of smaller property owners were given to communes, supervised by the Communist Party. Other radical social measures were passed, including giving women equal

VIETNAM

AOS

# THE FIVE-YEAR PLANS

The main thrust of the programme was industrialization, formalized into a series of five-year plans. During the first of these (1953–58), over 100 industrial projects were set up with the help of machinery and expertise from the Soviet Union. The aim was to create an economy that did not depend on imports from capitalist countries, and the policy was initially effective in changing China's economy from one based on agriculture to one based on heavy industry.

legal status with men in terms of marriage and employment.

In his second five-year plan, known as the "Great Leap Forward", Mao rejected the Soviet model and developed a specifically Chinese communism based on peasant labour. He instructed collectives to build and run small-scale iron and steel foundries. However, not only did it prove impossible to produce metal of an acceptable standard, but the scheme also took labour away from the agricultural sector. Production of food dropped as a consequence, leading to a nationwide famine that claimed tens of millions of lives (*bar chart 1*). The plan also seriously backfired in the industrial sector, with production dropping by up to 50 per cent, forcing the government to de-industrialize the economy. China's economic growth was temporarily halted.

JAPAN

**1 POPULATION DISTRIBUTION** 

50-199 (130-515)

10-49 (26-129)

0 - 9(0 - 25)

over 1,000,000

500,000 to 1,000,000

City with population of:

•

IN 1976 Inhabitants per sq km (sq mile): over 200 (over 515)

### THE CULTURAL REVOLUTION

ona (Britis

Chairman Mao's main concern was to promote his ideology and increase his power, leading him into conflict with other, more pragmatic, members of his government, in particular President Liu Shaoqi. Mao launched his Cultural Revolution in 1966 in an attempt to revive his control over the party and society. Party officials, teachers and factory managers were among those in authority who were verbally and physically attacked, imprisoned or sent to work in labour camps. There they were joined by millions of young people, whose schools and universities had been closed. Industrial production was severely disrupted, and the economy brought near to bankruptcy during the ten-year process.

### FOREIGN POLICY UNDER MAO

Immediately after the revolution of 1949, China allied itself with the Soviet Union and gave assistance to independence movements in Southeast Asia. It also provided troops to assist the North Koreans in their efforts to unify their country in 1950, and aided the Vietnamese in their battle to expel the French from Indochina in the early 1950s. From the early 1960s, however, China's relations with the Soviet Union soured, mainly due to Khrushchev's repudiation of Stalin's policies. At the same time, China also lost support among the neutral, newly independent countries of the developing world when it crushed anti-Chinese opposition in Tibet, and entered into a border dispute with India. The Cultural Revolution was a period of intense xenophobia, but in 1971 Mao, in an apparent reversal of policy, welcomed President Nixon's initiative to normalize relations with the United States. In October of that year the People's Republic of China replaced Taiwan in the United Nations and re-entered the world stage.

#### CHINA AFTER MAO

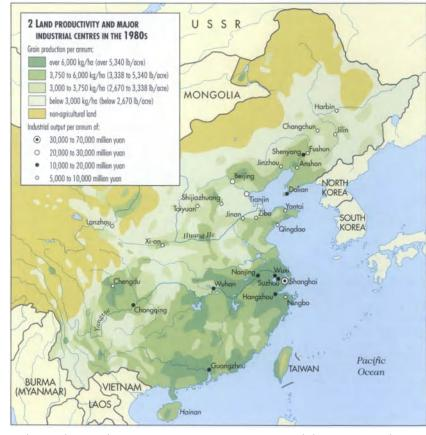
Mao's death in 1976 initiated a power struggle between the "Gang of Four" (which included Mao's widow) and Deng Xiaoping. Deng emerged the victor, and during his era (1978–97) pragmatism prevailed. Faced with a rapidly expanding population (map 1 and bar chart), economic growth became the stated priority, to be brought about by a policy of "four modernizations" (in industry, agriculture, science and technology, and the army). China's industrial output rose steadily during the 1980s, and increased dramatically during the 1990s by over 20 per cent each year. In the agricultural sector China made important gains through the reform of farming practices. Although the total land area committed to agriculture remained much the same, yields improved enormously (map 2).

From 1978 onwards state ownership and planning were reduced, "the market" was respected and nurtured, and property rights were gradually defined. Communes were abolished and citizens permitted to run private businesses and engage in market activities. Instead of attempting to make China self-sufficient, the new regime adopted an export-led growth strategy, copied from other newly industrialized countries.

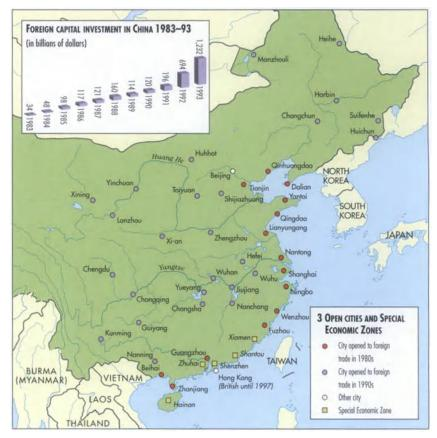
## **DEMANDS FOR DEMOCRACY**

As China became more open to Western economic principles and ideology during the 1980s, many people, in particular students, began also to demand modernization of the political system. Although the paramount leader Deng resisted these demands, Communist Party General Secretary Hu Yaobang was more open to change. Hu's demotion and subsequent death triggered pro-democracy demonstrations in many major cities during April 1989. Throughout May demonstrators occupied the vast Tiananmen Square in Beijing, demanding Deng's dismissal and political reform. With the world's press watching, the Chinese government held back for several weeks. However, overnight on 3-4 June the army moved in to disperse the demonstrators. Hundreds were killed and thousands were injured; arrests, imprisonments and executions followed. The international outrage that resulted soured China's relations with the outside world and briefly affected foreign investment, which had, since the 1980s, been channelled through China's "Special Economic Zones" and "open cities" (map 3 and bar chart).

In July 1997, shortly after Deng's death, Hong Kong was returned to Chinese rule (and designated a "Special Administrative Region"). Later that year the Chinese government decided to privatize state-owned enterprises operating at a loss – roughly 30 per cent of the state sector. With mounting unemployment from the collapse of the public sector, the trend towards a semi-capitalist society continues in uneasy contrast to the strict party control, creating a great deal of uncertainty about the political and economic future of the world's most populous nation.



▲ The majority of industrial production in the 1980s was to be found along the Yangtze River, which was used to transport raw materials and finished goods to internal and foreign markets. ✓ Communist China represents a vast potential market to the capitalist economies. Special Economic Zones, in which a free market economy (including foreign goods and capital) could function, were established by the Chinese government in the 1980s as an experiment. They were followed by "open cities", initially along the coast but later inland, where foreign businesses have special access to the vast Chinese market.



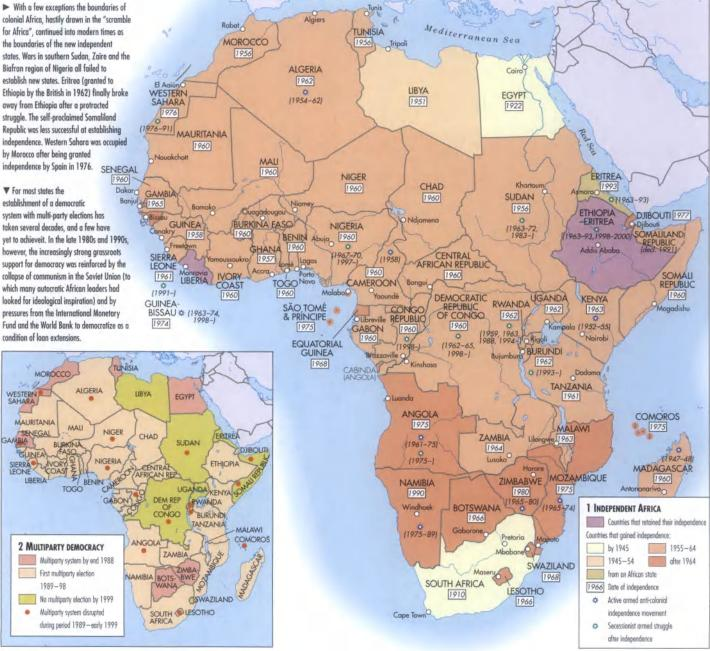
# **AFRICA SINCE 1939**

uring the heyday of colonial power in Africa in the 1920s and 1930s, it looked as though European control would survive into the far distant future (pages 206–7). The ease with which African countries were drawn into the Second World War highlighted their status as European possessions. North Africa became a major theatre of conflict, and many African soldiers served with the Allied armies. African colonies were also used as major sources of vital raw materials and foodstuffs.

The war stimulated economic development in Africa. Industrialization and urbanization increased markedly, as did the production of foodstuffs and cash crops by African cultivators. In political terms, the refusal of the colonial powers to extend to Africa the democratic ideals for which they had fought in Europe sharpened Africans' sense of the injustice of colonialism. The independence granted to India in 1947 and other countries in Asia around this time encouraged African nationalists to press for similar political freedoms in their own continent. The rise of an educated African elite, which took advantage of new economic opportunities and skill shortages in the colonial bureaucracy, provided a social base for the developing anti-colonial consciousness. A growing desire for independence was also fuelled by the fact that in the years immediately after the war, Britain and France relied on African raw materials, purchased at artificially depressed prices, to rebuild their shattered economies. Between 1945 and 1951 Britain made a profit of £140 million on commodity transactions with its African colonies, while injecting only \$40 million in return via the Colonial Development and Welfare Acts.

## THE GAINING OF INDEPENDENCE

The speed with which the process of gaining independence swept through Africa was in many ways a mirror image of the hasty 19th-century partition of Africa among the colonial powers. Libya gained independence in 1951 largely because the United Nations could not agree who should control the former Italian colony. The vast British-controlled Sudan gained independence in 1956, as did the French colony of Tunisia. It was, however, the achievement of independence by the Gold Coast as Ghana in 1957, spearheaded by the charismatic pan-Africanist leader



colonial Africa, hastily drawn in the "scramble for Africa", continued into modern times as the boundaries of the new independent states. Wars in southern Sudan, Zaire and the Biafran region of Nigeria all failed to establish new states. Eritrea (granted to Ethiopia by the British in 1962) finally broke away from Ethiopia after a protracted struggle. The self-proclaimed Somaliland Republic was less successful at establishing independence, Western Sahara was occupied by Morocco after being granted independence by Spain in 1976.

▼ For most states the establishment of a democratic system with multi-party elections has taken several decades, and a few have yet to achieveit. In the late 1980s and 1990s. however, the increasingly strong grassroots support for democracy was reinforced by the collapse of communism in the Soviet Union (to which many autocratic African leaders had looked for ideological inspiration) and by pressures from the International Monetary Fund and the World Bank to democratize as a

ZIMBABWE

SWAZILAND



Kwame Nkrumah, that sparked off a wave of decolonization in sub-Saharan Africa. Ghana provided a model of relatively peaceful transition to independence, while in French-controlled Algeria and British-occupied Kenya protracted and bitter insurrection was waged by the National Liberation Front (FLN) and the Mau Mau movement respectively.

Most African colonies gained their independence in the years between 1956 and 1962 (map 1). In some instances the process was hurried and unplanned. The hastily granted independence of the Belgian Congo (Zaire, now Democratic Republic of Congo) in 1960 resulted in the attemptedsecession of the copper-rich southern region, giving rise to political instability and foreign interference that characterized the post-independence history of many African states.

Not all African countries gained independence during the first wave of national liberation. The Portuguese colonies of Angola and Mozambique finally won independence only after a coup d'etat in Lisbon in April 1974, led by General Spinola. The struggle in Guinea-Bissau (which had claimed its independence a year earlier) persuaded Spinola that the Portuguese African empire could no longer be sustained. A bitter guerrilla war was also fought in Southern Rhodesia (Zimbabwe), against a white colonial regime that had proclaimed its own independence from Britain in 1965. After Zimbabwe, where black African rule was finally achieved in 1980, the only African states still to achieve freedom for blacks were South Africa and its illegally occupied satellite, Namibia (map 3). Although Namibia won its independence in 1990, black South Africans did not vote in a national election until 1994, when Nelson Mandela (who had spent 27 years as a political prisoner) became president (map 4).

#### AFTER INDEPENDENCE

The upsurge of African nationalism, which brought so many countries to independence, also engendered huge optimism and unrealistic expectations of rapid economic development. All too often, however, the new governing elites were illprepared for office, ambitious development plans went awry, expectations of rapid industrialization were misplaced, and political instability became endemic. During the Cold War (pages 244-45) competition for influence in Africa became an important proxy for global conflict, and former colonial powers could exert great economic power. Foreign aid was often provided in the form of military training and weaponry, rather than as a stimulus to economic development.



**4 SOUTH AFRICA AFTER APARTHEID** 

Party in control of Provincial Assembly 1994:

African National Congress (ANC)

Provincial boundary

National Party

NAMIBIA

Inkotha Freedom Party

pressure, eventually led to President de Klerk's announcement of the abolition of apartheid and the release from prison of the ANC leader, Nelson Mandela, in 1990.

When the Ghanaian president Nkrumah was deposed in a coup in 1966, much of the early optimism for independent Africa began to wane. The civil war that broke out when Biafra sought to secede from Nigeria in 1967 highlighted the problems of military involvement in civil affairs, and of the failure of nationalism to supersede ethnic divisions.


## ECONOMIC AND SOCIAL DEVELOPMENTS

Many African countries have made solid economic and social progress since independence, with massive provision of primary and secondary schooling, and the extension of basic health facilities. Growing networks of rural clinics and the availability of cheap drugs have done much to enhance life expectancy and improve infant mortality figures, although the rapid spread of AIDS in some regions is effectively undoing many of these advances (pages 274-79).

Following independence, countries such as Ghana and Mozambique adopted the rhetoric of socialist transformation; others, such as Kenya and the Ivory Coast, proclaimed the benefits of capitalism, while Tanzania sought to disengage itself from the world economy and concentrate on autonomous development. Although none of these approaches proved particularly successful in the long run, many African countries made considerable economic progress in the 1950s and 1960s as a result of relatively high commodity prices. In Nigeria the exploitation of oil reserves provided spectacular wealth for its political elite.

Africa suffered a major economic crisis in the 1970s as a result of massive increases in oil prices (pages 272-73). Falling commodity prices and increased interest rates severely affected those economies that had been encouraged to borrow on international markets. By the mid-1980s some, such as Zambia, were so stricken by debt that they had no option but to accept "structural adjustment programmes" proposed by the International Monetary Fund, remodelling their economies on free-market principles and enforcing cuts in social provision. As a result, large parts of Africa experienced economic stagnation during the 1980s.

In the early 1990s optimism replaced the euphoria of the independence era and the gloom of the 1980s, as several civil wars ended and democratic elections were held across the continent. As the decade wore on, however, such optimism appeared ill-founded as bitter ethnic and religious disputes and civil wars broke out and the prospect of democracy and development receded in several key states.



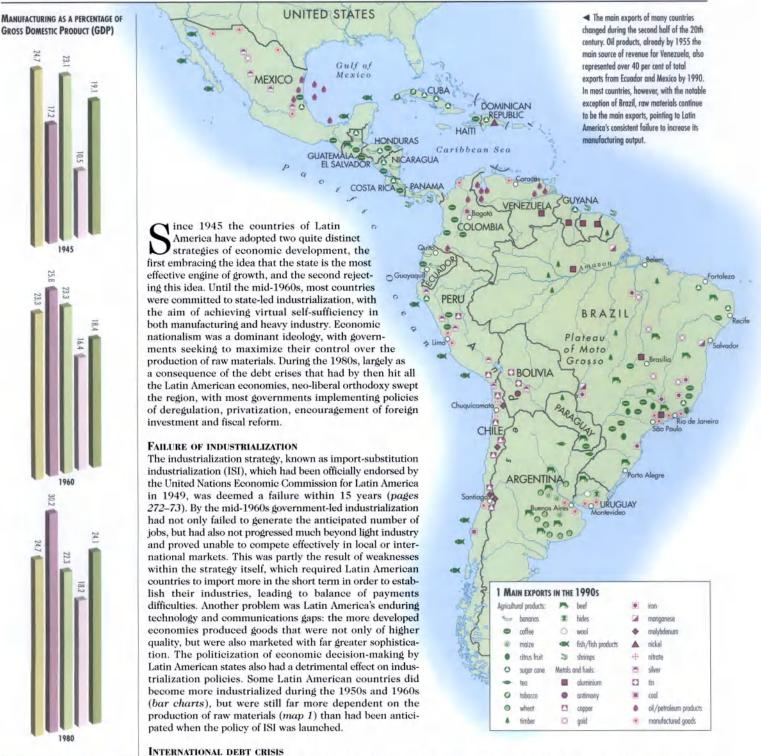
Congress was victorious, taking 63 per cent

of the vote, and Nelson Mandela was sworn

in as President of South Africa in May 1994.

A wave of popular support brought Nelson Mandela to power in the 1994 elections. Many material and social advances have been made, although expectations of rapid improvements in living conditions for the black majority population have proved somewhat over-optimistic.

# LATIN AMERICA **SINCE 1945**



early 1980s. The major cause, however, was the disintegration, during the 1960s, of the system of international financial regulation that had been in place since 1944. When oil price rises in 1973 led to a surplus of "petro-▲ The main Latin American economies dollars" on the international lending markets, Latin have met with mixed success in their attempts to industrialize. While Brazil and American countries, which had never succeeded in gener-Colombia managed to improve their ating internally the levels of capital needed for development, appeared to be ideal targets for loans. With economic manufacturing output in the 1950s (and Mexico produced a spurt between 1960 depression and inflation in the developed economies, these and 1980), output for Argentina and Chile loans were effectively set at very low, or even negative, remained static as a percentage of Gross interest rates. When US interest rates rose dramatically in the early 1980s, Latin American countries found themselves

The failure of the industrialization model was one factor

contributing to the debt crises that hit Latin America in the

unable to service their debts. As bankers hastened to call on the services of the International Monetary Fund (IMF), most debtor countries were obliged to sign stabilization agreements with the IMF as a prerequisite to the rescheduling of their debts. The aim of these agreements was to cut spending and increase exports, thereby maximizing revenue to make interest payments.

The 1980s are referred to as "the lost decade" of Latin American development; economies contracted and there was a huge net transfer of capital out of the region. In the 1990s capital investment returned to Latin America, and it is now accepted that much of the original debt will probably not be repaid. However, Latin America could continue to be burdened by interest payments well into the 21st century.

Domestic Product.

Argenting

Brazil

Chile

Colombio

Mexico

### POLITICAL DEVELOPMENTS

Politically, this period saw the introduction of full suffrage throughout the region, with women granted the vote by the mid-1950s in all Latin American countries, and literacy qualifications gradually dropped, although not until as late as 1989 in the case of Brazil. However, for much of the period the democratic process was compromised at best, and completely suspended at worst. Most countries were governed by populist regimes in the 1940s and 1950s which, although elected, tended to use dictatorial methods once in power. Argentina's Juan Domingo Perón (1946–55) was the classic example. Nevertheless, populism generated a level of political activity among the masses which alarmed those in the property-owning classes to such an extent that most were prepared to support military coups in the 1960s and 1970s.

Such fears were shared by US governments, whose longstanding concerns about political stability in Latin America had acquired particular urgency because of the Cold War (pages 244–45). During the late 1940s and 1950s, the United States had taken care to consolidate not only its political alliances with Latin American nations (in the Organization of American States) but also its military links, with the USA supplying most of Latin America's weapons and military training (map 2). In these circumstances, the military coups of the 1960s and 1970s ushered in regimes influenced partly by the management techniques and



- 1 USA attempts to thwart election of Perón (1946)
- 2 Popular Revolution neutralized by US economic pressure (1952)
- 3 CIA-organized invasion overthrows Arbenz (1954) following expropriation of United Fruit Company lands
- 4 Nationalist revolution (1959) and alliance with USSR (1960). USA declares economic embargo and CIA organizes failed Bay of Pigs invasion (1961). Cuban Missile Crisis (1962)
- 5 Covert intervention by USA against elected Marxist government of Popular Unity (1970-73)
- 6 Military intervention to suppress possible communist influence (1965)
- 7 Revolution (1979): USA funds counter-revolutionary movement (1980s)
- 8 Covert intervention by USA to defeat left-wing guerrillas (1980-88)
- 9 US invasion to restore stable government (1983)
- 10 US invasion to arrest President Noriega on charges of drug trafficking (1989)
- 11 "Negotiated" US invasion to restore democracy (1994)
- 12 North American Free Trade Agreement (1994)

▲ In the second half of the 20th century the United States extended its sphere of influence beyond its immediate neighbours in Central America and the Caribbean into South America. It used not only covert but also occasionally direct methods in its attempts to quash what it perceived as attempts by the Soviet Union to gain a foothold in the USA's "backyard" through communist-inspired political movements.



development economics learned either in the USA itself or at national military training schools based on the US model. The military leaders argued that only they were capable of bringing about national development and that the democratic process would have to be suspended until the country was "ready" for electoral politics. The repression for which these regimes became internationally condemned was directed initially at the Left, but gradually acquired a random nature designed to inhibit all political activity, even among moderates.

Although the military stayed in power for lengthy periods of time (Brazil 1964–85, Argentina 1976–83 and Chile 1973–89), they proved no more able than civilian politicians to achieve economic development; indeed, they presided over the debt crises (and, in many cases, their purchases of weapons contributed substantially to the debt). A process of redemocratization began in Latin America in 1980, and by 1990 there were elected governments in every country of the region apart from Cuba.

Most Latin American countries are still some distance away from being fully consolidated liberal democracies, with civilian control over the military, respect for civil rights, freedom of the press and broadly representative political parties. The process of resisting authoritarianism stimulated a wide range of grassroots organizations concerned with, for example, human rights, women's issues and neighbourhood self-help, many of which are reluctant to be recruited by formal political parties. The question of ethnic identities (map 3) also assumed an increasing significance, particularly in 1992, the quincentennial of the European "conquest", "discovery" or "encounter" with the Americas. (The very term used to describe Columbus's landing in 1492 is highly disputed, reflecting the intractability of the ethnic and cultural issues at stake.) There is still a potentially dangerous gap between the concerns of the people and of the government in many Latin American countries.



▲ Between 1956 and 1958 Fidel Castro led a revolutionary movement in Cuba that resulted in the overthrow of the dictator Fulgencio Batista on 1 January 1959 and the installation of Castro as president.

# THE MIDDLE EAST SINCE 1945

▼ An estimated 70 per cent of the world's known oil reserves are located in the Middle East and North Africa, mainly on the Arabian Peninsula and in the Gulf. The resultant oil boom facilitated the rapid modernization of the producer states. It also contributed to the economies of the surrounding countries, partly through the wages paid to immigrant workers in Saudi Arabia and the Gulf states, and partly through the provision by the oil-rich countries of politically motivated development aid. The Organization of Petroleum Exporting Countries (OPEC), whose most powerful members are in the Middle East, attempts to ensure a minimum price for crude oil by controlling supplies.

During the Second World War calls for independence intensified from the territories in the Middle East held as mandates by the French and British. Lebanon and Syria, both promised independence by the Free French government during the war, achieved this status by 1946 (*map 1*). In the same year Britain relinquished its mandate of Jordan, but was left with the growing problem of its mandate in Palestine.

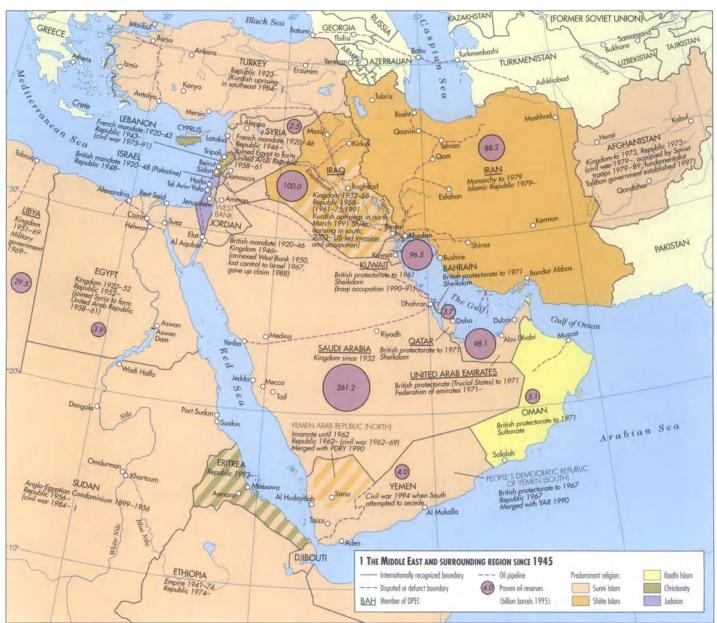
# THE NEW STATE OF ISRAEL

The issue of whether a Jewish State should be established in Palestine became a focal point of international politics. The mass influx of refugees from Nazi-occupied territories and the suggestion by the United Nations that Palestine be divided into Arab and Jewish states, with Jerusalem as an international zone (map 2), exacerbated tensions (already high in the interwar period) between the growing Jewish immigrant community and the Arab inhabitants of the region. A civil war between Arabs and Jews from November 1947 escalated into an international war between Israel (proclaimed a state on 14 May 1948 after the British withdrawal) and the Arab countries of Egypt, Syria and Iraq, which ended in an Arab defeat and armistice agreements by July 1949.

More than 700,000 Palestinians fled to refugee camps in the West Bank and East Jerusalem (the remaining Arab parts of Palestine, annexed by Jordan in 1950), Gaza (ocupied by Egypt), and other Arab countries. Further wars between Israel and its neighbours, in 1956, 1967 and 1973, resulted in the Israeli occupation of the West Bank, East Jerusalem, Gaza Strip and the Golan Heights (map 3). Sinai, captured by Israel in 1967, returned to Egypt under a peace treaty in March 1979. In 1964 the Palestine Liberation Organization (PLO) began a guerrilla war against Israel, and in 1987 a Palestinian Intifada (uprising) increased pressure on Israel to negotiate. The Oslo Agreement (1993) led to limited self-rule for the Palestinians in parts of the West Bank and Gaza Strip vacated by Israeli forces. Peace talks stalled over the status of the city of Jerusalem, terrorist attacks on Israel, and the continued building of Jewish settlements in the occupied territories. In 2000, after the breakdown of peace negotiations, a second Intifada broke out and the cycle of violence continued. However, in January 2005 a new president of the Palestinian Authority was elected on a platform of renewing the peace process.

#### **EVENTS IN LEBANON**

The Arab-Israeli conflict spilled into neighbouring Lebanon, where a delicate balance of power existed between Maronite Christians, and Shi'ite and Sunni Muslims. After 1970, Lebanon became a major base for Palestinian guerrilla warfare



against Israel. In 1975 civil war erupted between the Christian Phalangists, backed by the Israelis, and Lebanese Muslims, backed by the Syrians and the PLO. Although the Agreement of Ta'if (1989) prepared the ground for peace, fighting only ended in 1991, with victory for the Muslims. In 2000, Israeli troops withdrew from southern Lebanon, and Syria-backed Hizbollah forces moved in.

# SOCIALISM, NATIONALISM AND FUNDAMENTALISM

Defeat by Israel in 1949 served as a catalyst for the emergence in Egypt, Syria and Iraq of army-led, nationalist, secular regimes that advocated socialist reforms to improve living conditions for the countries' rapidly growing populations. Gamal Abdel Nasser of Egypt became the champion of Arab nationalism, advocating non-alignment, with some co-operation with the Soviet Union, as a way of curtailing the influence of Western powers in the Middle East. In 1956 Nasser's nationalization of the Suez Canal led to a failed attempt by Israeli, British and French troops to gain control of this vital sea-route. Egypt's anti-Western approach was opposed by Saudi Arabia, Israel and Iran, who saw Egypt's growing power as a threat. The conflict was played out in a proxy war, when Egypt and Saudi Arabia supported opposing sides in the civil war in Yemen in 1962–69 (*map 1*).

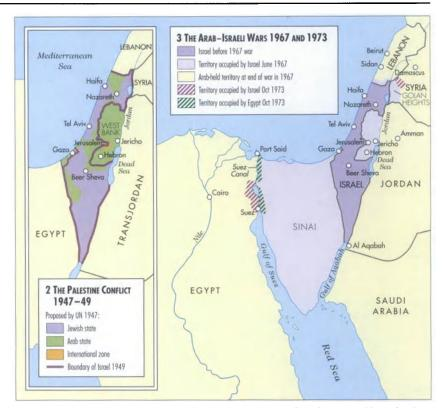
By the 1970s, most of the major industrialized countries relied on oil from the Middle East – a situation that the Arab members of the Organization of Petroleum Exporting Countries (map 1) used to their advantage when they placed an oil embargo on countries who supported Israel in its 1973 war with Egypt and Syria (pages 272–73).

The tensions arising from the widening social rifts in many oil-rich states resulted in the emergence of "political Islam", which combined radical religious teaching of Islam with the desire for social and political change. The Iranian revolution of 1979 under Ayatollah Khomeini, with its specifically Shi'ite character, encouraged other Islamic opposition movements. These erupted across the Middle East, from Egypt to Afghanistan. In Afghanistan, Islamic groups fought the Soviet intervention of 1979 before engaging in a civil war which resulted in the Taliban establishing a fundamentalist government in 1997. In October 2001, the United States launched air strikes against Afghanistan after the Taliban refused to hand over Osama bin Laden, based in Afghanistan and leader of the al-Qaeda terrorist network which was held responsible for the attacks on the United States on 11 September 2001 (pages 242-43). In December 2001, opposition forces, backed by US and British special forces overthrew the Taliban, and formed an interim government.

### WARS IN THE GULF REGION

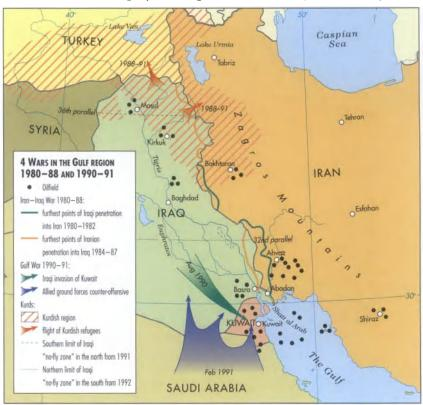
The Iranian revolution caused particular concern in neighbouring Iraq, which feared a similar rebellion from its own large population of Shi'ite Muslims. Both countries also included large Kurdish populations, and Iraq accused Iran of supporting an uprising of the Iraqi Kurds in 1979. The main motive for an Iraqi attack on Iran in 1980, however, was to expand into the oil-rich region on their joint border (map 4). At the end of an eight-year war in which an estimated one million people died, neither side had made significant gains. During the war, Iraq received aid from most of the Arab states and, shortly before the end of the fighting, used chemical weapons against its own Kurdish population, some of whom had supported Iran.

Debts incurred by Iraq in its war against Iran, territorial claims, disputes over the price to charge for oil, and loss of prestige were all factors that contributed to Iraq's invasion of Kuwait on 2 August 1990. Ignoring international condemnation, Iraq annexed Kuwait and could not be persuaded by United Nations sanctions to withdraw. In January 1991 an international alliance led by the United States declared war on Iraq, initially concentrating on an aerial bombardment of Iraqi military installations. On 24 February, ground forces moved in, and by the end of February Iraqi troops retreated from Kuwait. Iraq's subsequent suppression of revolts by Shi'ite Muslims in the south and Kurds in the north led to UN-backed "no-fly zones" for Iraqi aircraft north of the 36th and south of the 32nd parallels. Rivalries among Kurdish groups, Iraqi intervention,



and repeated invasion by Turkish troops seeking to suppress the revolt in Turkish Kurdistan by eliminating camps in Iraq, reduced the Kurds to abject poverty. The whole Iraqi population suffered from punitive economic sanctions, imposed in an attempt to force the Iraqi government to comply with UN requirements to eradicate its weapons of mass destruction. In 2003, US-led forces invaded Iraq over its alleged possession of such weapons and overthrew the regime of Saddam Hussein. A democratically elected government was established in 2005 but civil order was still a long way from being restored. ▲ The UN's proposed division of Israel was abandoned after Israeli independence in May 1948 (*map 2*). Israel also expanded its territory in 1967 and 1973, although the Sinai region was returned to Egypt in 1979.

▼ Iraq's desire for further oil-rich territory prompted its attacks on Iran in 1980 and on Kuwait in 1990. Despite heavy casualties, Iraq failed to make territorial gains.



# THE FORMER REPUBLICS OF THE SOVIET UNION SINCE 1989

▼ The Soviet Union was formally abolished in December 1991 and the Soviet Socialist Republics became independent states. Most felt the need for some degree of continuity in defence, international relations and currency, and they eventually formed the Commonwealth of Independent States (CIS). This has, however, enjoyed limited success, with the parliaments of many of the states anxious to assert their autonomy. The Russian Federation is divided into administrative regions that are directly controlled from Moscow and constituent republics which, since 1993, have been entitled to their own constitutions.

Following the passing of discriminatory ethnic laws in many of the new states, around three million Russians returned to their native country during the 1990s. There was also movement between the new states over the same period. The descendants of Germans encouraged to settle along the Volga by Catherine the Great in the 18th century, but moved to Central Asia by Stalin in the 1940s, migrated back to Germany. Many Asians migrated to Belarus and Ukraine in the hope of finding an easy route into western Europe.

ikhail Gorbachev became the General Secretary of the Communist Party - and as such supreme ruler of the Soviet Union - in March 1985. He appointed reformers such as Yakovlev, Rykov and Shevardnadze to positions of power, and introduced a policy of perestroika (economic restructuring), which attempted to introduce competition and market forces into the planned economy. Although heavy industry and collective farms remained under state control, private individuals could form co-operatives. Non-profitable firms were no longer propped up by the state, but allowed to go bankrupt. Nevertheless, economic growth continued to fall, while crime, inflation and unemployment rose. Strikes among miners in 1989 were the first sign of popular discontent at the Soviet Union's economic problems, exacerbated by the devastation caused by the explosion at the Chernobyl nuclear reactor in 1986 and the Armenian earthquake of 1988.

# DEMOCRATIZATION

Gorbachev also introduced a policy of glasnost (openness), leading to an almost free press which, ironically, undermined his hopes of reviving support for a reformed Leninism. Democratization of the Communist Party apparatus allowed a choice of candidates in elections, followed by the participation of other parties in the Congress of People's Deputies in the summer of 1989. Finally, Article 6 of the Soviet constitution, which guaranteed the Communist Party a monopoly of power, was abolished in February 1990, and Gorbachev was appointed President of the Soviet Union. His radical approach to internal affairs was matched by his foreign policy. The withdrawal of Soviet troops from Afghanistan in 1988-89, negotiations with the United States to end the arms race, and encouragement of, or tacit support for, the countries of Eastern Europe in their bid to free themselves from Soviet dom-

ination in 1989-90 all had a tremendous

effect on world politics. However, while Gorbachev was praised abroad for his bold foreign-policy decisions, his popular support at home was waning. The economic crisis within Russia in the autumn of 1990 proved a turning point. A "500-day plan" for rapid market reform was rejected by Gorbachev, as a consequence of which reformers left the government, and under pressure from political hard-liners and military and industrial leaders, Gorbachev appointed more reactionary communists to power.

Meanwhile, Popular Fronts to support perestroika were formed in the republics, enabling dissidents to stand in elections in the Socialist Republics in March 1990, and leading to non-communist gains in areas such as the Ukraine and Lithuania (map 1). By 1989 there were conflicts between Moscow and the republics over religion, language and control of the economy, between republics and their own minorities, such as that between Georgia and South Ossetia, and between the republics of Azerbaijan and Armenia over the region of Nagorno-Karabakh (map 2). The Baltic States demanded outright independence but Gorbachev was desperate to keep the Soviet Union together, and force was used in Vilnius (Lithuania), as well as in Tbilisi (Georgia) and Baku (Azerbaijan). The rise of Russian nationalism allowed Boris Yeltsin, sacked by Gorbachev from the position of Mayor of Moscow in 1987, to return to politics, first as head of the Russian Supreme Soviet and then as democratically elected, anti-communist President of Russia, in June 1991.

#### THE BREAK-UP OF THE SOVIET UNION

Gorbachev's plan for a new Union Treaty, which recognized the independence of the Baltic States and decentralized power to the republics, sparked off a hardline communist coup against him in August 1991 (*map 3*). Yeltsin managed to gain the support of the Russian parliament



► Ethnic tensions and rivalries in the Caucasus region, held in check by the centralized control of the Soviet Union, broke out into armed conflicts after the collapse of the Soviet Union in late 1991. Many smaller regions within the larger republics battled to achieve autonomy. Chechenia declared independence from Russia in 1991, but although Grozny and the surrounding region was extensively bombed, the Russian army failed to defeat the guerrillas and the republic achieved *de facto* independence in 1997. Georgia was also the scene of armed conflict, both for control of the republic (1991–93) and as a result of successful attempts by the regions of Ossetia and Abkhazia to assert their independence. The republics of Armenia and Azerbaijan waged a bloody war over control of Nagorno–Karabakh, which Armenia won.

against the rebels, and his defiance was largely responsible for the failure of the coup. Thus Yeltsin's position was strengthened, and although Gorbachev was reinstated his power was diminished. The Ukrainian independence referendum in December 1991 made the continuation of the Soviet Union untenable, and when Yeltsin and the presidents of Ukraine and Belarus met in Minsk to create the Commonwealth of Independent States (CIS), the Soviet Union collapsed into 15 independent republics (map 1). Gorbachev resigned on 25 December 1991.

# YELTSIN'S PRESIDENCY

Yeltsin, as President of the Russian Federation, inherited the unresolved problems of his predecessor. Although he introduced rapid market reform, including privatization, the economic decline continued. Inflation reached 245 per cent in January 1992, while industrial output slumped. Some people made huge profits but savings were wiped out, leading to real hardship among the population. The Orthodox Church gained support, as did nationalist, rightwing parties such as Zhirinovsky's Liberal Democrats. Yeltsin did not call new elections for the communist-led Supreme Soviet, now called the duma (parliament), but ruled by decree instead. Furthermore, he did not form his own political party, and neither did the democrats, thereby weakening the democratic system. Yeltsin's banning of the Communist Party in 1991 was declared unconstitutional, and led to its rebirth under Zyuganov. From December 1992 there was open conflict between Yeltsin and the duma, and Yeltsin replaced his reformist prime minister with the more conservative Viktor Chernomyrdin.

Yeltsin won public support in a referendum in April 1993, but conflict with the *duma* continued and in September it was dissolved. The political leaders within the *duma* retaliated by proclaiming Yeltsin's removal from the presidency, with the result that in October they were besieged in the parliament building. Their response was to order an attack on the Kremlin and other key buildings, leading to a three-hour battle. The army rescued Yeltsin and shelled parliament, leaving 145 dead and over 700 injured. New elections resulted once again in a majority for the Nationalists–Communists, but Yeltsin, although in ill-health, won the presidential elections of June 1996. His reformist policies failed once again to improve the economy.

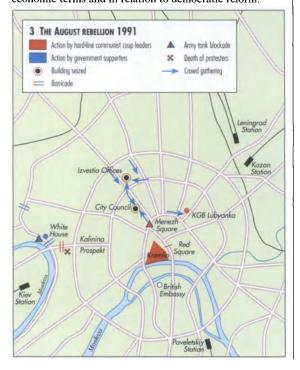
A financial collapse in the summer of 1998 discredited the market reformers and brought a new conflict between Yeltsin and the *duma*, with the latter rejecting Yeltsin's attempt to restore Chernomyrdin as prime minister. The following year Yeltsin resigned in favour of Vladimir Putin.

### NATIONALIST DEMANDS

Nationalism, responsible for the break-up of the Soviet Union, also threatened the Russian Federation. Autonomous republics, such as Tatarstan and Yakutia (now Sakha), demanded "sovereignty", in which their own laws would take precedence over those of Moscow. Yeltsin's Union Treaty of March 1992 compromised by granting them considerable autonomy, and finally even Tatarstan signed in February 1994. Chechenia split from Ingushetia and declared independence after the August 1991 coup. At the end of 1994, Yeltsin sent in Russian troops, which were forced to withdraw in 1997 (map 2). In 1999 a fresh Russian offensive was launched against the separatists, but it failed to end their military and terrorist campaign.



Conflict continued on the peripheries of the old Soviet Union. The so-called Dnestr Republic (map 1) rejected Moldovan rule with Russian military support, and there was conflict between Russia and Ukraine over the Crimea and over which country should control the ships of the former Soviet navy, based in the Black Sea. Newly independent republics brought in citizenship laws that discriminated against Russian residents, causing a migration of ethnic Russians into Russia (map 1). In Georgia, President Gamsakhurdia's extreme nationalism led to his overthrow in 1992. The new president, Shevardnadze, clamped down on civil war and joined the CIS, but lost Abkhazia when the province rebelled with Russian support (map 2). Azerbaijan and other oil-rich states in Central Asia attracted Western investment, but a revival of Islamic fundamentalism led to civil war in Tajikistan. At the beginning of the 21st century the future of the region remained uncertain, both in economic terms and in relation to democratic reform.






▲ Mikhail Gorbachev, who led the Soviet Union through a period of rapid reform in the late 1980s, was forced to resign in December 1991 when the Soviet Union broke up into its constituent republics.

In August 1991 Moscow experienced street fighting unprecedented since the "October Revolution" of 1917, Hard-line communists tried to reassert the Communist Party's monopoly of power and prevent President Gorbachev's proposed Union Treaty from being signed, but the people of Moscow took to the streets in support of the government and barricaded the streets around the Russian parliament (the White House). Three of them were killed by the army, which was divided in its support. With Gorbachev a prisoner in his summer retreat in the Crimea, Boris Yeltsin, then President of Russia, eventually persuaded the army to stand firm behind Gorbachev, and thus defeated the communist rebels.

# EASTERN EUROPE SINCE 1989



▲ Boundary changes, war losses, extermination, migration, expulsions and population exchanges between 1938 and 1948 significantly reduced the ethnic mix in all Eastern European countries so that there was a higher degree of ethnic homogeneity in 1991 than had been the case in 1930.

▼ The collapse of the communist regimes of Eastern Europe occurred between 1989 and 1990. In general, the "peoples' revolutions" were carried off relatively peaceably. Only in Romania, where the communist regime put up a fight, and in the former Yugoslavia did fighting break out. Throughout the 1980s the communist regimes of Eastern European underwent a profound crisis. They experienced increasing economic difficulties as a result of inefficiency, low productivity and declining growth, compounded by the growing environmental crisis affecting, in particular, parts of East Germany, Czechoslovakia and Poland (*pages 236–37*). The unelected communist governments had always had trouble maintaining their legitimacy in the eyes of their electorates, but since the radical reforms introduced in the Soviet Union under Mikhail Gorbachev they could no longer threaten critics with the ultimate sanction of Soviet military intervention.

In the second half of 1989 all the communist regimes collapsed, although they did so in various ways (map 1). In the most reformist of the communist regimes - Hungary the demise was gradual and was managed by the communist government itself. Some of its increasingly radical measures had a profound effect on other communist governments. The decision, for example, to open the borders with Austria and let thousands of East German "tourists" depart for the West forced the East German government into belated attempts to save itself by offering concessions of its own. In Poland, where the Solidarity movement challenged the hegemony of the state as early as 1979, the end of communism was negotiated and brought about by partial elections held as a result of negotiations between government and opposition. The East German and Czechoslovak regimes both collapsed as a result of public demonstrations. In Bulgaria the government fell following a coup, which overthrew Todor Zhivkov, and in Romania the end of the Ceausescu regime was brought about by a violent uprising.

## **POLITICAL AND ECONOMIC TRANSITION**

All the post-communist countries embarked on the construction of a democratic system of government and the conversion of a centrally planned economy into one that was market-led. One of the major problems was their lack of experience of democratic government. Although some institutional and legal changes, such as a multiparty system and free elections, were introduced quite rapidly, the development of a democratic political culture proved more difficult. The bulk of the electorate still expected the state to guarantee not just security but also their well-being. Increasing inflation and declining Gross Domestic Product (map 2) caused most people's living standards to decline. In this economic climate former communists gained significant popular support with promises to minimize the negative consequences of economic change.

The problem was how to liberalize and privatize an economy under conditions of relative instability. Major disagreements existed between the proponents of the gradualist approach and those who advocated the "short, sharp shock treatment" involving simultaneous radical liberalization of prices and large-scale privatization. Some countries – particularly those in which former communists still held power, such as Romania and Bulgaria – adopted a slow and often inconsistent approach; others, such as Poland, adopted a radical path. Although the West provided some financial and technical help, this was not on a scale to make a significant difference, except in East Germany where, after the reunification of Germany in 1990, the transition process was financed by a massive influx of West German capital.



A further aim of the post-communist countries was a "return to Europe". In this respect Poland, Hungary and the Czech Republic proved more successful than countries such as Bulgaria and Romania. Not only were they in the first wave of new entrants to NATO in 1999, but were among the first group of applicants from Eastern Europe to be accepted into the European Union in 2004 (map 2).

# THE EFFECTS OF NATIONALISM

Developments since 1989 have largely completed the process - started in the late 19th and early 20th centuries and accelerated by the Second World War - of the creation of ethnically homogeneous states in the region (bar chart). In post-communist Czechoslovakia the national grievances felt by many Slovaks resurfaced and were compounded by the fact that the process of industrialization undergone by the region of Slovakia since 1948 had left it largely dependent on markets in the Soviet Union and other Eastern European countries. This placed it at a disadvantage in a country that was increasingly seeking Western European trading partners. Furthermore, while the Czechs preferred a centralized state, the Slovaks sought a loose confederation. These differences proved intractable and the Czechoslovak state broke up on 1 January 1993 into two national states: the Czech Republic and Slovakia.

In Yugoslavia the federal system developed by President Tito in the 1950s and 1970s gave some credence to national autonomy while controlling nationalist self-assertion in the constituent republics. With the decline of communist power, the economic disparities between the constituent republics and the pressure for democratization gave rise to nationalist resentments. Demands were made by Slovenia, Croatia and Macedonia for a large measure of sovereignty, and by Serb nationalists for a larger Serb state (to include parts of Slovenia, Croatia and Bosnia-Herzegovina).

The former Yugoslav Republic of Macedonia, with a Serb population of 2 per cent of the total, achieved independence peaceably in 1991. The process of independence in Slovenia, which also included a Serb population of around 2 per cent, was accomplished in 1991 with only a brief intervention by the Yugoslav (Serbian) army. In Croatia, however, the conflict that broke out in 1991, following the Croatian declaration of independence, was more violent, with the Yugoslav army fighting on behalf of a Serbian minority of around 12 per cent of the total.

The bloodiest conflict occurred in ethnically and religiously mixed Bosnia-Herzegovina, where the 1991 census showed that 31 per cent of the population were Serb, 17 per cent Croat, and 44 per cent were classified as "Bosnian Muslim" (although some of these were of no religious persuasion). An organized campaign of "ethnic cleansing" was undertaken, principally by the Serbs, with the aim of creating ethnically homogeneous regions in Bosnia as a prelude to its dismemberment and incorporation into Serbia and Croatia. The war, and the terrorist methods used against the eivilian population, resulted in large-scale movements of populations (map 3).

In Kosovo, a region in southern Serbia where the large ethnic Albanian population sought independence, violence erupted in 1998 between the Kosovo Liberation Army and the Yugoslav army. Attempts to bring about a negotiated settlement failed and ethnic Albanians in Kosovo became the target of a Serbian campaign of ethnic cleansing. In June 1999, following a NATO campaign of air strikes, Serbian forces withdrew as NATO troops entered Kosovo. The UN then took over the administration of the province.

Significant Hungarian minorities remain in Romania and Slovakia, and the Bulgarian population is around 10 per cent Turk. There is also still a sizeable Roma population in Romania, Hungary, Slovakia and the Czech Republic, although accurate figures are difficult to come by. The Roma people are subjected to a variety of forms of discrimination, and a significant increase in violent incidents arising from anti-Roma feelings since 1989 has encouraged many to attempt to emigrate to Western Europe.



◄ The varied approaches taken by the elected governments over the conversion to a free-market economy yielded varying degrees of short-term success. In the mid-1990s Poland's more radical approach appeared to have paid off, although at the end of the 20th century it was still unclear as to which country would be the most successful in the long term. All the fastern European countries were keen to join the European Cunion, but not all passed the EU's various entry criteria, which relate to the effectiveness of both their market economy and their democratic system.

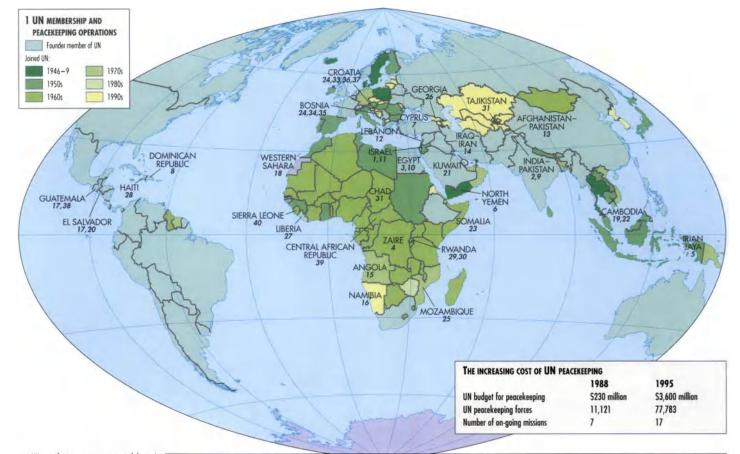
▼ In the constituent republics of the former Yugoslavia, democratically elected governments sought independence from the Serb-dominated Yugoslav Federation. The government of Serbia, however, was anxious to defend the rights of Serbs throughout the region, and bloody conflicts ensued. Despite the Dayton Peace Agreement of 1995, which divided Bosnia-Herzegovina into a Serb Republic and a Muslim/Croat Federation, in 1998 there were still around 1.5 million refugees and displaced persons in the region as a whole (and a further avarter of a million elsewhere in Europe). In 1999 the crisis in Kosovo led to another massive movement of people as over 850,000 ethnic Albanian Kosovans fled from Yugoslavia.



# UNITED NATIONS PEACEKEEPING SINCE 1945

The first purpose of the United Nations, enunciated in the UN Charter, is to maintain international peace and security, and its founders originally envisaged the creation of a UN security force dedicated to doing this. When negotiations between the superpowers – the United States and Soviet Union – over the creation of such a force failed, various alternatives were suggested. "Peacekeeping" emerged as an improvised response to this failure and to developing international crises, in particular the 1948 crisis in Palestine. The term is used to describe efforts made by the United Nations to diffuse civil and regional conflicts.

In 1948 the United Nations Secretary-General, Trygve Lie, requested that the Security Council authorize the creation of the first UN ground force to police the truce in the Middle East: the United Nations Truce Supervision Organization (map 1). In the period 1948–56 other UN truce supervision forces were established in areas of dispute, although it was not until 1956 that a fully fledged peacekeeping force, the United Nations Emergency Force, was established by the General Assembly to police and monitor the ceasefire between Egypt and Israel. This provided the model for future operations: the creation of an impartial UN force composed of troops contributed by member countries, serving under the UN flag, interposed with the consent of the protagonists, and resorting to arms only in self-defence. In such operations, members of the peacekeeping force have acted as intermediaries, with responsibility for helping the belligerents negotiate a settlement.



▲ UN peacekeeping operations around the world have included those attempting to restore or maintain peace between warring nations, such as the Iran—Iraq Military Observer Group of 1988—91, and those intervening to protect and bring aid to the civilian population in a state affected by civil war, such as the Operation in Mozambique in 1992—95. The UN budget for peacekeeping increased dramatically in the last decade of the 20th century, with more than half its peacekeeping missions being initiated during that time while other, more long-term, operations continued.

- 1 UN Truce Supervision Organization (UNTSO) (June 1948- )
- 2 UN Military Observer Group in India and Pakistan (UNMOGIP) (Jan 1949- )
- 3 First UN Emergency Force (UNEF I) (Nov 1956–June 1957)
- 4 UN Operation in the Congo (ONUC) (July 1960–June 1964)
- 5 UN Security Force in West New Guinea (West Irian) (UNSF) (Oct 1962–Apr 1963)
- 6 UN Yemen Observation Mission (UNYOM) (July 1963–Sept 1964)
- 7 UN Peacekeeping Force in Cyprus (UNFICYP) (Mar 1964- )
- 8 Mission of the Representative of the Secretary-General in the Dominican Republic (DOMREP) (May 1965–Oct 1966)
- 9 UN India—Pakistan Observation Mission (UNIPOM) (Sept 1965—Mar 1966)
- 10 Second UN Emergency Force (UNEF II) (Oct 1973-July 1979)
- 11 UN Disengagement Observer Force (UNDOF) (June 1974- )
- 12 UN Interim Force in Lebanon (UNIFIL) (Mar 1978- )
- 13 UN Good Offices Mission in Afghanistan & Pakistan (UNGOMAP) (Apr 1988–Mar 1990)
- 14 UN Iran–Iraq Military Observer Group (UNIIMOG) (Aug 1988–Feb 1991) 15 UN Angola Verification Missions (UNAVEM I, Jan 1989–June 1991),
- (II, June 1991–Feb 1995), (III, Feb 1995–June 1997), (MONUA) (July 1997–1999)
   16 UN Transition Assistance Group (UNTAG) (Apr 1989–Mar 1990)
- 17 UN Observer Group in Central America (ONUCA) (Nov 1989–Jan 1992)
- 18 UN Mission for the Referendum in Western Sahara (MINURSO) (Sept 1991– )
- 19 UN Advance Mission in Cambodia (UNAMIC) (Oct 1991–Mar 1992)
- 20 UN Observer Mission in El Salvador (ONUSAL) (July 1991-Apr 1995)

- 21 UN Iraq—Kuwait Observation Missions (UNIKOM) (Apr 1991— )
- 22 UN Transitional Authority in Cambodia (UNTAC) (Mar 1992–Sept 1993)
- 23 UN Operations in Somalia (UNOSOM I, Apr 1992–Apr 1993),
  - (UNOSOM II, May 1993-Mar 1995)
  - 24 UN Protection Force (UNPROFOR) (Mar 1992– Dec 1995)
- 25 UN Operation in Mozambique (UNUMOZ) (Dec 1992–Jan 1995)
- 26 UN Observer Mission in Georgia (UNOMIG) (Aug 1993– )
- 27 UN Observer Mission in Liberia (UNOMIL) (Sept 1993-Sept 1997)
- 28 UN Mission in Haiti (UNMIH) (Sept 1993–June 1996), (MIPONUH) (Dec 1997– $\,$  )
- 29 UN Observer Mission Uganda–Rwanda (UNOMUR) (Oct 1993–Sept 1994) 30 UN Assistance Mission for Rwanda (UNAMIR) (Oct 1993–Mar 1996)
- 31 UN Aouzou Strip Observer Group (UNASOG) (May 1994–Mar 1996)
- 32 UN Mission of Observers in Tajikistan (UNMOT) (Dec1994– )
- 33 UN Confidence Restoration Operation in Croatia (UNCRO) (Mar 1995–Jan 1996)
- 34 UN Preventive Deployment Force (UNPREDEP) (Mar 1995-1999)
- 35 UN Mission in Bosnia-Herzegovina (UNMIBH) (Dec 1995- )
- 36 Transitional Administration for Eastern Slavonia, Baranja, and Western Sirmium (UNTAES) (Jan 1996– Jan 1998)
- 37 UN Mission of Observers in Prevlaka (UNMOP) (Jan 1996- )
- 38 UN Human Rights Verification Mission in Guatemala (MINGUA) (Jan-May 1997)
- 39 UN Mission in the Central African Republic (MINURCA) (April 1998– )
- 40 UN Mission of Observers in Sierra Leone (UNOMSIL) (July 1998- )



▲ The island of Cyprus, only 100 kilometres (55 miles) south of Turkey but with 80 per cent of its population Greekspeaking, has been divided in two since the invasion of Turkish forces in July 1974. The UN Peacekeeping Force in Cyprus, which arrived on the island in 1964 to avert civil war, polices the "green line" between opposing Turkish and Greek Cypriot forces. This buffer zone is 180 kilometres (112 miles) long and includes part of the northern suburbs of Nicosia. In 2004 the Greek Cypriots rejected a UN plan to reunify the island because they felt it gave too many concessions to the Turks. There are also two British military bases

on the island, under an agreement made when Cyprus became independent in 1960.

## "CLASSICAL" PEACEKEEPING

Following the success of UNEF I, this type of peacekeeping became a popular UN policy option. Used in cases of inter-state conflict, it is known as "first" or "classical" peacekeeping. It attempts to bring about an end to the fighting, separate the opposing forces and encourage the creation of a lasting peace. Such operations have usually included the supply of UN humanitarian assistance to the affected civilian population. From the 1960s to the late 1980s classical peacekeeping was used in the majority of peacekeeping operations, including that of the United Nations Force in Cyprus (map 2), deployed on the island in 1964 in order to separate warring Turkish and Greek Cypriot communities, and the United Nations Disengagement Observer Force, sent to supervise the Syrian Golan Heights in 1974, following the Arab–Israeli War.

All of the UN's peacekeeping efforts between 1948 and 1990 were, however, constrained by the existence of the Cold War (*pages 244–45*), during which the majority of conflicts were affected to some degree by rivalry between the United States and the Soviet Union, neither of whom wanted UN involvement if this compromised its own national interests.

# "SECOND GENERATION" PEACEKEEPING

Since the end of the Cold War new opportunities have arisen for UN action in dealing with threats to peace, and this has stimulated an increase in the form of operation known as "second generation" peacekeeping. This occurs when the UN becomes involved in intra-state conflicts in "failed states", where governmental functions are suspended, the infrastructure is destroyed, populations are displaced and armed conflict rages. In these circumstances the UN has performed three different peacekeeping roles.

First, it has acted as a neutral force and honest broker between the warring factions, seeking to encourage the negotiation and implementation of a peace agreement and to prepare and conduct national elections as a means of furthering reconciliation and stability. This was the case with the United Nations Angola Verification Missions from 1989 onwards and the UN mission to Cambodia in 1991–95. Finally, "second generation" peacekeeping has been used to create a stable environment for the re-establishment of democracy, as was the purpose of the United Nations Transition Assistance Group in Namibia in 1989–90 and the United Nations Mission in Haiti in September 1993.

These "second generation" peacekeeping missions have become more common since the end of the Cold War, and have led to an increase both in the number of forces deployed and in the total expenditure on peacekeeping (*table*). In the case of the UN operations in Bosnia (*map 3*), Somalia and Rwanda, however, the UN did not have the consent of the various warring factions. Rather, the UN was forced by the international community to act in the interests of the civilian populations. The UN's hasty reaction to such demands resulted in clouded mandates, which made the implementation of peacekeeping problematic.

Peacekeeping is inherently risky, and almost 2,000 peacekeepers have lost their lives since 1948. The UN's role has also at times been compromised by a failure to remain neutral, as when a large force, sent to the Congo in 1960 by the Security Council, lost its impartiality, and became involved in fighting against the Soviet-orientated, democratically elected prime minister, Patrice Lumumba. At other times failure has resulted from lack of military strength and restrictions on its freedom of action, such as when the United Nations Protection Force was unable to enforce the "Safe Areas" it had created in Bosnia in 1993 (map 3).

UN peacekeeping operations have generally worked well where the task is fairly limited and clear cut – such as the patrolling of ceasefire lines in Cyprus – but when the situation is more complex, as in Rwanda or Bosnia, the UN peacekeepers have often found themselves out of their depth. Nevertheless, peacekeeping has, in many cases, assisted in ending war and in creating the conditions in which the causes of the war can be addressed through diplomacy, and the economic and social reconstruction of a war-torn country can commence.





▲ Kofi Annan, a Ghanaian diplomat, was elected Secretary-General of the United Nations in 1996 — the first black African to hold the position. Among the international crises in which he became involved as peace-maker in the late 1990s were those arising from events in Bosnia and Iraq.

The UN became involved in Bosnia, a multi-ethnic constituent republic of Yugoslavia, in 1992, after the Yugoslav (predominantly Serbian) army invaded to prevent the formation of an independent state. Sarajevo was besieged and the UN attempted to keep the airport open to allow supplies to be flown in. In an attempt to protect the Bosnian Muslim population from attack by Bosnian Serb forces, six towns were nominated by the UN as "Safe Areas". The UN force lacked sufficient military strength, however, to implement their policy; with only limited freedom of action it was forced to withdraw from two of the areas (Zepa and Srebrnica) in the summer of 1995, leaving them to be overrun by Bosnian Serbs.

# HUMAN RIGHTS SINCE 1914

In 1998 the United Nations celebrated the 50th anniversary of the Universal Declaration of Human Rights, the preamble of which asserts that the "recognition of the inherent dignity and of the equal and inalienable rights of all members of the human family is the foundation of freedom, justice and peace in the world." The Declaration, according to the General Assembly of the United Nations, was to be a "common standard of achievement for all peoples and all nations", and during the second half of the 20th century efforts were made to define, articulate and enforce the fundamental rights of all peoples of all nations.

# **DEFINITION OF HUMAN RIGHTS**

The United Nations, chartered in 1945, was not the first body to recognize and assert basic human rights. The first ten amendments to the US Constitution, the Bill of Rights (ratified in 1791), outline what early Americans believed to be their inalienable rights. The League of Nations, the international organization established as a result of the Treaty of Versailles (1919), drew up conventions on slavery and forced labour. Yet the United Nations was the most powerful force within the field of human rights in the 20th century, and the breadth of conventions created in the first 50 years of its existence surpassed those of any prior body. They cover areas such as employment, the rights of children, refugees, development, war crimes and the eradication of hunger and malnutrition. The earliest conventions were generally concerned with civil and political rights, while more recently the UN has turned its attention to the rights of people to economic and social development and to peace and security.

### **ELECTIVE DEMOCRACY**

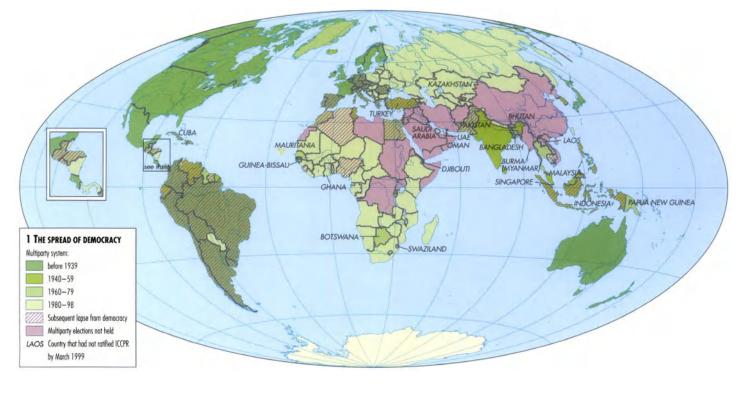
In the first half of the 20th century most democratic governments (those resulting from multiparty elections) were to be found in countries in Europe and in North and South America (map 1), although in some of these countries sections of society were still barred from voting for reasons of ethnic origin, gender or income. After the Second World War, and in particular in the last two decades of the 20th century, elective democracy spread to the great majority of countries in the world, although the fifth of the world's population who live in the People's Republic of China were still not able to exercise full democratic rights. It remains to be seen how the spread of democracy will affect human rights. Governments that can be voted out by their electorate are less likely to abuse their citizens (as demonstrated by the contrast between the democratic society of Chile in the 1990s, and the society under the military dictatorship of Pinochet in the preceding two decades). In countries where political opposition is not tolerated, however, governments often go to great lengths to ensure that political rivals are silenced, and human rights abuses, including a ban on the freedom of speech, imprisonment without a fair trial, torture and execution, are common.

# **Religious conflict**

The right to practise the religion of one's choice is enshrined in a UN Declaration of 1981, yet persecution on religious grounds is still prevalent throughout the world (map 2). Discrimination on the basis of religion often occurs when a religious group is seen as a threat to the status quo because of demands for autonomy, although it is difficult to distinguish it from discrimination on ethnic or political grounds.

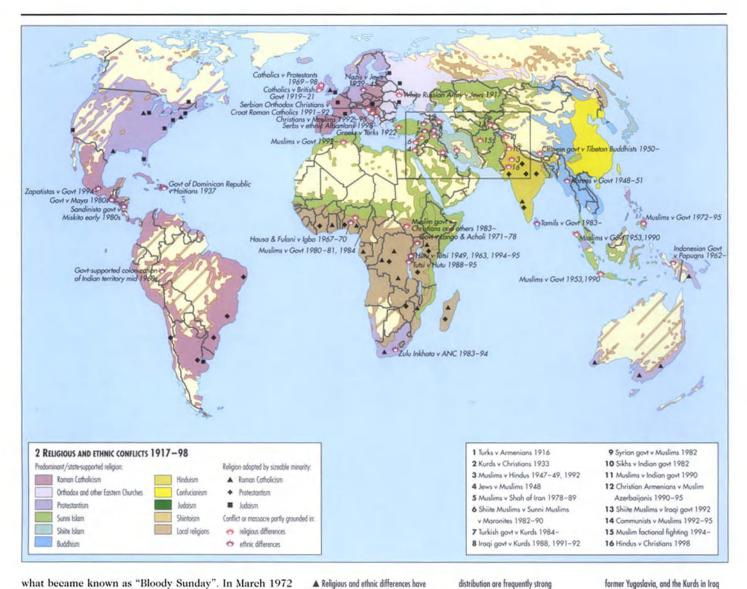
An example of an area riven by sectarian conflict is Ireland (map 3), where British rule and domination by Protestants was resisted by Catholic Nationalists for centuries. A guerrilla war, fought by the Irish Republican Army (IRA) against British forces from 1918, came to a temporary end in 1921 with the Anglo-Irish Treaty, under which the British agreed to a large area of Ireland (in which Catholics predominated) becoming an independent state (initially within the Commonwealth). Six of the nine northern counties of Ulster remained part of the United Kingdom, albeit with their own parliament. Although Protestants predominated in much of the north, there was still a sizeable Catholic minority, which found itself under-represented in the political system, and in the allocation of public housing and of public investment.

These factors led to the development of a Catholic civil rights movement in Northern Ireland in the late 1960s and to clashes between Protestant and Catholic paramilitary groups and civilians, as a result of which the British army was deployed in the province. The introduction of internment (imprisonment without trial) in 1971 was seen by many Catholics as a transgression of their civil and political rights and an escalation of political violence ensued. On 30 January 1972 the British army killed 13 Catholics in



▼ During the second half of the 20th century democracy was introduced to most of the countries of Africa, Central America and, following the collapse of their communist regimes in 1989-90, to the countries of Eastern Europe and Central Asia. In addition, democratic processes were reinstated in many South American countries, which experienced periods of right-wing dictatorship during the 1970s and early 1980s. However, in many countries democracy is only tenuously established, and human rights abuses continue: in Africa some of the newly democratic countries have slipped back to being one-party states, and in others there has been clear evidence of rigged elections. The majority of the world's countries now support the International Covenant on Civil and Political Rights (ICCPR), adopted by the UN in 1966, which sets out a range of rights, including freedom of conscience, freedom from torture and slavery, and the

right to demonstrate peaceably.



what became known as "Bloody Sunday". In March 1972 the Northern Ireland parliament was dissolved and direct rule imposed from London. The subsequent 25 years, during which over 2,750 civilians, soldiers and RUC officers lost their lives, saw several peace proposals and peace movements gain support and then founder. On Good Friday 1998 an agreement was brokered between political representatives of the two sides, which established a Northern Ireland Assembly with both Catholic and Protestant representation. However, the new assembly and accompanying executive were subsequently suspended amid further disagreement between Protestant and Catholic leaders.

# HUMAN RIGHTS AND REFUGEES

Between 1970 and 1995 the world's refugee population increased by over 900 per cent to 27 million people. This was partly due to wars  $(map \ 2)$ , but also due to people seeking refuge from poverty, persecution and economic and environmental disasters. Refugees often end up in the poorest countries, which lack money to support their own citizens, let alone refugees. These displaced populations are a growing concern to the international community.

With so many nations still struggling to develop economically and politically, the provision of basic human rights on a world scale seems an immense task. A strong international legal foundation has been laid for the respect of human rights. However, the reluctance of the international community to use economic and military sanctions against governments that abuse human rights – and the ineffectual nature of these sanctions – means that worldwide transgressions of human rights are likely to continue. ▲ Religious and ethnic differences have led to intense conflict in many regions of the world, although issues such as inequality of social status, income and land

# **3 THE DIVISION OF IRELAND 1922**



contributing factors. Demands for

autonomy by minority groups, including the

Bosnian Muslims and Kosovan Albanians in

former Yugoslavia, and the Kurds in Iraq and Turkey, have resulted in attempts by the governments concerned to suppress entire peoples and eradicate their cultures.

In 1922, following centuries of religious conflict, Ireland was divided in two. Catholics predominated in the Irish Free State, and also formed the majority in large rural areas of Protestant-controlled Northern Ireland, which were included in the province in order to provide it with sufficient agricultural land.

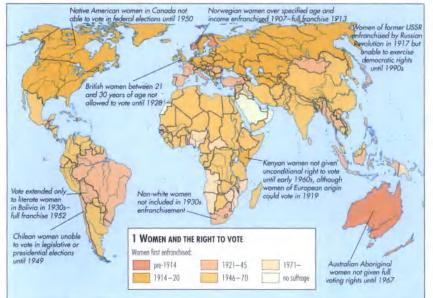
# THE POSITION OF WOMEN SINCE 1914

In 1893 New Zealand became the first country to grant universal suffrage to women. Today few women anywhere in the world are excluded from political participation, and most women are able not only to vote in national and local elections, but to run for office as well (map 1). In some countries, such as the United States and most Western European nations, the female franchise was preceded by long fights for political equality; in other countries women were granted the right to vote partly in recognition of the contribution they made towards the struggle for independence from colonial rule.

Improving women's lives has become an international concern in the 20th century. Women's lives differ from men's in every area, including education, health and employment, in ways that have not always been readily apparent. Gender inequality means different things in different cultures, but the use of gender as a category of analysis in measuring the quality of people's lives has greatly changed perceptions of the social interactions of women and men.

### THE UNITED NATIONS DECADE FOR WOMEN

The first United Nations Decade for Women took place between 1976 and 1986. During this period the UN began to compile statistics on women for regional and international comparison, in relation to such areas as maternity



▼ In Africa, parts of Asia and South America women are largely responsible for the agricultural work done in their community. They not only provide their families with food, but frequently produce cash crops for sale in local markets. Women make up a very small percentage of the workforce in some Muslim countries, such as Saudi Arabia. However, in several countries of Asia and southern Africa more women than men are in paid employment.



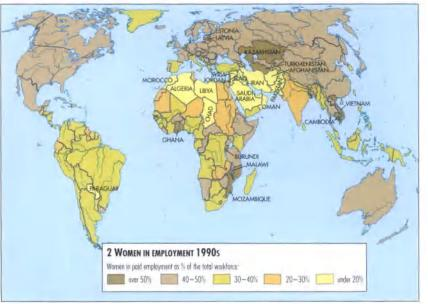
and reproduction, leadership and decision making, family life, economics, education and health. These statistics have served as a focus for discussions, and have helped to identify areas needing attention and improvement.

The increased desire in the 20th century to recognize the importance of women's daily lives has also led to greater scrutiny of the employment of women and the ways in which work is measured. International statistics on employment, for example, indicate the extent to which women are participating in paid employment (map 2), and the type of job in which they are employed. However, the 1995 United Nations Fourth World Conference on Women in Beijing stressed the importance of valuing unpaid labour. In the industrialized world work is often valued by the remuneration attached to it. Volunteer, domestic and childrearing work (unpaid labour that is most often performed by women) has been devalued and, in terms of statistics, gone unreported. Activities such as subsistence production and housework, in which a large proportion of women in developing countries are involved, are now being measured more effectively, although progress remains to be made.

Statistical information on women's lives has revealed not only that governments have invested less in females than in males, but that women provide more care to children and older people, have different access to education and employment from that of men, and usually work longer hours in and out of their homes throughout their lifetime than men. In short, women often experience a poorer quality of life than their male counterparts.

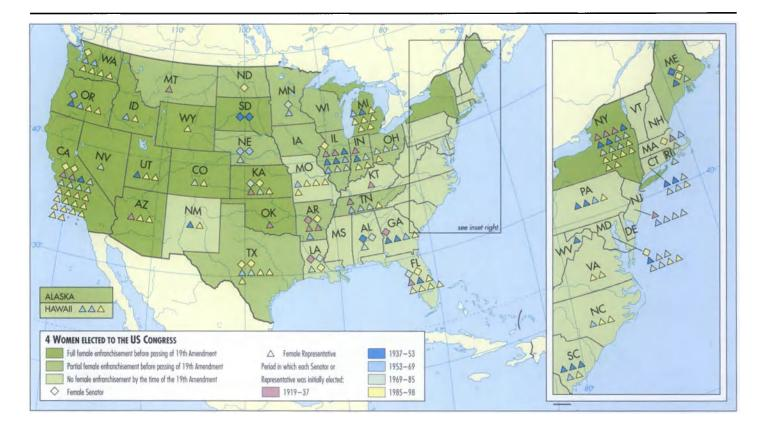
Although overall there has been a global trend towards improvement in the provision of secondary education for girls (map 3), this disguises the fact that within individual countries attendance at school may be affected by war or by economic difficulties. Furthermore, when assessing improvements in women's lives it is necessary to look at more than one variable. Even in countries that awarded women the vote relatively early (such as Turkey and Japan), women may still be represented in fewer than 10 per cent of administrative and managerial jobs, whereas in countries that granted women the vote relatively late (such as Switzerland, Honduras and Botswana) more than 30 per cent of women are in such employment.

One indication of women's status in society is the number who are political representatives, specifically those holding ministerial-level appointments. There have often been long periods between a country's enfranchisement of women and the election of the first woman to the national parliament. At the end of the 20th century there was still little female representation worldwide. Even in a country such as the United States, where over 50 per cent of women



fully enfranchised as early as 1893, elsewhere in the world, with the exception of a few US states (*map 4*), women had to wait until well into the 20th century before they could vote. In several European countries, including France and Switzerland, women were not given the right to vote until after the Second World War.

▼ While women in New Zealand were



were employed in administrative and managerial posts, relatively few women had been elected to Congress ( $map \ 4$ ).

In order to understand change in women's lives it is necessary to appreciate how different aspects of women's lives are interwoven: how a girl's physical and mental development will affect the woman she will become; how a woman's status in relation to that of a man changes throughout the different phases of her life; and the difficulty in disentangling the inter-relationship between education, employment, fertility and contraception. For example, in many instances there is a clear correlation between a high female literacy rate and low birth rate (*bar chart*). There seems to be a twoway effect whereby education gives women the information and confidence to make family-planning decisions, and access to contraception gives young women the opportunity to fulfil their educational potential before starting a family.

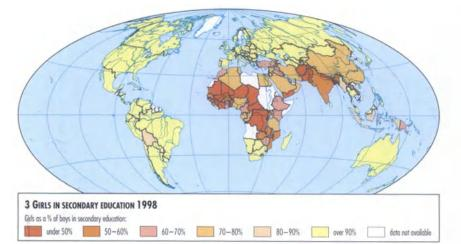
▼ The percentage of girls receiving secondary education is a useful measure of a country's attitude to its female citizens, and the role they are expected to play in society. In many countries, although girls might receive a primary education, they are then expected to leave school and work in the home or the fields. Some cultures still consider secondary education for girls a largely wasted investment.

# NON-GOVERNMENTAL ORGANIZATIONS

Many of the changes brought about in women's lives have come not from governments but from grassroots activists. Although women may be poorly represented worldwide in the traditional spheres of national politics, women have found that they can bring about change through participation in professional groups, trade unions, locally elected bodies and a growing number of non-governmental organizations (NGOs), of which there are estimated to be 30,000 worldwide. Such groups have allowed women's concerns to be voiced and supported on local, national and international levels, enabling them to build the skills necessary to exert political pressure and to collect the statistical information required to persuade governments to act.

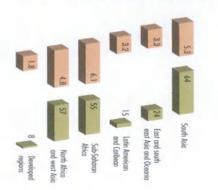
Although disparities between the lives of men and women still exist, and progress remains to be made in the way in which men and women live and work together, the past century has witnessed vast changes in the way some men and women perceive women's roles. Women's rights have become human rights and the work of women has begun to be recognized as having no less an impact on society and the economy than that of men. ▲ The first women in the world to be given the vote were those in Wyoming in 1869, but female enfranchisement was only granted in all US states in 1920, after the passing of the 19th Amendment. Although the US Constitution did not actually prohibit women from standing for office, the first female Representative was not elected until 1917. The majority of Congresswomen have come from the eastern states and the west coast, although in 1998 Vermont, New Hampshire and Delaware were among those which had still never elected a woman.

▼ There is a strong correlation between the percentage of a country's women who are literate and its fertility rate. Women in industrialized nations, where literacy rates are much higher, have smaller families than those in non-industrialized nations, where educational provision is often fairly limited and that for girls is particularly poor.



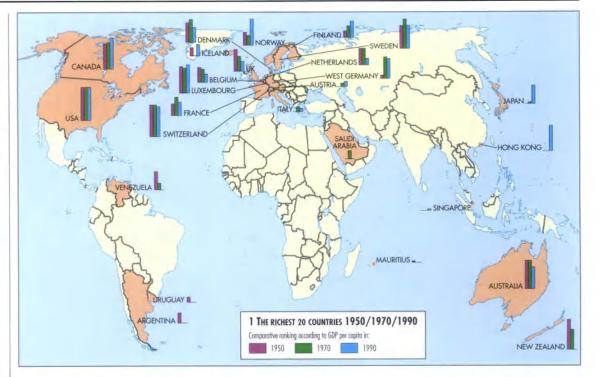
# THE RELATIONSHIP BETWEEN LITERACY AND FERTILITY

Fertility rate 1990–95 (average number of children born per woman) Illiterate females 1995 (as percentage of total female population over age of 14)



# THE WORLD ECONOMY SINCE 1945

► The comparative wealth of the major economies of the world changed during the second half of the 20th century. Although the United States maintained its position as the world's wealthiest nation, countries such as Argentina, Uruguay and Mauritius, whose wealth was largely based on the export of raw materials, had slipped out of the "top 20" by 1970. The oil-producing countries of Saudi Arabia and Venezuela both featured in 1970, but were overtaken in 1990 by the newly industrialized countries of Western Europe and East Asia.



The Second World War left the economies of continental Europe, the Soviet Union and Japan ravaged, with manufacturing and agricultural output severely disrupted. The US economy remained strong, however, and its strength became a mainspring of recovery in Europe. The European Recovery Programme (or "Marshall Plan") provided US investment for Western European economies from 1948 to 1951 – effectively speeding up the process of economic recovery. In giving aid to Germany and Austria, as well as to the victorious Allied nations, it also engendered a more positive spirit than the one which emerged from the punitive Versailles agreement of 1919 (pages 220–21).

Co-operation between Europe and the United States aided recovery to the extent that by 1951 all Western European economies had at least recovered to their highest pre-war level of output (*pages 238–39*) and were entering a "golden age" of growth that was to last until the first oil crisis in 1973. Japan also received US financial support, and found its economy boosted by demand for supplies to support the UN troops in the Korean War (1950–53) (pages 252–53). New institutions, such as the International Monetary Fund (for the financial system), the World Bank (for developing countries) and the General Agreement on Tariffs and Trade (for the trading system), were designed by the United Nations Monetary and Financial Conference at Bretton Woods in 1944 in order to support the recovery.

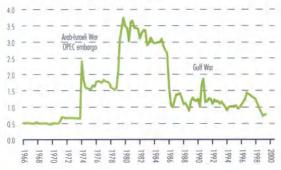
In the decades following the Second World War the world economic situation changed markedly, with countries that were wealthy in pre-war times being overtaken by newly enriched nations  $(map \ 1)$ . The United States was, and has remained, the wealthiest economy in the world, and for the early part of the post-war period it was also the major source of technological change; large US companies took their innovations abroad and invested in new plants in less advanced economies. In 1975 the total value of such multinationals' overseas stock was 4.5 per cent of world output, rising to 9.5 per cent by 1994. About a quarter of the stock is located outside the major industrialized nations, spreading new technologies to newly industrializing countries.



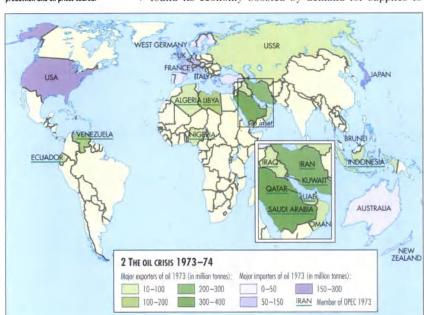
Between 1950 and 1973 Gross Domestic Product (GDP) per capita grew on average by 4 per cent a year in Western Europe as a whole. This growth was based on high levels of

▼ During the 1970s OPEC engineered two substantial increases in the price of oil, largely through the tactic of restricting supply. The price of oil subsequently dropped again from the mid-1980s onwards as member nations ignored OPEC's limitations on exports. Fears are growing of a worldwide shortage of oil in the 21st century.





▼ The oil crisis of 1973–74 arose largely as a result of the Arab–Israeli War. The Organization of Petroleum Exporting Countries (OPEC) controls the majority of the world's oil exports and in 1973 its Arab members persuaded the organization to place an embargo on the supply of oil to those nations that supported Israel. The subsequent shortage of oil to the industrialized world severely disrupted production and oil prices soared.



productive investment, the import of US technologies, and improvements in the quality of the workforce through education and training. In France, for example, there was a two-year rise in the average length of time spent in primary and secondary education (to 11.7 years), while in West Germany there was a rise of more than one year (to 11.6 years). The increasing integration of the European economies through the "Common Market" (EEC) also stimulated growth (pages 238–39). By 1970 the 20 countries with the highest GDP per capita were mainly to be found in Europe, and the world's wealth was concentrated largely in the North Atlantic.

Developments in East Asia, however, were just as remarkable, with Japan entering the "top 20" economies for the first time in 1970. Japan's output had grown by more than 9 per cent a year since 1950, driven by high investment and the rapid adoption and adaptation of US technology. The skills of the workforce had also improved rapidly, with the average length of time spent in primary and secondary education rising from 9 to 12 years.

# THE SLOWING OF GROWTH RATES SINCE 1973

The golden age had been supported by low oil prices and cheap commodities, with the advanced economies becoming increasingly dependent on imported fuels as their incomes rose (map 2). The extent to which this made them vulnerable became all too apparent in 1973 when the Organization of Petroleum Exporting Countries (OPEC) – a cartel whose Arab members were the most powerful – placed an embargo on oil exports to the nations that supported Israel in the Arab–Israeli War. Oil suddenly became scarce and prices rose sharply (graph), causing major disruption in the United States and Europe.

A major slowdown in activity followed, and it took the advanced economies time to recover. They were just doing so when oil prices rose again in 1979. The richer European countries had largely caught up with the United States by this time, with the result that their growth was beginning to slow from 4 per cent per annum to a figure closer to the US level, which had dropped from 2.4 to 1.7 per cent following the 1973 oil crisis. With a post-1979 growth rate of only 1.7 per cent in Western Europe, unemployment rose sharply. In Japan growth remained high at 3 per cent, although this was well below the level of 8 per cent during the golden age.



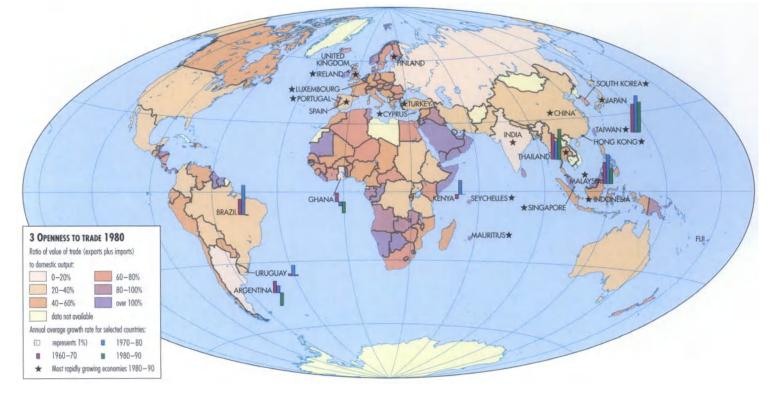
### **OPENNESS AND GROWTH IN THE MODERN WORLD**

Countries adopted different growth strategies after 1950. Those in Latin America, many in Africa and some in Asia – such as India – opted for a more self-sufficient approach, substituting home-produced goods for imports. The Europeans and many countries in Southeast and East Asia, on the other hand, opted for a strategy centred on openness to trade – importing and exporting a large share of their GDP (map 3). The open strategy made it necessary for these countries to react to external demands, and to adjust their methods of production accordingly. As the world moved, especially after 1970, beyond simple mass production towards the specialized production of high-technology products, the countries that had adopted the strategy of openness became increasingly successful.

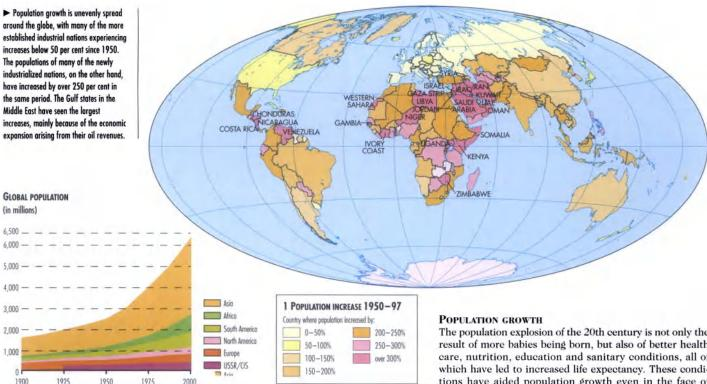
Lessons have been learnt, and trading arrangements that remove barriers between member nations are becoming more common. The European Union, one of the oldest trading blocs (*pages 238–39*), expanded in 2004 to include ten eastern European states. Its barriers to external trade stimulate inward investment by countries such as Japan. More recently formed regional trading blocs include the North American Free Trade Area (*pages 242–43*) and Mercosur (comprising Argentina, Brazil, Paraguay and Uruguay). The East Asians have set up an outward-looking bloc in APEC (*pages 242–43*), in an attempt to stimulate trade. However, as they learnt in the economic crisis of 1997–98, openness may aid growth, but it can leave their economies vulnerable to the vagaries of the world market. ◄ India is one of many Asian countries that have made huge economic and technological advances since 1945. However, a large proportion of its population continues to live without what are regarded as basic amenities – such as running water – in the industrialized world.

▼ A country's openness to trade is calculated by adding together the value of exports and imports (trade), and dividing the total by its Gross Domestic Product. In countries such as Argentina (with the lowest "openness" score) trade represents less than 12 per cent of its GDP, while others, of which Singapore is the prime example, import manufactured parts, assemble them into products, and export the finished goods. This has the effect of producing a ratio of trade to GDP of over 100 per cent.

In general the economies of those countries that have been open to trade (especially the smaller nations) have expanded most rapidly, as seen in the contrast between the low growth rates in some countries of South America and Africa, and the high growth rates in Southeast Asia. The western European economies have also grown rapidly because trade barriers have fallen within the region, with much of Europe becoming one large market.



# **CHANGES IN POPULATION SINCE 1945**



▲ The increase in global population has accelerated rapidly since 1950, although it is projected to slow down somewhat in the second decade of the 21st century. Over half of the world's population now lives in South, East and Southeast Asia.

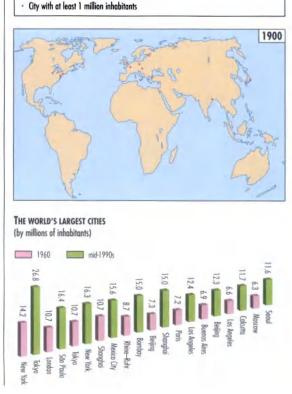


▲ Dacca, the capital of Bangladesh, increased in size from 1.7 million people in the early 1980s to over six million by the end of the 1990s.

► In the 1950s there were fewer than ten cities with five million or more inhabitants, but by the mid-1990s there were over 30 cities of this size. The ten largest cities in the 1990s all had over ten million inhabitants, and the majority were to be found in the newly industrializing world.

the human population has more than doubled since 1940, with the total at the end of the 20th century standing at around six billion (graph). Despite indications that the rate of growth is slowing slightly, projections put the total population for the year 2025 as high as 8 billion. The majority of the growth since the mid-20th century has been in developing countries (map 1), with the increase in these regions contributing over 75 per cent of the world total growth in the 1950s, and over 90 per cent in the 1990s.

**2 URBANIZATION OF THE WORLD** 

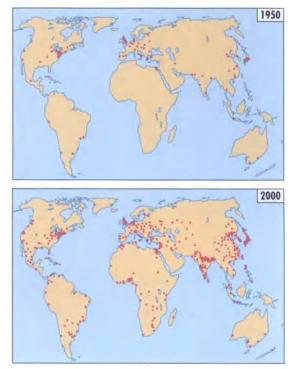


The population explosion of the 20th century is not only the result of more babies being born, but also of better health care, nutrition, education and sanitary conditions, all of which have led to increased life expectancy. These conditions have aided population growth even in the face of disasters such as famines and epidemics. However, high population growth rates can also put greater pressure on public services and lead to a fall in living standards, poor nutrition, inadequate education and high unemployment.

The negative aspects of high population growth are compounded in developing regions (where over 75 per cent of the world's population lives) because of the greater incidence of poverty and economic instability. Most countries do not have the resources to support such large populations and the number of people without access to food, sanitation,

◄▼ Urbanization is one of the most extreme changes to have affected the world in the 20th century. In 1900 there were

only a handful of cities with populations of over a million. By 2000 such settlements were scattered liberally around the globe.



safe water and health services increases as the population grows. Furthermore, the inability of a country to provide for its citizens' basic needs affects its chances of maintaining or achieving economic and social growth. Balancing the growth of the population with the Earth's resources and society's ability to provide these basic necessities is crucial for a healthy population and continued development.

With a growth rate of 0.5 per cent per annum, the human population is set to double in 139 years; a growth rate of 1 per cent reduces that time to 69 years, 2 per cent to 35 years and 3 per cent to 23 years. Thus, what may appear as low rates of growth per annum can actually result in significant increases in population over a few generations.

Recognition of the adverse effects of our burgeoning population assisted in reducing growth rates in the 1980s and 1990s. This was achieved through a combination of improved education and the wider availability of contraceptives. However, while growth rates in developing regions have decreased, many will remain as high as 3 per cent or more in the 21st century. European countries currently reflect the lowest rates of growth (mostly below 1 per cent), with some countries – such as Bulgaria, Hungary, Romania, Latvia and Estonia – actually experiencing negative growth rates, leading to population decline. When coupled with the migration of people into cities, population decreases affect rural communities most severely.

#### URBANIZATION AND MIGRATION

Population growth in the developing world has been accompanied by an increasing number of people living in the cities of these regions, making urbanization a global phenomenon (map 2). Before the 20th century comparatively few people lived in cities, and the urbanization that occurred was largely the result of industrialization. Urbanization is now also a result of migration into the cities of people from agricultural areas unable to support them financially.

In the 1960s most of the world's largest cities were in industrialized countries, whereas now the majority are to be found in Central and South America, Asia and Southeast Asia (*bar chart*). This rapid urbanization of the world has resulted, among other things, in increasing levels of urban air pollution and waste, rapid growth in slum settlements, homelessness, insanitary water supplies and vast changes in the landscape (*pages 280–81*).

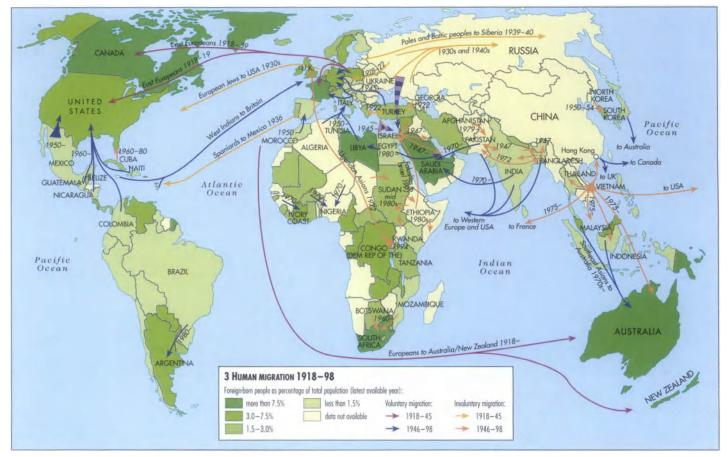
Populations have not only moved from rural environments to cities within their own country. During the 20th century substantial migrations took place (for economic and political reasons) across national boundaries (map 3). In many cases these migrations have resulted in significant minority cultures developing in the host nation. Many countries in the developed world now have multicultural populations, and people with racially mixed backgrounds are becoming more common.

#### **DEMOGRAPHIC AGEING**

The populations of many developed countries are getting older as a result of falling birth rates accompanied by improved health and healthcare, and the same process is predicted to occur in developing countries, assuming current improvements in life expectancy. At the beginning of the 21st century the number of people aged over 65 stands at around 390 million, but is projected to rise to 800 million by 2025, representing 10 per cent of the predicted population. Latin American and Asian countries are likely to experience increases of 300 per cent by 2025 in the number of people over 65 years old.

This demographic shift towards societies in which older people predominate can be a positive reflection of a country's health and prosperity, but it also signals the need for changes in the structure of the labour force, and for a shift away from a youth-centered culture towards one in which better health and social services are a priority. Growing and demographically changing populations have many implications for societies around the world in terms of standards of living, trends in health and ill-health, and the quality of the environment.

The world's population has always been migratory to a certain extent, but the 20th century saw increased movement. This was partly as a result of economic factors but also as a result of political pressure and war. European Jews, an increasing number of whom migrated to Israel after the First World War, were forced by German Nazism to seek asylum elsewhere in Europe and in the United States in the 1930s. Most of those who did not escape were transported to death camps in eastern Europe. Stalinist policies in the Soviet Union also resulted in millions of people being forced into Siberian labour camps. Since the Second World War, major migrations have taken place in Asia and Africa as a result of war, and economic migrants from developing countries have sought work in the economies of North America, Europe and the Gulf states.



# PATTERNS OF HEALTH AND ILL-HEALTH **SINCE 1945**

worldwide increase in life expectancy during the 20th



▲ Child immunization programmes have been a major contributing factor in the worldwide increase in life expectancy.

▼ Spending on health care as a proportion

largely increased during the second half of

countries - among them the United States

schemes rather than government spending

- this was largely due to private health

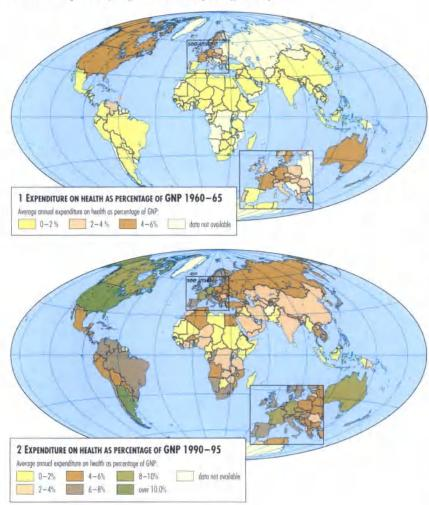
of a country's Gross National Product

the 20th century. However, in some

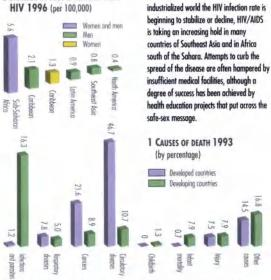
century suggested that the human population was the healthiest it had ever been, and increased health spending also gave cause for optimism (maps 1 and 2). However, at the end of the 20th century millions of people continued to live in poverty and had no access to adequate food, safe water or health services. New infectious diseases, such as AIDS and Hepatitis C, had spread across the world, while epidemics of older infections, such as cholera and yellow fever, had also broken out. Treatment of bacterial infections - after making huge advances with the introduction of penicillin in the 1940s - had been complicated by the evolution of drug-resistant bacteria. Health services are now widely recognized as crucial to economic development. but they are often the first to be axed by governments in the face of economic instability.

### IMPROVEMENTS IN HEALTH

Better nutrition, improved access to health care and greater understanding of disease control have allowed people to live longer, healthier lives. Since the 1950s life expectancy has increased by over 50 per cent in developing regions and by 12 per cent and higher in industrial countries, to approximately 63 and 74 years respectively. Global immunization programmes have reduced the occurrence of diseases such as tuberculosis (TB) and measles, and have helped to contain the spread of many controllable diseases. Although the percentage of infants immunized against TB and measles in 1994 was as low as 20 per cent in some African countries, estimates for developing regions as a whole include rates of 70-90 per cent. These health measures have contributed substantially to a fall in infant and child mortality rates (map 3), and new and better vaccines are continually being developed.



**2 NUMBER OF PEOPLE INFECTED WITH** HIV 1996 (per 100,000)



▲ The marked differences in lifestyle and diet between the developed and developing world are reflected in the major causes of death. Diseases of the circulatory system

# CAUSES OF ILL-HEALTH

and cancers, caused partly by high-fat diets, account for nearly 70 per cent of all deaths in the developed world, as against 20 per cent in the developing world.

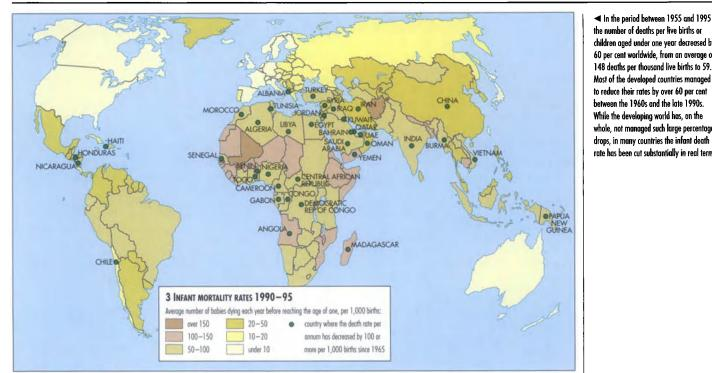
< While the indications are that in the

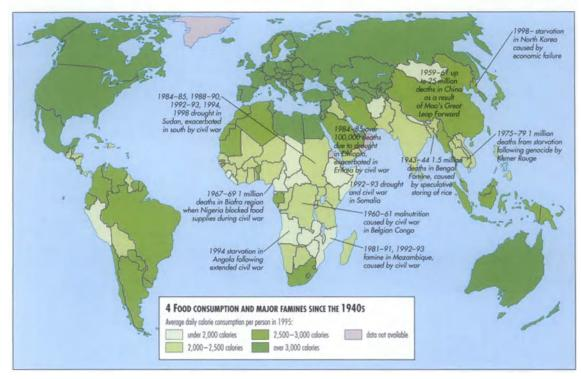
Improved health for some has been accompanied by greater ill-health for others, and a major cause of this has been poverty, which at the end of the 20th century affected over one billion children and adults throughout the world. Lack of funds for basic needs naturally leads to undernourishment and higher susceptibility to disease. Some of the most extreme poverty is to be found in the growing number of urban centres (pages 274-75), where public health systems cannot keep up with the demands placed on them by growing populations.

Both poverty and wealth can lead to ill-health. The high death rates from cancers, and heart and circulatory diseases in developed countries (bar chart 1) are partly due to greater life expectancy, but they are also undoubtedly related to unhealthy lifestyles. While wealthier, industrialized countries often have better education, more advanced medical technology, access to better health care and the higher incomes to pay for it, their populations as a whole also tend to have unhealthy diets, indulge in excessive drinking and smoking, and suffer from lack of exercise. The populations of industrial countries, and of large cities throughout the world, are also plagued by pollution, in particular air pollution, which is thought to be causing an alarming rise in respiratory problems such as asthma.

In developing countries, by contrast, infectious and parasitic diseases account for the majority of deaths. AIDS is one example of a modern plague. Since the 1980s health professionals have watched the disease spread worldwide, into all sectors of society, but in particular to the poorest, and estimates suggest that in the late 1990s over 33 million people were infected with the HIV virus that is believed to lead to AIDS, of whom 95 per cent lived in the developing world (bar chart 2). Water-borne diseases (such as cholera, typhoid, diarrhoea and guinea worm disease) are also common. In the 1990s the World Health Organization (WHO) estimated that 78 per cent of people living in developing countries still had no access to safe water. Despite world food surpluses, death from malnutrition, often caused by drought, remains a problem in many regions (map 4).

Shortage of water is projected to become an increasing problem in the 21st century, with populations growing in areas where there is little available. Advances in agricultural science and practice are being made in order to make the best use of limited resources, but international conflicts threaten to break out over use of river water.



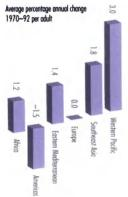


## the number of deaths per live births or children aged under one year decreased by 60 per cent worldwide, from an average of 148 deaths per thousand live births to 59. Most of the developed countries managed to reduce their rates by over 60 per cent between the 1960s and the late 1990s. While the developing world has, on the whole, not managed such large percentage drops, in many countries the infant death rate has been cut substantially in real terms.

The average daily consumption of calories in the industrialized nations is nearly twice as much as in the nonindustrialized nations. The five countries consuming least per head of population are Mozambique, Liberia, Ethiopia, Afghanistan and Somalia. Periods of drought in sub-Saharan Africa have severely affected agricultural production, and in many areas this has been exacerbated by war. In other parts of the world, such as China, Cambodia and North Korea, the policies of political leaders have been responsible for millions of deaths from starvation.

▼ It is estimated that around a third of the global adult population smokes. Although smoking is declining in parts of the industrialized world, in other areas, notably China (included in the figures for Western Pacific), smoking is becoming increasingly popular. The World Health Organization estimated that in the mid-1990s over 60 per cent of Chinese men smoked.

#### **3 CONSUMPTION OF CIGARETTES**



**PREVENTIVE MEDICINE** 

The promotion of preventive health care was one of the greatest achievements of the last two decades of the 20th century. Instead of just treating illness, health promotion programmes help people take steps to improve their overall health. Widespread immunization programmes, better education and nutrition, and increased access to family planning services all contributed to reductions in the infant mortality rate during the latter part of the 20th century (map 3), particularly in parts of Africa and Asia.

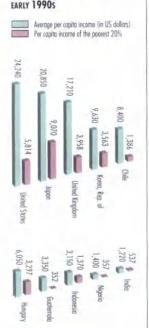
One area where preventive health practices are fighting for a stronger foothold is in the use of addictive substances. Nicotine is one of the most widely used drugs; WHO statistics indicate that nearly one third of all adults smoke (and

nearly half of all men), with most people starting before they reach the age of 20. Many developed countries have seen a significant decline in consumption since the 1970s (although the popularity of smoking among young people, in particular young women, gives cause for concern), but the tobacco industry continues to seek an expansion of its market. As a consequence, cigarette smoking in industrialized countries is on the increase (bar chart 3), and health departments and practitioners expect to see an upsurge in smoking-related heart disease and cancers.

Human health is possibly the most important issue facing the world in the 21st century in that it is both affected by and has an impact on environmental and demographic changes, and on social and cultural developments.

# **STANDARDS OF LIVING SINCE 1945**

# COMPARISON OF INCOMES



▲ The world's wealth is very unevenly distributed. The richest countries generate amounts of money that, when divided by the total population, produce (theoretical) per capita incomes over four times the world average; the equivalent figure for the poorest nations is one tenth of the average (map 1). Within most countries there is also a huge differential between the average incomes of the population as a whole and that of the poorest 20 per cent (bar chart). The Gross World Output (the total amount of money generated worldwide) in 1950 was \$3.8 trillion. In the mid-1990s it was estimated to be \$30.7 trillion. This near-tenfold increase was not, however, distributed evenly around the world. At least half of the extra wealth was created by the United States, Japan and the countries of Western Europe, where per capita incomes (the amount of money generated by a country divided by its population) grew markedly. By contrast, elsewhere in the world economic underdevelopment and high population growth rates resulted in per capita incomes actually decreasing.

# WEALTH AND POVERTY

The result of this unequal growth is an increasing disparity between the national wealth of the richest and the poorest countries (map 1). Equally noticeable, however, is the disparity within a country between those with an income sufficient to provide a decent standard of living and the poorest members of society. The gap between rich and poor is most pronounced in the developed countries, where the average income of the poorest 20 per cent of the population may be as little as a quarter of the average per capita income (bar chart).

Poverty can be defined in different ways. In the United States the "poverty line" is calculated in relation to the cost of providing a nourishing diet for one person for one year. In 1996, 15 per cent of the US population was considered to be living below the poverty line, with a disproportionate number from the minority ethnic groups. In some European Union countries poverty is defined in relative terms, giving a typical figure of between 2 and 6 per cent.

# THE HUMAN DEVELOPMENT INDEX

Despite the wide disparity of incomes within the industrialized countries, the majority of their populations have their most basic health and educational needs met. In many nonindustrialized countries, on the other hand, free (and easy) access to doctors and schools is by no means universal. The disparity between the conditions experienced by the populations of the richest and the poorest nations of the world prompted the United Nations in 1990 to develop an index that defined and measured human development. The income of a country is one factor included, but figures for life expectancy and for literacy are also taken into account, producing an overall score for each country. *The Human Development Report 1997*, based on figures for 1994, showed Canada at the top of the scale, scoring 0.96 out of the maximum possible score of 1, with Sierra Leone at the bottom, scoring 0.176 (map 2).

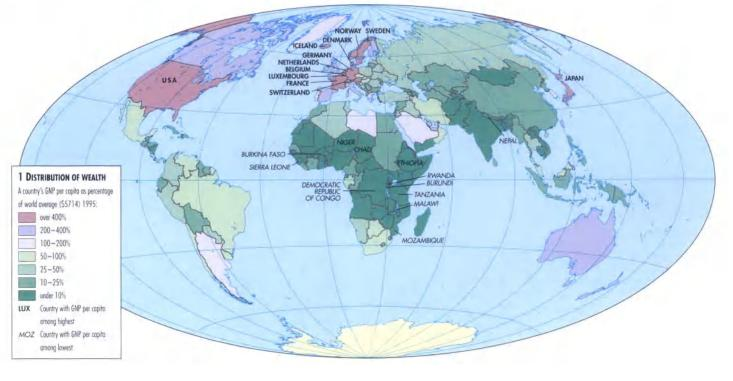
# LIFE EXPECTANCY

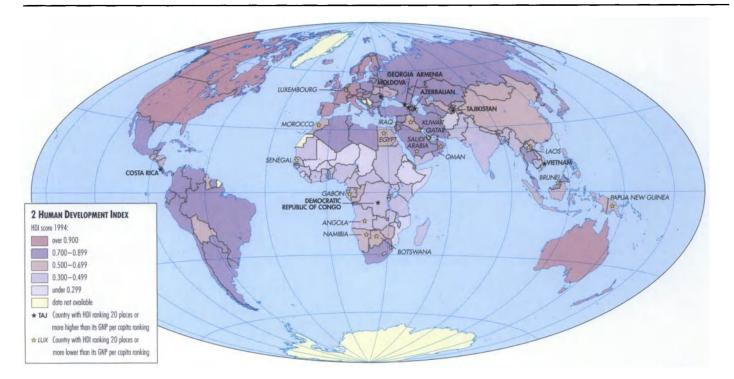
The Human Development Index scores a country on the basis of the age to which a baby born in that country might be expected to live. In so doing it takes into account not only the general health of the population, but also the infant mortality rate. While the latter has improved dramatically since 1960 (pages 276-77), at the end of the 20th century it was still over 10 per cent in many non-industrialized countries, resulting in an average life expectancy at birth of between 40 and 50 years of age. However, those who survive the early years of life can expect to live well beyond their forties. For example, in Malawi, where the infant mortality rate is around 14 per cent, a girl who has survived until 15 years of age can expect to live, on average, until she is 62 years of age. In many countries improved health care, including vaccination, has resulted in substantial increases in life expectancy for both children and adults. Programmes to provide access to fresh water are also helping to improve the health of young and old people alike, and thus not only to improve life expectancy but also to raise the quality of people's lives.

# EDUCATION AND LITERACY

In 1959 the United Nations General Assembly proclaimed that "The child is entitled to receive education, which shall be free and compulsory, at least in the elementary stages." Education became, for the first time in history, the right of young people worldwide. In 1962 the UN went further and attempted to remove barriers to education for such reasons as sex, religion, ethnic group and economic conditions. Education thus became the right of all people, but the extent to which they are given the opportunity to exercise that right remains highly variable, depending on where a person lives and whether they are male or female.

It is difficult to compare the amount of money spent on education by the different nations of the world. Expenditure on education as a percentage of Gross National Product (GNP) gives an idea of the importance a country attaches





to education; it indicates, for example, that some of the poorest nations of the world recognize how vital literacy is to their economic development and so invest a comparatively high proportion of their GNP in education (map 3). Their resources are meagre, however, in comparison with those available to the countries of the industrialized world.

#### **RISING ENROLMENT IN EDUCATION**

The United Nations Educational, Scientific and Cultural Organization (UNESCO) has estimated that during the second half of the 20th century student enrolment rose from 300 million to more than 1 billion. Enrolment in primary education, which begins at any time between the ages of 5 and 7 and provides the basic elements of education, increased markedly, with the result that the majority of children now receive some form of schooling.

Secondary education (enrolment at ages 10–12 years) and tertiary education (enrolment at ages 17–19 years), in institutions such as middle and high schools, vocational schools, colleges and universities, experienced an even more startling increase during the second half of the 20th century, with enrolments more than doubling. The take-up of higher education was highest in North American countries, and at its lowest in such areas as sub-Saharan Africa and China. High primary education enrolment levels did not necessarily mean high levels of post-primary education.

Many countries experienced setbacks in educational progress in the 1980s as war and decreased aid and trade led to cutbacks in government provision of free education. Enrolment in school often drops if parents have to shoulder the burden of paying for their children's education, and even where education is free, parents may keep their children at home to provide vital agricultural labour, or because they cannot afford to clothe them properly.

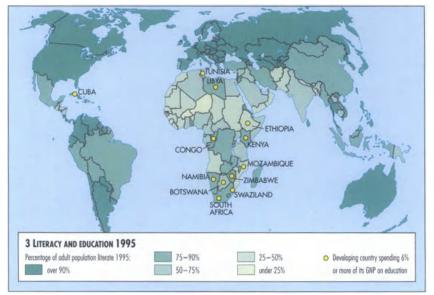
At the end of the 20th century education was just one of the necessities denied to many of the world's population – pointing to the need for a redistribution of monetary wealth and natural resources on a worldwide basis. However, the focus of each country continues to be on how it can best provide for its own citizens and operate in a growing global economy.

In many countries half the population have not achieved basic standards of literacy. Some of the poorest nations spend over 6 per cent of their GNP on education, but this is still not enough to guarantee free access to a decent education for all.

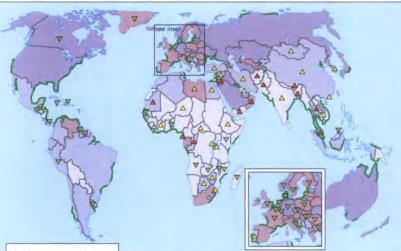


▲ The Human Development Index scores each country according to how close it is to a target standard: an average lifespan of 85 years, universal access to education and a reasonable income for all. It also ranks the countries of the world according to both their development score and their GNP per capita. Some countries (particularly those in eastern Europe and the former Soviet Union) achieve a much higher development ranking than would be expected from their GNP per capita, while the development rankings of other, comparatively wealthy, countries (in particular many of the Arab oil states) are lower than expected.

✓ For many of the world's children an outdoor classroom is the best they can hope for at school. Many do not even have desks, while books, paper and writing equipment are all in short supply.



# THE CHANGING ENVIRONMENT SINCE 1945





▲ The emission of carbon dioxide into the atmosphere from the burning of fossil fuels is believed to increase the naturally occurring "greenhouse effect", causing a rise in the Earth's air and sea temperatures. This is likely to have far-reaching effects on the climate and possibly lead to an increase in sea level of around 50—100 centimetres (19—39 inches) in the 21st century.

▼ The world's tropical rainforests are being cut down at an ever-increasing rate. The timber trade makes an important contribution to the economies of many tropical regions, and population growth has also created demand for more farmland. Once the trees have been removed, however, the land can only be used for a short while for agricultural and grazing purposes before the topsoil becomes nutritionally depleted or eroded.

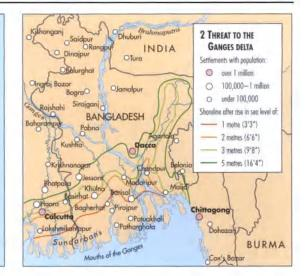


Human activity has always had an impact on the natural environment, but the industrialization, urbanization and a rapidly increasing population of the last two centuries have had far-reaching adverse effects never before experienced. Changes in the environment range from those readily visible – such as deforestation, desertification and air pollution or smog – to less visible phenomena, such as climate change, damage to the upper ozone layer, mineral depletion, water pollution, and the extinction of plants and insects. Although these changes began to occur before the 20th century, it is only since the 1960s that they have been brought to public attention.

#### SUSTAINABLE DEVELOPMENT

Government policies regarding the environment, and various environmental conferences since the 1970s, including the UN Conference on Environment and Development in Rio de Janeiro in 1992 (the "Earth Summit"), have





 Annual average global temperatures showed a marked increase during the second half of the 20th century, with the three hottest years of the century occurring in the 1990s.
 ▲ The low-lying region of the Ganges delta would be severely affected by a one-metre (three-foot) rise in sea level. One of the most densely populated regions of the world can ill afford to lose fertile land in this way.

brought world leaders together to discuss the state of the environment and draw up plans of action. For cultural, economic and geographic reasons, numerous divergent views are held on the state of the environment, but it is generally agreed that some environmental monitoring and action is necessary. One of the most important concepts in environmental theory at the beginning of the 21st century is that of "sustainable development" – an approach to the use of the Earth's natural resources that does not jeopardize the well-being of future generations.

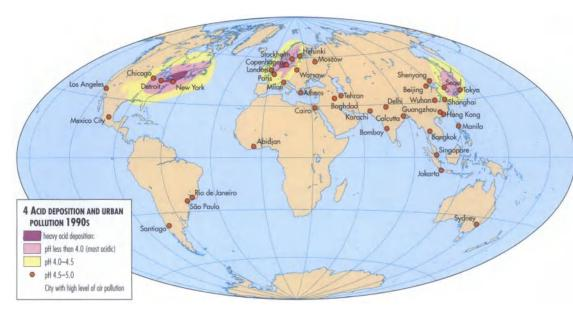
# GLOBAL WARMING

Among the most widely publicized environmental problems in the 1990s was that of global warming (graph). A layer of earbon dioxide (CO<sub>2</sub>) in the Earth's atmosphere traps heat from the sun's rays in a naturally occurring process known as the "greenhouse effect". Although the Earth's average temperature has always fluctuated naturally, many believe that emission of CO<sub>2</sub> from the burning of fossil fuels such as coal and oil are increasing the greenhouse effect and have been responsible for a rise of around 0.5° Celsius (1° Fahrenheit) during the 20th century.

Emissions of  $CO_2$  have risen steadily since the 1950s. The larger industrial countries emit most (map 1), although many are now working towards curtailing, or at least stabilizing, their emissions. However, countries that have industrialized only recently are reluctant to restrict their industrial development or invest in new technology necessary to bring about a reduction. Predictions vary as to the amount by which temperatures are set to rise over the next century, and the possible effects of further global warming. It is likely, however, that global warming will cause the temperature of the world's oceans to increase and thus expand, causing flooding in low-lying areas (map 2).

Forests naturally absorb harmful  $CO_2$ , and deforestation also contributes to rising  $CO_2$  levels. Rainforests have been destroyed at an increasing rate since the 1960s, with those in South America and Asia the most heavily affected (*map 3*).

The nuclear power industry has provided an alternative to the use of fossil fuels, generating 350 per cent more power worldwide in 1990 than in its early days in the 1960s. Nuclear power is not without its risks, however. The accidents at Three Mile Island in the United States in 1979 and at Chernobyl in the Ukraine in 1986, coupled with the problems associated with the disposal of nuclear waste, have led many to see the nuclear industry as one of the major threats to humans and to the environment.



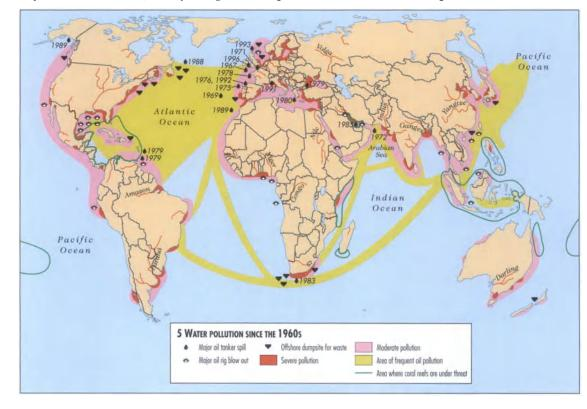
#### INDUSTRIALIZATION AND GLOBALIZATION

An increasing demand for electricity is made by the world's industries. While providing many benefits, such as increased wealth, employment and self-sufficiency, industrialization can also lead to an increase in air and water pollution, to changes in land use and to rapidly growing urban environments. One of the effects of industrialization has been increased emission into the atmosphere of sulphur and nitrogen. This falls back to Earth, either as dry deposits, or, combined with natural moisture, as "acid rain" (map 4), not only damaging trees and natural vegetation but also affecting crops and fish stocks in freshwater lakes.

Technological developments, particularly in areas such as transport and electronic communication, have helped to create a global economy in which people, products and information can move easily around the world. However, aircraft, ships, trains, passenger and heavy goods vehicles all pollute the environment, and require large-scale changes to the landscape. They can also lead to environmental disasters, such as oil and chemical spills (map 5).

Oceans are particularly susceptible to environmental damage. Since the 1960s regulations have been established regarding such activities as offshore oil drilling, navigation and fisheries. The United Nations Convention on the Law of the Sea, which came into force in 1994, not only gives countries economic control over their coastal regions, but also the obligation to monitor and regulate marine pollution.

Global efforts are being made to conserve land and protect ecosystems, but preservation or protection is costly and may be hard to achieve in countries whose resources are already insufficient to meet population needs and whose economies are racing to catch up with those of the richer nations. The notion of sustainable development requires changes in the way people live their lives, and in the relative importance they assign to consumption over protection of the Earth's resources – changes that are difficult to achieve.



Acid deposition is caused by high levels
 of sulphur and nitrogen being discharged
 into the atmosphere by industrial processes
 and combining with water vapour and
 oxygen to form acids. The acidic particles
 can fall close to the site of their source,
 causing pollution and erosion of city
 buildings, or be carried hundreds of
 kilometres away by prevailing winds, to
 affect vegetation in rural areas. Despite
 attempts by many governments to clean up
 the air in their cities, the increasing use of
 motorized transport has contributed to
 unacceptable levels of pollution in many of
 the world's cities.

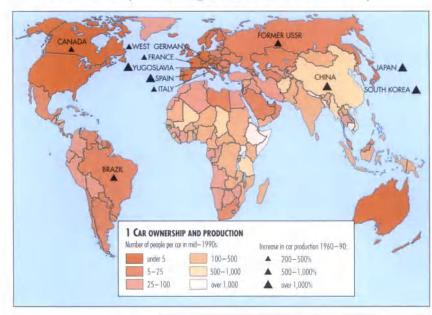
Among the many causes of water pollution are the dumping of industrial waste and sewage in rivers and seas, and oil spillages from tankers — although the number of major oil spillages reduced markedly during the 1980s from a high of 750,000 tonnes in 1979 to under 50,000 tonnes in 1990. Coral reefs (which cover less than 1 per cent of the ocean floor, but provide habitats for about 25 per cent of marine life) are susceptible to damage caused by destructive fishing techniques, recreational use, changing sea levels and chemical pollution.

# TRANSPORT AND COMMUNICATION SINCE 1945

▼ Car ownership is unevenly distributed around the world, with many families in the industrialized world owning two or more cars, and millions of people in the nonindustrialized world never having the opportunity of travelling in one. In the 1960s the United States was still the largest car producer in the world, but it experienced no significant increase in output from the 1960s onwards and by the end of the 20th century had been overtaken by Japan. Of the European countries, Germany and France are in the same league as the United States, although the biggest increase in production was seen in Spain. The most remarkable development in car production was in Japan, China and Korea, with increases of over 5,000 per cent between the 1960s and the end of the 20th century.

hen the American Wright brothers made the first flight in a motorized aircraft at Kitty Hawk, North Carolina in 1903 their invention was recognized as a milestone in transportation history. At the beginning of the century steamboats and trains were well-established methods of transport worldwide, and use of the recently invented telephone and car was spreading through the industrialized nations. However, the manner in which people travel and the methods by which they communicate have changed dramatically since then, and in particular since the 1980s.

High-speed trains, planes and cars, mobile phones, personal pagers, computers, electronic mail and the Internet have all contributed to an ease of travel and immediacy of communication that has created what has been termed a "global village". At the same time, in vast areas of the nonindustrialized world, millions of people continue to live in real villages, excluded from, or touched only lightly by, the technological wonders of the late 20th century.



### THE TRANSPORT REVOLUTION

Car ownership and production in the industrialized nations grew at an enormous rate during the 20th century. Cars were initially owned only by the well-off, but the innovation of mass-produced, and therefore relatively inexpensive, cars greatly expanded their ownership in North America and Europe during the 1920s and 1930s. Even so, in 1950 the number owned worldwide was still below 100 million, whereas 40 years later it was approaching 600 million.

Japan, in particular, saw a boom in car production and ownership from 1965 onwards, and by the end of the 20th century China had also increased its car production, from 80,000 cars a year in 1970 to around 1.5 million. Nevertheless, at the end of the 20th century the main mode of transport for millions of people, in China and elsewhere, was still a bicycle or other non-motorized vehicle. While car ownership has almost reached saturation point in many industrialized nations, with one car for fewer than five people and some cities forced to place restrictions on car use, in large areas of the world there is only one car per 1,000 people (map 1).

Alongside the marked increase in car ownership, air travel has also become the norm for those in the industrialized world. The total number of kilometres flown each year continues to grow (graph), as people venture further and further afield for reasons of business and pleasure (map 2).

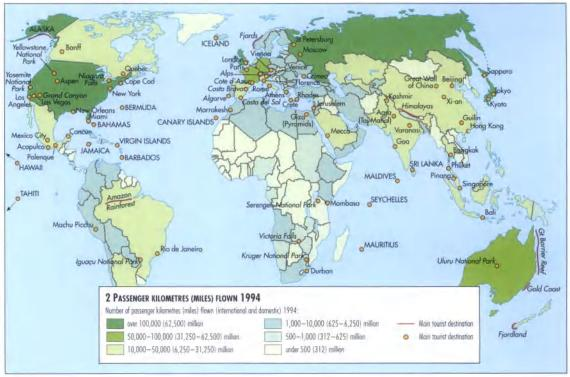
 Increased vehicle ownership and a general decline in the availability of public transport led to over-stretched road systems and to more frequent traffic jams throughout the industrialized world at the end of the 20th century.

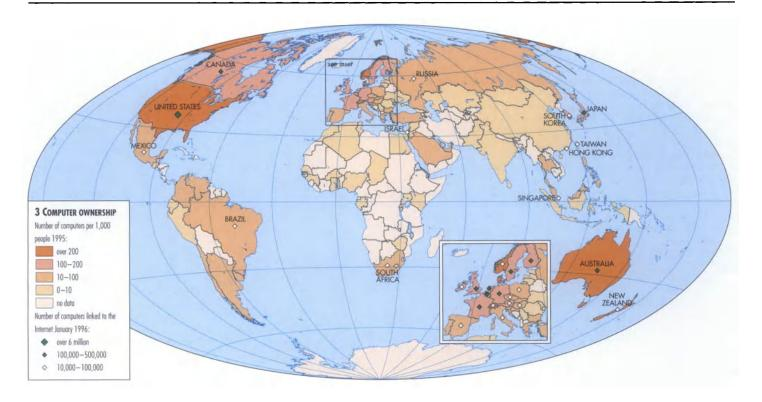


▼ ► Both the number of flights taken each year and the distances flown have increased as people have become accustomed to travelling further for recreation and business. It is now the norm for many Europeans, North Americans and Australians to fly to foreign destinations for their holidays, with the more "exotic" locations in relatively inaccessible areas becoming more and more popular. In large countries, such as the United States, Canada and Russia, people travelling to destinations within their country have increasingly turned from rail to air travel.

# NUMBER OF PASSENGER KILOMETRES FLOWN 1970-95 (in millions)







The manner in which we travel has an impact on the environment. The construction of roads, railways, waterways and airports often requires extensive changes to the landscape, and cars and trucks, aircraft, ships and trains all produce pollutants that are released into the atmosphere (*pages 280–81*). In order to reduce environmental pollution, governments, town planners and vehicle manufacturers are being urged to consider these issues when designing new transport networks and developing new models.

#### COMMUNICATION

At the beginning of the 20th century the quickest way to send a message across the world was by telegraph, via a network of overland and undersea cables (pages 208-9). The invention of the radio-telephone in 1902 and subsequent improvements in the quality of transcontinental telephone signals enabled the human voice to travel huge distances. However, the most significant advance in this sphere was the development, during the 1960s, of a network of communications satellites that allowed not only aural, but also visual, signals to be sent up into space and bounced back, greatly enhancing telephone links and enabling live television broadcasts to be made from one side of the world to the other. Several hundred active communications satellites now orbit the globe, and without these none of the major developments in communications of the late 20th century would have been possible.

Mass television ownership enables people worldwide to share programmes. American and British soap operas are shown, for example, dubbed, on Russian television. Major events, such as the football World Cup Finals, are watched simultaneously by hundreds of millions of people. For those without access to a television set, the radio often provides a link with the outside world. The BBC World Service alone had an estimated 140 million regular listeners worldwide in the late 1990s, enabling people to obtain news they might otherwise be prevented from hearing.

The most spectacular development in international communication since the 1980s has been the Internet, giving millions of people in the industrialized world almost instant access to a vast network of information, and the means to communicate with each other speedily and cheaply. It has been made possible largely through the development of the microprocessor, which enabled small personal computers to be manufactured from the mid-1970s onwards. By the mid-1980s these machines had become powerful enough for their users to be able to access the Internet, a worldwide computer networking system. First developed in the 1970s for the United States Department of Defense, it was subsequently extended to the academic community, commercial organizations and the general public. By the end of the 20th century there were more than 130 million users of the "worldwide web", created in 1994, with millions more using electronic mail (e-mail).

Technological advancement is the province of the rich nations, with, for example, almost 50 per cent of the world's personal computers to be found in the United States  $(map \ 3)$ . The technological gap between rich and poor nations is an enormous challenge for those in the process of industrializing, although it may also be to their advantage if there is sufficient money to buy the latest technology. In China, for example, where until recently few households had a telephone, the old telecommunications technology, involving the laying of cables, is being bypassed in favour og the installation of radio masts for mobile telephones.

#### **CULTURAL INTEGRITY**

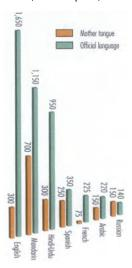
All forms of communication require language and there are estimated to be over 5,000 languages in use. Of these, English, Mandarin Chinese, Hindi, Spanish and French are the most widely spoken, but far more people use them as their official language than as their mother tongue (*bar chart*). Although there are, of course, benefits to a country having a common language, there are also disadvantages. There has been a sharp decline in the number of different African languages spoken, leading to a disintegration of the cultural values and traditions attached to those languages.

Cultural integrity is also challenged by developments in global communications, which have provided the most technologically advanced countries with a powerful means of spreading their ideologies and culture.

The extent to which countries can participate in the "global village" will affect their future prosperity. There is no question that modes of transportation and communication will continue to evolve at great speeds, but whether they will become universally available remains uncertain. ▲ Computer technology represents huge profits for the countries involved in producing it, and has provided businesses and individuals worldwide with enormous benefits. It has also created a widening social and economic gap between those who have access to it and those who do not.

▼ The most widely used official language in the world is English, partly as a result of British influence in the 19th century but more recently because of the domination of US culture. In countries such as China and India, where many languages are spoken, it is essential to have a single language in which official communications can be made.

#### THE WORLD'S MAJOR LANGUAGES 1990 (in millions of speakers)



# INDEX

# THE SPELLING OF PLACE NAMES

While every effort has been made to standardize the place names in this atlas, the fact that they can differ so much over time – as well as with language – means that variations inevitably exist. (These variations are given in the index.) In applying the basic guidelines outlined below, a commonsense approach has been adopted that allows for deviations where they serve a purpose.

The conventional Anglicized spelling, without accents, is used for large and familiar places (e.g. Munich rather that München, Mecca rather than Makkah). For smaller places in countries that use the Roman alphabet, the local form is given (e.g. Kraków). However, in keeping with current academic practice in the United States, accents are omitted from the Spanish forms of American-Indian place names dating from before the 16th-century conquest.

Where a name has changed due to political creed or ownership, this is often reflected in the maps. Thus St Petersburg is sometimes shown as Petrograd or Leningrad in maps of 20th-century Russia, and Strasbourg is spelt Strassburg when it was under German rather than French control.

If a country was once known by a name that differs from the one it holds at present, this is used where appropriate. Thus Thailand appears as Siam on many of the maps dating from before 1938 when it adopted its present name.

For Chinese names the increasingly familiar Pinyin form is used throughout (e.g. Beijing rather than Peking). However, where appropriate, the former spelling adopted under the Wade-Giles system also appears (e.g. Guangzhou is also labelled Canton on maps relating to European colonial activity in China). For the sake of clarity, diacritics are generally omitted from names derived from other non-Roman scripts by transliteration – notably Arabic and Japanese.

# THE INDEX

The index includes the names of people and events as well as place names. To avoid unhelpful references to maps, place names are indexed only when the place is associated with a particular event or is marked by a symbol included in the key.

Alternative place names are given wherever appropriate, either in brackets or after the words "see also". References to maps are indicated by italics (e.g. 119/3 refers to map 3 on page 119), as are references to pictures.



Aachen (Aix-la-Chapelle) 74/2 Aalst 103/3 Aargau 155/2 Abaj Takalik 32/1, 32/2 Abakan 223/3 Abaoji 87 Abaskun 78/2 Abbas I, Shah of Persia 143 Abbasid Empire c.850 69/2 1000-1258 88, 88/3, 89, 98/1, 99 Baghdad 68/4 Islam 750–1258 62/1, 69 Slavic trade c.800 71/3 and Tang China c.750 72/1, 73 Viking traders c.800 78/2 Abdalis 142/2 Abdera 40/2, 41/3, 41/4 Abdera 4W2, 41/3, 41/4 Abdul Hamid II, Ottoman sultan 179 Aberdeen, Scotland 93/4, 134/1 Aberystwyth 93/4 Abidjan 281/4 Abilene 183/3 Aborigines 263, 263/2 Aborigines 263, 263/2 Aborigines 26, 202, 203, 203 Abreu, António d' 117/1 Abu Salabikh 29/3 Abu Simbel 37/2 Abydos, Egypt 30/1, 37/2 Abydus, Anatolia 40/2, 41/3, 67/1 Abyssinia see Ethiopia Acadia see Nova Scotia Acanceh 84/2 Acapulco 130/1, 131/2 Aceo 37/3 Acera, Gold Coast 130/1, 137/2, 208/1 Acèh, Sultanate of 196/1, 197 Acèh War (1873-1903) 197/2 Achaea 41/3, 41/4. 54/1 see also Achaia

Achaea Phthiotis 41/3 Achaemenid Empire 40–41, 41/3, 42–43, 45, 51 Achaia 96, 96/2, 97/3 see also Achaea Achin 119/3 Achinsk 223/3 Acigöl 18/2 Acoma Pueblo 108/1 Acre, Holy Land 94/2, 95, 95/4, 95/5, 98/1 Ada, Gold Coast 137/2 Adad-nirari I, King of Assyria 37 Adams-Onis Treaty (1819) 182 Adelaide 202/1 Aden 500–1500 *83/2* 1400–1790 *117/1*, *118/1*, *139/2* 1400-11/90/11/1, 116/1, 13/92 1880-1914 208/1 Adena 25, 25/2 Admiralty Islands 26/1, 235/3 Adobe Walls, Battle of (1874) 183/4 Adrar Bous 22/2 Adrar Tioueiine 22/2 Adrianople 67/1, 67/3, 97 see also Edirne Adrianople, Treaty of 178–79/1 Adulis, Red Sea 52/1 Adwuku 22/1 Adygea 263/2 Aegidius and Syagrius 74, 74/1 Aegyptus Aegyptus see also Egypt 500 BC-AD 400 55/1, 55/3 Aetolia 41/4 Afghan Civil War 237 Afghan Civil war 237 Afghanistan to AD 500 43 1500–1765 142/2, 144 1795–1914 180, 180/1 migration 1979 275/3 post-1945 243, 260/1, 261 Soviet intervention 1979–89 236, 236/2, 242/1, 244, 245/1, 262 Taliban 243, 261 United Nations' operation 1988-90 266/1 women in employment 1990s 270/2

#### Africa

to 10,000 BC 16, 17, *17/2* 10,000 BC-AD500 22-23, *23/3* 500-1500 80-81, 82-83 1500-1800 136-37, *139/2* 1800-1800 190-31, 1972 1800-80 204-5, 205/2, 205/3 1880-1939 206-7, 207/3, 209, 209/2 since 1939 246-47, 246/1, 256-57, 256/2, 273 European exploration 1485–1600 116, 116–17/1 First World War 219 Great Depression 1929–33 229/3 Islam 630-1000 68, 69 migration 1500-1914 211/2 Roman Empire 500 BC-AD 400 54, 54/1, 55/3 55/3 slave trade 1500-1800 126 trade 150 BC-AD 500 52/1, 53 African National Congress (ANC) 269/2 Afrikaners 206, 206/2, 207 Agadez 23/3, 81/3 Agartala 280/2 Agatha 40/2 Agenais 93/5 Aggersborg 79/5 Agincourt, Battle of (1415) 106/2 Agra 144/1, 144/2, 145/3 Agram (Zagreb) 173/3, 175/4 Agri Decumates 54/1, 55 Agricultural Revolution 210 Aguada, Peru 35/3 Aguateca 84/2 Ahhiyawa 36/1 Ahiechatra 47/3 Ahmadabad 119/2, 144/1, 144/2, 145/3 Ahmadnagar 144/1 Ahmose 37 Ahom 65/3 Ahualulco 85/4 Ahuitzotl, Aztec emperor 110–11 Ai Bunar 20/1 Aidhab 81/3, 83/2 AID8/HIV virus 257, 276, 276 Aigospotami, Battle of (405  $_{\rm BC})$  41/4 Ain Gev 18/1 Ain Ghazal 18/2 Ain Mahalla 18/2 Ain Mallaha 18/1 Ainu people 19 Air, Africa 23/3, 62/1, 80/1 Airlangga 64/2 Aix, southern France 134/1 Aizuwakamatsu 141/2, 141/3 Ajanta 44/2, 47/4 Ajaria 179/3, 263/2 Ajigasawa 141/2 Ajmer 144/1, 144/2, 145/3 Ajmer Merwara 248/1 Ajnadyn, Battle of (634) 68/1 Ajodhya 145/3 Ajodhya 145/3 Akan 80/1, 81 Akbar 1, Mughal emperor 144 Akershus, Sweden 158/1 Akita 141/3 Akijoujt, West Africa 23, 23/3 Akkad 28, 28/1 Aksai Chin 249/3 Aksum see Axum Akyab 197/2 Al Aqabah, Battle of (1917) 219/1 Al Fustat see also Cairo 1095–1291 94/2, 95/3 Al Khanum 51/4 Al Kut, Battles of (1915, 1916, 1917) 219, 219/1 Al Mina 40, 40/2 Alabama 182/1, 184, 184/1, 184/2, 185/3 Alalakh 36/1, 37/3 Alamgirpur 29/4 Alamut 98/1 Alania 67/1, 67/3 Alans 51/4, 53/1, 56-57, 56/2, 57/3, 57/4 Alaric, Visigoth king 57 Alarodia 42–43/1 Alashiya 36/1 Alaska 130/1, 180/1, 182, 210/1 Albania 500-1500 97/4, 106/1 1500–1683 *142/1*, *146/1* 1683–1913 *178/1* 1003-1513 17, 217/3, 218/1, 220/1, 220/2 1914-18 217, 217/3, 218/1, 220/1, 220/2 1918-45 221/4, 230/1, 231/3, 233/2 since 1945 236/1, 237, 238/2, 264/1, 265/2, 265/3, 277/3 Albanians since 1989 265, 265/3 Albany, Australia 202/1 Alberta, Canada 189, 189/3 Albigensian Crusade 95

Ålborg 79/5, 91/3 Alcalá, central Spain 134/1 Alcantara, Battle of (1706) 174/1 Aldabra Islands 206/1 Alemanni 56, 56/2, 57/4, 74/1 Alemannia 74, 74/2, 75 Alençon 232/1 Aleppo 500–1500 68/1, 94, 94/1, 94/2, 98/1 1650–1750 131/2 2000–1000 вс 36/1 Aleria 40/2, 54/1 Aleutian Islands 131/1, 234/2 Alexander I, Tsar of Russia 173 Alexander III (the Great) of Macedon 42/3, 43, 46, 46/2, 51 Alexander, King of Yugoslavia 231/4 Hotander, Ring of Tegesaria 2007 Alexandria, Egypt to ΔD 500 42/3, 45/4, 52/1, 53, 55/1, 55/2 500–1500 67/3, 68/1, 95/3, 104/1 1650–1750 131/2 Alexandria 42/3, 47/4 see also Kandahar Alexandria Areia 42/3, 53/1 see also Herat Alexandria Eskhata 42/3 see also Kokand Alexandria Margiana 51/4 Alexandria Margiana 51/4 Alexandria Oxiane (Ai Khanum) 42/3 Alexius I Connenus, Byzantine Emperor 96 Alfonso V, King of Aragon 106 Alfred the Great, King of Wessex 79, 79/4, 07/0 97/3 Algeria 1700–1939 204, 206/1, 210/1, 218/1 infant mortality rate 1990–95 277/3 migration 1946–98 275/3 oil crisis 1973–74 272/2 Second World War 232/1, 233, 233/2 since 1939 246/2, 247, 256/1, 256/2, 257 women in employment 1990s 270/2 Algerian Civil War (1954-62) 247 Alghero, Sardinia 158/1 Alghero, Sardinia 158/1 Algiers 1490–1800 142/1, 146/1, 152/1, 153, 178/1 c.1840 204/1 Algers, Siege of (1541) 158/1 Algonkin 124/1 Ali Kosh 18/2, 19/3 Alice Boer, South America 24/1 Alice Springs 27/2 Alishar Hüyük 37/3 Alkmaar 103/3 Allahabad 144/1, 145/3 Allahdino 29/4 Alma Ata 223/3 Almansa, Battle of (1707) 158/1 Almansa, Battle of (1710) 174/1 Almeriá 102/1 Almohads 88/3, 92/2, 93 Almoravids 88, 92/2, 93, 94/1 Alor Islands 197/2 Alpes Cottiae 54/1 Alpes Maritimae 54/1 Alpes Poeninae 54/1 Alphonse of Poitiers 93/5 al-Qaeda 243, 261 Alsace 166/1, 177, 177/4, 216, 220 Altamira 16/3 Altamira 16/3 Altar de Sacrificios, Mesoamerica 33/4, 84/2 Alte Veste, Siege of 151/2 Altemark, Truce of (1629) 150 Alto Ramirez, Peru 35/3 Altun Ha, Mesoamerica 84/2 Altyn Depe 50, 50/1 Alvarado 121 Alwah 62/1 Amalfi 102/1 Amalgro, Diego de 121, 121/4 Amalric, King of Jerusalem 94, 95/3 Amarapura 196/1 Amaravah 47/4 Amaravati 44/2, 47/3, 64/1 Amarna 37/2 Amaru, Tupae 190 Amastris 55/1 Amatsukominato 141/2 Amboina 118, 118/1, 119/2, 119/3, 234/2 Ambon 131/1, 196/1, 197/2 Ameca, Mexico 85/4 Amekni 22/2 Amenhotep, Egyptian pharaoh 36 American Civil War (1861–65) 127, 182–83, 184–85, 185/3, 189 American Revolution (War of Independence 1775-83) 164-65, 165/3, 188 American Samoa 246/2 Americas

see also Latin America; North America to 10,000 BC 17, 24-25, 24/1 European discovery of 1450–1600 117 population 1630–1770 124 slavery 1500–1880 126–27 Spanish colonization 1492–1550 120–21 Amersfoort 103/3 Amhara, East Africa 136/1 Amid 68/1 Amiens 500–1500 75/4, 79/3, 92/1, 103/3, 105/2 1618-80 156/1 1789-94 166/1 Amiens, Treaty of (1801) 167 Amisea 67/1 Amisus 40/2 Amitsea 67/1 Amorbaeh 75/3 Amov see also Xiamen 1368–1644 138/1 1800–1911 199/2 1941–45 234/1 Amphipolis, Battle of (422 BC) 41/4 Amri 19/3, 29/4 Amsterdam c.1470 103/3 1600–1800 128/1, 129/2, 132/2, 132/3, 133/4, 134/1, 156/1 1800–1900 210/1 An Lushan 73 Anabaptists 154/1, 155 Anangula 25/2 Anasazi people 108, 108/1, 109 Anatolia 2000–1000 BC 36 AD 500–1500 97/4, 99, 101/4 1500–1683 142/1, 143, 146/1 1683–1923 178–79/1, 179/4 Ancon, South America 25/4 Ancona 101/4, 158/1 Ancona, Battle of (1797) 167/2 Ancona, March of 90/1 Ancyra 55/1, 55/2 Andyra 55/2, 55/2 Andaman Islands 196/1, 197/2 Andora 152/1, 23/2 Andronovo 50/2 Andronovo 50/2 Andronovo culture 50/2, 51 Andros Islands 193/3 Anecho 137/2 Angers 102/1, 134/1, 166/1, 232/1 Angers 102/1, 134/1, 10 Angevin dynasty 101/4 Angkor 64, 64/2 Angkor Borei 53/1 Angles 56/2 Anglicanism 154/1 Anglo-Burmese wars (1824–26, 1852) 196 Anglo-Dutch wars (1652, 1665–67, 1672–74) 128 Anglo-Egyptian Sudan 206/1, 210/1 Anglo-German Naval Pact (1935) 231 Anglo-Saxons 57/3, 57/4 Angola gola 1570–1800 137 1800–1939 204, 204/1, 206/1, 207, 208/1 Civil War 1974–90 245/1 democracy since 1939 256/2 famine 1994 277/4 Human Development Index 1994 279/2 independence 1975 246/2, 256/1, 257 infant mortality rate 1990–95 277/3 United Nations operation 1989–99 266/1, 267 United Nations operation 267 Angostura 190/2 Angoulême 74/2 Angoulême 74/2 Angoulême, County of 92/1 Anguilla 193/3, 247/3 Anhalt 152/1, 177/4 Anjadi 13271, 17774 Anjediva 118/1 Anjou, County of 92/1, 93/5 Anjou, House of 92/3 Ankara 67/1, 67/3 Ankobar 204/1 Ankole 136/1 Annaba 45/4 Annam see also Vietnam 1368–1800 63/3, 131/1, 139/3 1800–1914 197/2, 198/1, 199 Annan, Kofi 267 Annabón, Africa 204/1, 206/1 Anqing 138/1, 199/4 Ansbach 154/1 Anshan 29/3, 254/1, 255/2 Antietam, Battle of (1862) 184, 185/3 Antigonus 43, 43/4 Antigua 125/2, 193/3 Antigua and Barbuda 247/3 Antioch to AD 500 45/4, 52/1 527-1025 67/1, 67/3, 68/1 1095-1400 94, 94/1, 94/2, 95, 95/3, 104/1

Antioch, Principality of 94/2, 95/5 Antiochia (Antioch) AD 100–300 55/1, 55/2 Antipatros 43 Antonine Wall 55/2 Antwerp werp 1350–1500 91/3, 103/3, 107/4 1500–1800 128/1, 129/2, 132/1, 133/4, 152/1 132/1 1800-1900 210/1 Anuradhapura 44/2, 47/3, 47/4, 53/1 Anvers 75/4 Anyang 31/3 ANZUS Pact (1951) 202 Ao 31/3 Aomen 198/1 see also Macau see also Macau Aouzou Strip 266/J Apache 108, 108/1, 109, 109/4, 183/4 Apatringan, Mexico 85/4 APEC 273 Apollo 11 Cave 16/3 Apollonia, West Africa 137/2 Appenzell 90/2, 155/2 Appledore 79/4 Appomattox, Battle of (1865) 185, 185/3 Apulia, Duchy of 94/1 Aquila 102/1 Aquileia 76/1 Aquiteia 707 Aquitaine 74, 74/1, 74/2, 92/1, 93/5 Arab–Israeli Wars (1948, 1956, 1967, 1973) 260, 261/3, 273 Arabia 500 BC-AD 400 52-53/1, 55, 55/1, 55/3 500-1500 66, 66-67/1, 68, 83, 83/2, 104/1 104/1 1500–1760 *139/2* 1880–1914 *208/1* Aragon 500-1500 62/1, 92/2, 92/3, 93, 93/5, 102/1, 107/3 1500–1600 146, 146/1, 152/1 Aragon, Crown of 900-1300 92/2, 92/3, 93, 101, 101/4 c.1400 106/1 Arahama 141/2 Arakan 65/3, 194/2, 196, 196/1 Aralsk 223/3 Aratta 29/3 Arawaks 122/1 Arawan 81/3 Arbela 42/3 Areadia 41/3 Arcadiopolis 67/1 Arcot, southeast India 144/4, 145/3 Arcy-sur-Cure 16/3 Ardabil 69/1 Arequipa, Peru 35/3, 190/2 Arezzo, northern Italy 134/1 Argaru, southeast India 53/1 Argentina 1830–1914 191/3, 192/1, 193, 208/1, 209 economy since 1945 272/1 ethnic composition since 1945 259/3 First World War 226/3 Great Depression 1929–33 229/3 manufacturing since 1945 258 manufacturing since 1945 25 migration 1918–98 275/3 population 1800–1914 210/1 population 1920–50 227/1 Second World War 226/4 slavery 1500–1580 127/2 trade 1980 273/3 trade 1990s 258/1 trade 1990s 256/1 United States intervention since 1945 242/1, 259/2 Arguin 81/3 Århus 79/5 Arianism 45/4 Aristophanes 40 Aristotle 134 Arkansas 182/1 Arkansas 182/1, 184, 184/1, 184/2, 185/3 Arkhangelsk 181/3, 223/3 Arles 75/4 Arles, Kingdom of 93/5 Arlit 22/2 Armenia to AD 500 42/1, 55 1970s 236/2 1988–98 262, 262/1, 263/2, 279/2 1988-98 202, 2021, 2002, 219/2 Abbasid dynasty 800-900 68/1, 69/2 crusades 1095-1291 95/5 First World War 221, 221/3 Great Seljuk Empire c. 1092 88/2 Ottoman Empire 1307-1923 97/4, 143/1, 179, 179/1, 179/4

religion 750-1450 62/1

Armenia, Cilician Kingdom of see Cilician Kingdom of Armenia Arminius 56 Armorium 67/1 Arnhem 103/3 Arran, Middle East 69/2, 88/2 Arras 10.3/3 Arras, 103/3 Arras, Battles of (1914, 1918) 219/2 Arroyo Pesquero, Mesoamerica 32/1 Artemisium, Battle of (480 BC) 41, 41/3 Artois 93/5, 103/3, 153/2 Artukids 88/3 Artu Islands 119/2, 196/1, 197/2 Aruba 193/3, 247/3 Arunachal Pradesh 249, 249/3 Arzawa 36, 36/1 Asante (Ashanti) 204/1, 206/1 Asante (Islamin) 2021, 2021 Asante Empire 136/1, 137, 137/2 Ascalon 94/2 Ascension 246/2, 247/4 Ashdod 37/3, 45/3 Ashikaga 87 Ashkhabad 223/3 Ashoka, Indian emperor 45, 46, 46/1, 47 Ashur 36/1 Asia see also Central Asia; East Asia; South Asia; Southeast Asia to 10,000 Bc 17, 17/2 500 Bc-AD 400 52–53, 55/1 agriculture 12,000 Bc-AD 500 18–19, 18/2, 19/3 Black Death 1347–52 104–5 colonies 1939 246/1 deforestation since 1945 280 economy since 1945 273 empires c.1700 112/1 European activity 1500–1790 118–19 European exploration 1450–1600 117/1 foreign investment in 1914 209/2 Great Depression 1929-33 229/3 independence movements since 1945 246 religions c.1500 63/3 Russian expansion 1462–1914 148 Russian expansion 1795–1914 180 Second World War 234–35 Tang dynasty 618–907 72/1 Asia Minor (see Anatolia) Asia, Peru 25/4, 34/1 Asia-Pacific Economic Co-operation Organization 243, 243/2, 273 Askalon 37/3 Askaton 37/3 Aspern and Essling, Battle of (1805) 167/2 Aspero, Peru 25/4, 34/1 Assam 194/2, 199/2, 248/1 Assinie 137/2 Assuwa 36, 36/1 Assyria 55 Assyria - Sasyria - Sasyria - Sasyria - Sasyria - Babylonia 42–43/1 Assyrian Empire 2000–1000 BC 36, 37 c.900–612 BC 38, 38/1, 39, 39/4, 42 Astarabad 142/2 Asti 103/2, 147/3 Asti 103/2, 147/3 Astoria, northwest United States 183/3 Astrakhan 1462–1795 148, 148/1, 148/2 20th century 181/3, 222/1, 223/3 Asunción, Paraguay 122/2, 227/1 Aswan 30/1, 81/3 Aswan Dam 260/1 Asyut 81/3, 83/2, 204/1 Atahuajpa, Inca king 121, 121 Atalla, Peru 34/1 Atalla, Peru 34/1 Atapuerca 17/2 Atarco, Peru 35/3 Atatürk (Mustafa Kemal) 179, 179, 221 Ath 103/3 Athanaric 56 Athens to AD 500 40-41, 41/3, 41/4, 43 527–1300 67/1, 102/1 1990s 281/4 Athens, Duchy of 96, 96/2, 97/3 Atjeh 118/1, 119/2 Atlan 111/3 Atlanta, Battle of (1864) 185/3 Attalia 67/1 Attica 41, 41/3, 41/4 Attica 41, 47/3, 47/4 Attigny 74/2, 92/1 Attila, Hun king 57, 57/3, 76, 77 Atwetwebooso 23/3 Auckland 202/1 Augsburg 500–1500 75/3, 102/1, 107/4 1500–1500 132/2, 133/4 Augsburg, Peace/Treaty of (1555) 147, 155 August Rebellion 1991 263/3 Augusta Vindelicum 54/1 Augustus (Octavian) 54, 54

Aulnay-aux-Planches 21/3 Aurangabad 145/3 Aurangzeb, Mughal emperor 145, 145/3 Austerlitz, Battle of (1805) 167, 167/2 Austhorpe 135/2 Australia to AD 1000 17, 26–27, 26/1, 27/2 colonies 1920–98 246–47/2, 246/1, 250/1 since 1790 202–3, 208/1 Commonwealth of Nations since 1945 247/4 computer ownership 1990s 283/3 economy since 1790 203/2 economy since 17/5 272/1 exploration 1606–1874 202/1 female suffrage 270/1 First World War 219 First World War 219 foreign investment in 1914 209/2 Great Depression 1929–33 228, 229/3 immigration 1790–1914 211/2 migration 1918–98 275/3 oil crisis 1973–74 272/2 population 1800–1900 211/1 trade 1913 209 Australopithecines 16, 16/1 Austrasia 74–75, 74/2 Austria stria see also Austria-Hungary dictatorship 1934-39 231/4 First World War 220/2, 221 and France 1793-1815 166, 166/1, 167, 167/2, 167/3 167/2, 167/3 German annexation 1938 230/2, 231 German Confederation 1815–66 177 Great Depression 1929–33 228/2 Habsburg Empire 1490–1700 152, 152/1, 153, 153/3 Habsburg Empire 1700–1918 172, 174/1, 175/2, 175/3 Holy Roman Empire c.950–1360 90/1, 91/3 91/3 Ottoman Empire 1699-1739 178/2 Ottomati Empire 1699–1793 1782 Polish partition 1772–1795 151, 151/5 revolts 1618–80 156/1 Second World War 233/2 since 1945 233/3, 238/1, 238/2, 272/1 Thirty Years War 1618–48 159/2 urbanization 1500–1800 132/1, 132/2, 122/2, 122/2 132/3, 133/4 War of the Spanish Succession 1701-14 174/1174/1 Austria-Hungary 1867 177/4 creation 1867 175 First World War 216–217, 216/1, 216/2, 217, 217/3, 218–19, 218/1, 220–21, 220/1 industrialization 1867–1914 170/1, 171/3 trade 1913 209 Austrian Empire 1815 177/3 civil unrest 1820–49 172/2, 173, 173/3, 174–75, 175/4 Italian territories 1815–71 176, 176/1, 176/2 treaty settlements 1814-15 172/1 Austrian Netherlands see also Belgium 1700–1814 166/1, 174/1 Austrian Succession, War of the (1740–48) 174 automobiles (see cars) Auton 45/4, 75/3, 75/4 Auvergne 93/5 Auvergne 53/5 Auvergne, County of 92/1 Auxerre 74/2 Ava 65, 65/3, 196/1 Avars 67/1, 70, 74/2, 75, 76, 76/2, 77 Avellaneda, Argentina 227/1 Aversa 102/1 Avignon 1350–1500 105/2, 106, 107/4 1500–1770 *134/1*, *154/1* 1789–94 *166/1* 1789–94 166/1 Avignon Popes 106, 107/3 Aviz dynasty 106 Awadh, northeast India 144/1, 144/4, 145/3 Awami League 249 Axbridge 79/4 Axbridge 79/4 Axim, West Africa 137/2 Axima, Alpes Peoninae 54/1 Axis Powers 226, 232–33 Axum (Aksum) 23/3, 52/1 Axumite Kingdom 52/1, 82 Ayacucho 25/4 Ayacucho Battle of (1824) 190/2 Ayacucho, Battle of (1824) 190/2 Ayn Jalut, Battle of 88–89, 98–99 Ayodhya 47/3 Ayuthia 64, 65/3 Ayyubid Sultanate 88/3, 89, 95, 95/5, 98/1

Azaña y Díaz, Manuel 231 Azaña y Díaz, Manuel 231 Azangaro, Peru 35/3 Azerbayjan (Iran) 800–1092 69/2, 88/2 Azerbajjan 1500–1730 143/1, 179/1 1970s 236/2 1988–98 262, 262/1, 263, 263/2 Human Development Index 1994 279/2 religious conflict 1990–95 269/2 since 1945 260/1 Azeris 142/2, 143 Azores 130/1, 246/2 Azov. Sea 0149, 149/3, 158/1 Aztecs, North America 108/1, 108/2 Aztec Empire 1400–1500 110–11, 111/3, 111/4 1500–50 117, 120, 120/2, 120/3, 122, 122/1



Baalbek 94/2 Babar 196/1 Babar 196/1 Babur, Mughal emperor 144, 144/1 Babuyan Islands 196/1, 197/2 Babylon 37/1, 42, 42/1, 42/3 Babylonia 36, 37, 37/1, 38/1, 39, 39/4 Bactra 42/3, 47/4, 53/1, 104/1 see also Balkh Bactria 43/1, 53/1 Bacts 2/2 Bada 52/2 Badakshan 29/3 Baden 173/3, 177/4 Badr, Battle of (624) 68/1 Baetica 54/1 Baeza 102/1 Bagamoyo 204/1 Baghdad 630–1000 68/4, 69, 71/3, 78/2 1000–1400 88, 89, 98/1, 99, 101/4, 104/1 1990s 281/4 Bagherhat 280/2 Bahama Islands 130/1, 193/3, 247/3, 247/4 Bahawaipur 194/2 Bahia 122/2, 130/1 Bahmani Sultanate 89/4 Bahrain see also Dilmun 150 BC-AD 500 53 500-1500 69/1, 69/2 1880-1914 208/1 since 1945 246/2, 260/1, 277/3 since 1945 246/2, 260/1, 277 Bahrain Island 119/2 Bakongo 206/1 Bakongo 206/1 Baku 181/3, 222/1, 223/3, 263/2 Balakof 29/4 Balancan, Mesoamerica 84/2 Balasghun 98/1 Balboa 120, 120/1 Balearic Islands 500–1500 66/1, 92/2, 101/4 1500–1800 132/1, 132/2, 132/3, 133/4, 146/1 Bali 750–1500 62/1, 63/3 1792–1914 196/1, 197/2 Second World War 234/2 Balkan Wars (1912–13) 217/3 Balkh 69/1, 98/1 see also Bactra Ballynagilly, Ireland 20/1 Baltimore 185/3, 187/3, 208/1, 210/1 Baluchis 249/3 Baluchistan 195/3, 248/1 Bamako 204/1 Bambata 206/1 Bambata Cave 23/4 Bamberg 107/4, 134/1 Bambuk 81/3 Bamburg 154/1 Bampur 29/3 Ban Na Di 52/2 Banat 174/1, 175/2, 178/1, 178/2 Banawali 29/4 Banawali 29/4 Bandar Abbas 118/1 Bandaranaike, Sirimavo 249, 249 Bandiagara 204/1 Bandung 234/2, 251/3 Bangka 119/2, 197/2 Bangkok 139/2, 211/1, 251/3, 281/4 Bangladesh see also East Pakistan Commonwealth of Nations since 1945 247/4 creation 1972 249 democracy since 1972 268/1

flood danger 280/2 independence 1947 247/2 migration 1972 275/3 territorial disputes since 1947 249/3 Banjarmasin 65/3, 131/1, 196/1 Bannockburn, Battle of (1314) 93, 93/4 Banpo 18–19, 19/4 Bantam 118/1 Bantu 23/4 Baode 31/3 Baoding 31/3 Baotou 254/1 Baoton 2547 Bar, Holy Roman Empire 153/2 Bar-sur-Aube 92/1, 100/1, 101 Barawa 118/1 Barbados 125/2, 127/2, 193/3, 247/3 Barbar 29/3 Barbaricum 47/3, 47/4 Barbarikon 53/1 Barca 21/3 Barcelona 500–1500 101/4, 102/1, 105/2, 107/4 1500–1800 129/2, 132/3, 133/4, 134/1, 152/1, 156/1 1800–1900 172/2, 210/1 Barcelona, County of 92/1 Bardowick 74/2 Barents, William 116–17/1 Bari 67/1, 67/3, 101/4, 172/2 Barisal 280/2 Barletta 102/1, 103/2 Barnoul 223/3 Baroda 248/1 Baros 118/1, 119/2 Barranquilla, Colombia 227/1 Barth, Heinrich 204, 205/3 Barus 65/3, 196/1 Barygaza, northwest India 53/1 Basel 90/2, 107/4, 134/1, 155/2 Bashadar 51/4 Bashkirs 148/2 Basil I, Byzantine emperor 66, 67/1 Basil II, Byzantine emperor 66, 96 Basotho 204/1 Basques 74/1 Basra 69/1, 131/2 Basse-Yutz 21/4 Bassein 65/3 Bastar 195/3 Bastidas 120/1 Basutoland 206/1, 206/2 see also Lesotho Bat Cave, North America 25/2 Bataan Death March 234/2 Batan Grande, Peru 34/2, 35/3, 84/1 Batavia see also Jakarta 1500–1800 119/2, 131/1, 131/2 1880–1914 208/1 Second World War 234/2 Bath 79/4 Bathurst 208/1 Batjan Islands 118/1, 119/2 Baton Rouge 185/3 Batticaloa 118/1 Batu Elava 52/2 Batu Islands 197/2 Batumi 223/3 Baudin, Nicholas 202/1 Bauske 158/1 Bavaria 500-1500 70/2, 71/4, 74/2, 75, 90/1, 91/3 1500-1800 146/1, 152/1, 154/1, 156/1 1918-19 223/2 Bayana 144/2 Bayonne 102/1 Beakers 21/2 Bear Paw Mountain, Battle of (1877) 183/4 Bearn 155/3 Bearn, County of 92/2, 93/5 Beaumaris 93/4 Beauvais 92/1 Beccan, Mesoamerica 84/2 Bechuanaland 206/1, 210/1 see also Botswana Bedouin 206/1 Begho 81, 81/3 Behy Glenulra 21/3 Beidha 18/2 Beidha 18/2 Beijing (Peking) to AD 600 44/2 14th century 104/1 1644-1800 139 1800-1900 198/1, 211/1 20th century 225, 254/1, 255/2, 274, 281/4 281/4 Beijing, Battle of (1949) 225/2 Beikthano 52/2, 53/1 Beira 130/1, 208/1 Beirut 94/2

Beitang 198/1 Belarus 236/2, 238/2, 262/1, 263 see also Byelorussia Belém 208/1 Belfast, Northern Ireland 210/1, 232/1 Belfast, South Africa, Battle of (1900) 206/2 Belfort, Holy Land 94/2 Belgian Congo see also Congo, Democratic Republic of; Zaire 1700–1914 206/1, 208/1, 210/1 since 1945 257, 277/4 Belgica 500 BC-AD 400 54/1 Belgica II AD 200-900 74, 74/1 Ab 200-900 14, 74/1 Belgium see also Austrian Netherlands colonies 1880-1939 206/1, 208/1, 246/1 First World War 217, 218, 218/1, 219/2, 220/1, 220/2, 221/4 22071, 22072, 22174 France 1789–1815 166, 167/2 Great Depression 1929–33 228, 228/2 industrialization 1830–1914 170/1, 171/2, 171/3 insurrection 1830s 173 Second World War 232, 232/1, 233/2, 238/1 since 1945 233/3, 238/1, 238/2, 272/1, 278/1 Belgorod 158/1 Belgrade see also Singidunum to AD 600 45/4 1000-1500 102/1 1500–1500 102/1 1500–1750 158/1 20th century 232/1 Belgrade, Treaty of (1739) 178/2 Belisarius 66 Belisarius 00 Belize 1770–1800 130/1, 190/1 20th century 226/1, 246/2, 247/4, 275/3 Belkatchi 50/2 Bellinzona 147/3 Belo Horizonte, Brazil 227/1 Pelorin 20/2 Belonia 280/2 Belt Cave 18/1 Bemba 204/1 Benalcázar, Sebastián de 121, 121/4 Benares, northeast India see also Varanasi 144/1, 144/2 144/1, 144/2 Benediktbeuren 75/3 Benevento, Battle of (1266) 90/1 Benevento, Duchy of 74/2 Benfleet 79/4 Bengal 1211–1398 89/4 1500–1770 *119/3*, 1*31/1*, 1*44/4*, 1*45/3* 1750–1914 194, 194/1, 194/2, 195/3, 196 since 1914 *248/1*, 277/4 Benghazi 204/1 Benguela 204/1, 208/1 Benin 20th century 246/2, 247/4, 256/1, 256/2, 277/3 500–1500 80/1, 81, 81/3 1500–1800 130/1, 137, 137/2 Berar 194/1, 194/2, 248/1 Berber dynasties 88 Berbera 204/1 Berenice, Red Sea coast 52/1, 53 Berenike 30/1 Berezniki 223/3 Berg 154/1 Bergen 129/2 Bering Strait (Beringia) 24, 24/1 Berkyaruk 94 Berlin .... c.1360 91/3 1500–1800 133/4, 134/1 1800–1900 173/3, 210/1 20th century 223/2, 232/1, 242/1, 245/1, 264/1 Berlin, Battle of (1806) 167/2 Berlin Blockade (Airliff) 244, 245/1 Berlin Blockade (Airliff) 244, 245/1 Berlin, Conference (1884–85) 206, 209 Berlin, Congress of (1878) 175, 178 Berlin, Treaty of (1878) 178–79/1 Berlin, Treaty of (1921) 220/2 Berlin Wall 236, 245/1 Bern wan 250, 247/1 Bern 90/2, 155/2 Berry 92/1, 93/5 Berwick 93/4, 158/1 Besançon 75/4, 134/1, 166/1 Bessarabia 20th century 221, 222/1, 233/2 1683-1812 178/1, 180, 180/1 Betatakin 108/1 Bethlehem 44/1

Béziers 102/1 Béziers, County of 92/2 Béziers, Viscounty of 92/1 Bharhut 47/4 Bharnut 47/4 Bharukaceha 47/3 Bhatkal 118/1, 119/2, 130/1, 145/3 Bhimbetka 16/3, 18/1 Bhonsia's Lands 194/2 Bhutan 249/3, 268/1 Bhutto, Zulfikar Ali 249 Biafra 256/1, 257, 277/4 Bibracte 21/4 Bicocca, Battle of (1522) 158/1, 159 Bidar 145/3 Bien Hoa 250/2 Bigo 82, 83/2 Bigorre, County of 92/2 Bihać 267/3 Binar Bihar 1526–1765 144/1, 144/4, 145/3 1756–1914 194/1, 195/3 1930s 248/1 19308 248/1 Bijapur 145/3 Billiton 119/2, 196/1, 197/2 Bill of Rights (US) 268 Bilma 81/3, 204/1 Bintan Islands 118/1, 119/2 Bira 94/2 Birka 71/3, 78/2 Birmingham, England 210/1, 232/1 Birni 81/3 Bisa 204/1 Biserta 146/1 Bisho 257/3 Biskupin 21/3 Bismarck, Count Otto von 177, 217 Bismarck Archipelago 197/2 Bithynia 54, 55/1 Bitorri Cave 22/2 Black Death 104–5, 106, 107, 107/4 Black Hole of Calcutta 194 Black Russia 151/5 Black Sea crisis (1853-54) 178 Blackfoot people 183/4 Blackwater Draw, North America 24/1, 25/2 Blai 173/3. 175/4 Bia) 173/3, 173/4 Blanzée 74/2 Blenheim, Battle of (1704) 158/1, 174/1 Blitz (1940-41) 232 Bloemfontein 257/3 Bloemfontein, Battle of (1900) 206/2 Blois 75/4, 92/1, 93/5, 155/3 Bluefish Caves 24/1 Bluff 203/3 Bo 31/3 Bobangi 204/1 Bobbio 75/3 Bobo-Dioulasso 81/3 Bodh Gaya 44/2 Boeotia 41/3, 41/4 Boer Voortrekkers 204/1, 205 Boer War see South African (Boer) War Bogotá 122/2, 190/2, 227/1 Bohai 72/1, 73, 73/4 Bohai 72/1, 73, 73/4 Bohemia 400–1000 70, 70, 70/2, 71, 71/4 1000–1500 90/1, 91/3, 106, 107 1500–1700 146/1, 147, 152/1, 153, 153/3, 154/1, 155, 156/1 1700–1919 174/1, 175/2, 175/3 Bohemia-Moravia, Protectorate of 230/2 Bohemian War (1618-20, 1621-23) 159/2 Bohemond 94/1 Bohol, Philippine Islands 197/2 Bolama 204/1 Bolívar, Simón 190/2, 191, 191 Bolivia 1700-1914 190/2, 191/3, 192/1, 193, 210/1 1914–45 226/4, 227/1, 229/3 since 1945 258/1, 259/2, 259/3, 270/1 Bologna 500–900 74/2 1500–1800 128/1, 132/1, 132/2, 133/4, 134/1 1831-49 172/2, 173/3 Bolsheviks 222, 222/1, 223/2 Bombav 20th century 274, 281/4 1500-1770 118/1, 119/2, 119/3, 130/1, 145/3 1800–1914 208/1, 210/1 1930s 248/1 Bomboná, Battle of (1822) 190/2 Bonaire 193/3, 247/3 Bonampak, Mesoamerica 84/2 Bonaparte, Joseph 167, 190-91 Bonaparte, Napoleon see Napoleon Boomplaas 23/4 Bophuthatswana 257/3

Bordeaux to AD 600 45/4 500–1500 74/2, 102/1 centre of learning c.1770 134/1 French Revolution 1789–1793 166/1 industrial economy 1650-1750 129/2 population 1600-1914 132/2, 132/3, 1.3.3/4 Reformation 1526–1765 155/3 revolts 1618–80 156/1 trade c.1770 130/1 Borgholm, southern Sweden 158/1 Borgu 137/2 Borisov, Battle of (1812) 167/2 Bormio 147/3 Borneo meo 10,000 EC-AD 1000 26/1 to AD 500 19/4, 52/2 500-1500 63/3, 64/2, 65/3 1450-1800 116/2, 117/1, 119/2, 119/3, 131/1 1792–1914 196/1, 197/2, 208/1 Second World War 234/2, 235/3 Borno 136/1, 204/1, 205 Borobudur 62, 65 Borodino, Battle of (1812) 167/2 Borum Eshoj 21/3 Bosnia 1463-81 97/4 1405–61 7774 1500–1683 142/1, 146/1, 147 1683–1914 175, 175/2, 175/3, 178/1 since 1992 266/1, 267, 267/3 Bosnia-Herzegovina 20th century 217, 217/3, 264/1, 265, 267/3 Bosnia-Herzegovina, Federation of 265/3 Bosnia-Herzegovina, Serb Republic of 265/3 Bosnian Civil War 264/1, 265, 265/3, 266/1, 267.267/3.269/2 Bosnian Muslims 265, 265/3 Bosporos 67/3 Boston, USA 130/1, 187/3, 210/1 Boston, USA, Battle of (1776) 165/3 Boston Tea Party 164 Bostra 55/1, 94/2 Botshabelo 257/3 Botswana see also Bechuanaland Commonwealth of Nations since 1945 247/4 democracy since 1966 256/2, 268/1 education 1995 279/3 Human Development Index 1994 279/2 independence 1966 246/2, 256/1 migration 1960 275/3 Bouar 22/2 Bougainville 235/3 Boulogne 74/2 Bourbon, County of 92/1 Bourbon dynasty 123, 157, 190-91 Bourges 500–1500 75/3, 75/4, 102/1 1770–94 134/1, 166/1 Bourges, Viscounty of 92/1 Bourges, Battle of (1214) 90/1 Boxer Rebellion (1899–1900) 199 Boxgrove, England 17/2 Boyacá, Battle of (1819) 190/2 Boyle, Robert 135 Brabant 103/3 Bradford, England 210/1 Brahminical sites 52/2 Braila, Black Sea 158/1 Brandenburg c.950-1360 90/1 1500-1785 146/1, 152/1, 153/3, 154/1, 157, 157/3 1815-71 177/4 Brandenburg-Prussia 157/3 Brandywine Creek, Battle of (1777) 165/3 Brasov see Kronstadt Bratislava 264/1 see also Pressburg Braunsberg 91/3 Brazil 1830–1914 192–93, 192/1, 193 1914–45 226/3, 226/4, 227, 227/1, 229/3 car ownership and production 1990s 282/1 282/1 computer ownership 283/3 ethnic composition 1990s 259/3 European colonialism 1500–1780 121/4, 122–23, 122/2, 123/3, 130/1 independence 1770–1830 190/1, 191, 101/2 191/3 manufacturing 258 migration 1918–98 275/3 population 1870–1914 210/1 slavery 1500–1880 126–27, 126/1, 127/2 trade 1870–1914 208/1 trade since 1914 258/1, 273/3

Breda, Siege of (1625) 158/1 Breiddin 21/4 Breisach 159/2 Breisgau 153/2, 174/1 Breitenfeld, Battles of (1631, 1642) 151/2, 153/3, 158/1, 159/2 Bremen 500–1500 102/1, 105/2, 107/4 1500–1750 129/2, 154/1 1800-1700 12.82, 10.92 1815-71 177/4 20th century 223/2, 232/1 Brescia 103/2, 154/1, 172/2 Breslau see also Vratislavia; Wroclaw c.1360 91/3 c.1770 134/1 c.1770 1347 1800-1900 210/1 Brest 166/1, 20871, 232/1 Brest-Litovsk 181/3 Brest-Litovsk, Treaty of (1918) 219, 222 Bretons 200–900 57/4, 74/1 Bretton Woods Conference (see United Nations Monetary and Financial Conference) Brezhnev, Leonid 236 Bridgnorth 79/4 Brihuega, Battle of (1710) 174/1 Brindisi 67/3 Brisbane 202/1 Bristol c.1300 93/4, 102/1 1650–1800 129/2, 130/1, 133/4 1800–1900 210/1 Britain see Great Britain British Columbia 189, 189/3 British East Africa 206/1, 208/1, 210/1 British Guiana British Guiana see also Guyana 1500–1780 127/2 1700–1914 192, 192/1, 208/1, 210/1 British Honduras 192, 193/3, 208/1 British New Guinea 197/2 British North America Act (1867) 189 British North Borneo 197/2 British Somaliland 206/1, 208/1, 210/1 British Virgin Islands 247/3 British Virgin Islands 247/3 Brittany 74/2, 92/1, 93/5, 166/1 Brno see Brünn Broederstroom 23/4 Bröken Mammoth 24/1 Brömsebro, Treaty of (1645) 150–51 Bronze Age 20–21, 21/3, 36, 50/1 Bruges 75/4, 102, 106/1, 107/4 Brumath 74/2 Brunei 1200–1450 65/3 1200-1450 55/3 c.1770 131/1 1792-1914 196/1, 197/2, 208/1, 211/1 Second World War 1939-45 235/3 since 1945 247/4, 250/1, 251/3, 272/2, 279/2 Brünn 173/3 see also Brno 1450–1750 159/2 1848–49 175/4 Brunner, Thomas 202/1 Brunswick 91/3, 102/1, 106/1, 177/4 Brussels 1470–1800 103/3, 128/1, 132/3, 133/4 1800–1900 172/2, 210/1 Bryansk 158/1 Brzesc Kujawski 20/1 Bucharest Bucharest 20th century 232/1, 264/1 1800–1900 173/3, 175/4, 210/1 Bucharest, Treaty of (1812) 178–79/1 Bucharest, Treaty of (1915) 178–79/1 Bucharest, Treaty of (1915) 178–79/1 Bucharest, Paudo Buda see also Budapest 1200–1500 98/1, 98/2, 107/4 c.1770 *134/1* 1848–49 *173/3*, *175/4*, *210/1* Budapest see also Buda; Pest since 1914 223/2, 232/1, 264/1 Buddha (Siddhartha Gautama) 44 Buddhism to AD 600 44–45, 44/1, 44/2, 47, 47/4, 52/2, 53 500–1500 62–63, 62/1, 63/3, 73, 73/4, 86, 86 1917–98 269/2 20th century 248, 249 Buenos Aires 1500-1780 122/2, 130/1 1800–1914 208/1, 210/1 since 1914 227/1, 274 Buffalo, USA 187/3

Buganda 136/1, 204/1, 205, 206/1 Bugey 152/1, 153/2 Bugia 146/1 Buhen 30, 30/1, 37/2 Bukhara 600 BC-AD 500 47/4, 53/1 500-1500 69/1, 98/1, 99, 104/1 1514-1639 142/2 Bukharin, Nikolai 223 Bukovina 174/1, 175/2 Bukaria Bulgaria 500–1500 97/3, 97/4, 102/1 500-1500 97/3, 97/4, 1021 1500-1633 142/1, 146/1 1683-1914 171/3, 178/1 1945-89 236/1, 238/2, 244 First World War 216/2, 217, 217/3, 218, First World War 216/2, 217, 217, 217, 218, 218/1, 220/1, 220/2 Great Depression 1929–33 228/2, 229/3 revolutionary activity 1923 223/2 Second World War 232/1, 233/2 since 1989 264, 264/1, 265, 265/2 Bulgarian Empire 893-1016 66/2 Bulgars 500-1500 62/1, 66, 76-77, 77/3, 78/2 Bull Run, Battles of (1861, 1862) 184, 185/3 Buna 234/2, 235/3 Bundelkhand 194/1, 194/2, 195/3 Bundu 204/1 Bunker Hill, Battle of (1775) 165/3 Bunyoro 500-1500 82, 82/1 1840-98 204/1, 205, 206/1 Burdigala 54/1, 55/2 Burgos 102/1, 231/3 Burgos 102/1, 231/3 Burgos 102/1, 231/3 74/1 74/1 Burgundy 74, 74/2, 106/1 Burgundy, County of 90/1, 92/1 Burgundy, Duchy of 92/1, 93/5 Burgundy, Kingdom of 90/1, 92/1 Burhanpur 14/4/, 144/2, 145/3 Burke, Robert O'Hara 202/1 Burkina Faso 246/2, 256/1, 256/2, 278/1 Burma (Mvanmar) Burma (Myanmar) 750–1500 62/1, 63/3 1500–1790 118/1 China 1800–1911 199/2 democracy since 1914 268/1 deniotraty since 1914 2007 European colonialism 1600–1920 194, 195/3, 196, 197, 197/2 independence 1948 247/2, 250/1 infant mortality rate 1990–95 277/3 Second World War 234/1, 234/2, 235, 235/2 Second World War 234/1 235/3 trade 1870–1914 208/1 trade since 1920s 251/3 Burmae kingdoms 500–1500 64–65 Burton, Sir Richard Francis 205/3 Buru 119/2, 196/1, 197/2 Burundi 1500–1800 136/1 c.1840 204/1 20th century 246/2, 256/1, 256/2, 270/2, 278/1 Buryats 148/2 Burzahom 19/3 Bush Barrow 21/3 Bush, George W. 243 Buton Islands 119/2 Bütow 157/3 Butri 137/2 Buttington 79/4 Butua 130/1 Butung Islands 196/1, 197/2 Bützow 134/1 Buxar, Battle of (1764) 194/1 Buxid, battle 01 (1704) 13421 Buyids 69/3, 88, 88/1 Byblos 30, 30/1, 37/2, 37/3, 38, 38/3 Byelorussia 71/4 see also Belarus Bylany 20/1 By antine Empire 527-1025 66-67 1025-1453 96-97, 96/1, 97/3 Asian nomads 400-600 76, 76/1, 76/2 crusades 1095-1291 94/1, 94/2, 95, 95/3 and Islamic world 630-1400 68, 68/1, 60/2 es egg egg egg cost 69/3, 88, 88/1, 88/3, 89/5 religion 750-1450 62/1 Slavic states 700-1000 70, 71/3, 71/4 Byzantium see also Constantinople 527–1025 67/4 750-550 BC 40/2 c.1400 106/1



Caballo Muerto 34/1 Cabinda 208/1, 210/1, 256/1 Cabot, John 116/1, 117 Cabot, Stebastian 116/1, 117, 121, 121/4 Cabral, Pedro Alvarez 116–17/1 Cabral, Pédro Alvarez 116–17/1 Cacaxtla 85/3 Cádiz 500–1500 105/2, 107/4 1500–1800 *129/2*, *130/1*, *131/2*, *133/4* 1800–1914 *172/2*, *208/1* Caen 156/1, 166/1, 232/1 Caesar, Julius, Roman emperor 54 Caesarea, Anatolia 55/1, 67/3 Caesarea, Holy Land 45/4, 55/1, 67/1, 94/2 Caesarea, hory Land 4574, 5572 Caesarea, North Africa 54/1, 55/2 Cagliari, Sardinia 38/3, 134/1, 158/1 Cahokia 108, 109/3 Cahors 75/4, 134/1 Cahuachi, Peru 34, 34/2 Cai Ngai 250/2 Caicos Islands 193/3 Caillé, René 205/3 Cairo see also Al Fustat 500–1500 81/3, 83/2, 104/1 1500–1800 137 1990s 281/4 Cairo Geniza 100 Cajamarca, Peru 34/1, 35/3, 110/1, 121, 121/4 121/4 Cajamarquilla, Peru 35/3 Calabozo, Battle of (1818) 190/2 Calais 147/2, 155/3, 232/1 Calais, Siege of (1558) 158/1 Calakmul, Mesoamerica 33/4, 84/2 Calatafimi, Battle of (1860) 176/2 Calcutta 1500-1770 131/1, 131/2, 145/3 1800–1100 1011, 1012, 1400 1800–1900 194, 211/1 20th century 274, 280/2, 281/4 Cali, Colombia 227/1 Calicut 500–1500 83/2, 104/1 1500–1790 117/1, 118, 118/1, 139, 139/2, 145/3 California 182, 182/1, 184, 184/2, 193/2 Californian Trail 183/3 Calixtlahuaca 85/3 Callao 190/2 Callipolis 76/1 Caloocan 251/3 Calvin, John 155 Calvinism 154/1, 155 Camacha 67/3 Cambay, India 83/2, 104/1, 118/1 Cambodia see also Khmer Empire; Khmers 1200–1500 63/3, 65/3 1790–1914 196/1, 197/2 famine 1975–79 277/4 independence 1954 247/2, 250/1 trade since 1920s 251/3 United Nations operation 1991–93 266/1, 267 urban population 1990s 251/3 US intervention 1970–73 242/1 Vietnam War 250/2, 251 women in employment 1990s 270/2 Cambridge, England 79/3, 134/1, 135/2 Cambridge, England 79/3, 134/1, 135/2 Cambridge, Sking of Persia 42 Camden, Battle of (1780) 165/3 Camerino 134/1, 154/1 Cameron, Verney Lovett 205/3 Cameroon Cameroon see also Kamerun 246/2, 247/4, 256/1, 256/2, 277/3 Campa 47/3 Camulodunum 21/4 Can Hasan 19/3 Canada 800-1100 78/1 1763-1914 188-89 American War of Independence 1776-83 165 car ownership and production 1990s 282/1 Commonwealth of Nations since 1945 247/4 computer ownership 283/3 economy since 1945 272/1 European colonization 1600-1800 124–25, 125/3, 130/1 European colonization 1870–1914 208/1, 209 female suffrage 270/1

Great Depression 1929-33 228, 228/1, migration 1918-98 275/3 migration 1918-98 2753 population 1800-1914 210/7, 211 standard of living since 1945 278 Canary Islands 130/7, 204/7, 206/7, 246/2 Candha Rayada, Battle of (1818) 190/2 Candha, Crete 67/7, 67/3, 95/4, 158/1 Cannae, Battle of (216 BC) 54 Commones 118/1 Cannanore 118/1 Cano, Juan Sebastian del 116–17/1, 116/2 Canterbury 91/3 Canton see also Guangzhou 1762–1911 131/1, 196, 198 Canute see Cnut Canyon de Chelly 108/1 Canyon de Chelly 108/1 Canyon de Chelly 108/1 Cao Rong people 31/3 Cape Breton Island 188/1 Cape Coast Castle 137, 137/2 Cape Colony 204, 204/1, 206, 206/2, 210/1 Cape Dorset, North America 25/2 Cape of Good Hope 116, 118, 131/2 Cape Town 130/1, 137, 208/1, 257/3 Cape Verde Islands 130/1 CapeIta 22/2 Capeletti 22/2 Capeletti 22/2 Capet, Hugh 92 Capetian kings 92, 92/1, 93 Caporetto, Battle of (1917) 218/1, 219 Cappadocia 55/1 Capua 74/2 Carabobo, Battle of (1821) 190/2 Caracas 122/1, 122/2, 190/2, 227/1 Caracol, Mesoamerica 33/4, 84/2 Carales 54/1 Carcassonne 92/1, 92/2, 102/1 Carchemish 37/2 Cardal, Andes 34/1 Cardiff 93/4 Carelia 149, 150/1 Caribbean see also individual islands European colonization 1450–1780 116/1, 117, 120, 120/1, 122/1 European colonization 1600–1800 124–25, 125/2, 130–31 independence 1700–1830 190–91 post-independence 1830-1914 192-93, 193/3 since 1914 227/2, 247, 247/3 shice 1914 22/72, 247, 247/3 slavery 1500–1880 126, 126/1 Carinthia 70/2, 71/4, 74/2, 90/1 Carlat, Viscounty of 92/2, 92/3 Carlisle 9.3/4 Carlowitz, Treaty of (1699) 178, 178-79/1, 178/2Carmarthen 93/4 Carmona, Antonio de Fragoso 231/4 Carnatic 194/1, 194/2 Carniola 90/1 Carnuntum 45/4, 54/1 Carol II, King of Romania 231/4 Caroline Islands c.1770 131/1 1870–1914 197/2 20th century 201, 234/2, 235/3, 246/2 Carolingian Empire 71/3, 74–75, 78/2, 22 Carolingian Renaissance 75, 75/3 Carpi, Battle of (1701) 174/1 Carranza, Venustiano 226 Carrickfergus 93/4 Cars since 1945 282, 282/1 Cartagena, Colombia 122/1, 122/2 Cartagena, Spain 158/1 Carter, Jimmy 242 Carthage 1st millennium BC 23, 23/3 barbarian invasions AD 100-500 57/3 Islamic conquest 630-1000 68/1 Phoenicians 800-550 BC 38-39, 38/3, 40/2 religion to AD 600 45/4 Roman Empire 500 BC-AD 400 54, 54/1, 55/2 Cartier, Jacques 116/1, 117 Casa Grande, North America 108/1 Casas Grandes, North America 108, 108/1 Casper, North America 25/2 Caspia 42/1 Cassander 43 Cassander 43 Cassel 75/4, 135/2 Castel del Monte 90/1 Castelfidardo, Battle of (1860) 176/2 Castile 1100-1500 92/2, 101/4, 106, 106/1, 107/3 1500-1600 146, 146/1 crusades 1095-99 94/1 Habsburg Empire 1490–1700 152/1 religion 750–1450 62/1

urbanization c.1300 102/1 Castillon, Battle of (1453) 106/2 Castro, Fidel 259 Cat Island 193/3 Çatal Höyük 19/3 Catalonia 900-1300 92/1, 92/2, 92/3, 93 1500-1653 152/1, 153, 156, 156/1 Catania, Sicily 102/1, 133/4, 134/1, 158/1 Cateau-Cambrésis, Treaty of (1559) 147 Catherine de Medici 155 Catherine II (the Great), Empress of Russia 149 Catholic Church 62, 63/2, 106-7, 154-55, 269, 269/2, 269/3 Cavour, Camillo Benso, Conte di 176 Cawnpore 194/2 Cayenne 122/2, 130/1 Cayman Islands 247/3 Çayönü 18/2, 19/3 Ceausescu, Nicolae 264, 264/1 Cebu 251/3 Celts 21, 21/4 Cemenelum 54/1 Cempoala, New Spain 120/3 Central African Republic 246/2, 256/1, 256/2, 266/1, 277/3 Central America see Latin America Central Asia 6000 BC-AD 500 50-51, 52, 52-53/1 break-up of the Soviet Union since 1989 263 Russia 1795–1914 180, 180/1 Tang China 618–907 72/1 Central Indian Agency 248/1 Central Powers 218–19 Central Provinces, India 195/3, 248/1 Central Provinces, india 1933, 2 Central Soviet Area 224/1 Cephalonia 67/1 Ceram 119/2, 196/1, 197/2 Cerignola, Battle of (1503) 158/1 Cerne 23/3 Cernjachov Culture 56, 56/2 Cerro Baul, Peru 35/3 Cerro Blanco, Peru 34/1, 34/2 Cerro de las Mesas, Mesoamerica 32/2 Cerro El Plomo 110/1 Cerro Mejia, Peru 35/3 Cerro Sechin, Peru 34, 34/1 Cerro Vicus, Peru 34/2 Cerros, Mesoamerica 84/2 Cervera, northeast Spain 134/1 Cesena 103/2 Ceuta 158/1, 204, 204/1 Cevlon ylon see also Sri Lanka 500–1500 62/1, 83/2 European colonization 1500–1800 118, 118/1, 119/2, 131/1, 145/3 European colonization 1798–1914 194/1, 194/2, 208/1 since 1914 229/3, 249 since 1914 2293, 249 Zheng He voyages 1405–33 139/2 Chablais 147/3, 155/2 Chacabuco, Battle of (1817) 190/2 Chaca Canyon 108/1, 108/2 Chad 1880–39 206/1 since 1939 246/2, 256/1, 256/2, 270/2 Chaeronea, Battle of (338 BC) 43 Chagatai Horde 62/1 Chagatai Horae 62/1 Chaghatai Khanate 89, 89/5, 99, 99/3 Chagos Islands 247/2 Chakri monarchy 196, 196/1, 197 Chalcatzingo, Mesoamerica 32/1 Chalcedon 45/4 Chalchuapa, Mesoamerica 32/1 Chalcidice 41/4 Chalcis 40, 40/2 Chalcis 40, 40/2 Chaldican (Neo-Babylonian) Empire 39 Chaldiran, Battle of (1514) 142/2, 143, 143/1 Chalon-sur-Saône 75/4 Chalons 92/1 Cham 64/2 Champa 63/3, 64, 64/1, 64/2, 65, 65/3 Champagne 93/5, 100/1, 101 Chan Chan, Peru 84/1 Chancellor, Richard 116–17/1 Chancellor, Richard 116–17/1 Chancellorsville, Battle of (1863) 185/3 Chandernagore 145/3 Chandragupta Maurya, Indian emperor 43, 46 Chang'an, northern China to AD 600 44/2, 49/3, 53/1 618–907 72/1, 72/2, 73

Changehun 254/1, 255/2, 255/3 Changehun, Battle of (1948) 225/2 Changsha Changsha 1368-1644 138/1 1368–1644 138/1 1800–1911 199/2, 199/4 since 1914 254/1, 255/3 Changshu 139/2 Channel Islands 93/5 Chanquillo, Peru 34/1, 34/2 Chansen 53/1 Chaose 31/3 Chaose Battla of (p. 1050 pc Chaoge, Battle of (c.1050 BC) 31 Chapultepec 85/3 Chapultepec 85/3 Charlemagne 74/2, 75 Charles, Archduke of Austria 174 Charles, Archduke of Austria 174 Charles, I, King of England, Scotland and Ireland 156, 156 Charles II (the Bald) 74/2, 75 Charles IV, King of Luxembourg 90 Charles IV, King of Spain 167 Charles V, Holy Roman Emperor 147, 152–53, 153/2, 155 Charles V Iof Austria 174 152-53, 1532, 155 Charles VI of Austria 174 Charles VIII, King of France 158 Charles X, King of France 173 Charles X, King of Sweden 151 Charles XII, King of Sweden 149, 151 Charles VII, King of Sweden 149, 151 Charles All, King of Sweden 149, 151 Charles Albert, King of Piedmont-Sardinia 176 Charles Martel 75 Charles Martel 15 Charleston 185/3 Charolais 152/1, 153/2 Charsada 53/1 Chartists 173 Chartres 100/2 Chartres Towy of 93/5 Chartres, County of 93/5 Chassey 20/1 Château Thierry, Battle of (1918) 219/2 Chatham Islands 26/1, 27 Chattanooga, Battle of (1863) 185/3 Chaul 118/1 Chaula outputs 25 25/4, 21/1, 25 Chavin culture 25, 25/4, 34/1, 35 Chavin de Huantar 25, 25/4, 34, 34/1 Chechenia 180, 180/1, 263, 263/2 Cheles 75/3 Chelyabinsk, central Soviet Union 223/3, 237, 237/3 Chen-La 64, 64/1, 64/2, 65 Chengdu to AD 600 44/2 1800–1911 199/4 since 1945 254/1, 255/2, 255/3 since 1945 254/1, 255/2, 255/3 Chenziyai 19/4 Cheras 46/1, 46/2, 53/1 Cherkessia 180, 180/1 Chernigov 71/4, 149, 181/3, 222/1 Chernobyl disaster 237, 237/3, 280 Chernomyrdin, Viktor 263 Cherokee 124/1, 164 Cherso 230/1 Cherson Cherson see also Kherson 500–1100 67/1, 67/3, 71/3, 78/2 1928–39 223/3 Chertomlyk 51/4 Ches-tyi-yag 50/2 Chesowanja 16/1 Chester 79/4, 93/4 Chevdar, southeast Europe 20/1 Cheyenne 183/4 Chézy 79/3 Chiang Kai-shek 224–25, 234, 235 Chiao-Chih 64, 64/1, 65 Chiapa de Corzo, Mesoamerica 32/1 Chiavenna 155/2 Chiba 252/1 Chibda 25/1 Chibda culture 122/2 Chicago 187/3, 210/1, 281/4 Chicama 34/1 Chicden Itza 84, 84/2, 85, 85/3, 111/3 Chichen Itza 84, 14/2, 10/7 Chichimecs 111, 111/3, 122/1 Chickamauga, Battle of (1863) 185/3 Chiclayo 34/1 Chiengmai 64, 65/3 Chihuahua 122/1, 183/3 Chilea, South America 25/4 Childeric 74, 74/1 Chile 1914-45 226/3, 226/4, 227/1, 229/3 democracy since 1914 268 distribution of wealth since 1945 278 ethnic composition 1990s 259/3 exports 1990s 258/1 female suffrage 270/1 independence struggles 1770-1830 190/1, 190/2, 191/3 infant mortality rate 1990–95 277/3 manufacturing 1945–80 258

military government 1973-89 259 population 1800-1914 210/1 post independence 1830-1914 192/1, 193 slavery 1500–1880 127/2 Spanish colonization 1492–1550 121, 121/4 trade 1870-1914 208/1 US intervention since 1945 242/1, 245/1, 259/2 Chilecito, South America 110/1 Chilembwe 1915 206/1 Chimu culture 84, 84, 84/1 China ina to 10,000 BC 17/2 3000 BC-AD 220 30-31, 48-49 907-1600 86-87 1911-49 224-25, 224/1 since 1949 254-55 agriculture 12,000 BC-AD 500 18-19 Black Death 1347-52 104/1, 105 car ownership and production 1990s 282, 282/1 civil war 1945-49 225/2 282, 282/1 civil war 1945–49 225/2 Cold War 1947–91 244, 244/2 European colonialism 1500–1790 118, 118/1, 119, 119/2, 119/3, 131/1 European colonialism 1790–1914 196, 209 European exploration 1450-1600 116, 117/1 117/1 famine 1959–61 277/4 Great Depression 1929–33 229/3 and India since 1947 249, 249/3 infant mortality rate 1990–95 277/3 Japan 1867-1922 200/3, 201 Japan 1931-45 234, 234/1, 234/2, 235, 235/3 Japan 1995 253/3 Manchu Qing dynasty 1644–1911 139, 198–99 migration 1500–1914 211/2 migration 1500–1914 211/2 migration 1918–98 275/3 Ming period 1368–1644 138–39 Mongol Empire 1207–1370 98, 98/1, 99 nomad invasions 800 вC-Ab 100 51, 51/4 population 1800–1900 211/1 religion to Ab 600 44/2, 44/2, 45 religion 600–1500 62, 62/1, 63/3 Russia 1795–1914 180/1 Soutiet Unice, 10706 236/2 Russia 173-1914 100/ Soviet Union 1970s 236/2 Tang period 618-907 72-73 Tibet since 1950 269/2 trade 150 BC-AD 500 52, 53/1 trade 150 BC-AD 500 52, 53/1 trade 1980 273/3 Chinggis (Genghis) Khan 98-99, 98/1 Chinju-mok 87/3 Chinon 75/4 Chios 67/1, 97/3, 142/1 Chios 67/1, 97/3, 142/1 Chiopenham 79/3 Chiquitoy 35/3 Chiquitoy 35/3 Chiquitoy Viejo 110/1 Chisbury 79/4 Chisholm Trail 183/3 Chia 23/3 Chita 223/3 Chitor, Battle of (1568) 144/1 Chittagong 139/2 Chittagong 139/2 Choga Mami 19/3 Chola 64/2, 65 Cholas 46/1, 46/2, 53/1 Cholula 85/4, 120/3 Ch'ongju-mok 87/3 Chongyape 3//3 Chongyape 3// Chongqing 1800–1911 199/2, 199/4, 211/1 since 1945 254/1, 255/2, 255/3 Chongyang 3//3 Chongyang 3//3 Chochi 14/2/ Choshi 141/2 Chotanagpur 194/1, 194/2, 195/3 Chotuna, Peru 84/1 Christ see Jesus Christ Christchurch, New Zealand 202/1 Christianity ristianity see also individual denominations to Ab 600 44/1, 45, 45/4, 54, 55 600-1500 62, 62/1, 63, 63/2 Africa 1800-80 137, 205, 205/2 Africa 1880-1939 207 Black Death 1347-52 105 Puranting Densing 527, 1025 66, 66 Biological Dealer 1001-02 100 Byzantine Empire 527-1025 66-67 Carolingian dynasty 700-900 75, 75/3 crusades 1095-1291 94-95 Ethiopia 500-1880 82, 205 Holy Roman Empire 962–1356 91 India since 1920 248 Japan 1500-1790 118 Middle East since 1945 260/1 Muslim lands 13th century 89 religious conflict since 1917 269/2

Slavic states 700–1000 71 Christiansand, Norway 158/1 Christiansborg, Gold Coast 137/2 Christmas Island 247/2 Chu state 48/1 Chucuito 110/1 Chukehi 180/1 Chunar 144/1 Ch'ungju–mok 87/3 Chuquibamba, Peru 35/3 Chur 75/3 Churchill, Winston 8 243 Chuzhou 199/4 Çiftlik 18/2 Cilicia 42/1, 54, 55/1 Cilicia 42/1, 54, 55/1 Cilician Armenia 94/2, 95/3, 96/1, 96/2 Cilvituk 85/3 Cimernati 187/3, 210/1 CIS see Commonwealth of Independent Sector States Cishan 18–19, 19/4 Ciskei 257/3 Ciudad Rodrigo, Battle of (1706) 174/1 Cividale 74/2, 75/3 Civil Rights movement 240, 241/3 Cixian 31/3 Clapperton, Hugh 205/3 Clark, William 182, 183/3 Clark, William 182, 183/3 Claudiopolis 67/3 Claudius I 55 Clemenceau, Georges 220 Clement V, Pope 106 Cleveland 187/3, 210/1 Cleves 152/1, 154/1 Clive, Robert 194 Clovis I, King of Franks 74, 74/1 Clovis, North America 24/1 Cluj see Kolozsvar Cnut II 79 Co Loa, southern China 53/1 Coapexco, Mesoamerica 32/1 Coatlicamac 111/3 Coba 33/4, 84/2 Coblenz 76/1 Cochabamba, Peru 35/3 Cochin China 1790–1914 197/2 Cochin, southwest India 117/1, 118, 118/1, 119/2, 145/3 Cocos Islands 247/2 Coimbra, Portugal 134/1 Cojumatlan, Mexico 85/4 Cold Harbour, Battle of (1864) 185/3 Cold War 242–43, 244–45, 245/1, 247, 257, 267 Colenso, Battle of (1899) 206/2 Cologne to AD 600 45/4 to ab 600 45/4 500-1500 74/2, 75/3, 90/1, 91/3, 102/1, 107/4 1770-1800 133/4, 134/1 1800-1900 210/1 Colombia 1492–1780 121, *122/2*, 123, *127/2* 1700–1914 *190/2*, *192/1*, *193*, *193/3*, 210/1 210/1 1914-45 226/3, 226/4, 227/1, 229/3 since 1945 258, 258/1, 259/3, 275/3 Colombo, Ceylon 118/1, 119/2, 145/3, 208/1 Colone a 67/1, 67/3 Colonai Agrippina 54/1, 55/2 Colorado 182, 182/1, 154/2 Coloumbia, South Carolina 185/3 Columbus, Christopher 116/1, 117, 120, 120/1 120/1Columbus, Ohio 187/3 Comalcalco, Mesoamerica 33/4, 84/2 COMECON see Council for Mutual Economic COMINTERN see Communist International Comminges, County of 92/2 Comminges, County of 92/2 Comminges, County of 92/2 Commonwealth of Independent States (CIS) 262/1 261 262/1, 263 Commonwealth of Nations 247, 247/3, 247/4 Communist International (COMINTERN) 224 Como 103/2 Comoros (Comoro Islands) 83/2, 206/1, 246/2, 256/1 Compiègne 74/2 Compromise of 1850 184 Computers 283, 283/3 Concepción, Chile, Battle of (1817) 190/2 Conchopatra, Peru 35/3 Condé 79/3

Confederate States of America 184–85, 184/2, 185/3 Confederation of the Rhine 177 Confucianism to AD 600 44/1, 45 600–1644 62, 62/1, 63/3, 86, 138 1790–1914 197 1917-98 269/2 Confucius (Kung Fu Tzu) 45, 49 Congo democracy since 1960 256/2 education 1995 279/3 independence 1960 246/2, 256/1 infant mortality rate 1990–95 277/3 United Nations operation 1960–64 266/1, 267 Congo, Democratic Republic of Congo, Democratic Republic of see also Belgian Congo; Zaire democracy since 1960 256/2 Gross National Product 1995 278/1 Human Development Index 1994 279/2 independence 1960 256/1, 257 infant mortality rate 1990–95 277/3 migration 1918–98 275/3 Connecticut 182/1 Constance 75/3 Constance 75/3 Constance, Council of (1414-18) 106 Constantia 67/3 Constantine, Roman emperor 45/4, 55, 66 Constantinople see also Byzantium to AD 600 45/4, 52/1 1800–1900 210/1 Asian nomads 400-955 76/1, 76/2, 77, 77/4 Black Death 1347-52 105, 105/2 Byzantine Empire 527-1025 66, 67, 67/1, 67/3, 67/4 crusades 1095–1291 94/1, 95, 96, 96/2 Genoese colony 1100–1300 101/4 Islamic conquests 630–1451 68, 68/1, 97, population 1000-1500 102, 102/1 revolts 1618-80 156/1 Slavic trade 700-1000 71/3 trade routes 14th century 104/1 Viking traders 800–1100 78/2 Constantinople, Latin Empire of 95, 95/5, 96, 96/2 Constantinople, Treaty of (1739) 178/2 Constitutional Act (1791) 188 Conwy 93/4 Cook Islands 246/2, 247/4 Cook, James 202, 202/1 Coorg 194/1, 194/2 Copan, Mesoamerica 32/1, 33/4, 84/2 Copenhagen 1650–1800 129/2, 132/3, 133/4, 134/1 1800–1900 210/1 1990s 281/4 19908-281/4 Copernicus, Nicolaus 134 Coral Sea, Battle of the (1942) 234/2 Corbie 75/3 Corbie 75/3 Coreyra 40/2 Corded Ware 21/2 Cordilleran ice sheet 24/1 Córdoba, Argentina 227/1 Córdoba (Corduba), Spain 45/4, 54/1, 55/2, 102, 102/1, 107/4, 133/4 Corinth Corinth see also Kórinthos 40, 40/2, 45/4, 67/1 Corinthus 54/1, 55/2 Cork 133/4 Coro, South America 121/4 Coromandel Coast 118/1 Coronado, Francisco Vásquez de 120/2, 121 Corregidor 234/2 Corsica to AD 500 38/3, 54, 54/1, 55/2, 55/3 500–1500 101, 101/4, 105/2 1500–1800 133/4, 146/1, 147/3, 152/1, 154/1 1815 176/1 Isl5 1/0/1 since 1914 220/1, 232/1, 233/2 Cortaillod, western Europe 20/1 Cortenuova, Battle of (1237) 90/1 Cortés, Hernán 116/1, 117, 120, 120/2, 120/3, 121 Cortona 103/2 Corvey 74/2, 75/3 Cossacks 20th century 222/1 1462–1795 148, 148/1, 149/3, 156, 156/1, 159/2 Costa Rica 1830–1910 *193/3* 1914-45 *226/4*, *227/1*, *227/2*, *229/3* 

1990s 258/1, 259/3, 274/1, 279/2

Cotyaeum 67/3 Coucy, County of 92/1 Council for Mutual Economic Assistance (COMECON) 236, 236/1, 238/2 Counter-Reformation 154–55 Courland 146/1, 150, 150/1, 151/4, 151/5, 154/1Courtrai 79/3 Coventra 17/3 Coventry 102/1, 232/1 Covilhão, Péro de 116–17/1 Cowpens, Battle of (1781) 165/3 Coxcatlan Cave, Mesoamerica 24/3 Cozumel Island 85/3 Cravant, Battle of (1423) 106/2 Crécy, Battle of (1346) 106/2 Crema 103/2 Cremona 103/2 Creole 190 Стете 2000-800 вс 36, 36/1, 37/3, 38/3 1350-1500 106/1 1500~1600 146/1 Black Death 1347-52 *105/2* Byzantine Empire 527-1360 67/1, 67/3, 97/3 crusades 1095-1291 95/4, 95/5 Citisades 107,1271 94, 733 First World War 216/2, 217/3 Ottoman Empire 1500–1923 142/1, 178/1 Roman Empire 500 BC-AD 400 54–55/1, 55/2.55/3 Second World War 232/1, 233/2 trade 950–1300 101/4 Criccieth 93/4 Cricklade 79/4 Crimea 1347-52 104/1 1462–1795 149/3 since 1991 262/1, 263 Crimea, Khanate of 1307–1683 97/4, 143/1, 146/1 1683-1783 179/1 Crimean War (1853–56) 178 Croatia 1000-1500 71/4, 96/1 1500–1700 142/1, 146/1, 147, 153/3 1683–1914 175/2, 178/1 Second World War 233/2 since 1989 264/1, 265, 265/3, 266/1, 267/3 Croats 175/3, 265/3, 267/3 Croesus, King of Lydia 42 Cromwell, Oliver 156, 156 Croquants 156, 156/1 Crow 183/4 Crusader States 88/3, 89/5, 94-95, 101, 101/4 Crusades 62, 94-95, 96 Ctesiphon 52/1, 69/1 Cuba 1830–1914 192, *193*, *193/3* 1914–45 *226/3*, *226/4*, *227/2*, *229/3* Cuban Missile Crisis 1962 244, *245/1*, *245/3* democracy since 1914 268/1 education 1995 279/3 exports 1990s 258/1 migration 1918–98 275/3 Ingaton 1910-90 2733 slavery 1500-1880 127, 127/2 Spanish colonization 1492-1780 120, 120/1, 120/2, 122/1, 123, 125/2, 130/1 Spanish colonization 1770-1830 190/1, 191/3 urban population 1920–50 227/1 US intervention since 1945 242/1, 243, 259/2 Cuban Missile Crisis (1962) 236, 244, 245/1, 245/3 Cúeuta 190/2 Culhuaean 85/3 Culiaean 122/1 Culpeper, USA 185/3 Cultural Revolution (1966–72) 254 Cumae 40/2 Cumans 88/1, 88/3 Cupisnique 25/4, 34/1 Curacao 1492–1770 *120/1*, 125, *125/2*, *130/1* 1830–1910 *193/3* 1945–98 247/3 Cuttack 139/2, 144/1, 144/2, 145/3 Cuzco, Peru 1400–1540 110, 110/1, 110/2 1492–1780 121, 121/4, 122/2 Cvme 42/1 Cypriot Civil War (1964- ) 266, 267, 267/2 Cyprus 2686-600 BC 30/1, 36/1, 37/3, 38/3 1500–1600 146/1 1914–1945 219/1, 221/3, 232/1, 233/2

Achaemenid Empire 600–400 BC 42–43, 42/1, 42/3 Black Death 1347–52 105/2 Byzantine Empire 527–1025 67/1, 67/3 Crusader States 1100–1350 89/5, 101, 101/4 erusades 1095–1291 94/2, 95/4, 95/5 Holy Roman Empire 500 BC–AD 400 55/1, 55/2, 55/3 Ottoman Empire 1500–1683 142/1 since 1945 246/2, 247/4, 260/1, 266/1, 267, 267/2, 273/3 Cyrenaica 500 BC–AD 400 54–55/1, 55/3 1500–1683 142/1 1683–1912 178/1 Second World War 232/1 Cyrene 23/3, 40/2, 45/4, 54/1 Cyrel 71 Cyrene 23/3, 40/2, 45/4, 54/1 Cyrel 52/6, 228/2 Czech Republic 264/1, 265, 265/2 Czech Republic 264/1, 265, 265/2 Czech Republic 264/1, 265, 238/2, 244, 245/1, 264 since 1989 264, 264/1, 265 Czechs 800–1000 70/2 1900 175/3

## D

Da Nang 131/1, 197/2, 250/2 Dabarkot 29/4 Dabhol 83/2 Datio 53/2 Data 144/1, 144/2, 145/3, 211/1 Datia 54–55/1, 55 Datians 21/4 Datu 98/1 Dadu 90/1 Dagestan 143/1, 179/1, 179/3, 263/2 Dagu 138/1, 198/1 Dahae 51/4, 53/1 Dahomey 136/1, 137, 137/2, 204/1, 206/1 Dahomey 137/2 Dahushan 225/2 Dai Viet 64, 64/2, 65/3 Dailam 88/2 Daima 22/2, 23/3 Dainzu, Mesoamerica 32/2 Daiyuan 31/3 Dakhla Oasis 81/3, 83/2 Dakota 184/2 Dali 224/1 Dali, Battle of (751) 72/1, 73 Dali state 87/2 Dalian 199/2, 254/1, 255/2, 255/3 Dalmatia 54/1, 142/1, 174/1 Daman 118/1, 119/2, 145/3, 249/3 Damar 196/1 Damaseus nascus to AD 600 37/2, 42/3, 45/4 1095–1500 94, 94/2, 95/3, 98/1, 101/4, 104/1 Damietta 94/2, 95/3, 95/5 Dampier, William 202/1 Dandankan, Battle of (1040) 88, 88/1 Dandong 199/2 Danebury 21/4 Danelaw 79 Dang people 31/3 Danger Cave, North America 25/2 Danish Antilles 127/2 Danishmendids 94/1 Danzig see also Gdansk 1350-1500 91/3, 107/4 1450-1750 128/1, 129/2, 132/2, 132/3, 133/4, 158/1 since 1914 220, 220/2 Daoism 44/1, 45, 62–63, 62/1, 63/3 Darabakh 179/3 Darband 78/2 Dardanelles, Battle of (1915) 218/1 Darfur 136/1, 204/1 Darien, Colombia 120 Darion, northwest Europe 20/1 Darius I, King of Persia 40–41, 42–43, Darius I, King of Persia 40-4 42-43/1 Darius III, King of Persia 43 Dartmoor Reaves 21/3 Darwin, Australia 208/1 Dasapura 47/3 Davkhe 50/2 Dashly 50/1 Datong 199/4 Dauphiné 90/1, 93/5 Davao 234/2, 251/3 David, King of Israel 45 45/3 Davis, John 116/1, 117

Dawenkou 19/4 Daxi 19/4 Davbul 83/2, 104/1 Dayton Peace Accord see Bosnian Civil War Davue 86/1 Dazu 44/2 De Gaulle, Charles 239 De Haugen, southern Africa 22/1 Debrecen 173/3, 175/4 Decembrist Revolution 1825 172/2 Declaration of Independence (US) 164, 165 Delagoa Bay 204/1 Delaware 182/1, 185/3 Delaware Native Americans 183/4 Delft 10.3/3 Delhi 14th century 104/1 1526–1765 144, 144/1, 144/2, 145/3 1800–1900 194/2, 210/1 1990s 281/4 Delhi (region) 1526-1765 144/4, 145/3 Delhi, Battle of (1398) 89/4 Delhi, Sultanate of 62/1, 89/4, 89/5 Delian League 41, 41/4 Delos 41/3 Democracy Africa since 1939 256/2 Eastern Europe since 1989 264-65, 264/1 since 1914 268, 268/1 women 270–71, 270/1 world 1914 160/1 Democratic Party (USA) 240, 241 Denain, Battle of (1712) 174/1 Deng Xiaoping 255 Denham, Dixon 205/3 Denikin, Anton Ivanovich 222/1 Denmark nmark 800–1100 62/1, 78/2, 79, 79/5 1350–1500 106, 106/1, 107/3 1800–1914 171/3, 172/1, 177/3 colonies 1500–1800 119/2, 125/2, 130/1, 137/2, 145, 145/3 colonies 1830–1945 *191/3*, *193/3*, *208/1*, *227/2* 227/2 First World War 218/1, 220/2 Great Depression 1929–33 228, 228/2 industrial economy 1650–1750 129/2 industrialization 1830–1914 171/3 Reformation 1526–1765 154/1 Second World War 232, 232/1, 233/2, 233/3 since 1945 238/1, 238/2, 246/1, 272/1, 278/1 Sweden 1500–1600 150–51, 150/1 Thirty Years War 1618–48 159/2 urbanization 1800 133/4 Denver 187/3 Denyen 37/3 Derbent 69/1 Derejvka 50/2 Dessau, Battle of (1628) 159/2 Detroit 187/3, 210/1, 281/4 Deventer 75/4 Dezhou 138/1 Dhanakataka 47/3 Di (Gui) people 31/3 Dia 81/3 Dias, Bartholomew 116, *116–17/1* Die, France *155/3* Die, Fraude 155/5 Dieffenbach, Ernst 202/1 Diem, Ngo Dinh 251 Dien Bien Phu, Battle of (1954) 250 Diest 103/3 Diet of Worms 152 Dijon 102/1, 107/4, 134/1, 158/1, 166/1 Dili 119/2 Dilligen 134/1 Dilmun 28, 29/3 see also Bahrein Dimini, southeast Europe 20/1 Dinghai 198/1 Diocletian 55, 55/2 Dipanagara, Prince 197 Directory (French Republic) 166 Diu 1500-1770 118/1, 119/2, 119/3, 130/1, 145/3 since 1945 249/3 Dixcove 137/2 Djailoło 119/2 Djambi 119/2, 196/1 Djazira 69/2 Djeitun 19/3, 50, 50/1

Dnestr Republic 262/1, 263 Dobruja 97/4, 178/1 Dodecanese 178/1, 230/1 Dodge City 183/3 Dogger Bank, Battle of (1915) 218/1 Dole 134/1 Dolgans 180/1 Dolgans 67/1 Doliche 67/1 Dollfuss, Engelbert 231/4 Dolni Vestonice 16/3 Domburg 75/4 Dominica 125/2, 193/3, 247/3 Dominican Republic see also Santo Domingo 1830–1910 193/3 1914–45 226/3, 226/4, 227/1, 227/2, 229/3, 269/2 since 1945 242/1, 245/1, 258/1, 259/2, 266/1 200/1 Dömitz, Battle of (1645) 159/2 Donatism 45/4 Donauwörth, Battle of (1632) *159/2* Dong Son *52/2* Dongyi people 31/3 Dor 37/3 Dordrecht 91/3, 103/3 Dorestad 75/4, 78, 78/2 Doris 41/3 Dorpat 91/3, 107/4, 150/1 Dorpat 91/3, 10/74, 130/1 Dortmund 91/3 Dos Palmos 34/2 Dos Pilas, Mesoamerica 84/2 Douai 103/3 Double Entente (1894) 217 Douzy 74/2 Dover 93/4 Drahem 157/3 Drake, Francis 116-17/1, 116/2, 117 Drangiana 43/1 Dred Scott Decision (1857) 184, 184/2 Drenthe 153/2 Drepane 38/3 Dresden 170, *173/3*, *210/1*, *232/1* Dresden, Battle of (1813) *167/2* Dreux 92/1 Dry Creek 24/1 Dubcek, Alexander 236 Dublin 500–1500 78, 78/2, 93/4, 102/1 1700–1800 132/3, 133/4, 134/1 1800-1900 210/1 Duchang 31/3 Dudley Castle 135/2 Dull Knife, Battle of (1876) 183/4 Dunedin, New Zealand 202/1 Dunhuang 44/2, 53/1, 104/1 Dura Europos 45/4, 52/1 Durban 257/3 Duren 74/2 Durham Station, Battle of (1865) 185/3 Durocortorum 54/1 Durres 102/1 Dutch Brazil 130/1 Dutch East India Company 118, 130, 196 **Dutch East Indies** see also Indonesia 1800–1914 208/1, 211/1 since 1920 229/3, 250 since 1920 229/3, 250 Dutch Guiana see also Surinam 1500–1880 122/2, 125, 127/2 1700–1914 192/1, 208/1, 210/1 Dutch New Guinea 197/2 Dutch Republic see Netherlands Dutch West India Company 130 Dvaravati 52/2, 64, 64/1 Dyrrachion (Dyrrachium) 94/1 Dyrrachium (Dwrachium) 94/1 Dyrrachium (Dyrrachion) 67/1, 67/3 Dzerzhinsk 223/3 Dzibilchaltun, Mesoamerica 33/4, 111/3 Dzungaria 72/1 D

Early Khartoum 22/1 Earth Summit 280 East Anglia 79, 79/3 East Asia 907-1600 86-87 Japan 1995 253/3 Tang period 618-907 72-73, 72/1 East Florida 182/1 East Frisia 157/3 East Frisia 157/3 East Germany 236/1, 238/2, 244, 264, 264/1 East India Company see English East India Company; Dutch East India Company

East Indies 116/2, 117/1 see also Dutch East Indies East London 257/3 East Pakistan 248/2, 249 see also Bangladesh East Pomerania 157/3 East Prussia 157/3, 177/4, 220/2, 230/2 East Rand 257/3 East Timor 211/1 East Turkestan 139/3 Easter Island 26/1, 26/3, 27 Eastern Europe 1945-89 236-37 economic development 1990–97 265/2 since 1989 264–65 Eastern Orthodox Church see Orthodox Christianity Eastern Scyths 51/4, 53/1 EC see European Community Ecbatana 42/3 Echternach 75/3 Ecija 102/1 Economic Recovery Plan (ERP) 239 ECSC see European Coal and Steel Community Ecuador 1492-1780 121, 122/2, 123, 127/2 1820–1914 191/3, 192/1, 193, 210/1 1914–45 226/3, 226/4, 227/1, 229/3 since 1945 258/1. 259/3. 272/2 Edessa 45/4, 68/1, 94, 94/1, 94/2, 95 Edinburgh c. 1300 93/4 1618–1800 132/3, 133/4, 134/1, 156/1 Edington 79, 79/3 Edington 79, 79/3 Edirne 97, 97/4 see also Adrianople Edmonton 188/2, 189/3 Eda Edo see also Tokvo 1600–1867 141/2, 141/3 Edzna, Mesoamerica 84/2 EEC see European Economic Community EFTA see European Free Trade Area Egtved 21/3 Egypt ypt see also Aegyptus 2686–2181 вс 30, 30/1 2000–1000 вс 36, 36/1, 37, 37/2, 37/3 600–30 вс 23, 42, 42/1, 43, 43/4 1500–1800 136/1, 146/1 Assyrian Empire 150–550 вс 39, 39/4 British Empire 1800–80 205, 206/1, 208/1 208/1 erusades 1095-1291 94, 95/5 crusades 1095–1291 94, 95/5 democracy since 1939 256/2 European trade 1100–1300 101/4 First World War 218–19/1, 221, 221/3 Great Depression 1929–33 229/3 independence 1922 256/1 Islamic conquests 634–644 68, 68/1 Islamic conquests 1000–1400 88, 88/1, 80 Judaism 1500 BC-AD 600 45 Judaism 1500 BC-AD 600 45 Napoleon Bonaparte 166, 178 Ottoman Empire 1500-1882 142/1, 178/1, 204/1 population 1700-1900 210/1 religions 750-1450 62/1 Roman Empire 500 BC-AD 400 54, 55/1 Second World War 232, 232/1, 233 sirgen 245 240, 61 260/1, 26(1) 266/1 since 1945 260-61, 2607, 2617, 265 since 1945 260-61, 2607, 261/3, 266/1, 275/3, 277/3, 279/2 trade 150 BC-AD 500 52/1, 53 trade 500-1500 83/2 Eichstadt 75/3 Eire (Republic of Ireland) see also Ireland; Irish Free State Second World War 232/1, 233/2 Eirík the Red 78 Eiríksson, Leif 78, 78/1 Eiríksson, Thorvald 78, 78/1 Ekaterinoslav 181/3 Ekehu 202/1 Ekron 45/3 El Alamein 232/1 El Argar 21/3 El Fasher 204/1 El Hamel 22/1 El Hasa 179/1 El Kril 22/2 El Peru, Mesoamerica 33/4, 84/2 El Purgatorio, Peru 35/3, 84/1 El Salvador 1914–45 226/1, 226/3, 226/4, 229/3 since 1945 242/1, 243, 258/1, 259/2, 259/3, 266/1 El Tajin, Mesoamerica 32/2 Elam 4000-1000 вс 28, 28/1, 29/3, 36, 36/1,

Eland's Bay 23/4 Elba 147/3 Elbe Slavs 71, 71/4 Elbing 700–1500 70, 71/3, 78/2, 91/3, 107/4 1500–1700 150/1 Eleanor of Aquitaine 93 Ele Bor 22/2 Elephantine 30/1 Eleuthera Island 193/3 Eleven Years' Truce (1609–21) 128 Elichpur 145/3 Elis 41/3 Elizabeth, New Jersey 187/3 Elizavetovskaya 51/4 Elmina 81, *81/3*, 137, *137/2* Elsinore, Denmark see also Helingor 158/1 Elsloo 20/1, 79/3 Emancipation Proclamation (1863) 184 Emden 154/1 Emei Shan 44/2 Emerita Augusta 54/1 Emila 147/3 Emishi and Ezo 72/1 Emporiae 40/2 Enghien 103/3 England 900-1300 93, 93/4 1350–1500 106, 106/2, 107, 107/3 1350–1500 146, 146/1 civil war 1642–48 156/1 colonial empire 1600–1800 118–19, 119/2, 130, 130–31/1, 131, 137 economy 1620–1790 128–29, 128, 128/1, 129 129/2 exploration 1450-1600 116-17/1, 116/2, 117 Habsburg Empire 1556–1618 152/1 Industrial Revolution 1750–1850 168, Industrial Revolution 1750–1850 168 168/1, 169 Reformation 1526–1765 154/1 religion 750–1450 62/1 Thirty Years War 1618–48 159/2 trade 950–1300 100 urbanization 1300–1800 102/1, 132, 132/1, 132/2, 132/3, 133/4 Vikings 800–1100 78, 78/2, 79, 79/3, 79/4 93 79/4, 93 English Civil War 156, 158 English East India Company 130, 194, 196, 198-99 English Navigation Acts 131 Eniwetok 235/3 Enver Pasha 179 Ensérune 21/4 Entremon 21/4 Ephremon 21/4 Ephesus 42/1, 45/4, 55/1, 67/1, 67/3 Epidamnus 40/2 Epirus 41/4 Eprins, Despotate of 96, 96/2 EPU see European Payments Union Equatorial Guinea 246/2, 256/1 Erasmus 103 Erblande 153/3 Erolande 155/5 Erdine 102/1 Eretria 40–41, 40/2, 41/3 Erfurt 102/1, 107/4, 134/1 Erie Canal 187 Erittea 1700–1914 206/1, 208/1, 210/1 since 1914 230/1, 246/2, 256/1, 256/2, 260/1 200/1 Erlangen 134/1 Ertena 97/4, 143/1 Erythrae 42/1 Estahan 143 Esh Shaheinab 22/2 Eshnunna 29/3 Essen 232/1 Este lands 147/3 Estonia 1462-1795 146/1, 148, 149, 150, 150/1, 151 1914-45 220/2, 221, 222/1, 228/2, 229/3, 231/4, 232/1 since 1945 233/3, 236/1, 236/2, 238/2, 262/1,270/2 Ethiopia to AD 600 16/1, 23, 44/1 750–1500 62/1, 82, 82/1 1500–1880 136/1, 205 democracy since 1939 256/2 drought 1984–85 277/4 education 1995 279/3 Gross National Product 1995 278/1 Italian acquisition 1936 230/1, 231 migration 1918–98 275/3 since 1945 260/1

900-30 вс 38/1, 39/4, 42-43/1

Dmanisi 17/2

Djibouti 246/2, 256/1, 256/2, 268/1 Djoser, Pharoah 30

Dnepropetrovsk 222/1, 223/3

since 1920 234/1, 250-51

Etowah 109/3 Etruria 37/3 Etruscans 21/4, 54 Etzatlan, Mexico 85/4 EU see European Union Eudaemon Arabia 52/1 Europe to 10,000 BC 17, *17/2* 8000–200 BC 20–21, *20/1*, *21/3*, *21/4* 1350-1500 106-7 1500-1600 146-47 1815–71 *176/1* 1870–1914 216–17 1870-1914 216-17 1918-1939 220-21, 230-31 since 1945 238-39 Black Death 1347-52 104-5 Christianity 600-1500 62/1, 63/2 colonial empires 1600-1800 112/1, 118-19, 130-31, 145, 145/3 colonial empires 1800-1939 204, 206-7, 208 colonial empires since 1945 246-47 computer ownership 283/3 conflicts 1770–1913 162/2 economy 950-1500 100-1, 100/1, 101/4, 107/4 economy since 1945 272-73 employment 1950-91 239/3 facism 230–31 First World War 218–19 foreign investment in 1914 209/2 French Revolution 1789-94 166, 166/1 GDP 1830–1910 171 Great Depression 1929–33 228/2 industrialization 1830–1914 170–71 migration 1500–1914 187, *187*, 189, ž11/2 Napoleon Bonaparte 1796-1815 166-67, 166–67/2 population 1620–1790 128 population 1700–1900 210/1 rebellions 1600–1785 156–57 Reformation 1526–1765 154–55 Russian expansion 1462-1795 148 science and technology 1500–1700 134–35 unrest 1815–49 172–73 urbanization 1000–1500 102–3 urbanization 1500–1800 132–33 warfare 1450–1750 158–59 world exploration 1450–1600 116–17 European Coal and Steel Community (ECSC) 238/2, 239, European Community (EC) 238/2, 239 European Economic Community (EEC) 238/2, 239, 273 European Free Trade Area (EFTA) 238/2, 220 European Payments Union (EPU) 239 European Recovery Programme (ERP) 272 European Union (EU) 238/2, 239, 265, 265/2, 273 Eusperides 40/2 Evenks 180/1 Everlasting League (1353) 90/2 Evolution human 16–17, 16 Evora 102/1, 134/1 Exeter 79/4 Eyre, Edward John 202/1

Failaka 29/3 Falkland Islands 130/1, 192/1, 246/2, 247, 247/2, 247/4 Fang people 31/3 Farfa 74/2, 75/3 Farfan, Peru 84/1 Faroe Islands 78, 78/1 Fars 500-1500 69/2, 88/2 1500-1683 142/2 Fascism 230–31 Fatimids 69/3, 88, 88/1, 89, 94, 94/1,94/2 Federmann, Nikolaus 121/4 Feixi 31/3 Fell's Cave, South America 16/3, 24/1 Fengbitou 19/4 Ferdinand, King of Aragon 146 Ferdinand I, Holy Roman Emperor 147, 152, 153 Ferdinand II, Holy Roman Emperor 153 Ferdinand V (Castile/León) 146 Ferdinand VII, King of Spain 172 Ferghana 53/1, 72, 72/1 Fernando Póo, West Africa 130/1, 204/1, 206/1 Ferrara 102, 103/2, 134/1, 147/3

Ferrieres 75/3 Fez 81/3 Fez, Kingdom of 88/1 Fiji 26/1, 247/2, 247/4 Filitosa 21/3 Finland 1500-1795 146/1, 147, 150, 150/1 1795–1914 180, *180/1* First World War *216/2*, *220/1*, *220/2*, *221*, 222/1 Great Depression 1929-33 228/2, 229/3 Second World War 232/1, 233/2 since 1945 272/1, 273/3 Finns 62/1 First Anglo-Burmese War (1824–26) 196 First Indochinese War 245/1 First World War 218-19 build up to 216–17 Canada 189 Latin America 226, 226/3, 227 Ottoman Empire 179 outcomes 220-21 Russia 222, 222/1 Serb nationalism 175 Fiume (Rijeka) 230/1, 231 Five Forks, Battle of (1865) 185/3 Fladstrand, Denmark 158/1 Flag Fen 21/3 Flanders 500-1500 92/1, 93/5, 100, 100/1, 102-3, 103/3 1490–1700 153/2, 159 Flavigny 75/3 Flensburg 91/3 Fleurus, Battle of (1794) 166/1 Fleury 75/3 Flinders, Matthew 202/1 Flint 93/4 Florence 500–900 74/2 1300–1500 102/1, 103, 103/2, 105/2, 106/1, 107/4 1500–1800 128/1, 132/1, 132/3, 133/4, 134/1, 146/1, 147/3, 152/1 1815–71 172/2, 173/3, 176, 176/2 Flores 118/1, 196/1, 197/2 Florida rida 1600–1770 *125/3, 130/1* 1783–1910 182, *182/1*, 184, *184/1*, *184/2*, 185/3 Foix, County of 92/2, 93/5 Foligno 107/4 Folsom 24/1 Fontbrégoua 20/1 Ford, Gerald 242 Forez, County of 92/1 Formigny, Battle of (1450) 106/2 Formosa see also Taiwan c.1770 *131/1* 1880–1914 201, *208/1* Fornova, Battle of (1495) 158/1 Forrest, J and A 202/1 Fort Boise 183/3 Fort Bridger 183/3 Fort Dauphin, Madagascar 130/1 Fort Donelson, Battle of (1862) 185/3 Fort Fisher, North Carolina 185/3 Fort Hall 183/3 Fort Hatteras, North Carolina 185/3 Fort Henry, Battle of (1862) 185/3 Fort Jackson, Louisiana 185/3 Fort James, West Africa 130/1 Fort Larantuka 118/1, 119/2 Fort Macon, North Carolina 185/3 Fort Morroe, Virginia 185/3 Fort Morgan, Alabama 185/3 Fort Pickens, Florida 185/3 Fort Pickens, Florida 185/3 Fort Pickens, Florida 185/3 Fort Pickens, Florida 185/3 Fort Rock Cave 24/1 Fort Sc Philip, Louisiana 185/3 Fort San Salvador, Taiwan 119/2 Fort Sumter, South Carolina 184, 185/3 Fort Union 183/3 Fort Vancouver, Oregon 183/3 Fort Vancouver, Oregon 183/3 Fort Zeelandia, Taiwan 119/2 Fort Zeelandia, Taiwan 119/2 Fourteen Point 220 Fourteen Point 220 France nice see also Gallia; Gaul 900–1300 92, 92/1, 93, 93/5 1350–1500 106/1, 106/2, 107, 107/3 1500–1600 146, 146/1, 147, 147/2 1783–1914 190/1, 191/3, 192/1, 193/3 1789–1815 166–67, 166–67/2, 166/1, 167/3 since 1945 238/1, 238/2, 239 Africa 1500–1880 137, *137/2*, 204, 204/1 Africa 1880–1939 206/1

Africa since 1939 256-57

Anatolia 1920-23 179/4 car ownership and production 1990s 282/1 282/1 Caribbean 1500–1780 124–25, 125/2 Caribbean 1783–1914 193/3 China 1800–1911 198/1, 199, 199/2 civil unrest 1830–49 172/2, 173, 173/3 colonial empire 1600–1800 130, 130–31/1, 131 colonial empire 1870–1914 208/1, 209, 209, 209/2 209, 2092 colonial empire 1945–98 246, 246–47/2, 246/1, 247, 247/3 erusades 1095–1295 94/1, 95 economy 1620–1790 128–29, 128, 128/1, 129, 129/2 economy since 1945 272/1, 272/2, 273 exploration 1450-1600 116-17/1, 117 First World War 216/2, 217, 217, 218-19, 218/1, 219/2, 220, 220/1, 220/2, 221, 221/3, 221/4 Franco-Prussian War (1870-71) 177 Great Depression 1929–33 228, 228/2 Gross National Product 1995 278/1 Habsburg Empire 1490-1700 152, 152/1, 153 India 1526-1765 145, 145/3, 194 industrialization 1830-1914 170/1, 171, 171/2, 171/3 Latin America 1500–1780 122/2 Latin America 1783-1914 190/1, 191/3, 192/1 1927 Middle East since 1945 260, 261 Napoleon Bonaparte 1793–1915 190–91 North America 1500–1780 124–25, *125/3* North America 1775–1914 165, 182, 188, 188/1, 189 Reformation 1526–1765 154/1, 155, 155/3 religion 750-1450 62/1 revolts 1618–80 156, *156/1*, 157 Russian Revolution *222/1* Second World War 231, 232, *232/1*, 233, 233/2, 233/3 slave trade 1500–1880 126–27, 126/1 Southeast Asia 1790–1914 197, 197/2 Southeast Asia since 1920 250–51, 250/1 territorial acquisitions 1643-1715 157/2 trade 1100-1300 101/4 trade in Asia 1500-1790 119 urban communities 1000-1500 102, 102/1 urbanization 1800 132, 133/4 Vikings 800–1100 78, 78/2, 79, 79/3, 79/4 War of the Spanish Succession (1701–14) 174, 174/1 warfare 1450-1750 158-59, 158/1, 159, 159/2 Franche Comté 152/1, 153/2, 155/3 Franchthi, southeast Europe 20/1 Francia 75, 92 Francia 75, 92 Francis I, King of France 147 Francis Joseph, Emperor of Austria 174–75 Franco, General Francisco 231, 231/4 Franco-Prussian War (1870–71) 177, 216 Franco-Russian alliance (1894) 217 Franco-Swedish War (1635–48) 159/2 Franconia 71/4, 90/1, 153/3 Franconia 71/4, 90/1 Franeker 134/1 Frankfurt ankfurt 500–1500 74/2, 91/3, 103, 107/4 1618–1770 134/1, 159/2 1800–1900 210/1, 232/1 Second World War 232/1 Frankfurt-am-Main 102/1 Frankfurt-an-der-Oder, Siege of 151/2 Frankin Cancer-Oue, Stege of 151/2 Frankin, Tennessee 185/3 Franks 56, 56/2, 57, 57/4, 74–75 Franz Ferdinand, Archduke of Austria 217 Fraser, Simon 188 Frederick I (Barbarossa), Holy Roman Frederick I (Barbarossa), Holy Roman Emperor 90, 95/4 Frederick II (the Great), Emperor 95 Frederick William IV, King of Prussia 177 Frederick, Maryland 185/3 Fredericksburg, Battle of (1862) 185/3 Fredrik Hendrik Island 197/2 Freetown, West Africa 204/1, 208/1 Freiburg 134/1 Freising 75/3 Fremantle. Australia 202/1 Fremantle, Australia 202/1 Fremant peoples 109 French Congo 208/1, 210/1 French Equatorial Africa 206/1 French Guiana 1500–1880 127/2 1700–1914 192/1, 208/1, 210/1 since 1914 227/1, 246/2 French Guinea 206/1 French Indochina 1842-1914 197/2, 199/2, 208/1

French Somaliland 206/1, 208/1, 210/1 French Sudan 206/1 see also Mali French Wars of Religion 146, 155/3 French West Africa 206/1, 208/1, 210/1 Fresnes 135/2 Friedland, Battle of (1807) 167, 167/2 Friedrichshafen 232/1 Friesland 153/2 Frisia 74/2 Frisians 56/1, 56/2, 57/4 r Instants 30/2, 30/2, 51/4 Frobisher, Sir Martin 116/1, 117 Frondes 156, 156/1 Frontera, Battle of (711) 68/1 Frunze 223/3 Fu Hao 30, 31 Fu fao 30, 31 Fufeng 31/3 Fukui Cave 18/1 Fukuoka 141/3, 200/1, 252/1 Fulani 205 Fulda 74/2, 75/3, 134/1, 154/1 Funa River 23/3 Funabashi 252/1 Funan 31/3, 44/1, 52/2, 64, 64/1 Fünfkirchen 134/1 Fushun 254/1, 255/2 Futa 204/1 Futuna Islands 246/2 Fuzhou 1368–1800 118/1, 138/1, 139/2 1800–1914 198/1, 199/2, 199/4, 211/1 since 1939 234/1, 254/1, 255/3 Fyrkat 79/5 G Gabon bon 1880–1939 206/1 since 1939 246/2, 256/1, 256/2, 277/3, 279/2 Gades 38/3 Gadsden Purchase 1850 182, 182/1, 193/2 Galatia 54, 55/1 Galicia, eastern Europe 71/4, 146/1 Galicia and Lodomeria, eastern Europe 151/5, 174/1, 175/2 Galileo (Galileo Galilei) 134 Galindo, Peru 34/2, 35/3 Galla, East Africa 136/1 Galle, Ceylon 118/1, 119/2, 145/3 Gallia 55/3 Galia 35/3 Galia Aquitania 54/1 Galia Lugdunensis 54/1 Galia Narbonensis 54/1 Galipoli 97/4, 218/1, 219 Gama, Vasco da 116, 116–17/1, 118 Gambia 1700-1900 206/1, 210/1 since 1939 246/2, 247/4, 256/1, 256/2, Since 1957 2462, 2474, 2567, 2567, 2562, 2774 Gandara 43/1, 44/2, 53/1 Gandhi, Indira 248 Gandhi, Mohandas ("Mahatma") 195, 248 Gang of Four 255 Ganges Delta 280/2 Gangra 67/1 Ganj Dareh 18/2, 19/3 Ganweriwala 29/4 Ganweriwala 29/4 Gao, West Africa 80, 81, 81/3 Gaocheng 31/3 Gaotai 224/1 Garagay, Peru 34/1 Garigaldi, Giuseppe 176, 176/2 Gascony 92/1, 100, 100/1 Gastein 107/4 Gatharia Cummu 6 02/2 Gatinais, County of 92/1 Gaugamela, Battle of (331 BC) 42/3 Gaul Franks 200-900 74/1 Magyars 896-955 77/4 Roman Empire 500 BC-AD 400 54, 54/1, 57 Gaur-Tanda 144/1 Gautama, Siddhartha (see Buddha) 44 Gavrinis, western Europe 20/1 Gaya 47/3 Gaza Gaza to AD 500 37/2, 42/3, 45/3 since 1945 260, 261/2, 261/3, 274/1 Gazankulu 257/3 Gdansk see also Danzig since 1945 264/1 Geeraardsbergen 103/3 Gela 40/2 Gelderland 103/3, 153/2

Geldern 157/3 General Agreement on Tariffs and Trade (GATT) 272 Geneva 107/4, 133/4, 154/1, 155/3, 158/1 Geng 31/3 Genghis Khan see Chinggis Khan Genoa 1500-1600 146/1, 147/3 1820 172/2 1820 1722 Black Death 1347-52 105/2 Byzantine Empire 1340-60 97/3 centre of learning 1770 134/1 crusades 1095-1291 94/1, 95 economy 950-1300 101, 101/4 economy 1620-1775 128/1, 129/2 Habsburg Empire 1490-1700 152, 152/1 population 1500-1800 132/1, 133/4 since 1939 232/1 urban communities 1000-1500 102/1 urban communities 1000-1500 102/1, 103/2 103/2 George, South Africa 257/3 Georgia, eastern Europe 500–1500 67/1, 88/3, 89/5 1500–1683 143/1 1683–1914 *179/1*, *179/3* 1914–45 *275/3* 1970s 236/2 1988-98 262, 262/1, 263, 263/2, 266/1, 279/2 Georgia, United States Georgia, United States admission to United States 182/1 American Civil War 184, 185, 185/3 c.1770 126, 130/1 slavery 126, 130/1, 184/2 Georgians 142/2 Gepids 56/2, 57, 57/4, 76/1, 76/2, 77 German Confederation 172, 172/1, 173, 173/3, 177, 177/3 German Customs Union (1842) 177, 177 German Customs Union (1842) 177, 177/4 German East Africa 206/1, 208/1, 210/1, 219 German South–West Africa 206/1, 208/1, 208/1, 210/1 see also Namibia Germania 55/3 Germania Inferior 54/1 Germania Superior 54/1 Germanic tribes 100–500 56–57, 56/1, 56/2 Germantown, Battle of (1777) 165/3 Germany see also East Germany; West Germany to AD 600 45 10 10 000 43 500-1000 71/4, 77/4 1000-1500 90-91, 103, 106, 107/3, 107/4 Africa 1880-1939 206, 206/1, 206/2 Canada 1763-1825 188/1 Canada 1703–1525 188/1 China 1800–1911 199/2 coal production 1912–13 217 colonial empire 1870–1914 208, 208/1, 209, 209, 209/2 expansion 1935–39 230/2 Expansion 1953-59 230/2 fascism 1921-39 231, 231/4 First World War 216-17, 216/1, 216/2, 218-19, 218/1, 219/2 First World War outcomes 220-21, 220/1, 220/2, 221/4 Great Depression 1929-33 228, 228, 228/2, 229 Habsburg Empire 1490–1700 152/1, 152/3, 153 Industrial Revolution 216–17 industrialization 1830-1914 170-71, 170/1, 171/3 population 1620–1790 *128*, *128/1* revolutionary activity 1918–23 *223/2* Second World War 232–33, *232/1*, *233/2*, Second World War 232–33, 232/1, 2, 233/3, 235 since 1990 264, 278/1, 282/1 Sweden 1600–1700 150, 151, 151/2 unification 1815–71 176–77 urbanization 1500–1800 133/4 US intervention since 1945 242/1 Gesoriacum 55/2 Gettysburg, Battle of (1863) 184, 185/3 Gevaudan 92/1, 92/2 Ghadames, North Africa 81/3, 204/1 Ghana see also Gold Coast 500–1500 62/1, 80, 80/1, 81 Commonwealth of Nations since 1945 247/4 democracy since 1957 256/2, 268/1 independence 1957 246/2, 256–57, 256/1 since 1920 257 trade 1980 273/3 women in employment 1990s 270/2 Ghat, North Africa 81/3, 204/1 Ghaznavid Empire 88, 88/1, 89 Ghent 500–1100 74/2, 79/3 1000–1500 91/3, 102, 102/1, 106/1

Gibraltar 630–1000 68/1 1450–1750 *158/1* 1880–1914 *208/1* since 1945 246/2, 247, 247/4 Gilan 142/2 Gilimanuk 52/2 Gilolo 118/1 Gironde 166/1 Girsu 29/3 Giza 37/2 Glarus, Switzerland 90/2, 155/2 Glasgow 133/4, 134/1, 208/1, 210/1, 232/1 Glasnost 237, 262 Glessen 1.34/1 Gloucester 79/3 Gnezdovo 78/2 Gniezno 70/2, 71/4 Gnosticism 45/4 Goa . 1880–1914 208/1 European colonialism 1500-1790 117/1, 118, 118/1, 119/2, 119/3, 130/1 India since 1945 249/3 Mughal Empire 1526-1765 144/2, 145/3 Gobedra 22/2 Godfrey of Bouillon 94/1 Godin Tepe 29/3 Godinne 74/2 Gokomere 23/4 Golan Heights 260, 261/3, 267 Golconda 145/3 Gold Coast see also Ghana 1500–1800 137, 137/2 1700–1914 204/1, 206/1, 208/1, 210/1 Gold Standard 229, 229/4 Golden Bull 90, 146 Golden Horde 62/1, 89, 89/5, 91/3 99, 99/3 Gombe Point 22/2, 23/3, 23/4 Gombe Point 22/2, 23/3, Gomel 222/1 Gommecourt 218, 218/3 Gomulka, Wladysla 236 Gonder 204/1 Gondrevelle 74/2 Gondwana 89/4, 144/4, 145/3 Good Friday Agreement (1998) 269 Goplanians 70/2 Gorazde 267/3 Gorazde 267/3 Gorbachev, Mikhail 237, 242–43, 244, 262–63, 263, 264 Gordion 42/3 Gordonsville 185/3 Gorgan 53/1, 104/1 Gorkiy see Nizhniy Novgorod Gortyn 54/1 Goslar 90/1, 91/3 Gothic architecture 103 Goths Gotta see also Ostrogoths; Visigoths 56–57, 56/1, 56/2, 57/3, 76/1, 77 Göttingen 134/1 Gouda 103/3 Gough Island 247/4 Graaff–Reinet 257/3 Gran Colombia 191/3 Granada, Nicaragua 122/1 Granada, Spain 750–1500 62/1, 89/5, 92/3, 102/1, 106, 106/1 1556-1618 146/1, 152/1 1600–1785 156/1 Black Death 128/1 centre of learning c.1770 134/1 population 1500–1800 132/1, 132/2, 133/4 Grand Bahama Island 193/3 Grand Canal, China 138/1 Grand Canyon 120/2 Grand Caryon 193/3 Grand Pressigny, western Europe 20/1 Grande Prairie, Canada 188/2 Granicus, Battle of (334 BC) 42/3, 43 Grant, Ulysses S (General) 185 Grant, J A 205/3 Grasshopper, North America 108/1 Graubunden 154/1 Grave Creek Mound, eastern North America 25/2 Gravisca 40/2 Gravisca 40/2 Grav 134/1, 173/3 Great Abaco Island 193/3 Great Basin, North America 25/2, 108-9 Great Britain see also England, Northern Ireland, Scotland, Wales 1500–1600 147 Africa 1500–1880 137/2, 204, 204/1 Africa 1880–1939 206, 206/1, 206/2 Africa since 1939 256-57

Ghurids 88/3, 89

Anatolia 1920-23 179/4 Anglo-Saxons AD 400-500 57, 57/3 Australia 1790-1945 202 Canada 1763–1914 188–89, *188/1* Caribbean 1625–1763 *125/2* Caribbean 1830–1910 193/3 China 1800–1911 198–99, 198/1, 199/2 civil unrest 1819-31 172/2, 173 civil war 1642-48 156 colonial empire c.1770 130-31/1 colonial empire 1880-1914 208/1, 209, 209/2 209/2 First World War 216/2, 217, 218–19, 218/1, 220, 221, 221/3 France 1793–1815 166/1, 167, 167/3 India 1600–1920 145, 145/3, 194–95 India since 1920 248, 248/1 industry 1750–1850 168–69, 169/3 Latin America 1800–1914 190/1 1301 Latin America 1800-1914 190/1, 191/3. 192, 192/1 Middle East since 1945 260, 261 Mottle East since 1945 200, 201 New Zealand 1790–1945 202 North America 1600–1763 124–25, 124/1, 125/3 North America 1775–83 164–65 North America 1783–1910 182/1 Roman Empire 500 BC-AD 400 54/1, 55, 55/3 Russian Revolution 222/1 Second World War 232-33, 235, 235/3 slave trade 1500-1880 126-27, 126/1 Southeast Asia 1790–1914 196, 196/1, 197, 197/2 Southeast Asia since 1920 250, 250/1 urbanization 1500–1800 132, 132/1, 132/2, 132/3, 133/4 Vikings 800–1100 78, 78/1, 78/2, 79, 79/3, 79/4 Great Depression 221, 226, 228-29, 241 Great Exuma Island 193/3 Great Fire of London (1666) 132 Great Hungarian Plain 76–77 Great Inagua Island 193/3 Great Khan, Khanate of the 89/5, 99/3 Great Langdale, British Isles 20/1 Great Leap Forward 277/4 Great Moravia 70/2 Great Northern War (1700–21) 149, 151 Great Plains, North America 24, 25/2, 108, 109 Great Salt Lake 183/3 Great Schism (1054) 96 Great Schism (1378-1417) 106, 107/3 Great Wall of China 800 BC-AD 500 48/1, 48/2, 49, 51/4, 51/5, 53/1 1368–1644 139, *139/3* Great Zimbabwe 82, *82/1*, 83, *83/2*, *83/3* Greater Antilles 280/3 Greece 2000–500 вс 23, 23/3, 36, 36/1, 37/3 750–400 вс 40–41, 40/1, 40/2, 41/3 Alexander the Great 43 Accardine The Oreat 45 Byzantine Empire 1025–1500 96, 96/2 dictatorship 1936–39 231/4 First World War 216/2, 218/1, 220/1, 220/2, 221, 221/3 Great Depression 1929–33 228/2, 229/3 industrialization 1830–1914 171/3 nomad invasions 400 BC-AD 100 51/4 Ottoman Empire 1683-1830 173, 178, 178/1, 179/4, 217/3 Roman Empire 500 вс–лд 400 54 Russian Revolution 222/1 Second World War 232, 232/1, 233/2 since 1945 238/1, 238/2, 239, 242/1, 244, 245/1 Greeks to AD 500 38/3, 53 Greek War of Independence (1821–29) 172/2, 173, 178 Greenland 800-1500 78, 78/1, 109 1450–1770 *116/1*, *130/1* 1880–1914 *208/1* Gregory, A C 202/1 Greifswald 91/3, 134/1 Grenada 1600–1763 125/2 1830–1914 *193/3* since 1945 *242/1*, *247/3*, *259/2* Grenoble 134/1, 155/3 Grey Leagues 155/2 Griff Colliery 135/2 Grimes Graves, British Isles 20/1 Grinagara 500 47/3 Gripsholm, Sweden 158/1 Grobin 70, 71/3, 78/2 Grodno 158/1, 181/3 Groningen 91/3, 134/1, 153/2, 158/1

Gross Domestic Product Europe 1830–1910 171 since 1945 272–73, 272/1, 276/1, 276/2 Gross National Product 1995 278/1 Gross World Output 278 Grosverde people 183/4 Grozny 179/3, 181/3, 223/3, 237/4, 263/2 Guadalajara, Mexico 227/1 Guadalcanal 234/2, 235/3 Guadalupe-Hidalgo, Treaty of (1848) 182, 193/2 Guadeloupe 1625–1800 125/2, 127/2, 130/1 1830–1910 193/3 1945–98 247/3 Guam Island 234/2, 235/3, 242/1, 247/2 Guanajuato, New Spain 122/1 Guang state 31/3 Guangling 49/4 Guangzhou see also Canton Sec uso Canton 14th century 104/1 1368–1750 119/3, 131/1, 131/2, 138/1 1750–1914 198/1, 199/2, 199/4, 211/1 1914–45 224, 235/3 since 1945 254/1, 255/2, 255/3, 281/4 Guantánamo 208/1 Guantánamo Bay missile base 245/3 Guatemala 1500–1914 122/1, 123/3, 190/1, 193, 193/3 1914–45 226/1, 226/3, 226/4, 229/3 distribution of wealth 1995 278 ethnic composition 1990s 259/3 exports 1990s 258/1 migration 1960 275/3 United Nations operation from 1989 266/1 US intervention 1954 242/1, 243, 245/1, 259/2 Guatemala City 226/1 Guayaquil, Ecuador 190/2, 227/1 Guernica 231, 231/3 Guiana Guiana see also British Guiana; Dutch Guiana; French Guiana 1770–1830 190/1, 191/3 Guila Naquitz, Mesoamerica 24/3 Guilford Court House, Battle of (1781) 165/3 Guilin 199/4 Guinea 1500–1800 137 since 1939 246/2, 256/1, 256/2 Guinea-Bissau 246/2, 256/1, 257, 268/1 Guitarrero Cave 24/1, 25/4 Guiyang 199/4, 254/1, 255/3 Gujarat 1211-1398 89/4 1526–1765 *119/3*, *144/4*, *145/3* 1805–1914 *194/2*, *195/3* 1805–1914 1942, 195/3 Gulf War (1991) 261, 261/4 Gupta Empire 46, 46/1, 47 Gustav Adolf, King of Sweden 159, 159/2 Gustav I Vasa, King of Sweden 147, 150 Gustav II Adolf, King of Sweden 150, 150 Guyana 227/1, 246/2, 247/4, 258/1 see also British Guiana Cwalker 14/4, 14/4, 246/1 Gwalior 144/1, 144/2, 248/1 Gwisho 22, 22/1 Haarlem, Holland 103/3 Haarlem, Siege of (1572), Holland 158/1 Habsburg dynasty 90, 90/1, 106/1 Habsburg Empire 1490–1700 146/1, 150, 152–53, 156

Harlem, Siege of (1572), Holland 158/1 Habsburg dynasty 90, 90/1, 106/1 Habsburg Empire 1490-1700 146/1, 150, 152-53, 156 1700-1918 173, 174-75, 174/1, 175/2, 175/4 Hachinoe 141/2 Hachinoji 252/1 Hadrian Roman emperor 55, 55/2 Hadrianople, Battle of (378) 56, 57/3 Hadriano, Roman emperor 55, 55/2 Hadrianople, Battle of (378) 56, 57/3 Hadriano Wall 55/2 Hadrine Wall 55/2 Hadrine Wall 55/2 Hadrine Wall 55/2 Hadrine Job 138/1 Haikou 199/2 Hainan see also Qionzhou 1368-1800 138/1 since 1914 234/1, 255/3

Ghilzais 142/2

Hainaut 103/3 Haiphong 198/1, 251/3 Haiti tti see also St Domingue 1804–1914 190, 191/3, 193, 193/3 1914–45 226/3, 226/4, 227/1, 227/2 exports 1990s 258/1 infant mortality rate 1990–95 277/3 migration 1918–98 275/3 United Micting acception 1903, 96 2 United Nations operation 1993-96 266/1, 267 US intervention since 1945 242/1, 259/2 Hajar 69/1 Hakodate 141/2, 200/1 Halberstadt 157/3 Halicarnassus 42/1, 42/3 Halifax, Canada 189/3, 208/1 Hall, Germany 107/4 Halland, Southwest Sweden 150/1 Halle 134/1, 157/3 Hallstatt 21/4 Halmahera 119/2, 196/1, 197/2 Halwell 79/4 Hamah 94/2 Hamamatsu 200/1. 252/1 Hamath 36/1, 37/3 Hambledon Hill, British Isles 20/1 Hamburg 700–1500 71/3, 91/3, 107/4 1500–1800 128/1, 129/2, 132/2, 132/3, 133/4, 150/1 1800–1900 177/4, 210/1 1914–45 223/2, 232/1 Hamdanids 69/3 Hammadids 88/1 Hammarabic 363/1 Hammurabi, King of Babylonia 36 Hamwich 75/4, 78, 78/2 Han dynasty 48–49, 48/2, 51/4, 52, 53/1, 64 Han state 48/1 Handan 31/3 Hangzhou Hangzhou 14th century 104/1 907-1600 86, 86/1 1800-1900 199/2, 199/3, 211/1 since 1945 254/1, 255/2 Hankou 138/1, 199, 199/2, 199/4 Hannibal, Cartheginian general 54 Hanover 197/2, 198/1, 251/3 Hanover 177/4 Hanover-Oldenburg 172/1 Hanseatic League 91, 91/3, 107/4, 150, 150/1 150/1150/1 Hanson, North America 24/1 Hansong 211/1 Hanyang, central China 138/1 Hanyang, Korea 87, 87/3 see also Seoul Haora 280/2 Harrane 10/2 20/2 20/4 Haora 280/2 Harappa 19/3, 29/3, 29/4 Harbin 254/1, 255/2, 255/3 Harderwijk 134/1 Hariharalaya 64 Harlech 93/4 Harper, Leonard 202/1 Harwan 44/2 Hastinapura 47/3 Hastings, Battle of (1066) 79/4 Hatti 36, 36/1 Hattin, Battle of (1187) 94, 95/3 Hattusas 36/1, 37/3 Haua Fteah 22/1, 22/2 Hausa 80, 80/1, 136/1 Hausa Bakwai 81 Havana 122/1, 227/1 Havel, Vaclav 264/1 Hawaii 27, 116/2, 182 Hawara 37/2 Hawarden 135/2 Head–Smashed–In, North America 25/2 Head–Smashed–In, North America 2 Heard Island 247/2 Hebrides 78, 78/1 Hébuterne 218, 218/3 Hecatompylos 42/3 Hedeby 78/2, 79/5 Hefei 254/1, 255/3 Heian 73, 73/4 see also Kyoto Heidelberg 17/2, 90/1, 134/1, 159/2 Heihe 255/3 Heijo 73 Heijo 73 Hejaz 68-69/1, 69/2, 143/1, 221/3 Heligoland Bight, Battle of (1915) *218/1* Heliopolis *30/1*, *37/2* Hellenistic civilisation 43, 43/4, 51/4 Helmstedt 134/1 Helsingor see also Elsinore 91/3 Helsinki 181/3, 281/4 Hemeroscopium 40/2 Hemudu 18-19, 19/4

Henry II, King of England 92 Henry II, King of France 147, 153 Henry VIII, King of England 147 Heraclaia 40/2 Heraclaia 40/2 Heracleopolis 37/2 Herat 98/1, 104/1 see also Alexandria Areia Hereford 93/4 Herero 206/1 Heresburg 74/2 Herjolfsson, Bjarni 78, 78/1 Herodotus 51 Hersfeld 74/2, 75/3 Herstal 74/2 Herules 56, 56/2, 76/1, 76/2, 77 Hesse 1526–1765 146/1, 155 1526-1765 146/1, 155 Hesse, Electorate of 1815-71 177/4 Hesse, Grand Duchy of 1815-71 177/4 Hesse Kassel 1556-1765 152/1, 154/1 Heuneburg 21/4 Hevelians 70/2, 71 Hideyoshi, Toyotomi 87, 87/4 Higashiosaka 252/1 Higgs, North America 25/2 Hili 29/3 Himeji 141/3 Himera 40/2 Hindu States 89/3, 89/4, 89/5 Hinduism Hinduism 1500 BC-AD 600 44-45, 44/1, 47 600-1500 62, 62/1, 63, 63/3, 64 since 1914 248, 248, 248/2, 249, 269/2 Hippo, North Africa 38/2 Hippo, North Airica 362 Hirado 141/2 Hirohito, Emperor of Japan 200 Hirosaki 141/3 Hiroshima 1600–1867 141/2, 141/3 1930 200/1 since 1939 235, 235/3, 252/1 Hispania Roman Empire 500 BC-AD 400 55/3 Hispaniola see also Haiti; St Domingue; Santo Domingo French colonization 1600–1763 125 slavery 1500–1880 127/2 Spanish colonization 1492-1780 120, 120/1, 122/1, 125/2 Hit 36/1 Hit 36/1 Hitler, Adolf 229, 231, 231/4, 232, 233 Hittite Empire 36, 37, 37/3, 39 Ho Chi Minh City 251, 251/3 see also Saigon Ho Chi Minh Trail 250/2, 251 Hobart, Tasmania 202/1 Uachdref 21/4 Hochdorf 21/4 Hogokdong 19/4 Hohenlinden, Battle of (1800) 167/2 Hohenzollern 177/4 Hohokam 108, 108/1 Hokkaido 19, 62/1 Hoko River 25/2 Hoko River 25/2 Holkar 194/1 Hollabrun, Battle of (1805) 167/2 Hollandia, New Guinea 234/2, 235/3 Holocaust 233, 233/2 Holstein 90/1, 91, 154/1, 177/4 Holy Alliance (1815) 172 Holy Land Holy Land see also Israel; Palestine 1000-40 Bc 45/3 1005-1291 94-95 Holy Roman Empire 962-1356 90-91 1350-1500 106, 106/1, 107 1490-1700 146-47, 146/1, 152-53, 152/1, 153/2, 153/3 1786 157/3 1815-49 172 1815-49 172 1815-49 172 erusades 1095-1291 94/1 fortifications 1450-1750 158/1 German Confederation 1815 177 industrial economy 1650-1750 129/2 Italy 1500-59 147/3 Reformation 1526-1765 146-47, 154-55 Sweden 1620-1710 151/2 Thirty Years War 1618-48 159/2 urban computation 2100 102/2 urban communities c.1300 102/1 Homestead Act (1862) 183 Hominids 16-17, 16, 16/1, 17/2 Homo erectus 16/1, 16/3, 17/2 Homo habilis 16, 16/1, 17/2 Homo neanderthalensis 16/3, 17 Homo sapiens 17 Homs 94/2, 98/1

Honduras 1500-1780 122/1 1500-1780 1227 1830-1910 193/3 1914-45 226/3, 226/4, 227/2, 229/3 since 1945 242/1, 258/1, 259/3, 274/1, 277/3 Honecker, Erich 264/1 Hong Kong 1792–1914 196/1, 197/2, 198/1, 208/1 air pollution 1990s 281/4 Chinese possession from 1999 247, 247/2, 255 241/2, 255 computer ownership 283/3 economy since 1945 272/1 Japan 1995 253/3 population 1976 254/1 Second World War 234/2 Hooghly 118/1, 119/2, 119/3, 144/2, 145/3 Hooke Robert 135 Hooke, Robert 135 Hoorn 103/3 Hopewell, North America 25/2 Hopewell culture 25, 25/2, 108 Hopi Mesa 108/1 Hopin Mesa 100/1 Horthy, Miklós 231/4 Hospitallers of St John 95, 95/3 Hrazany 21/4 Hsi-Hsia 98/1 Hu Yaobang 255 Hua Shan 44/2 Huaca de los Chinos 34/1 Huaca del Loro, Peru 34/2 Huaca La Florida, Peru 34/1 Huaca Prieta 25/4 Huai-yi 31/3 Huainan 254/1 Huanian 25/3 Huancavelica, Peru 35/3 Huangpi 31/3 Huanuco Pampa 110, 110/1 Huanuco, Peru 34/1 Huari, Peru 35, 35/3 Huaricoto, Peru 34/1 Huaxacac 111/3 Hukataca 11/5 Hubei 104/1, Hudson's Bay Company 182, 188, 189 Hué (Hue) 196/1, 197/2, 208/1 Huesca, northeast Spain 134/1 Huet Vor 135/2 Huguenots 155 Hughot 255/3 Huichun 255/3 Huixian 31/3 Huizong, Emperor 86 Hulegu 99 Hull 232/1 Humahuaca, Peru 35/3 Human Development Index 278, 279/2 Human rights since 1914 268–69 Humans colonization of the world 12/1 evolution 16–17, 16 Humayan, Mughal Emperor 144 Hunamni 19/4 Hunas (White Huns) 46, 46/1, 46/2 Hundred Years War (1337–1453) 106, 106/2Hungary see also Austria-Hungary 400-1000 71/4 1350-1500 106, 106/1, 107/3 1500-1600 146/1, 147 1945-89 236, 236/1, 238/2, 244, 245/1 1945–89 236, 236/1, 238/2, 244, 245/1 since 1989 264, 264/1, 265, 265/2, 278 Counter-Reformation 1517–1648 155 crusades 1095–1291 94/1 dictatorship 1919–39 231/4 ethnic minorities since 1900 175/3, 264 First World War 220/2, 221 fortifications 1450–1750 158/1 Great Depression 1929–33 228/2, 229/3 Habsburg Empire 1490–1700 152/1, 153, 153/3 153/3 Habsburg Empire 1700–1867 173, 174–75, 174/1, 175/2 Holy Roman Empire 962–1356 91/3 Ottoman Empire 1490–1700 152, 153, 178/1, 178/2 religion 750–1450 62/1 revolts 1618–80 156/1 revolutionary activity 1919 223/2 Second World War 232/1, 233/2, 233/3 urban communities c.1300 102/1 Huns see also Hunas 51, 51/5, 56–57, 57/3, 76–77, 76/1 Huo state 31/3 Huron 124/1 Hurrian (Mitannian) Empire 36 Hus, John 107 Hussein, Saddam 243, 261

Hussites 95, 107, 107/3 Hutus 269/2 Hüyük 37/3 Hyderabad 1526-1765 144/2, 144/4, 145/3 1800-1914 194/1, 194/2, 195/3, 211/1 1930s 248/1 Hyksos 37 Hyogo 141/2

Ibadhi Islam 260/1 Ibn Jubayr 101, *101/4* Ibn Khaldun 105 Icehouse Bottom 25/2 Iceland 800–1100 78, 78/1 1450-1700 18, 737 1450-1770 116/1, 117, 130/1 1880-1914 208/1 since 1945 272/1, 278/1 Ichabamba, Peru 35/3 Iconium 67/3 Iconium, Sultanate of 96, 96/1, 96/2 Idjil 81/3 Ife 80/1, 81, 137 lfriqiya 68/1 Igarka 223/3 Igbo 80/1, 137/2 Igbo-Ukwu 81, 81/3 Ildegizids 88/3, 89 Ileret 22/2 Ilkhanate 89, 89/5, 99, 99/3 Ilkhanate 89, 89/5, 99, 99/3 Illinois 182, 182/1, 184/2, 185/3 Illyria 42/2, 43 Illyricum 55/3 Ilorin 204/1 Imabari 141/2 Imbagala 204/1 Imola 103/2 In Salah 81/3 Inca Empire 1400–1450 110, *110/1*, *110/2* 1492–1780 120–21, *121/4*, 122, *122/2* Ineas 500-1500 84 1780 190 Independence, Missouri 183/3 India to 10,000 BC 17/2 600 BC-AD 500 47-48, 47/3, 47/4 Achaemenid Empire 600–30 BC 43/1 agriculture 1961–84 249 British rule 1608–1920 194–95, 195/4, 208/1 British rule 1930s 248/1 Commonwealth of Nations since 1945 247/4 distribution of wealth since 1945 278 early agriculture 18 economy since 1945 273 economy since 1945 273 European activity 1500–1790 116, 117/1, 118–19, 118/1, 119, 119/2, 119/3 European colonial trade c.1770 130–31/1 flood danger 280/2 Great Depression 1929–33 229/3 independence 1947 246, 247/2, 248, 248/2, 249 infort metalium viz 1000 05 0000 infant mortality rate 1990-95 277/3 Kushan nomad confederacy 6,000 BC-AD  $500 \ 51$ migration 1500-1914 211/2 migration 1500-1514 2102 migration 1918-98 275/3 Mughal Empire 1526-1765 144-45, 144/2, 145/3, 194 population 1700-1900 210-11/1 population 1941–1997 248 religion 1500 BC-AD 600 44, 44/1, 44/2, 45.47 religion 600-1500 62-63, 62/1, 63/3 religion since 1917 248, 269/2 Sultanate of Delhi, 1211-1398 89, 89/4, 89/5 territorial disputes since 1947 249, 249/3 Timur-leng invasion, 1398–99 89/4 trade 150 BC-AD 500 52, 52–53/1, 53 trade 500–1500 83/2, 104/1 trade 1790-1914 196, 198 trade 1980 273/3 United Nations operations from 1949 266/1 Zheng He voyages 1405–33 139/2 Indian Knoll 25/2 Indian Mutiny (1857–58) 194, 194/2 Indian National Congress Party 195, 248, 248/1 Indian Territory 184/2

Indian Wars (1861-68, 1875-90) 183, 183/4 Indiana 182, 184/2, 185/3 Indianapolis 187/3 Indo-European languages 50/3, 51 Indo-Greek kingdoms 46, 46/1, 46/2 Indo-Parthians 46/1 Indoehina see also French Indochina 1790–1914 197 since 1939 235, 246, 280/3 Indonesia see also Dutch East Indies 1790–1914 196, 197 conflicts since 1953 269/2 democracy since 1914 268/1 distribution of wealth 278 employment since 1965 250 independence 1949 246, 247/2, 250 Japan 1995 253/3 migration 1918–98 275/3 oil crisis 1973–74 272/2 since 1920 250/1, 251, 251/3 trade 1980 273/3 urban population 1990s 251/3 Indragiri 196/1 Indraprastha 47/3 Indraprastia 47/3 Indraprastia 47/3 Indra civilization 28–29, 29/3, 29/4, 44, 53 Industrial Revolution 168–69, 216–17 Infant mortality rate 277/3, 278 Ingelheim 74/2 Ingolstadt 134/1 Ingoistadt 134/1 Ingombe Ilede 83/2 Ingria 149, 150–51, 150/1 Ingushetia 263/2 Inkatha Freedom Party 269/2 Innsbruck 90/1, 107/4, 134/1 International Covenant on Civil and Political Rights (1966) 268/1 Protectional Marchan Eucl (DUE) 257 International Monetary Fund (IMF) 257, 258, 272 Internet 283, 283/3 Inuit 109, 109/4, 189/3 Invercargill, New Zealand 202/1 Inverness 93/4 Ionia 42/1 Iowa 182/1, 184/2 Ipiutak 25/2 Ipswich 75/4 Iraklion 102/1 Iran see also Persia 600–30 BC 43 1000–1400 88, 89 1500–1683 142–43 1500-1683 142-43 infant mortality rate 1990-95 277/3 Iran-Iraq War (1980-88) 261, 261/4 oil crisis 1973-74 272/2 population since 1945 274/1 Second World War 232/1 since 1945 260/1, 261, 261/4 trada renter 1980 1914 208/1 United Nations operation 1988–91 266/1 US intervention 1953 242/1 women in employment 1990s 270/2 Iran–Iraq War (1980–88) 261, 261/4 Iraq  $630-1400\ 69/1,\ 69/2,\ 88,\ 88/2$ First World War 221/3 infant mortality rate 1990–95 277/3 invasion of Kuwait 1990 261, 261/4 Iran-Iraq War 1980-88 261, 261/4 Kurds since 1918 269/2 Palestine Conflict 1948–49 260 population growth since 1945 274/1 Second World War 232/1 since 1945 243, 260/1, 261 United Nations operation 1988-91 266/1 United States intervention since 1945 242/1 Ireland see also Eire; Irish Free State; Northern Ireland 900–1300 93, 93/4 division 1922 268, 269/3 First World War 218/1 Great Depression 1929–33 229/3 Great Schism 1378–1417 107/3 Great Schism 1378–14174 Henry 1500–1600 147 industry 1650–1750 129/2 industry 1830–1914 170/1 population e. 1650 128/1 rebellions 1618–80 156, 156/1 Reformation 1526–1765 154/1 religious conflict since 1914 268-69, 269/2 since 1945 238/2 trade 1980 273/3 urbanization 1300-1800 102/1, 132/1, 132/2, 132/3, 133/4

Irian Java 250/1, 266/1 Irish Free State (1922–37) 269/3 Irish Republican Army (IRA) 268–69 Irkutsk 148/2, 223/3 Iron Age 21 Iron Curtain 244 Iroquois Confederacy 108 Ischia 40, 40/2 Ishango 22/1 Ishinomaki 141/2 Isla Cerritos 85/3 Isla de Sacrificios 85/3 Islam am 600–1500 62–63, 62/1, 63/3, 68–69, 88–89, 88/1, 88/3, 89/5 Africa 500–1500 81, 82, 82/1 Africa 1500–1880 136, 204, 205, 205/2 Black Death 1347–52 105 crusades 1095–1291 94–95 India since 1920 248, 248, 248/2 Mongol Empire 1207–79 99 Ottoman Empire 1500–1683 96–97, 96/1, 178–79 178-79 Safavid Empire 1500–1683 142–43 since 1917 261, 265, 269/2 Southeast Asia 1792–1860 196–97, 196/1 Spain 900–1300 92/2, 92/3, 93 trade with Europe 950–1300 101, 101/4 Ismail I, Shah of Iran (Persia) 142–43, 142/2 Isonzo, Battle of (1915–17) 218/1 Israel *see also* Arab–Israeli Wars 1000–40 вс 38, *38/2*, 39, *45/3* computer ownership 283/3 migration since 1945 275/3 population growth since 1945 274/1 since 1945 246/2, 260, 260/1, 261, 261/2, 261/3 United Nations operation from 1948 266/1 Israelites 38, 45 Issus, Battle of (333 BC) 42/3, 43 Istanbul see Byzantium; Constantinople Istria 40/2, 174/1 Istrus 55/2 Italian Somaliland 206/1, 208/1, 210/1, 230/1 Italy see also individual city states 1350-1500 106 1500–1600 147, *147/3* since 1945 238/1, *238/2*, 239, *272/1*, 272/2, 275/3, 282/1 Anatolia 1920–23 179/4 Angevins 1154-1300 101, 101/4 barbarian invasions 100-500 56-57 Darbarian invasions 100–500 56–57 colonies 1870–1939 206/1, 208, 208/1, 209, 230/1, 246/1 fascism 1921–39 230–31, 231/4 First World War 216/1, 216/2, 217, 217, 218/1, 219, 220/1, 220/2, 221, 221/3, 221/4 221/4 221/4 Great Depression 1929–33 228/2 Greek colonies 750–400 вс 40, 40/2 Holy Roman Empire 950–1360 90, 90/1 industrialization 1830–1914 170/1, 171, 171/31/1/3 Judaism to AD 600 45 Magyar campaigns 896–955 77/4 military development 1450–1750 158–59 Napoleonic Europe 1796–1815 167/2 Normans 950–1300 101 population 1620–1790 128, 128/1 Roman Empire 500 BC-AD 400 54/1 Second World War 232, 232/1, 233, 233/2, 233/3 trade 950-1300 100-1 unification 1815-71 176 urban communities 1000-1500 102, 102/1, 103, 103/2 urbanization 1500–1800 132, 132/1, 132/2, 132/3, 133/4 Vikings 800–1100 78 Itazuke 19/4 Itil 78/2 Itzan, Mesoamerica 84/2 Itztepetl 85/4 Ivan III (the Great), Grand Duke 148 Ivan IV (the Terrible), Grand Duke 146, 148-49 Ivanova 222/1 Ivanovo-Voznesensk 181/3 Ivory Coast 1880–1939 206/1 since 1939 246/2, 256/1, 256/2, 257, 274/1, 275/3 Ivrea 74/2 Iwo Eleru 22/1, 22/2 Iwo Jima 235/3 Iwo Jima 235/3 Iximche 85/3, 111/3 Ixtutz, Mesoamerica 84/2 Izamal, Mesoamerica 84/2

Izapa, Mesoamerica 32/1 Izborsk 70, 71/4, 78/2 Izhevsk 223/3



Jackson, Mississippi 185/3 Jacksonville, Florida 185/3, 208/1 Jacmel 120/1 Jacquerie Revolt (1358) 107 Jade Gates Pass 53/1 Jace, southern Spain 102/1 Jaffa 94/2 Jaffa 118/1, 119/2, 145/3 Jagiellon dynasty 106, 147 Jahangir, Mughal Emperor 145, 145 Jaina, Mesoamerica 33/4, 84/2 Jainism 44, 47, 248 Jaipur 194/1 Jakarta see also Batavia 1500–1790 119/2 since 1914 251, 251/3, 281/4 Jalalabad 29/3 Jalon 204/1 Jamaica 1492-1780 120/1, 122/1, 125/2, 127/2, 130/1 1300–1910 190/1, 193/3 since 1945 247, 247/3 James, I King of England, VI King of Scotland 147 Jamestown, Virginia 130/1 Jämtland Harjedalen 150/1 Jankau, Battle of (1646) 159/2 Janissaries 142, 178, Japan to AD 600 19, 19/4, 44/2 618–907 72/1, 73, 73/4 907–1600 87, 87/4 since 1945 252–53, 253/3 car ownership and production 1990s 282 282/1 China 1800-1911 198, 198/1, 199, 199/2 China 1894-1944 225 China 1894–1944 225 colonies 1880–1939 208/1, 209, 246/1 computer ownership 283/3 distribution of wealth 278 economy since 1945 272, 272/1, 273 European activity 1500–1790 117/1, 118, 118/1, 119/2, 119/3, 131/1 Great Depression 1929–33 229 Corres Netional Parchet 1005 272/2 Gross National Product 1995 278/1 manufacturing output since 1960 253, 253/2 Meiji period 1867–1937 200–1 migration 1500–1914 211, 211/2 oil crisis 1973–74 272/2 oil crisis 1973-74 272/2 population 1800-1900 211/1 population since 1950 252, 252/1 religion 600-1500 62, 62/1, 63, 63/3 standard of living since 1945 278 Taiwan 1792-1914 197/2 Tokugawa period 1600-1867 140-41 trade 1870-1914 209 trade 1980 273/3 trade with East Asia 1995 253/3 trade with Ming China 1368–1644 138/1 war in Asia 1931–45 232, 233, 234–35, war in Asia 1931–4 234/1, 234/2 Jargampata, Peru 35/3 Jarmo 18/2, 19/3 Jarvis Island 246/2 Jasalmer 144/2 Jassy 158/1, 173/3, 175/4 Jaunpur 89/4, 144/1 Java to AD 600 19/4, 26/1, 44/2, 52/2 500–1500 64/2, 65 1750–1914 196, 196/1, 197, 197/2 since 1914 234/2, 251/3 Since 1914 2342, 251/3 European activity 1500–1790 118/1, 119/2, 119/3, 131/1 Ming China 1368–1800 139/2 religion 600–1500 62/1, 63/3 Java Sea, Battle of the (1942) 234/2 Java War (1825–30) 196, 196/1 Jayavarman II 64, 64/2 Jayawardene, Junius 249 Jazira 88/2 Jebel el Tomat 22/2 Jebel Uweinat 22/1 Jedda/Jeddah see Jiddah Jedisan 142/1, 178/1 Jefferson, Thomas 165, 182 Jelling 79, 79/5 Jena 134/1 Jena, Battle of (1806) 167/2

Jenne-jeno 23, 23/3, 80, 81/3 Jericho 18/2, 19/3 Jerusalem to AD 500 36/1, 38, 44/1, 45/3, 45/4 527-1025 67/3 1095-1291 94-95, 94/1, 94/2, 95/3, 95/4, 98/1 since 1914 219, 219/1, 260, 261/2, 261/3 Jerusalem, Kingdom of 95/5 Jessore 280/2 Jesuits 155 Jesus Christ 45 Jews 44/1, 45, 45/3, 211/2, 231, 233, 233/2, 260, 261/2, 261/3 Jiangmen 199/2 Jiangxi province 224 Jiangzhai 19/4 Jianshui 199/4 Jiashan 31/3 Jibal 69/2 Jiddah 68/1, 104/1, 139/2 Jihua Shan 44/2 Jilan, Middle East 69/2 Jilin 254/1, 255/2 Jilin, Battle of (1948) 225/2 Jilong 198/1 Jin dysnasty 86, 87, 87/2, 98/1, 99 Jinan 31/3, 254/1, 255/2 Jincamoco, Peru 35/3 Jingdezhen 138/1 Jinzhou 225/2, 255/2 Jinjang 138/1, 199/2, 199/4, 255/3 Jochi 99 Jodhpur 144/2 Jodanesburg 257/3 Johannesburg 257/3 Johannesburg, Battle of (1900) 206/2 John N, King of England 93 John VI, King of Portugal, 191 Johnston Island 246/2 Johore 119/2 Jolo, Philippines 196/1, 197/2 Jolo 7007, 1907, 1907, 1972 Jolof 204/1 Jordan 246/2, 260, 260/1, 274/1, 277/3 Joseph II, Holy Roman Emperor/Emperor of Austria 174 Juan Carlos, King of Spain 239 Jubaland 230/1 Judah see also Judea 38, 38/2, 39, 45/3 Judaism to AD 600 44/1, 45 600–1500 62, 62/1 since 1914 231, 260/1, 269/2 Judea see also Judah 54, 55/1 Jülich 154/1 Julius Caesar see Caesar, Julius Junín, Peru 25/4 Junín, Battle of (1824) 190/2 Jurchen 86, 87, 87/2 Jurjan 69/2 Justinian, Byzantine emperor 66, 66–67/1 Jüterbog, Battle of (1644) 159/2 Jutes 56/2 Jutland, Battle of (1916) 218/1, 219 Juxtlahuaca, Mesoamerica 32/1

## K

Kaarta 204/1 Kabat, Mesoamerica 84/2 Kabat, Mesoamerica 84/2 Kabat, Mesoamerica 84/2 Kabul 104/1, 144/1, 144/2, 145/3 Kaegyong 87, 87/3 Kaesong 87, 87/3 Kaesong 87, 87/3 Kagoshima 141/2, 141/3, 200/1, 252/1 Kai Islands 119/2, 196/1, 197/2 Kaifeng 86, 86/1 Kaifeng Battle of (1948) 225/2 Kairouan 68/1 Kaiser Wilhelmsland 197/2, 208/1, 211/1 Kaisang 52/2 Kalinga 40, 46/1, 46/2 Kalinga 40, 46/1, 46/2 Kalining rad see Königsberg Kalmar, Union of (1397) 106, 106/1, 147, 150 Kalsya 158/1 Kaluga 181/3 Kalundu 23/4 Kamakura 87

Vikings 800-1100 78, 78/1, 78/2

Kamenets, Siege of (1672) 158/1 Kamenskoye 51/4 Kamerun Ramerun see also Cameroon 206/1, 210/1 Kaminaljuyu, Mesoamerica 32/2, 33/4 Kamloops 188/2 Kanara 194/1 Kamara 194/1 Kanauj 47/3 Kanauj 47/3 Kanazawa 200/1 Kanchipuram 44/2, 47/3, 47/4 Kandahar 144/1, 144/2 see also Alexandria (Kandahar) Kane 52/1 Kane 52/1 Kanem 136/1 Kanem-Borno 80–81, 80/1 Kanesville 183/3 Kangzhu 51/4, 53/1 Kaniskapura 47/3 Kano 80, 81/3, 20/1 Kansas 182/1, 184, 184/2 Kansas City 183/3, 187/3 Kansas-Mebraska Act (1854) 184 Kaohsiune, Taiwan 254/1 Kansas-Nebraska Act (18 Kaohsiung, Taiwan 254/1 Kapilavastu 44/2, 47/3 Kapisha 53/1 Kapisi 47/3 Kapwirimbwe 23/4 Kara Kum culture 50/1, 50/2 Karabakh Karabakh see also Nagorno-Karabakh 143/1, 179/1 Karachey-Cherkessia 263/2 Karachi 208/1, 281/4 Karachi 20871, 281/4 Karafuto 208/1 see also Sakhalin Karaganda 223/3 Karagwe 204/1, 205 Karako 19/4 Karakorum 104/1 Karaman 97/4 Karanovo, Southeast Europe 20/1 Karaoglan 37/3 Karheri 47/4 Karlovy Vary 90/1 Kars 67/1 Karwa, Peru 34/1 Kasanje 136/1 Kaschau 158/1 Kashgar 44/2, 47/4, 53/1 Kashmir shmir 750–1450 62/1 1526–1765 144/4, 145/3 1846–1914 194/2, 195/3 since 1947 249, 249/3 Kasimbazar 144/2 Kasonga 204/1 Kassite Empire 36 Kasthanaea 41/3 Katanga 257 Kathiawar 194/1 Katsina 81/3 Katuruka 23/3, 23/4 Kausambi 47/3 Kaveripattinam, southeast India 47/3, 47/4, 5.3/1 Kawasaki 200/1, 252/1 Kaya 73/3 Kaya-san 44/2 Kazakhs 180/1 Kazakhstan 236, 236/2, 237/3, 262/1, 268/1 Kazan Kazan 1462-1795 148, 148/1, 148/2 1917-39 222/1, 223/3 revolution 1905-7 181/3 Kebara 18, 18/1 Kedari 119/2, 119/3, 196/1 Kediri 64/2, 65 Kemal, Mustafa see Atatürk Kemerovo 223/3 Konnodu, John F 243 Kennedy, John F 243 Kentucky 182/1, 184/1, 184/2, 185/3 Kenya to 10,000 BC 16/1 Commonwealth of Nations since 1945 247/4 democracy since 1939 256/2 education 1995 279/3 female suffrage 270/1 independence 1963 246/2, 256/1, 257 population growth since 1945 274/1 since 1939 257 trade 1980 273/3 Kepler, Johannes 134 Keraits 62/1 Kerch 158/1 Kerguelen Island 247/2 Kerksdorp 257/3 Kermadec Islands 246/2 Keta 137/2

Khabarovsk 223/3 Khairpur 194/2 Khandesh 145/3, 194/1 Khania 37/3 Khanty 180/1 Kharbar 68/1 Kharga 22/1, 22/2, 81/3, 83/2 Kharkov 181/3, 222/1, 223/3 Khatam 47/4 Khavelitsha 257/3 Khazar Empire 69/3 Khazaria 62/1 Khazars 71/3, 76–77, 77/3 Kherson see also Cherson149/3 Khirokitia 19/3 Khitan 72/1, 86, 86/1, 87 Khiva, Khanate of 142/2 Khlong Thom 53/1 Khmer Empire 62/1 Khmers 500–1500 64, 64/2 1792–1860 196/1 Khocho 44/2 Khoi 136/1 Khon 136/1 Khomeini, Ayatollah Ruhollah 261 Khotan 44/2, 53/1 Khrushchev, Nikita 236, 236 Khulna 280/2 Khurasan 69/1, 69/2, 88/2 Khurasan 69/1, 69/2, 88/2 Khuzistan 88/2 Khwarazm 69/2 Khwarazm-shahs 88/3, 98-99, 98/1 Kiel 134/1, 232/1 Kiet Siel 108/1 Kiev 527–1100 67/3, 70, 71/3, 71/4, 78/2 1207–79 98/1, 98/2, 99 1618–80 156/1 1905–7 181/3 1917–39 172/2, 222/1, 223/3 Kievan Empire 71/4 Kikuyu 136/1, 204/1 Kilkenny 156/1 Kiltia, Black Sea 158/1 Kilwa 82, 83, 83/2, 204/1 Kilwa Kisiwani 118/1 Kimberley 257/3 Kinai, Japan 73/4 Kinburn 158/1 King, Martin Luther 241 King William's Town, South Africa 257/3 Kings Lynn 91/3 Kingston, Jamaica 208/1 Kinishba 108/1 Kintampo 22/2 Kipehaks 88/3 Kiribati 246/2, 247/4 Kirman 69/1, 69/2 Kish 29/3 NSN 29/3 Kishinev 181/3, 222/1 Kitakyushu 252/1 Kitanosho, Battle of (1583) 87/4 Kitchener, Horatio 206, 207 Kition 37/3 Kitsungani 204/1 Kizzuwatna 36/1 Klasies River Mouth 16/3 Knights Hospitallers 95 Knights of St John 97/3 Knights Templar 95, 95/3 Knossos 36/1 Knoxville 185/3 Kobe 200/1, 211/1, 252/1 Kochi 141/2, 141/3 Koguryo 73, 73/3 Kokala 42/3 Kokala 42/3 Kokand 104/1 see also Alexandria Eskhata Kolchak, Alexander Vasilyevich 222/1 Kololo 204/1, 205 Kolozsvar (Cluj) 173/3, 175/4 Komi 180/1, 262/1 Komoro 141/2 Komsomolsk 223/3 Konbuned Purme 196(1, 197 Konbaung Burma 196/1, 197 Kong, West Africa 81/3 Kongo 1367/1, 137
 Königsberg (Kaliningrad) 1350–1500 91/3, 107/4
 1500–1770 129/2, 133/4, 134/1, 135/2, 150/1, 158/1 Koobi Fora 16/1 Koonalda 16/3 Kootenay, Canada 188/2 Koptos, Egypt 52/1, 53 Korea see also North Korea; South Korea to AD 600 19, 44/1, 44/2 618–1400 62/1, 73, 73/3, 73/4, 98/1 1400–1600 87, 87/2, 87/3, 87/4

1800-1911 198/1, 199 Japan 1880–1911 200/3, 201, 208/1, 224/1 Japan 1931–45 234/1 Manchu Qing vassal state 1644–1800 139/3 139/3 population 1800–1900 211/1 Second World War 234/2 Korea, Republic of see South Korea Korean War (1950–53) 242/1, 244, 244/2, 245/1, 252 Kórinthos see also Corinth 102/1 Kortrijk 103/3 Koryaks 180/1 Koryo 73 Koryo dynasty 87, *87/2*, *87/3* Kosovo 105, 264/1, 265, 265/3 Kosovo Polje, Battle of (1389) 97/4, 142/1 Kossuth, Louis 174 Koster 25/2 Koster 25/2 Kostroma 181/3, 222/1 Kosygin, Alexei 236 Kot Diji 29/4 Kota Bharu 234/2 Kotosh, Peru 25/4, 34/1 Koumbi Saleh 80, 81, 81/3 Kourounkorokale 22/1 Kovno 91/3 Kow Swamp 16/3 Kowloon 199/2 Kozelsk, Battle of (1237–38) 99 Kraina 267/3 Krak des Chevaliers 94/2 Krak des Moabites 94/2 Kraków 700-1500 71/3, 71/4, 91/3, 98/2, 102/1, 107/4 107/4 1450-1770 134/1, 158/1 Habsburg Empire 1795-1809 173/3, 174/1, 175/4 industry 1830-1914 170 Second World War 232/1 Kraków, Republic of 172/1 Kraków, Republic of 172/1 Krasnodov 223/3 Krasnodov 223/3 Krasnovodsk 223/3 Krasnovodsk 223/3 Krasnovarsk 148/2, 223/3 Krewo, Union of (1385/6) 106/1 Kronstadt (Brasov) 222/1 Kronstadt (Brasov) 222/1 Krzemionki 20/1 Krzemonki 2011 Kuala Lumpur 251/3 Kuba 136/1, 204/1 Kuban 149/3 Kublai Khan see Qubilai Khan Kublai Khan see Qubhai Khan Kubota 141/2 Kucha 44/2, 53/1 Kuching War 234/2 Kuchuk-Kainarji, Treaty of 178–79/1 Kufa, Mesopotamia 69/1 Kufra, northeast Africa 81/3, 83/2, 204/1 Kukawa 81/3 Kul Oba 51, 51/4 Kultepe 36/1 Kumamoto 141/2, 200/1, 252/1 Kumaon 194/2 Kumsong 73, 73/4 Kunisong 13, 134 see also Kyongiu Kung Fu Tzu see Confucius Kunlun Shan 50/2 Kunming 199/4, 224/1, 254/1, 255/3 Kuntur Wasi, South America 25/4, 34/1 Kuomintang 224–25, 225/2 Kunant 19/2 Kupang 119/2 Kurdistan 143/1, 221/3 Kurds 1500-1683 142/2, 143 1920-22 179/4 since 1945 260/1, 261, 261/4, 269/2 Kurse 200/1 Kursk, Battle of (1943) 233 Kursk, Battle of (1943) 243 Kursk, Ba Kurds see also Nubia 30, **30/1** Kushan Empire 46, 46/1, 46/2, 51, 51/4, 53, 53/1 Kusinagara 44/2, 47/3 Kutei, Borneo 52/2, 53/1 Kuwait First World War 219/1, 221/3 Human Development Index 1994 279/2 infant mortality rate 1990–95 277/3 Iraqi invasion 1990 242/1, 261, 261/4, 266/1 oil crisis 1973–74 272/2 Ottoman Empire 1683–1899 179/1 population growth since 1945 274/1 since 1945 260/1

Kuybyshev 223/3 Kuzbass 223/3 Kuznetsk 148/2 Kwajalein 235/3 Kwale 23/3, 23/4 KwaMashu 257/3 Kwangiu-mok 87/3 Kwangiu-mok 87/3 Kwangiu-mok 87/3 Kwangiu 257/3 Kyonogiu 40/2 Kyoto see also Heian 907-1600 87 1600-1867 141/2, 141/3 1800-1930 200/1, 211/1 1995 252/1 Kyrgyzstan 236/2, 262/1 Kythera 41/3 Kyozl Kum culture 50/1

## L

L'Aquila 103/2 La Chausée-Tirancourt 20/1 La Coruña 152/1, 172/2 La Coruña 152/1, 1/22 La Coruña, Battle of (1809) 166/2 La Estanqueria, Peru 34/2 La Ferrassie 17/2 La Galgada, Peru 34/1 La Marche, County of 92/1 La Mina, Peru 34/2 La Pampa 34/1 La Paya 110/1 La Paz, Bolivia 190/2, 227/1 La Plata 123/3 La Puerta, Battle of (1818) 190/2 La Quemada 85/3 La Rochelle 155/3 La Spezia 232/1 La Tene 21/4 La Venta, Mesoamerica 32/1 La Victoria, Mesoamerica 24/3 Labra, Mesoamerica 84/2 Labrador 78/1 Labuan 196/1, 197/2 Labwe 19/3 Lacanha, Mesoamerica 84/2 Laconia 41/3 Lade 42/1 Lade 42/1 Ladysmith, Siege of (1899–1900) 206/2 Laetoli 16, 16/1 Lagos 130/1, 208/1 Lagos 130/1, 208/1 Lagost 230/1 Lahore 104/1, 144/1, 144/2, 145/3 Lahun 37/2 Lajos II, King of Hungary 147 Lake Besaka 22/2 Lake Kerinci 52/2 Lake Mungo 16/3 Lake Superior 188/2 Lake Titicaca 35, 121/4 Lake Trasimene, Battle of (217 BC) 54 Lake Turkana 22, 22/1 Lake Winnipeg 188/2 Lakshmikäntapur 280/2 Lalibela 82 Lambera 82 Lama Negro, Peru 34/2 Lamanai, Mesoamerica 84/2 Lambayeque 34/1 Lamoka 25/2 Lan Chang 65/3 Land of Punt 53 Lander, J 205/3 Lander, Richard 205/3 Lands of the Generality 153/2 Landsberg 159/2 Langses 75/4, 92/1, 158/1 Languedoc 93/5, 100 Langweiler, northwest Europe 20/1 Langxi 225/2 Lankasuka 64/1 L'Anse aux Meadows 78, 78/1 Lanzhou 104/1, 254/1, 255/2, 255/3 Lao-tze 45 Laodicea 67/3 Laoguantai 19/4 Laon, northern France 75/3, 92/1 Laos >8 1800–1914 197/2, 199/2 since 1914 242/1, 247/2, 250/1, 251/3, 268/1, 279/2 Laotian Crisis (1960–62) 242/1, 245/1 Lapland 150/1 Laredo, northern Spain 152/1

Larissa 67/3 Larsa 36, 37/1 Las Bocas, Mesoamerica 32/1 Las Haldas, Peru 34/1 Las Limas, Mesoamerica 32/1 Las Vegas 25/4 Lascaux 16/3 Latakia 94/2 Latin America tin America 1400 BC-AD 1000 25, 25/4, 34–35 500–1500 84, 84/1, 110, 110/1 1770–1830 190–91 1830–1914 192–93, 193, 193/3 1914–45 226–27, 227/2, 228, 229/3 since 1945 258–59, 273, 280, 280/3 colonies 1939 246/1 democracy since 1914 268/1 European exploration 1450–1600 116/1, 116/2, 117 116/2, 117 foreign investment in 1914 209/2 foreign investment in 1914 209/2
 immigration 1500–1914 211/2
 population 1700–1900 210/1
 Spanish colonization 1492–1780 120/2, 121/4, 122–23, 122/1, 122/2
 Spanish colonization 1500–1780 122/1, 122/2 122/2 Latin Empire 96/2 Latin War (498–493 BC) 54 Latvia 1945-89 236/1, 236/2, 238/2 fascism 1921-39 231/4 First World War 220/2, 221, 222/1 Great Depression 1929-33 228/2, 229/3 Second World War 232/1, 233/3 since 1989 262/1, 270/2 since 1989 262/1, 270/2 Lauenburg 157/3 Laurentide ice sheet 24/1 Lauricocha, South America 25/4 Lausanne, Treaty of (1923) 178–79/1, 179, 220/2, 221/3 Lava Beds, Battle of (1872–73) 183/4 Le Havre 170 Le Mans 232/1 League of Nations 220, 221, 246/1, 268 League guidane 52/2 Lebanese Civil War 260–61, 266/1 Lebanon Lebanon 1920 179/1, 221/3 since 1945 246/2, 260–61, 260/1, 266/1 Lebowa 257/3 Lechfeld, Battle of (955) 77, 77/4, 90/1 Lee, Robert E 185 Leeds 133/4, 210/1 Leeward Islands 127/2, 130/1 Lefkandi 37/3 Letikandi 3//3 Legnano, Battle of (1176) 90/1 Leicester 93/4 Leichhardt, Friedrich 202/1 Leiden 103/3, 128/1, 134/1, 135, 135/2 Leiden 103/3, 128/1, 134/1, 135, 135/2 Leipzig 1350-1500 107/4 1500-1770 132/3, 134/1, 135, 135/2 1800-1914 170, 210/1 20th century 223/2, 264/1 Leipzig, Battle of (1813) 167/2, 177 Lęki Male 21/3 Lemberg (Lvov) 173/3, 175/4 Lendyal southeast Europe 20/1 Lengyel, southeast Europe 20/1 Lenin, Vladimir Ilyich 222–223, 222 Leningrad 223/3 see also Petrograd; St Petersburg Lens, Battle of (1643) 153 León 101/3 León, Kingdom of 92/2, 94/1 León-Castile, Kingdom of 92/3 Leopold II, Holy Roman Emperor 174 Leopola II, Roiy Koman Emperor Leopola VI, Duke of Austria 95/5 Lepanto 97/4 Lepanto, Battle of (1571) 142/1 Leptis 23/3, 40/2 Leptis 23/3, 40/2 Lerida, northeast Spain 134/1 Leopon 97/4 14/2/1 Lesbos 97/4, 142/1 Lesotho 246/2, 247/4, 256/1, 256/2 see also Basutoland Lesser Antilles 130/1 Lesser Armenia 88/3 Lesser Wallachia 174/1 Lethbridge, Canada 188/2 Letts 62/1 Leubingen 21/3 Leucosia 67/1 Leuke Kome, Red Sea 52/1 Leuthau, Battle of (1758) 157/3 Leuven 103/3 Levant 18, 38 Leventina 155/2 Lewes, England 79/4 Lewis, Meriwether 182, 183/3 Lexington, Battle of (1775) 164, 165/3 Leyden, Siege of (1574) 158/1

Leyte 196/1, 197/2, 235/3 Leyte Gulf, Battle of (1944) 235/3 Lianøzhu 19/4 Lianyungang 255/3 Liao state 86, 86/1, 87 Liaoxi 49/4 Liberia 210/1, 256/2, 266/1 Libya 630–1000 68/1 1880–1914 206/1, 208/1 1880–1914 206/1, 208/1 1914–45 218/1, 230/1, 232/1 since 1945 260/1 education 1995 279/3 independence 1951 246/2, 256, 256/1 infant mortality rate 1990–95 277/3 migration 1918–98 275/3 oil crisis 1973–74 272/2 political system since 1939 256/2 population growth since 1945 274/1 women in employment 1990s 270/2 Lichtenburg 177/4 Lichtenstein 238/2 Lichtenstein 238/2 Liège 74/2, 103/3, 105/2, 135/2 Liègnitz (Legnica) 98/1, 98/2, 99 Liepaja 18/3 Lier 103/3 Liling 31/3 Lille 103/3, 133/4, 232/1 Lima 122/2, 190/2 Lima-Callao 227/1 Limburg 103/3 Limerick 93/4 Limoges 166/1 Limousin, Viscounty of 92/1 Linares 102/1 Lincoln, Abraham 184 Lindenmeier 24/1 Lindisfarne 78/2 Lindow Moss 21/4 Linear A 36 Linear B 36 Lingen 157/3 Lingsa Arch 197/2 Lingshou 31/3 Linqing 138/1 Linyi 52/2 Linz 134/1, 173/3 Linzi 49/4 Lipovets 158/1 Lippe 154/1 Lippe-Detmold 177/4 Lippeham 74/2 Lisbon 1300–1500 102/1, 105/2, 107/4 1300–1900 172/2, 210/1 centre of learning c. 1770 134/1 colonial trade c. 1770 130/1 industrial economy 1650–1750 129/2 population 1600–1800 128/1, 132/2, 132/3 133/4 132/3.133/4 revolts 1618-80 156/1 silver trade 1650–1750 131/2 Spanish Road 152/1 Lisht 37/2 Literacy since 1945 271, 278-79, 279/3 Lithuania see also Poland-Lithuania 750–1450 62/1, 91, 91/3, 106 1500–1795 146, 146/1, 149/3, 150/1, 151/2, 151/5 1945–89 236/1, 236/2, 238/2 fascism 1921–39 *231/4* First World War *220/2*, 221 Great Depression 1929–33 228/2, 229/3 Russian Revolution 1917–39 222/1 Second World War 232/1, 233/3 since 1991 262, 262/1 Little Big Horn, Battle of (1876) 183/4 Little Entente 221/4, 231 Little Salt Spring 24/1 Liu Bang 48-49 Liu Shaoqi 254 Liudolfing dynasty 90, 90/1, 91 Liverpool 133/4, 169/2, 210/1, 232/1 Livingstone, David 205/3 Livonia c.1360 91/3 1500-1795 146/1, 150, 151, 151/4 Reformation 1526–1765 154/1 Russia 1462–1795 148, 149 Sweden 1500–1700 150/1, 151/2 Livorno 133/4, 173/3 Lixus 38/3 Lixus 36/5 Lloyd George, David 220 Llyn Cerrig Bach 21/4 Loango 136/1 Lobi 81/3 Locri, southern Italy 40/2 Locris, Greece 41/3 Lodeve, Viscounty of 1050 92/1

Lodi, Battle of (1796) 167/2 Lodi, Ibrahim 144 Lodomeria 151/5 Lódz 210/1 Loulards 106, 107/3 Lombard League 90 Lombards 56/1, 57, 57/4, 76/1, 76/2, 77 Lombardy 500–1360 74/2, 75, 90, 90/1, 100/1 1500–1500 74/2, 75, 90, 90/1, 100/1 1500–1600 147 1815–70 174, 175, 175/2, 176, 176/2 Lombardy and Venetia, Kingdom of 176/1 Lombok 119/2, 197/2 Londinium 54/1, 55/2 London 800–1100 78/2, 79/3 1000–1500 93/4, 102, 102/1, 105/2, 106/1, 107/4 centre of learning c.1770 134/1 growth and development 1600-1700 132-33, 133/5 industrial economy 1650–1750 *129/2* population 1500–1800 *128/1*, *132/2*, *132/2*, *132/3*, *133/4*, 168 population 1800–1900 *210/1* science and technology 1500-1700 134, science and technology 1500–1700 134, 135, 135/2 silver trade 1650–1750 131/2 since 1914 232/1, 274, 281/4 London, Treaty of (1915) 178–79/1 Long Island, Bahamas 193/3 Long Island, United States, Battle of (1776) 145/2 165/3 Long March, China (1930-36) 224/1 Long, Stephen Harriman 182, 183/3 Longlier 74/2 Longzhou 199/2 Longzhou 199/2 Lord Howe Island 247/2 Lorraine 1490–1700 146/1, 147, 153/2, 157/2 1815-71 177, 177/4, 216 since 1914 220 Lorseh 74/2, 75/3 Los Angeles 187/3, 274, 281/4 Los Millares, southern Spain 20/1 Lothal 29, 29/4 Lothal 29, 29/4 Lotharingia 90, 90/1 Louis I (the Pious), Frankish emperor 75 Louis II, King of Hungary 153 Louis IX, King of France 95, 95/5 Louis XIV, King of France 157, 157/2, 174 Louis XVI, King of France 157, J Louis XVI, King of France 166 Louis XVIII, King of France 167 Louis the Pious 75 Louis Philippe, King of France 173 Louisiana 1500-1800 124/1, 125, 125/3, 126, 127/2, 130/1 1800-1900 182, 182/1, 184, 184/1, 184/2, 185/3 Louisiana Purchase 182 Louisville 185/3, 187/3 Loulan 44/2, 53/1 Louvain 79/3, 107/4, 134/1 Lovelock Cave 25/2 Lowasera 22/1 Lowell Francis 187 Lower Burma 197, 197/2 Lower Canada 188, 188/1, 189 Lower Canada 188, J Lowry Ruin 108/1 Loyalty Island 247/2 Loyola, Ignatius 155 Lozi 136/1 Luanda 137, 204/1 Luba 136/1 Lübeck 1300-1500 91, 91/3, 102/1, 105/2, 106/1, 1000–1300 91, 91 107/4 1650–1750 129/2 1815–71 177/4 Lubusi 23/4 Lucea 75/3, 103/2, 147/3, 176/1, 176/2 Lucknow 194/2, 211/1 Lugansk 223/3 Lugdunum 54/1 Luhun people 31/3 Lukka 36/1, 37/3 Lukka 36/1, 3//3 Lumbini 44/2 Lund 79/5, 134/1 Lunda 136/1, 204/1 Lundenwich 75/4 Luoyang 1100 BC-AD 500 48, 53/1 500–1500 72/2, 104/1 1976 254/1 Luoyang, Battle of (1948) 225/2 Luristan 143/1, 179/1 Lusatia 152/1, 153/3

Lüshun 198/1

Lusitania 54/1

Luther, Martin 154 Lutheran Reformation 1526-1765 146-47 Lutheranism 154-55, 154/1 Lützen, Battle of (1632) 151/2, 153/3, 158/1, 159/2 Luxembourg 950-1500 90/1, 103/3 1490–1700 *153/2* 1700–1914 *171/3*, *172/1*, *177/3* 1914-45 218/1, 220/1, 220/2, 233/3 since 1945 238/2, 272/1, 273/3, 278/1, 279/2 279/2 Luxembourg dynasty 90/1, 106, 106/1 Luxemburg, Rosa 223/2 Luxeuil 75/3 Luxor see Thebes, Egypt Luzern 90/2, 155/2 Luzhou 199/4 Luzon 19/4, 119/2, 196/1, 197/2 Lvov see Lemberg Lyavlyakan 50/1 Lycandus 67/1 Lycia 55, 55/1 Lydenburg 23/4 Lydford 79/4 Lydia 41/3, 42, 42/1 Lyng 79/4 Lyons 500–1500 75/3, 92/1, 102/1, 107/4 to AD 600 45/4 1789-1900 166/1, 173/3, 210/1 1789-1900 1667, 1733, 2107 industrial economy 1650-1750 129/2 population 1500-1800 128/1, 132/1, 132/2, 132/3, 133/4 Reformation 1526-1765 155/3 revolts 1618-80 156/1 Lysimachus 43/4

Maastricht 103/3 Macassar (Ujung Padang) 65/3 Macassar-Gowa, Sultanate of 65/3 Macassar-Gowa, Sultanate of 65/3 Macau (Macao) see also Aomen 1450–1790 117/1, 118, 118/1, 119/2, 131/1, 138/1 1792–1914 196/1, 199/2, 208/1 since 1999 247, 247/2 Macdonald Island 247/2 Macdonald Macedonia 750–400 BC 41/3, 41/4 e.1025 66/2 1683–1913 178/1 Hellenistic civilization 600-30 BC 42/2, 42/3.43 Roman Empire 500 BC-AD 400 54, 54-55/1 54-55/1 since 1913 217/3 Macedonia, former Yugoslav Republic of since 1989 264/1, 265, 265/3 Macerata 103/2, 172/2 Machaquila, Mesoamerica 84/2 Machu Picchu, Inca Empire 110/1 Mackenzie, Alexander 188, 188, 188/2 Mâcon 93/5 Mâcon, County of 92, 92/1 Macquarie Island 247/2 Madqaascar 500–1500 82, 82/1, 83/2 1450–1770 117/1, 130/1 1700–1914 206/1, 208/1, 210/1 since 1939 246/2, 256/1, 256/2, 277/3, 280/3 Madain 69/1 Madaripur 280/2 Madeira 204/1, 246/2 Madingo-Kayes 23/3 Madras 1500–1790 119/2, 119/3, 131/1, 131/2, 144/2, 145/3 1770–1914 194, 195/3, 208/1, 211/1 1930s 248/1 Madrid 1350-1500 107/4 1500-1800 128/1, 132/2, 132/3, 134/1, 1500-1800 128/1, 132/2, 132/3, 13 146/1, 156/1 1800-1900 133/4, 210/1 1936-39 231, 231/3 Madurai 47/3 Maes Howe, British Isles 20/1 Mafeking, Siege of (1899-1900) 206/2 Mafe Island 83/2 Magadan 223/3 Magadha 46, 46/1, 62/1 Magan 28, 29/3 Magdeburg 950-1500 90/1, 91/3, 107/4

156/1, 158/1 1848–49 173/3

1500-1700 135/2, 157/3, 159/2 Magdeburg, Siege of (1629/31) 158/1 Magellan, Ferdinand 116-17/1, 116/2 Magenta, Battle of (1859) 176/2 Maghreb 62/1, 68/1 Magnineburgh 23/2 Magnitogorsk 223/3 Magyars 500–1356 67/1, 67/3, 70, 76–77, 77/3, 77/4, 91 1900 175/3 Mahagama 44/2 Mahathir bin Muhammad 251 Mahayana Buddhism 44/2, 63/3, 65 Mahdists 206/1 Mahismati 47/3 Maijdi 280/2 Mailhac 21/3 Mailhac 21/3 Maine, United States 182/1 Maine, County of, France 92/1 Mainz 500–1500 75/3. 90/1. 102/1. 107/4 500-1500 75/3, 90/1, 102/1, 107/4 1526-1700 134/1, 154/1 Maipó, Battle of (1818) 190/2 Majapahit Kingdom 65, 65/3 Maji-Maji 206/1 Majorca 38/3, 92/3, 105/2, 152, 152/1 Makasar, Celebes 118/1, 119/2, 196/1, 234/2 234/2 Makran 53, 53/1, 69/1, 69/2 Makwe 22/1 Malabar 194/1 Malabar Coast 1500-1790 118/1, 119/3 Malaca, southern Spain 38/3, 40/2 see αlso Málaga Malacca 750-1450 62/1 1500–1790 118, 118/1, 119/2 1792–1860 196/1 Malacca, Sultanate of 1200-1450 65/3 Málaga 102/1, 156/1 see also Malaca Malaga, Battle of (1704) 174/1 Malagasy 206/1 Malang 251/3 Malao 52/1 Malawi 246/2, 247/4, 256/1, 270/2, 278/1 Malaya 1800-1914 197/2, 208/1, 211/1 since 1914 229/3, 234, 235, 250 Malayan Emergency 244, 245/1 Malaysia Commonwealth of Nations since 1945 247/4 democracy since 1914 268/1 employment patterns since 1914 2007 employment patterns since 1965 250 independence 1957 247/2, 250/1 Japan 1995 253/3 migration 1918–98 275/3 since 1920 251 since 1920s 251/3 trade 1980 273/3 urban population 1990s 251/3 Malvinas see Falkland Islands Male 139/2 Mali 20th century 246/2, 256/1, 256/2 500–1500 62/1, 80/1, 81 Malik Shah 88, 88/2, 94 Malinaleo 111, 111/3 Malindi 118/1, 130/1, 139/2 Malis 41/3 Mallia 36/1 Malmö, southern Sweden 158/1 Maloyaroslavets, Battle of (1812) 167/2 Maloyaroslavets, Battle of (1709) 158/1, 159, 174/1 Mal'ta 16/3 Malta 1154–1300 101, *101/4* 1556–1618 *152/1* since 1914 232/1, 246/2, 247/4 Malwa 89/4, 145/3 Mambava 196/1 Mamluk Empire 89, 89/5, 95, 98/1, 99, 99/3 Managua 226/1 Manchan, Peru 35/3, 84/1 Manchester ncnester 1750–1900 169/2, 172/2, 210/1 Second World War 232/1 Manching 21/4 Manchu Qing Dynasty (1644–1911) *131/1*, 139, 198–99 Manchukuo (Manchuria) 200/3, 201, 224/1, 234/1, 235/3 Manchuria 1368–1800 138/1, 139, 139/3 1800–1937 180, 180/1, 199/2, 200/3, 201 1931–45 224/1, 225, 234, 235 Manco, Inca Emperor 121 Mandalay 196/1, 251/3 Mandan, northern USA 183/3 Manda people 183/4 Mande 136/1 Mandela, Nelson 257, 257 Mangalore 118/1, 130/1 Manichaeism 62/1 Manila 1650–1770 131/1, 131/2 1792–1914 196/1, 197/2 since 1914 234/2, 251, 251/3, 281/4 Manipur 195/3 Manis 24/1 Manitoba 189, 189/3 Mannheim 159/2 Mansfeld 157/3 Mansfeld, Ernst von 159/2 Mansi 180/1 Mantinea, Battle of (418 BC) 41/4 Mantua 74/2, 103/2, 147/3 Mantua, Battle of (1796) 167/2 Manzhouli 255/3 Manzikert, Battle of (1071) 88, 88/1, 96, 96/1 Mao, West Africa 81/3 Mao, west Africa 8/J/3 Mao Zedong 224, 224/1, 244, 254, 255, 256 Maori Wars (1860–72) 202 Maoris 27, 202, 203, 203 Maracaibo 190/2 Maranhão 122/2 Maranhão 122/2 Maratha Confederacy 194, 194/1 Marathas 145, 145/3 Marathon, Battle of (490 BC) 41, 41/3 Maravi 130/1 Marburg 134/1 Marburg 134/1 Marchand, Jean–Baptiste 205/3 Marchfeld, Battle of (1278) 90/1 Marco Polo see Polo, Marco Marcomannic War 56 Marengo, Battle of (1800) 167/2 Marhashi 29/3 Mari *36/1* Maria Theresa, Empress of Austria 174, 174 Marianas 10,000 BC-AD 1000 26 c.1770 131/1 since 1914 201, 234/2, 235/3, 242/1, 247/2 Marie Galante 193/3 Marienburg 91/3 Marignano, Battle of (1515) 158/1, 159 Marinids 89/5 Mark, Germany 152/1 Marksville 25/2 Marmoutiers 154/1 Marne, Battles of 218, 219/2 Maronites 269/2 Marqasi 36/1 Marquesas 26/1, 27, 117, 246/2 Marrakech 204/1 Ma'rrat An-Nu'man 94/2 Marseilles to AD 600 45/4 1100-1300 101/4, 102/1 1100–1300 10/4, 1021 1789–1900 166/1, 210/1 fortifications 1450–1750 158/1 industrial economy 1650–1750 129/2 population 1600–1800 128/1, 132/2, 132/3, 133/4 revolts 1618–80 156/1 Marshall Islands 201, *234/2*, *235/3*, *247/2* Marshall Plan 239, 244, 272 Martaban 65, 65/3, *196/1* Martinique 125/2, 127/2, 193/3, 247/3 Marugame 141/2 Maruyama 18/1 Maryland 1500–1770 124, 125, 126, 127 1861–65 184, 184/2, 185/3 Masada 45/3 Masat 36/1, 37/3 Mascarenhas, Pedro de 117/1 Maseha 53/1 Mashhad 104/1 Mashona 206/1 Massa 103/2, 176/1, 176/2 Massachusetts 182/1 Massagetae 51/4, 53/1 Massawa 204/1 Massilia 40/2 Masulip, eastern India 53/1, 118/1, 119/2, 131/1, 144/2, 145/3 Mataram 64/2 Mathura 44/2, 47/3, 47/4, 53/1 Matola 23/4 Matsue 141/3 Matsumae 141/2 Mau Mau movement 257 Mauretania 54/1, 55, 55/3 Mauretania Caesariensis 54/1

Mauretania Tingitana 54/1 Mauritania 206/1, 246/2, 256/1, 256/2, 268/1 Mauritius c.1770 130/1 1880-1914 208/1 20th century 247/2, 247/4, 272/1, 273/3 Mauryan Empire 43, 46, 46/1, 51/4 Mawara Al-Nahr 69/2 Maximilian I, Holy Roman Emperor 152 Maximilian, Ferdinand Joseph, Emperor of Mexico 193 Meanor Andrew An 1500–1780 111, *1* 1980s 269/2 Mayapan 85/3, 111/3 Maykop 51/4 Mazandaran 142/2 Mazarin, Jules, Cardinal 156 Mazghuna 37/2 Mazzini, Guiseppe 176 Meadowcroft, North America 16/3, 24/1 Meaux 155/3 Mecca (Makkah) 68, 139/2 Mechelen 103/3 Mecklenburg 90/1, 91, 153/3, 154/1 Mecklenburg-Schwerin 177/4 Mecklenburg-Strelitz 177/4 Medan 251/3 Medal 251/3 Medellín, Colombia 227/1 Medemblik 75/4 Media 38/1, 42, 43/1 Media 38/1, 42, 43/1 Median Empire 39/4 Medicine Hat 188/2 Medina 68, 68/1 Medina del Campo 102/1 Meerut 44/2 Megaris 41/3 Megiddo 36/1, 37/2 Mehadia, Hungary 158/1 Mehmet II, Ottoman Sultan 97 Mehrgarh 19/3 Meiji period 200–1 Meissen 90/1 Melanesia 26, 26/1, 116/2 Melbourne 202/1, 211/1 Melchiorites 154/1 Melilla 146/1, 158/1, 204, 204/1 Melitene 67/1, 67/3 Mělnik 70/2 Melush a see Indus civilization Melusha see Indus civilization Melville Islands 197/2 Memel 91/3 Memel Territory 220/2, 230/2 Memphis, Egypt 30, 30/1, 37/2, 37/3, 38/3, 42/3 42/3 Memphis, Tennessee 185/3, 187/3 Menado 118/1, 119/2, 196/1 Menat 75/3 Mendaña de Neira, Alvaro de 116–17/1, 116/2, 117 Mendoza, Chile 190/2 Menelaiton 37/3 Menelik II, Emperor of Ethiopia 205 Menes Kinedo Ferret 30 Menes, King of Egypt 30 Mengücekids of Erzincan 88/3 Mengzi 199/2 Menier 22/2 Mennonites 154/1 Mentawai Islands 197/2 Mercia 79/3 Mercosur 273 Merida 102/1, 122/1 Merimde 22/2 Merce 23/3, 30/1, 52/1 Meroe 23/3, 30/1, 52/1 Merovingian dynasty 74, 75 Mersa Gawasis 30/1 Merseburg 90/1 Mersin 37/3 Merta 144/2 Mery 53/1, 69/1 Merv 33/1, 09/1 Mesa Grande, North America 108/1 Mesa Verde, North America 108, 108/1 Mesembria 40/2 Mesoamerica 500–1500 84–85, 110–11 300-1300 64-85, 110-11 7000 Bc-AD 700 24/3, 25, 32-33 Mesopotamia 4000-1800 Bc 28-29, 28/1, 29/3 2000-600 Bc 36, 38-39 500 Bc-AD 400 55 Islam 630-1000 68-69/1, 69 Ottoman Empire 1500–1683 142/2, 143/1 Messembria 67/3 Messenia 41/3 Messina 1300–1500 102/1, 105/2 1500-1800 128/1, 133/4, 134/1, 152/1,

Metaxas, Ioánnes 231/4 Methone 41/4 Metternich, Prince von 174 Metz 400-1500 74/2, 75/3, 76/1, 102/1, 103, 400–1500 74/2, 75/3, 70/1, 102–1, 106/1 1490–1700 147, 147/2, 153/2, 155/3 1789–94 166/1 Metz, Siege of (1552) 158/1 Metztitlan, Mesoamerica 111/3 Mewar 194/2, 195/3 Mexican Revolution (1910–40) 226 Mexican War (1846–48) 182 Mavico Mexico 500-1500 85, 85/4 500-1500 53, 63/4 1780-1910 191/3, 192, 193, 193/3 First World War 226/3 Great Depression 1929–33 229/3 migration 1918–98 275/3 population 1700–1900 193, 210/1 revolution 1910–20 226 Second World War 226/4 since 1945 258, 258/1, 259/2, 259/3, 269/2, 283/3 slavery 1500–1880 126, 127/2 Slavery 1500–1880 126, 127/2 Spanish colonization 1492–1780 116/1, 117, 121, 122, 122/1, 123, 123/3 trade routes 1880–1914 208/1 United States expansion 1824–67 182, 19292 1929 183/3, 193/2 urban population 1920–50 226/1 US influence 1914–45 227/2 Mexico City 1500–1780 122/1 1500-1780 1227 1800-1900 210/1 since 1914 226/1, 274, 281/4 Mexico, Valley of 1400-1540 110-11, 111/4 7000-1200 Bc 24/3 Machinish 16/2 Mezhirich 16/3 Michigan 182/1, 184/2 Micmac 124/1 Micronesia 26/1, 27, 116/2 Micronesia, Federated States of 247/2 Middelburg 103/3 Middel Congo 206/1 Midway, Battle of (1942) 234/2, 235 Midway Islands 246/2 Miesco I of Poland 70 Mihintale 44/2, 47/4 Milan 1350–1500 102, 103/2, 106, 106/1 146/1 147, 147/2, 147 1500–1600 146/1, 147, 147/2, 147/3 air pollution 1990s 281/4 an pointion 1990 2074banking and trade 1350–1500 107/4 Black Death 1347–52 105/2 Charlemagne 9th century 74/2 Christianity to  $\lambda D$  600 45/4 civil unrest 1820–49 *172/2*, *173/3* Habsburg Empire 1490–1797 152, *152/1*, 174/1174/1 Hunnic campaign 5th century 76/1 population 1000–1500 102, 102/1, 103/2 population 1500–1800 128/1, 132/1, 132/2, 132/3, 133/4 population 1800–1900 210/1 Reformation 1526–1765 154/1 Second World War 232/1 urban communities c.1500 103/2 Uman Return 5(158(0) 152/2) urban communities c. IS00 103/2 Milazzo, Battle of (1860) 176/2 Miletus 37/3, 40, 40/2, 42/1 Milk Creek, Battle of (1879) 183/4 Millau, Viscounty of 92/2 Milosevic, Slobodan 264/1 Miller, southeast North America 25/2 Milosevic, Slobodan 264/1 Milton, England 79/4 Milton, England 79/4 Milwaukee 187/3, 210/1 Mimbres Valley 108/1 Mina, South America 25/4 Minamata 141/2 Minamata 119/2, 196/1, 197/2 Minden 74/2, 157/3 Mindoro 119/2, 196/1, 197/2 Ming dynasty (1368–1644) 99, 105, 118/1, 138-39 Minh-mang, Vietnamese Emperor 197 Minneapolis 187/3 Minneapoils 187/3 Minnesota 182/1, 184/2 Minoan civilization 36, 36/1 Minsk 181/3, 222/1, 223/3 Mirabib 23/4 Miran 44/2 Miri 234/2 Misenum 54, 55/2 Miskole see Mohi Mison 52/2, 53/1 Mississippi cultures 500-1500 109/3 state 182/1, 184, 184/1, 184/2, 185/3

Missouri state 182, 182/1, 184/2, 185/3 Missouri Compromise (1820) 184 Mistra 97 Mitannian Empire 37 Mitathal 29/4 Mitau 158/1 Mitla 85, 85/4 Mitia 85, 85/4 Mito 141/2 Mitterberg 21/3 Mitylene 67/3 Mixco Viejo 85/3 Mixtecs 85, 85/4 Miyako 141/2 Moa 196/1 Mobile, Alabama 185/3 Mobile Bay, Battle of (1864) *185/3* Moche culture *34/2*, 35, 84 Modena 1000-1500 102, 103/2 1500–1618 147/3, 152/1 1800–70 172/2, 173/3, 175/2, 176/1, 176/2 Modon 105/2 Moesia 55/3 Moesia Inferior 54-55/1 Moesia Superior 54/1 Mogadishu 500–1500 62/1, 82, 83/2, 139/2 500-1500 62/1, 62, 65/2, 13 1500-1790 118/1, 130/1 Mogador 23/3, 204/1 Mogarten, Battle of (1315) 90/1 Mogilev 181/3 Mogollon people 108, 108/1 Moguntiacum 54/1 Mohács, Battle of (1526) 142/1, 147, 153, 158/1Mohenjo-daro 28/2, 29, 29/3, 29/4 Mohi (Miskole) 98/2 Moji 200/1 Mokha 131/2 Mokha 1372 Moldavia c.1400 106/1 1500-1683 142/1, 146/1, 147 1683-1923 178/1 1945-89 236/1, 236/2 Moldova 262/1, 279/2 Mollwitz, Battle of (1740) 157/3 Molodova 16/3 Moluccas (Maluku; Spice Islands) 1500-1790 117, 118/1, 119/2, 119/3, 131/1 1790–1914 196, 196/1 Mombasa 118/1, 130/1, 139/2, 204/1, 208/1 Monaco 147/3 Monaco 147/3 Mondovi, Battle of (1796) 167/2 Mondsee 75/3 Monemvasia 142/1 Mongke, Great Khan 99 Mongo 136/1 Mongolia 1368–1800 138/1, 139/3 1800–1914 180/1, 199/2, 211/1 Second World War 235/3 Mongols 87, 89, 89/5, 97, 98-99, 138 Monmouth, Battle of (1778) 165/3 Monophysite Christianity 63/2 Monrovia 204/1 Mons, Low Countries 103/3 Mons, Southeast Asia 44/1 Monserrat 193/3 Mont Lassois 21/4 Montana 182/1 Montana 182/1 Montauban 155/3, 166/1 Monte Alban 32/2, 33, 85, 85/4 Monte Alban Empire 32–33, 32/2 Monte Bego 21/3 Monte Verde, South America 24/1 Monte Verde, South America 24/1 Montenegro c.1560 146/1 c. 1560 1467 1900-18 216/2, 217, 217/3, 218/1, 220/1 since 1989 264/1, 265/3 Monterrey, Mexico 122/1, 227/1 Montevideo 122/2, 208/1, 210/1, 227/1 Montezuma Castle, North America 108/1 Montezuma L100 11 122 Montezuma I 110, 111, 120 Montezuma II 111 Montferrat 103/2, 147/3 Montmirail, Battle of (1814) 167/2 Montpellier 1100–1300 92/2, 92/3, 101/4, 102/1 1500-1500 1347, 1553, 1667 1500-1500 1347, 1553, 1667 Montreal, Canada 189/3, 210/1 Montreal, Canada, Battle of (1775) 165/3 Montreal, Kingdom of Jerusalem 94/2 Montreuil 92/1 Montserrat 125/2, 247/3 Monza 75/3 Moravia 400-1360 70, 70/2, 71/4, 90/1

1490-1765 152/1, 153/3, 154/1 1700-1914 174/1, 175/2 Morea, The rea, The see also Peloponnese 1458–81 97/4 1438-81 97/4 1500-1683 142/1, 146/1 1683-1923 172/2, 178 Morioka 141/3 Mormons 182, 183/3 Morocco 1500-1800 136/1 1500-1800 136/1 democracy since 1939 256/2 First World War 218/1 French control 1880-39 206/1 Human Development Index 1994 279/2279/2 independence 1956 246/2, 256/1 infant mortality rate 1990-95 277/3 migration 1950 275/3 population 1700-1900 210/1 Second World War 232/1, 233, 233/2 women in employment 1990s 270/2 Morotai 119/2, 196/1, 197/2, 235/3 Morro de Eten 34/1 Morropon 34/1 Mörs 157/3 since 1914 222/1, 223/3, 263/3, 274, 281/4 Moscow, Battle of (1812) 167, 167/2 Mosquito Coast 125/2, 130/1 Mossi 80/1 Mossi States 204/1 Mostar 267/3 Mosul 69/2 Mosyllon 52/1 Motecuhzoma see Montezuma Mouila 23/3 Moundville, Mississippi 109/3 Mount Mycale, Battle of (479 BC) 41, 41/3 Mount Sinai 67/3 Moush 67/1 Mouzon 75/4 Mozambique 1500–1790 118/1, 130/1 1700–1914 204, 204/1, 206/1, 207, 208/1, 210/1 democracy since 1939 256/2 education 1995 279/3 famines 1981–93 277/4 Gross National Product 1995 278/1 independence 1975 246/2, 256/1, 257 United Nations operation 1992-95 266/1 women in employment 1990s 270/2 Muciri 47/4 Mughal Empire 118/1, 119, 119/2, 144-45, 194 Muhammad, Prophet of Islam 68 Muhammad Ali, Viceroy of Egypt 173 Mühlberg, Battle of (1547) 153, 158/1 Mühldorf, Battle of (1322) 90/1 Muitan 145/3 Muitan 145/3 Mujib-ur-Rahman, Sheikh 249 Mukden see Shenyang Mulhouse 232/1 Multan 144/1, 144/2 Mundigak 19/3, 29/3, 50/1 Munhata 19/3 Munich Munich 950-1360 90/1 1800-1900 134/1, 173/3, 210/1 since 1914 223/2 Munich Agreement (1938) 231 Münster 154/1, 155, 174/1 Müntzer, Thomas 155 Murbach 74/2, 75/3 Murbach 74/2, 75/3 Murcia 102/1, 133/4, 152/1 Muret, Battle of (1213) 92/3, 93 Murfreesboro, Battle of (1862–63) 185/3 Murmansk 223/3 Murom 78/2 Murshidabad 145/3 Mursili, King of the Hittites 36 Murzuk 204/1 Muscat 118/1, 130/1 Muscovy, Grand Principality of 148, 148/1 Muslims see Islam Musovians 70/2 Mussolini, Benito 230, 231/4, 232 Muza, Red Sea 52/1 Muziris 53/1 Myannar see Burma Mycenae 37/3, 41/4 Mycenaean civilization 36, 36/1, 37, 37/3 Myongiu-mok 87/3 Myos Hormos, Red Sea 52/1, 53 Myra 67/3

Mysore 1526–1765 *144/4* 1799–1914 194, *194/1*, *194/2*, *195/3* 1930s 248/1 Nabataean 52/1 Nabta Playa 22/2 Nachtigal, Gustav 205/3 Naco, North America 24/1, 85/3 Nagajunakondra 47/4 Nagaland 249/3 Nagappattinam, southeast India 44/2, 47/3, 119/2, 145/3 Nagarjunakonda 44/2, 46/1, 47/3 Nagas 249/3 Nagasaki 1500-1867 118, 119/2, 119/3, 138/1, 141/2, 141/3 since 1914 200/1, 235, 235/3 Nagorno-Karabakh see also Karabakh 263/2 2002 Nagoya 141/3, 211/1,252/1 Nahal Hemar 18/2 Nahal Oren 18/1 Naimans 62/1 Naju-mok 87/3 Nalanda 44/2, 47/4 Nam Viet 64, 64/1 Nam-Tun 18/1 Nama 206/1 Namazga 50/1, 50/2

see also German South-West Africa Commonwealth of Nations since 1945

Nämforsen 21/3 Namgyong 87/3

> 247/4 education 1995 279/3

Namibia

Human Development Index 1994 279/2 independence 1990 245/1, 246/2, 256/1, 256/2, 257 South African control 1915–90 257/3 United Nations operation 1989–90 266/1 Namu 25/2 Namur 20/2 Namur 103/3 Nan Yue 52/2, 53 Nanchang 199/3, 199/4, 254/1, 255/3 Nancy 134/1, 166/1 Nandivardhana 47/3 Nanhai 49/4 Nanjing (Nanking) 1800–1911 198/1, 199, 199/2, 199/3, 199/4 since 1914 234/2, 254/1, 255/2 Nanjing, Treaty of (1842) 199 Nanning 199/2, 254/1, 255/3 Nantes 800–900 75/4 1650–1800 129/2, 132/3, 133/4, 134/1, 166/1 Nantes, Edict of (1598) 155 Nantong 255/3 Nanzhao 1211a0 see also Dili 618–907 72, 72/1, 73 907–1600 64, 65/3, 86/1 Naoetsu 141/2 Napata 30/1 Naples Black Death 1347-52 105/2 centre of learning c.1770 134/1 civil unrest 1820-49 172/2, 173, 173/3 olvin unrest 1820-49 1722, 173, 1733 fortifications 1450-1750 1587 industrial economy 1650-1750 1292 population 1000-1500 102, 1027, 1032 population 1500-1800 12871, 13271, 13222, 13273, 1334 population 1800–1900 210/1 revolt 1647–8 156, 156/1 Spanish Road 152/1 trade 1100–1500 101/4, 107/4 Naples, Kingdom of 1350–1500 106, 106/1 1530–1500 106, 106/1 1500–1600 146/1, 147, 147/3 France 1793–1815 167/2, 167/3 Great Schism (1378–1417) 107/3 Habsburg Empire 1556–1735 152/1, 174/1 House of Anjou 1300 92/3 Reformation 1526–1765 154/1 urban communities c.1500 103/2 aroan communities c. 1500 103/2 Napoleon I (Bonaparte) 137, 166–67, 166–67/2, 172, 177, 178 Napoleon III 176 Napoleonic Civil Code 167 Naranjo, Mesoamerica 33/4, 84/2

Narbo 54/1, 55/2 Narbonne 68/1, 75/4, 102/1 Narbonne, Viscounty of 92/1 Narim 148/2 Nariokotome 17/2 Narva 129/2 Narváez, Pánfilo de 120, 120/2, 121 Nashiro 141/2 Nashville, Battle of (1864) 185/3 Nasrids 92/3 Nassau 154/1, 177/4 Nasser, Gamal Abdel 261 Natal 204 Natchitoches 183/3 National Road, USA 186 National Nocialists (Nazis) 231 Native American peoples 500–1500 108–9, 108/1, 109/3, 109/4, 109/5 American Revolution 164 European colonies 1600-1763 124/1, 125, 126 since 1900 240, 241/2 US expansion 1793–1910 183, 183/4 NATO see North Atlantic Treaty Organization Natuna Islands 197/2 Naucratis, Egypt 23/3, 38/3, 40/2 Nauru 247/2, 247/4 Nauvoo 183/3 Navajo 108, 108/1, 109, 109/4, 183/4 Navarre 500–1500 92/2, 92/3, 93/5, 106/1 1500–1765 146, 146/1, 152/1, 154/1, 155/3 155/3 Naxçivan 263/2 Naxos 41/3, 142/1 Naxos, Duchy of 96, 96/2, 97/3 Nazca culture 34, 34/2, 35 Nazis see National Socialists Nazi Sevite Bast 202 Nazi–Soviet Pact 232 Ndebele 204/1, 205, 206/1 Ndongo 136/1 Nea Nikomedeia 20/1 Neanderthal, France 17/2 Nebraska 182/1, 184, 184/2 Nebuchadnezzar 39 Nefa 195/3 Nefertiti 36 Negapatam 119/3 Negombo 119/2, 145/3 Negros, Philippines 119/2, 196/1, 197/2 Nehru, Jawaharlal 248 Nelson, Canada 188/2 Némrut Dog 18/2 Nenets 180/1 Neo-Babylonian Empire 39, 39/4 Neo-baoyinnan Empire Neocaesarea 67/3 Neolithic era 50/1 Nepal 62/1, 63/3, 278/1 Nepeña, Peru 34/1 Nèrac 155/3 Nerchinsk 148/2 Nero, Roman emperor 45 Nestorianism 45/4, 63/2 Netherlands therlands Africa 1500–1800 137, *137/2* American Revolution 165 Asia 1500–1790 118–19, *119/2* Caribbean 1500–1780 124–25, *125/2* Caribbean 1830–1914 *193/3* colonial empire 1600–1800 130, *130*, *31/1* 130-31/1 colonial empire 1880-1914 208/1, 209 colonial empire since 1939 246, 246/1, 247/3 economy 1620–1790 128–29 economy 1650–1750 *129/2* exploration 1450–1600 116–17/1, 117 First World War 218/1, 220/1, 220/2 France 1789-1815 166, 166/1, 167/2, 167/3 Great Depression 1929–33 228, 228/2 Habsburg Empire 1490–1700 152, 152/1, 153. 153/2 Holy Roman Empire 1500–1600 146, 146/1 India 1605–1707 145, 145/3 industrialization 1830–1914 170, 170/1, 171/3 Latin America 1500–1780 122/2 Latin America 1830–1914 191/3, 192/1 military development 1450-1750 158, 159 North America 1500–1780 124–25, *124/1* population 1620–1790 *128*, *128/1* Reformation 1526–1765 *154/1*, 155 Second World War 232, *232/1*, *233/2*, 233/3, 235 since 1945 238/1, 238/2, 272/1, 278/1

slave trade 1500-1880 126-27, 126/1

Southeast Asia 1790-1914 196, 196/1, Southeast Asia from 1920 250, 250/1 trade 1620–1790 129 United Netherlands 1815–30 172/1, 172/2 unrest 1600-1785 156 urbanization 1470-1800 103/3, 132, 133/4 War of the Spanish Succession 1701–14 174 Neuchatel 155/2 Neuhäusel, Battle of (1626) 159/2 Neuilly, Treaty of (1919) 220/2 Neusahl 107/4 Neustria 74, 74/2 Nevada 182/1, 184/2 Revata 162/1, 184/2
Nevers, County of 92/1
Neville, North America 25/2
Nevis 125/2, 193/3
sec also St Kitts and Nevis
New Bern 185/3 New Bern 185/3 New Trunswick 189/3 New Caledonia 26/1, 247/2 New Deal 229, 241 New East Prussia 151/5 New France 125, 125/3 New Georgia Island, Pacific 235/3 New Georgia Island, Pacific 235/3 New Georgia Island, Pacific 235/3 New Granada (Viceroyalty of) 1500–1780 123/3, 130/1 1800–1900 190/1, 190/2, 191/3 New Guinea to AD 1000 26, 26/1 1450–1770 117/1, 131/1 since 1914 234/2, 235/3, 280/3 New Hampshire 182/1 New Haven, USA 187/3 New Hebrides 26/1, 202/1 New Holland 131/1 New Jesey 182/1 185/3 New Jersey 182/1, 185/3 New Mexico 182, 182/1, 184/2, 193/2 New Model Army 156 New Orleans 184, 185/3, 187/3, 208/1, 210/1 New Orleans 184, 155/3, 151/3, 2001, 21 New Sherian Islands 180/1 New South Wales 203/2 New Spain (Viceroyalty of) 123/3, 125/3, 130/1, 190/1 New Vizcaya 122/1 New Vizcaya 122/1 New Westminster, Canada 188/2 New York City 1600–1763 124, 124/1 1800–1900 187, 187/3, 210/1 since 1945 274, 281/4, 243, 243 New York state 184/2 New Zealand 10,000 BC-AD 1000 26/1, 27, 27/4 British Empire 1880–1914 208/1 colonies 1945–98 246–47/2 Commonwealth of Nations since 1945 247/4 247/4 computer ownership 283/3 economy since 1945 272/1 female suffrage 270 First World War 219 Great Depression 1929-33 229/3 immigration 1500-1914 211/2 migration 1918-98 275/3 etherkieu 1922 24 272/0 migration 1910–78 273/5 oil crisis 1973–74 272/2 population 1800–1900 211/1 since 1790 202–3, 202/1, 203, 203/3 Newcastle, England 93/4, 129/2, 232/1 Newcomen, Thomas 135, 135, 135/2 Newfoundland 78, 78/1, 117, 130/1, 189, 180/2 189/3 Newgrange, Ireland 20/1 Newton, Isaac 134 Nganasans 180/1 Ngazargamo 81/3, 204/1 Ngo Dinh Diem 251 Ngoni 136/1, 204/1, 205 Nguyen Vietnam 196/1 Nha Trang 250/2 Niah 52/2 Nias 197/2 Nicaea 45/4 Nicaea, Councils of 45 Nicaea, Empire of 95/5, 96, 96/2 Nicaragua 1492–1780 120–21, *122/1* 1830–1910 *193/3* 1914-45 226–27/1, 226/3, 226/4, 227/2, 229/3 conflict 1980s 269/2 ethnic composition 1990s 259/3 exports 1990s 258/1 exports 19908 258/1 infant mortality rate 1990–95 277/3 migration since 1960 275/3 population growth since 1945 274/1 US intervention since 1945 227/2, 242/1, 243, 245/1, 259/2

Nice 176/2 Nicholas II, Tsar of Russia 222 Nicobar Islands 196/1, 197/2 Nicomedia 55/1, 67/1 Nicopolis 45/4, 67/1 Niger 206/1, 246/2, 256/1, 256/2, 274/1 Nigeria 1880–1914 206/1, 208/1 Biafran secession 1967 257 Commonwealth of Nations since 1945 247/4 247/4 democracy since 1939 256/2 distribution of wealth since 1945 278 Great Depression 1929–33 229/3 infant mortality rate 1990–95 277/3 migration 1918–98 275/3 oil crisis 1973–74 272/2 since 1939 246/2, 256/1, 257 sward, Pattles of (42) 60/1 since 1939 240/2, 256/1, 25 Nihavand, Battle of (642) 69/1 Niigata 141/2, 141/3, 200/1 Nijmegen 74/2, 103/3 Nikolayev 222/1 Nimes, southeast France 896-1500 77/4, 92/1, 102/1 1500-1794 155/3, 166/1 1800 133/4 Nineveh 39, 42/3 Ningbo 1500–1790 118/1, 119/3, 138/1 1800–1911 199/2 1980s 255/2, 255/3 Ningxiang 31/3 Nino Korin, Peru 35/3 Ninxia 98/1 Nippur 29/3 Nishapur 69/1, 98/1 Niuheliang 19/4 Niuzhuang 138/1, 199/2 <sup>1</sup> Nuzuuang 138/1, 199/2
 Nivelle North, Battle of (1917) 219/2
 Nivelle South, Battle of (1917) 219/2
 Nixon, Richard M 242, 255
 Niya 44/2, 53/1
 Nizhne-Kolymsk 148/2
 Nich 148/2 Nizhnee-Kolymsk 143/2 Nizhneudinsk 223/3 Nizhniy Novgorod (Gorkiy) 181/3, 222/1, 223/3 Nizhniy Tagil 223/3 Njimi 81/3 Njioro River Cave 22/2 Njoro River Cave 22/2 Nkope 23/4 Nkrumah, Kwame 256–57 Noemfoor 235/3 Nogales, Mesoamerica 24/3 Noin Ula 51, 51/4 Nok culture 23, 23/3 Non Nak Tha 19/4 Nonantola 75/3 Nordgau 74/2 Nördlingen, Battles of (1634, 1645) 151/2, 153/3, 158/1, 159, 159/2 Norfolk, Virginia 185/3 Norfolk Island 247/2 Noricum 54/1, 55/3 Norilsk 223/3 Norman Conquest of Britain 93 Normandy 79, 79/4, 92/1, 93/5, 166/1 Normans 79 North America rth America see also Canada; United States of America to 500 AD 24-25, 25/2 500-1500 78, 78/1, 108-9 1600-1800 130-31 European colonization 1600-1763 124-25, 124/1, 125/3 Furoneon confermition 1450, 1600 J European exploration 1450–1600 116/1, 116/2, 117 foreign investment in 1914 209/2 Great Depression 1929–33 228/1 immigration 1500–1914 211/2 Native American peoples 108–9, 109/4, 109/5 Seven Years War (1756-63) 188 slavery 1500-1880 127/2 North American Free Trade Agreement (NAFTA) 243, 243/2, 273 North Atlantic Treaty Organization (NATO) 242, 242/1, 244, 245/1, 265 North Carolina 182/1, 184, 184/1, 184/2, 185/3 North Dakota 182/1 North German Confederation (1867-71) 177.177/4 North Korea 244, 244/2, 255, 275/3, 277/4 North Ossetia 263/2 North Vietnam 250–51, 250/1, 250/2 North West Frontier Provinces, India 194/2, 195/3, 248/1 North Yemen 266/1

Northern Borneo 211/1

Northern Circars 131/1, 194/1, 194/2

Northern Teriato 205-09, 2093 Northern Rehodesia 206/1 Northern Territory, Australia 203/2 Northumbria 79/3 Northwest Territories, Canada 189/3 Norton, eastern North America 25/2 Norton, northwest North America 25/2 Norton, northwest isolated Norway 1300–1500 93/4, 106, 106/1 1500–1795 146/1, 147, 150, 150/1 female suffrage 270/1 First World War 218/1, 220/1, 220/2 fortifications 1450–1750 158/1 Great Depression 1929–33 228, 228/2, 229/3 229/3 industrialization 1830–1914 171/3 Reformation 1526–1765 154/1 religion 750–1450 62/1, 107/3 Second World War 232, 232/1, 233/2, 233/3 233/3 since 1945 238/1, 238/2, 272/1, 278/1 urbanization 1800 133/4 Vikings 800–1100 78, 78/1, 78/2, 79 Norway and Sweden, Union of 172/1 Norwich 91/3, 102/1, 232/1 Notingham 79/3 Nouméa 208/1 Nova Scotia 124/1, 125, 130/1, 188/1, 189/3 Novgorod 700-1500 70, 71/3, 71/4, 78/2, 91/3, 107/4 1500-1750 148/1, 150/1, 158/1 1500–1750 148/1, 150/1, 158/ since 1914 222/1 Novi, Battle of (1799) 167/2 Novipazar, Sanjak of 175/2 Novopetrovka 50/2 Novorsitysk 181/3, 222/1, 223/3 Novosibirsk 223/3 Novosibirsk 223/3 Novsharo 29/4 Novar, 74/0, 70/2, 02/2 Noyon 74/2, 79/3, 92/1 Nu-pieds 156, 156/1 Nubia see also Kush See also *Nash* 2686–2181 Bc 30, *30/1* 2000–1000 Bc 36, 37 1200–600 Bc 23, 39, *52/1*, 53 religion 750–1450 *62/1* Numantia 21/4 Nunavut Territory 189/3 Nupe 80/1, 137/2 Nur-al-Din 94 Nuremberg 1000–1500 103, 105/2, 107/4 1600–1800 *129/2*, *132/2*, *133/4* 1800–1900 *210/1* Second World War *232/1* Nuremberg, Siege of 151/2 Nuzi 37/1 Nuzi 37/1 Nyamwezi 204/1, 205 Nyasaland 206/1, 208/1 Nystadt, Treaty of (1721) 151 Oaxaca 122/1 Oaxaca Valley 24/3, 32-33, 85/4

Northern Ireland 268-69, 269/3

Oaxaca Valley 24/3, 32–33, 85/4 Obi Islands 196/1 Obologo 23/3 Oc Eo 52/2, 53/1 Oceania 209/2 Ochakov 158/1 Oconto, eastern North America 25/2 Octavian (Augustus) 54, 54 Ocucaje, Peru 34/2 Oda Nobunaja 87, 87/4 Odawara, Battle of (1590) 87/4 Odense 79/5 Odessa 181/3, 210/1, 222/1, 223/3 Oecussi-Ambeno 197/2 Off-shore Island Crises (1954–55) 245/1 Ogdodei, Great Khan 99 Ogoouć 22/2 Oguz Turks (Seljuks) 62/1, 71/3, 71/4, 76, 77, 77/3, 88, 88/1 O'Higgins, Bernardo 190/2 Ohio 182/1, 184/2, 185/3 Oil crisis 1973–74 272/2, 273 Ojekas 141/2 Okase 141/2 Okase 141/2 Oklahoma 182/1 Olibi 40/2 Old Crow Flats 16/3 Old Opo 81/3 Old Phokaia 101/4 Oldenburg 177/4

Olduvai Gorge 16, 16/1, 17/2 Olmec culture 25, 32, 32/1 Olmütz 134/1 Olomoue 102/1 Oloron 155/3 Olsen-Chubbock 25/2 Olszanica 20/1 Olszanica 20/1 Oma, Japan 141/2 Omaha, United States 187/3 Oman 150 BC-AD 500 53, 53/1 630-1000 69/1, 69/2 1800-80 204/1 post-1945 260/1, 270/2, 274/1, 277/3, 279/2 Omo 16/1 Omo Complex, Peru 35/3 Omsk 148/2, 223/3 Onahama 141/2 Onin Wars 87 Onion Portage 25/2 Onomichi 141/2 Ontario 188, 189, 189/3 OPEC see Organization of Petroleum Exporting Countries (OPEC) Opium Wars (1840-42, 1856-60) 198-99, 198/1, 209 Opone 52/1 Oporto 156/1, 172/2 Opplanians 70/2 Oran 146/1, 158/1 Orange, southern France 134/1, 155/3 Orange Free State 206/2 Ørbæk 79/5 Orbe 155/2 Oregon 182, 182/1, 184/2 Oregon Trail 182, 183/3 Orel 158/1, 181/3, 222/1 Orenburg 181/3, 222/1 Organization of American States (OAS) 243, Ž43/2 Organization of Petroleum Exporting Countries (OPEC) 261, 272/2, 273 Orhan Ghazi 96 Orissa 1211-1398 89/4 1526–1765 144/4, 145/3 1800–58 194/1, 194/2, 195/3 1930s 248/1 Orkneys 78, 78/1, 78/2 Orléanais 147 Orléans Orléans 500–1500 74/2, 75/3, 75/4, 76/1, 77/4 1526–1800 133/4, 134/1, 155/3 Orreulana, Francisco de 121/4 Orthez 134/1 Orthodox Church 600–1500 62, 63/2, 96, 96/1, 96/2 1917–98 269/2 Orvieto 103/2 Orvieto 103/2 Orville 74/2 Osaka 1600–1867 140, *141/2*, *141/3* 1800–1930 200/1, *211/1* 1995 252/1 Osama bin Laden 243, 261 Osceola 25/2 Oslo Agreement 260 Osman I, Ottoman sultan 96 Osnabrück 134/1 Ostiaks 148/2 Ostland, "Reichskommissariat" of 233/2 Ostrogoths 57, 57/4 Ostrogoths, Kingdom of the 67/1 Otaru 200/1 Otranto 77/4, 142/1 Otrar 98/1 Otsu 141/3 Otto I (the Great), Holy Roman Emperor 90, 90/1, 91 Ottoman Empire 1025–1500 96–97, 97/4, 106/1 1500–1683 142–43, 143/3, 146/1, 147 1880–1914 208/1 Africa 1500–1880 137, 204/1, 205 Africa 1500–1880 137, 204/1, 205 Balkan Wars 1912–13 217/3 Black Death 1347–52 105 Byzantine Empire 1340–60 97/3 civil unrest 1821–30 172/2, 173 decline 1683–1923 178–79 First World War 218–19, 218–19/1, 220/1, 221, 221/3 fortifications 1450–1750 158/1 fortifications 1450–1750 158/1 France 1793–1815 167/3 Habsburg Empire 1490–1700 152–53, 152/1, 153/3 industrialization 1830-1914 170/1 Russian expansion 1795–1914 180/1 Triple Alliance 216/2 Oudenaarde 103/3 Oudenaarde, Battle of (1708) 158/1, 174/1

Oudh 194/1, 194/2, 195/3 Oudney, Walter 205/3 Outeidat 22/1 Oveng 23/3 Overijssel 153/2 Oviedo, northern Spain 134/1, 172/2 Ovimbundu 204/1, 206/1 Oxford, England 79/4, 105/2, 134/1, 135/2 Oxley, John 202/1 Oxtotitlan, Mesoamerica 32/1 Oyo 80/1, 130/1, 137, 137/2 Ozetme 109, 109/4 Oztoma 111/3



Pahmavati 47/3 Pabmavati 47/3 Pacatnamu, Peru 34/2, 35/3 Pachacamac 34/2, 35/3, 110/1 Pachacauti 110 Pacheco, Peru 34/2, 35/3 Pacific War (1941-45) 252 Pacific War of the (1879-83) 192/1 Pacopampa 25/4, 34/1 Pact of Steel (1939) 231 Padah Lin 18/1 Padang 119/2 Paderborn 74/2, 134/1 Padri War 196 Padua 103/2, 134/1 Paducah 185/3 Paekche 73/3 Pagan kingdom 64-65, 64/2 Painan 119/2 Pajajaran, Sundanese Kingdom of 65/3 Pakhoi 199/2 Pakistan see also East Pakistan; West Pakistan Commonwealth of Nations since 1945 247/4 democracy since 1947 268/1 independence 1947 247/2, 248 migration 1945–98 275/3 territorial disputes since 1947 249, 249/3 United Nations operation from 1949 266/1 women in employment 1990s 270/2 Pakozd 175/4 Palaiokastro 37/3 Palatinate 146/1, 155 Palatinate 1407, 155 Palava 197/2, 235/3, 247/2 Palawan 119/2, 196/1, 197/2 Palembang 52/2, 119/2, 196/1, 234/2, 251/3 Palencia, northern Spain 134/1 Palenque, Mesoamerica 33/4, 84/2 Palermo 1000–1500 102, 102/1, 105/2 1000–1500 102, 102/1, 105/2 c.1560 146/1 1800–1900 172/2, 173/3, 210/1 centre of learning c.1770 134/1 fortifications 1450–1750 158/1 industrial economy 1650–1750 129/2 population 1500–1800 128/1, 132/1, 132/2, 132/3, 133/4 revolts 1618–80 156/1 betiene Palestine 2000-46 BC 36, 37, 37/2, 38 1095–1291 94–95 since 1914 221/3, 232/1, 260, 260/1, 261/2 Palestine Conflict (1947-49) 260, 261/2, 266 Palestine Liberation Organization (PLO) 260, 261 Pallavas 46/1, 46/2, 53/1 Pallka, Peru 34/1 Palma 134/1 Palmyra 45/4, 52/1 Pamirs 50/2 Pampa de Nazca, Peru 34/2 Pampa Grande, Peru 34/2, 35/3, 35/4 Pampa Koani, Peru 35/4 Pampa Rosario 34/1 Pamphylia 55/1 Pamplona 74/2, 172/2 Panama 1450–1780 117, *122/1, 122/2* 1830–1914 *192/1, 193/3* 1914–45 *226/3, 226/4, 227/1, 227/2,* 229/3 since 1945 242/1, 243, 258/1, 259/2, 259/3 259/3 Panama Canal 193/3, 208, 208/1, 227/2 Panama City 227/1 Pañamarca, Peru 34/2 Panay 119/2, 196/1 Panduranga 65/3 Pandy 197/2

Panipat, Battle of (1526, 1556) 144, 144/1 Pannonia 54/1, 55/3, 74/2 Panormus 38/3 Panticapaeum 40/2 Papal States 
 Tapa states

 1350–1500
 103/2, 106, 106/1

 1500–1750
 129/2, 146/1, 147/3

 1800–70
 172/2, 173/3, 176, 176/1, 176/2

 Paphos
 37/3, 55/1
 Papua 208/1, 211/1 Papua 208/1, 211/1 Papua New Guinea 247/2, 247/4, 250/1, 268/1, 277/3, 279/2 Paracas, Peru 25/4, 34, 34/1 Paraguay 1700-1914 191/3, 192/1, 210/1 1914–45 226/3, 226/4, 227/1, 229/3 1990s 258/1, 259/3, 270/2 Paranaguá 208/1 Paria 110/1 Parikania 43/1 Paris 200–1000 74, 74/2, 79, 79/3 1000–1500 92, 102, 102/1, 105/2 centre of learning c. 1770 134/1 civil unrest 1830-49 172/2, 173, 173/3 industrial economy 1650-1750 129/2 population 1500-1800 128/1, 132/1, 132/2, 132/3, 133/4 population 1800–1900 210/1 printing press 1450–70 107/4 Reformation 1526–1765 155/3 revolts 1618–80 156/1 Revolution 1789–94 166/1 science and technology 1500–1700 134, 135, 135/2 Second World War 232/1 silver trade 1650–1750 131/2 since 1945 274, 281/4 uprisings 1350–1500 106/1 Paris Peace Conference (1919) 220, 221 Paris, Treaty of (1763) 188 Paris, Treaty of (1783) 165 Paris, Treaty of (1898) 197 Paris, Treaty of (1898) 197 Paris, Treaty of (1950) 239 Park, Mungo 205/3 Parma 500-900 74/2 500-900 74/2 1500-1618 147/3, 152/1 1737-1849 134/1, 173/3, 174/1 1815-70 176/1, 176/2 population c. 1500 103/2 Paros 41/3 Parral, New Vizcaya 122/1 Parrattarna, King of the Hurrians 36 Parthia 4.3/1 Parthian Empire 45, 52–3/1 Parthians 46, 46/2, 51/4 Pasargadae 42/3 Pasei 118/1, 119/2 Passarowitz, Treaty of (1718) 178-79/1, 178/2 Passau 159/2 Passchendaele, Battle of (1917) 219/2 Passo di Corvo, Italy 20/1 Passy 135/2 Pasto 190/2 Pastures of Heaven 51/4 Patagonia 190/1, 191/3, 192/1 Patala 47/3 Pataliputra 44/2, 47/3 Pataliputra 44/1, 144/2 Patani 196/1 Patani 1907 Paterson, United States 187/3 Patharghata 280/2 Patna 131/1, 144/1, 144/2, 145/3 Patras 67/3 Päts, Konstantin 231/4 Pattala 42/3 Pattani 119/2, 119/3 Patuakhali 280/2 Pau 134/1 Pavia 74/2, 75/3, 77/4, 103/2, 134/1 Pavia, Battle of (1525) 158/1, 103/2, 154/1 Pavia, Battle of (1525) 158/1, 159 Pazyryk 51, 51/4 Peace River, Canada 188/2 Pearl Harbor 234/2, 235 Peasants' Revolt (1381) 107 Pechenegs 71/3, 71/4, 76, 77, 77/3, 77/4, 88/1 88/1 Pecos, North America 108/1 Pedro I, Brazilian emperor 191 Peenemünde 232/1 Pegu ,... 1200-1450 65, 65/3, 104/1 1200-1430 03, 00/3, 104/1 1792-1914 194/2, 195/3, 196/1 Peiligang 19/4 Peishwa's Lands 194/2 Peking see Beijing Pelagianism 45/4 Pelang 196/1

Peleset 37/3

Peloponnese see also Morea, The 41/4 Peloponnesian War 431-4 BC 41, 41/4 Peltingen, Battle of (1743) 157/3 Pemba 118/1, 204/1, 206/1 Pembroke 93/4 Peng people 31/3 Peng Xian 31/3 Peninsular War 166/1, 167 Pennsylvania 124, 182/1, 184/2, 185/3 Penza 181/3 Pentagon 243 Perak 119/2 Perestroika 237, 262 Pergamum 45/4, 54, 55/1, 67/1 Pericles 41 Perigord, County of 92/1 Périgueux 74/2 Perinthus 55/1 Perm 1462-1795 148, 148/1, 148/2 1905-7 181/3 since 1914 222/1, 223/3 Pernau 91/3, 158/1 Perón, Juan Domingo 259 Péronne 74/2 reronne 7472 "Perpetual Crusade" 91, 91/3 Perpignan 102/1, 134/1 Perpignan, Siege of (1542) 158/1 Perryville, Battle of (1862) 185/3 Persepolis 42/3, 43, 53/1 Persia see also Iran c.6th century BC 51 1500-1790 118/1 1500-1790 118/1 1826-78 179/3 Achaemenid Empire 750-30 BC 39/4, 40-41, 41/3, 42-43, 42-43/1, 42/3 First World War 219/1, 221/3 Great Depression 1929-33 229/3 Islamic conquest 630-1000 68 nomad invasions 800 BC-AD 100 51/4 religion to AD 600 44/1 Russian occupation 1907-21 *180/1* Safavid Empire 1500–1683 142-43 Persian Wars 492-79 BC 40-41, *41/3*, 43 Perth, Australia *202/1*, *208/1* Perth, Scotland 93/4 Peru 1780-1914 190, 190/1, 190/2, 191, 191/3, 192/1 1914–45 226/3, 226/4, 227, 227/1, 229/3 1914–45 226/3, 226/4, 227, 227/1, 225 ethnic composition 1990s 258/1 liberation campaigns 1819–21 190/2 population 1700–1900 193, 210/1 slavery 1500–1880 126, 127/2 Spanish colonization 1492–1780 117, 121 121/4 122 1220–133 122/2 121, 121/4, 122, 122/2, 123, 123/3 trade c.1770 130/1 Perugia 103/2, 134/1 Pescadores Islands 119/2, 200/3 Pescadores Islands 119/2, 200/3 Peshawar 47/4, 104/1, 144/1, 144/2 Pessedjik 50/1 Pest 9&/1, 9&/2, 99 see also Budapest Pétain, Henri Philippe 232 Peter the Great, Tsar of Russia 149, 151 Petersbourg, Battle of (1864) 185/3 Petrasburg, Battle of (1864) 185/3 Petrasch 103 Petrarch 103 Petrograd 222/1 see also Leningrad; St Petersburg Petropavlovsk 148/2, 223/3 Phaistos 36/1, 37/3 Phaselis 40/2 Phasis 40/2 Philadelphia, Pennsylvania 187/3, 210/1 Philadelphia, Turkey 97/3 Philip, Duke of Anjou 174 Philip, Duke of Anjou 174 Philip II of Macedonia 43 Philip II (Philip Augustus), King of France 93, 95/4 Philip II, King of Spain 146, 147, 153 Philip V, King of Spain 174 Philippine Sea, Battle of the (1944) 235/3 Philippines 10.000 BC-AD 1000 26, 26/1 1500-1790 119/2 European exploration 1450–1600 116/2, 117, 117/1 European imperialism 1790–1914 131/1, 196–97, 197/2 Great Depression 1929–33 229/3 population 1800–1900 211/1 Second World War 234/2, 235 since 1920 251 since 1920 201 since 1945 247/2, 250, 250/1, 251/3, 253/3, 280/3

trade since 1920s 251/3 Philippopolis 67/3, 97/4 Philips Spring, North America 25/2 Philipstine 38 Philistia 38, 38/3, 45/3 Philistia 38, 38/3, 45/3 Phnom Penh 251/3 Phocaea 40/2, 41/4 Phocis 41/3 Phoenicia 38–39, *38/2*, *38/3*, 39, *45/3* Phoenicians *40/2* Phoenix Island 246/2 Phopo Hill 23/4 Phopo Hill 23/4 Phrygia 39/4, 41/3, 42/1 Phung Nguyen 52/2 Piacenza 103/2, 134/1 Picardy 103/3 Pichingha, Battle of (18) Pichincha, Battle of (1822) 190/2 Picts 57/4 Pidie 118/1, 119/2 Piedmont 16th century 147/2 1820-79 172/2, 173, 174, 176, 176/1, 176/2 Piedras Negras, Mesoamerica 33/4, 84/2 Pietermaritzburg 257/3 Pietersburg 257/3 Pike, Zebulon 182, 183/3 Pikillacta, Peru 35/3 Pilsen 159/2, 232/1 Pilsudski, General Joseph 231/4 Pilson 79/4 Pinang Islands 196/1, 197/2 Pincevent 16/3 Pinggu 31/3 Pinto, Fernão Mendes 117/1 Pinzón 120/1 Piombino 147/3, 152/1 Pippin III (the Short) 75 Piraeus 41/3 Pisa 950–1500 94/1, 101, 101/4, 103/2, 105/2, 107/4 1500–1770 134/1, 147/3 Pistoia 103/2 Pistoia 103/2 Pitcairn Island 246/2, 247/4 Pittsburgh 187/3, 210/1 Pius IX, Pope 176 Pizarro, Francisco 117, 121, 121/4 Pizarro, Gonzalez 121/4 Plantagenet dynasty 93/5, 106, 106/2 Plassey, Battle of (1757) 194, 194/1 Plattage 41/4 Plattage 11/4 Plataea, Battle of (479 BC) 41, 41/3 Plato 40 Platt Amendment 192 Plaza Agreement (1985) 253 Pliska 67/3 Plovdiv 102/1 Plymouth 133/4, 208/1, 232/1 Plzen 102/1 Podhorze 158/1 Podlesia 151/5 Podolia 142/1, 151/4, 151/5, 178/1, 178/2 Point of Pines, North America 108/1 Poitiers 500-1500 74/2, 102/1 1500-1800 134/1, 155/3, 156/1, 166/1 Poitiers, Battle of (732) 68, 68/1 Poitiers, Battle of (1356) 106/2 Poitou, County of 92/1, 93/5 Poland 1500–1795 146, 146/1, 150–51, 151/5 1945–89 236, 236/1, 237, 242/1, 244 barbarian invasions 100–500 56 Christianity 400–1000 71, 71/4 COMECON 238/2 connective 2002 crusades 1095-1291 94/1 dictatorship 1926-39 231/4 division by treaty settlements 1814-15 172/1 economy 950-1300 100, 100/1 ethnic homogeneity since 1930 264 First World War 220, 220/1, 220/2, 221 German settlement c.1360 91/3 Great Depression 1929–33 228/2, 229/3 Great Schism (1378–1417) 107/3 industrial economy 1650–1750 129/2 insurrection 1830s 173 military development 1450–1750 158, 158/1 Mongol Empire 1207-79 98/2 Ottoman Empire 11683–1924 178/2 post–First World War alliances 221/4 Reformation 1526–1765 154/1, 155 religion 750–1450 62/1 religion /50–1450 62/1 revolts 1618–80 156, 156/1 Russian expansion 1462–1815 149, 149/3, 180, 180/1 Second World War 230/2, 231, 232, 232/1, 233/2, 233/3 since 1989 264, 264/1, 265, 265/2

Pandyas 46/1, 46/2, 53/1

Slavic states 800-1000 70, 70/2, 71/4 Davic states 500–1000 70, 70/2, 71/4 Sweden 1620–1710 151/2 Thirty Years War 1618–48 159/2 urban communities c.1300 102/1 urbanization 1500–1800 132/1, 132/2, 132/3, 133/4 war with Russia 1920 222, 222/1 Poland–Lithuania 1350–1500 106, *106/1* 1462–1795 147, 150, *151/4* Political systems world 1914 160/1 Pollution 280-81, 280/1, 281/4, 281/5, 282, 282 Pol Pot 213 Polo, Mareo 86 Polotsk 158/1 Poltava 181/3 Poltava, Battle of (1709) 149, 151, 158/1 Polynesia 26/1, 27, 116/2 Pomerania Pomerania 950–1360 90/1, 91 1500–1795 *150/1*, 151, *154/1*, *159/2* 1815–71 *177/4* Pomona, Mesoamerica *84/2* Pomongwe 22/1 Pompey, Roman emperor 54 Fompey, Koman emperor 54
Ponce de León, Juan 116/1, 120/1
Pondicherry 144/2, 145/3
Pont-à-Mousson 134/1
Ponthieu, County of 93/5
Pondicional Statements Ponthion 74/2 Pontus 54, 55/1 Port Arthur, Canada 188/2 Port Arthur, China 208/1 Port au Choix, North America 25/2 Port Elizabeth, South Africa 257/3 Port Guinea 206/1, 208/1, 210/1 Port Hudson, Battle of (1863) 185/3 Port Jackson (Sydney) 202, 202/1 Port Macquarie, Australia 202/1 Port of Spain 208/1 Port Zeelandia 131/1 Port-au-Prince 227/1 Porter, North America 25/2 Portland, Oregon 183/3, 208/1 Porto Alegre 227/1 Porto Bello 130/1 Porto Bello 130/1 Portugal 900-1300 92/2, 92/3, 102/1 1350-1500 106, 106/1, 107/3 1500-1600 146, 146/1 1800-1911 199/2 since 1945 238/2, 239, 273/3 Africa 1500-1880 81, 81/2, 137, 137/2, 204/1 Asia 1000, 1000 20/1 2007 204/1 Africa 1880–1939 206/1, 207 Asia c.1580 118/1 civil unrest 1820–26 172/2, 173 colonial empire c.1770 130, 130–31/1 colonial empire since 1945 246–47/2, 246/1, 247 dictatorship 1926–1939 231/4 exploration 1450–1500 116–17, 116–17/1 First World War 216/2, 218/1, 219 France 1793–1815 167/2, 167/3 Great Depression 1929–33 228/2, 229/3 Habsburg Empire 1556–1540 152/1, 153 industrial economy 1650–1750 *129/2* industrialization 1830–1914 *170/1*, *171/3* 171/3 Latin America 1500–1830 122/2, 123, 190/1, 191 population 1620–1790 128, 128/1 Reformation 1526–1765 154/1 religion 750–1450 62/1 revolts 1640–68 156, 156/1 Second World War 232/1, 233/2 slave trade 1500–1880 126–27, 126/1, 204 204 Southeast Asia 1792-1914 196/1, 197/2 Southeast Asia since 1920 250/1 urbanization 1500–1800 132/1, 132/2, 132/3. 133/4 Posen 173/3, 177/4 Potosí 122/2, 190/2 Poulo Condore 196/1, 197/2 Poznan 70/2, 71/4 Prague 800-1000 70, 70/2, 71/3, 71/4 950-1500 90/1, 102/1, 106/1 1618–1800 *133/4*, *134/1*, *156/1*, *159/2* 1848–49 *173/3*, 174 1989–96 264/1 Prambanan 65 Pratigiyotisapura 47/3 Pratisthana 47/3, 47/4

Pravarapura 47/3 Prayaga 47/3

Predmosti Qafzeh 16/3 Premyslid dynasty 70, 70, 70/2 Preslav 102/1 Preslav 102/1 Pressburg 134/1, 173/3, 175/4 see also Bratislava Pretoria 257/3 Pretoria, Battle of (1900) 206/2 Prevlaka 266/1 Priaman 119/2 Primo de Rivera, Miguel 231, 231/4 Prince Albert, Canada 188/2 Prince Edward Island 188/1, 189, 189/3 Prince Edward Isand 1867, 169, 189/3 Prince George, Canada 188/2 Princeton, Battle of (1777) 165/3 Principe, Africa 204/1 Propkopyevsk 223/3 Protestant Reformation 1526–1765 154–55 Protestantism see also individual denominations 1490–1785 152, *155/2*, *155/3* 1917–98 269/2 Provence 200–900 74, 74/1, 74/2 950–1400 90/1, 91/3, 92/1, 92/2, 92/3, 93/5, 101/4 Providence, USA 187/3 Province Wellesley 196/1 Provins 100/1, 101 Prussia see also East Prussia; Teutonic Order of Prussia 962-1336 91, 91/3 1462–1795 150, 151, 151/4, 157, 157/3 1915–71 172, 177, 177/3, 177/4, 216 France 1789–1815 166, 166/1, 167, 167/2 industrial economy 1650–1750 129/2 partitions of Poland 1772–95 151/5 partitions of Poland 1772-95 151 Thirty Years War 1618-48 159/2 Pskov 91/3, 181/3, 222/1, 223/3 Ptolemy I, King of Egypt 43, 43/4 Ptuj 45/4 Pucará de Andagala 110/1 Puccaró, Peru 35/3 Puebla, Mexico 122/1 Pueblo Bonito 108, 108/2 Pueblo Grande 108/1 Pueblo peoples 85, 108, 108/1 Puebto peoples 85, 108, 108/1 Puetro Hormiga 25/4 Puetro Bico Puerto Rico 1500–1880 117, 120, *120/1*, *122/1*, *125/2*, 127/2 1830–1914 191/3, 192, 193/3, 208/1 since 1914 226, 247/3 Pulicat 119/2, 119/3, 144/2, 145/3 Pundravardhana 47/3 Punic Wars 54 Punjab 1849–1914 194, *194/2*, *195/3* since 1914 248/1, 249/3 Punjab States Agency 248/1 Pura 42/3 Purusapura 47/3 Puskalavati 47/3 Putin, Vladimir 263 Putivl 158/1 Putun Maya 85/3 Putuo Shan 44/2 Pyangyang 44/2, 198/1 Pylos 37/3 Pyramids 30, 33 Pyrenees, Peace of the (1659) 153 Pyrzyczanians 70/2 Pyu 44/1, 64, 64/1 Qadesh 36/1, 37/3 Qadesh 30/1, 37/3 Qadesh, Battle of (1275 BC) 37 Qara Khitai 88/3, 89, 98/1 Qarakhanids 69/3, 88, 88/1, 88/3 Qaraqorum 98/1 Qarmatians 69/3 Qatar 260/1, 272/2, 277/3, 279/2 Qi state 48/1 Qiang people 31/3 Qin Shi Huang Di 48, 49 Qin State 48, 48/1

Qing dynasty see Manchu Qing Qingdao 199/2, 254/1, 255/2, 255/3

Quadisiyya, Battle of (636) 68, 69/1

Qiongzhou (Hainan) 139/3 Qiqihar 254/1

Quadi 56, 56/1, 56/2

Qingjiang 31/3 Qingliangang 19/4

Qishan 31/3

Qom 69/1

Quanrong (Kunyi) people 31/3 Quanzhou 104/1, 138/1, 139/2 Quarashahr 104/1 Quauhtocheo 111/3 Qubiai Khan 64, 99 Quebee 164, 164/2, 165, 188, 189, 189/3 Quebee, Battle of (1775) 165/3 Quebee, Battle of (1775) 165/3 Quediniburg 90/1 Quelmane 204/1 Quentovic 75/4, 78, 78/2 Quesada, Jiménez de 121/4 Quesari 30/1 Quispi 30/2 Quiton 118/1, 119/2, 145/3 Quinonhou see Hainan Quirigua, Mesoamerica 33/4, 84/2 Quiros, Pedro Fernandez de 116–17/1, 116/2, 117 Quispisias, Peru 34/1 Quispisias, Peru 34/1 Quispisias, Peru 34/1 Quispisias, Peru 34/2 Quiva 110/1, 121/4, 122/2, 190/2 Quizilbash 142–43 Quyang 31/3 Qwaqwa 257/3

## R

Rabaul 234/2, 235, 235/3 Rabih 206/1 Rabih 206/1 Radagaisus 56, 57 Raetia 54/1, 55/3, 74/2 Ragusa 67/3, 101/4, 142/1, 146/1 Ragusa, Republic of 178/2 Rain, Battle of (1632) 151/2 Rajagriha 47/3 Rajmahal 144/1, 144/2 Rajputana 144/4, 194/2, 195/3, 248/1 Rajputs 145/3 Rakonitz, Battle of (1620) 159/2 Raleigh, North Carolina 185/3 Ramillies, Battle of (1706) 158/1, 174/1 Ramses III 37 Ranchillos 110/1 Rangoon c.1770 131/1 1792–1914 196/1, 208/1 1930–90 234/2, 251, 251/3 Rangpur 29/4 Rann of Kuteh 249/3 Ranthambor, Battle of (1569) 144/1 Ras al-Junayz 29/3 Rasulids 89/5 Ravenna 500 BC-AD 400 54, 55/2 400–1500 74/2, 75/3, 76/1, 103/2 1526–1765 154/1 Ravenna, Battle of (1512) 158/1, 159 Ravensburg 107/4 Raychikhinsk 223/3 Raymond of St Gilles 94/1 Rayy 98/1 Reading 79/3 Reagan, Ronald 242 Real Alto 25/4 Red Deer, Canada 188/2 Red Guards 254 Red River Colony 188–89 Red River Rebellion 189 Red Russia 151/5 Reform Acts (1832/1867) 173 Reformation 154–55 Reformation 154–55 Regensburg 74/2, 102/1, 135/2, 159/2 Regensburg, Battle of (1809) 167/2 Regino 134/1, 172/2, 173/3 Regina, Canada 188/2, 189/3 Rehe 224/1, 225, 234/1 Reichenau 75/3 Reims 500-1500 74/2, 75/3, 77/4, 92/1, 107/4 1789-94 166/1 Remiremont 74/2 Remojadas, Mesoamerica 32/2Ren people 31/3Renaissance 103 Renner, North America 25/2 Rennes 134/1, 166/1 Repton 79/3 Republican Party, USA 184, 240, 241 Réunion 130/1, 247/2 Reval (Tallinn) 1350–1500 91/3, 107/4 1500–1795 149, 150, *150/1* since 1914 *222/1* Rhagae 42/3 Rhapta, eastern Africa 52/1, 53 Rhenish Bavaria 177/4 Rhenish Prussia 177/4

Rhine, Confederation of the 167/2, 177 Rhine Palatinate 90/1, 152/1, 154/1 Rhine-Ruhr 274 Rhineland 100, 100/1, 220, 230/2, 231 Rhode Island 124/1, 182/1 Rhodes 600 BC-AD 500 42/1, 42/3, 43/4 527-1360 67/1, 67/3, 97/3 1500-1770 142/1, 146/1, 152 Rhodesia see also Zambia; Zimbabwe 1700–1914 206/1, 208/1, 210/1 since 1945 257 Rhuddlan 93/4 Riau 196/1 Riau Arch 197/2 Riazan 148/1 Ribe 79/5 Ricci, Matteo 138–39 Richard I, King of England 95/4, 101 Richelieu, Cardinal 156 Richmond, England 93/4 Richmond, Virginia 184, 185/3 Riel, Louis 189 Rieti 103/2 Riga 700–1500 71/3, 91, 91/3, 107/4 1462–1795 129/2, 149, 150, 150/1, 158/1 1800–1914 181/3, 210/1 18/05-19/14 18/73, 210/1 since 19/14 222/1 Riga, Battle of (1917) 218/1 Riga, Treaty of (1920) 222/1 Rijeka see Fiume Rim 22/1, 22/2, 23/3 Rimini 10/3/2 Ringsted 79/5 Rio Azul, Mesoamerica 33/4, 84/2 Rio Bec, Mesoamerica 33/4, 84/2 Rio de Janeiro 122/2, 130/1, 210/1, 227/1, 281/4 Rio de la Plata (Viceroyalty of) 130/1, 190/1 Rio de Oro 206/1, 208/1, 210/1 Rio Grande Pueblos 108/1 Rio Treaty (1947) 242/1 Ripuarians 74, 74/1 Risorgimento 176 Riverton, North America 25/2 Rivoli, Battle of (1796) 167/2 Robert of Flanders 94/1 Robert of Normandy 94/1 Robespierre, Maximilien 166 Rocroi, Battle of (1643) 158/1, 159, 159/2 Rocroi, Battle of (1648) 153 Reermond 103/3 Rohil-Khand 194/1, 194/2 Rojidi *29/4* Rollo, King 79, 79/4 Rollo, King 79, 79/4 Roma people 265 Romagna 90/1, 147/3 Roman Catholicism 1000–1500 96, 96/1, 106–7 Latin America 1830–1914 193 Reformation 1526–1765 154–55, 155/2 religious conflict 1917–98 269/2 Roman Empire 500 BC-AD 400 54-55, 55/3 barbarian invasions 56–57 Byzantine Empire 66 early exploration by 116 Franks 200–900 74 Holy Land 45/3 nomads 4th–5th century 51/5, 76/1, 77 religion to AD 392 44/1, 45/4 trade 150 BC-AD 500 52, 52/1, 53 Romania 1830–1914 171/3, 178/1, 217/3 1830–1914 17123, 178/1, 217/3 1914 220/1 1945–89 236/1, 237, 238/2, 244 dictatorship 1938–39 231/4 economic development 1990–97 265/2 ethnic homogeneity since 1930 264 First World War 218/1, 220/1, 220/2, 221, 221/4 Great Depression 1929–33 228/2, 229/3 Second World War 232/1, 233/2, 233/3 since 1989 264, 264/1, 265 Triple Entente 216/2 Romano-Britons 57/4 Romanov dynasty 149 Rome c.1560 146/1 banking and trade 1350–1500 107/4 Black Death 1347–52 105/2 centre of learning c.1770 134/1 Christianity to Ab 600 45/4 civil unrest 1831-49 172/2, 173/3, 176 crusades 1095-1291 94/1 fortifications 1450-1750 158/1 Franks 500–900 74/2, 75/3 population c.1300–1500 102/1, 103/2 population e.1500-1800 128/1, 132/1,

132/2, 132/3, 133/4 population 1800–1900 210/1 printing press 1450–70 107/4 Reformation 1526–1765 154/1 Roman Empire 500 BC–AD 400 54, 54/1, 55/2 trade routes 150 BC-AD 500 52/1 unification of Italy 1815–71 176/2 Visigoths 390–420 57/3 Rome-Berlin Axis (1936) 231 Roncesvalles 74/2 Rong people 31/3 Roonka Flat 16/3 Roosevelt, Franklin D. 229, 241 Ropar 29/4 Roquepertuse 21/4 Rosario, Argentina 227/1 Roskilde 79/5 Rossbach 157/3 Rostock 91/3, 102/1, 107/4, 134/1 Rostov-on-Don 148/1, 158/1, 181/3, 222/1, 223/3 Rotterdam 103/3, 129/2, 210/1, 232/1 Rouen 800–1500 74/2, 75/4, 79/4, 102/1, 106/1 1500–1765 128/1, 129/2, 132/1, 132/2, 155/3, 156/1 1789-94 166/1 Second World War 232/1 Rouergue, County of 92/1 Roussillon 146/1, 152/1 Ruan-Ruan/Avars 51/5 Ruandi-Urundi see also Burundi; Rwanda see tuso but unu, itwanda 206/1 Rudna Glava, southeast Europe 20/1 Rugians 76/1, 77 Rum 88/2 Rumelia 142/1 Rupert's Land 124/1, 125/3, 189, 189/3 Rus 66, 67/1, 70, 71, 77, 77/3 Russia see also Commonwealth of Independent States; Russian Federation; Soviet Union 400–1000 70, 71, 71/4 1500–1795 146, *146/1*, 148–49, *148/2*, 149/3 c.1770 130–31/1 1795–1914 180–81, 180/1, 181, 181/2, 181/3, 208/1, 209 China 1800–1911 199, 199/2 civil unrest 1825–31 172/2, 173 civil unrest 1825–31 172/2, 173 civil unrest 1848–49 174–75 Decembrist Revolution 1852 172/2 European exploration 1450–1600 117/1 First World War 216/1, 216/2, 217, 217, 218–19, 218–19/1, 220/1, 221, 222/1 Fortifications 1450–1750 158/1 France 1789–1815 167, 167/2, 167/3 Holy Alliance 1815 172 industrialization 1830–1914 170/1, 171/2 149/3 industrialization 1830–1914 170/1, 171/3 Japanese War 1904–5 201, 201 Japanese War 1904-5 201, 201 migration 1500-1914 211/2 migration 1918-98 275/3 Mongol Empire 1207-79 98/1, 99 Ottoman Empire 1683-1923 178, 179/3 Poland 1772-95 151/5 Poland-Lithuania 1462-1672 151/4 population 1700-1900 210-11/1, 210/1 religion 750-1450 62/1 revolts 1618-80 156, 156/1 Revolution 1917-1939 219, 222-23 since 1989 262, 263/3 Sweden 1500-1795 150, 150/1 trady 950-1300 100 treaty settlements 1814-15 172/1 trade 950-1300 100 treaty settlements 1814-15 172/1 Vikings 800-1100 78, 79 Russian Federation 1970s 236/2 since 1991 262/1, 263 Russian Principalities 102/1, 106/1 Russian Revolution 1905 181 1917 222-23 Russo-Japanese War (1904-5) 180, 181 Ruthenians 175/3 Rwanda 1500–1800 136/1 c.1840 204/1 since 1939 246/2, 256/1, 256/2, 266/1, 275/3, 278/1 Ryazan 222/1 Ryukyu Islands 197/2, 200/3, 252/1



'S Hertogenbosch 103/3 S-m-k-rts 78/2

Sa Huynh 52/2, 53/1 Saar 220/2, 233/3 Saarland 230/2 Saavedra, Hernando Arias de 116–17/1, 116/2, 117 Saba 193/3 Sabah 250/1 Sabotiers 156/1 Sabratha 38/3 Sacajawea 182 Sacul, Mesoamerica 84/2 Sado Island 141/2 Safavid Empire 118/1, 142–43, 143/3 Saga 141/2 Sagamihara 141/2, 252/1 Saganoseki 141/2 Sahara Desert 22/1 Sahr-i Sohkta 50/1 Saidor 235/3 Saigo 141/2 Saigon 196/1, 197/2 see also Ho Chi Minh City Sailendras 64/2, 65 St Acheul 17/2 St-Amand 75/3 St-Amand 75/3 St Andrews, Scotland 93/4, 134/1 St Augustine, Florida 185/3 St Barthélemy, Lesser Antilles 193/3, 247/3 St Barthélemy, Lesser Antilles 193/3, 247/3 St Christopher, Lesser Antilles see also St Kitts and Nevis 193/3 193/3 St Croix 125/2, 130/1, 193/3 St-Denis, France 74/2, 75/3 St-Dizier, Siege of (1544) 158/1 St Domingue 125/2, 127, 127/2, 130/1, 190/1 see also Haiti St Emmeram 75/3 St Eustatius 193/3 St Gall 75/3 St Germain-des-Prés 75/3 St Germain, Treaty of (1919) 175, 221 St-Gilles 101/4 St Helena 130/1, 246/2, 247/4 St John, Canada 189/3, 208/1 St John, Lesser Antilles 193/3 St John Island, China 118/1 St Kitts 125/2 St Kitts and Nevis 247/3 St-Liô 79/3 St Louis, United States 183/3, 186/1, 187/3, 210/1 St Louis, West Africa 22/2, 130/1, 204/1 St Lucia 125/2, 193/3, 247/3 St-Malo 130/1 St-Malo 130/1 St Martin, Lesser Antilles 193/3, 247/3 St Maximin 75/3 St-Médard 74/2, 75/3 St Mihiel, Battle of (1918) 219/2 St Moving 21/3 St Moritz 21/3 St-Omer 74/2, 103/3 St Paul, Minnesota 187/3 St Peter, Lands of 74/2, 75/3 St Peter, Lands of 74/2, 75/3 St Peter, Patrimony of 90/1, 147/3, 176/2 St Petersburg see also Leningrad; Petrograd 1450–1795 134/1, 149, 158/1 1800–1914 172/2, 181/3, 210/1 St Pierre and Miquelon 130/1, 159/3, 246/2 St-Quentin, Battle of (1557) 158/1, 159 St Riquier 74/2, 75/3 St Thomas Lesser Antilles 130/1, 193/3 St Thomas, Lesser Antilles 130/1, 193/3 St Trond 107/4 St Vincent, West Indies 125/2, 193/3, 247/3 Saint-Germain, Treaty of (1919) 175, 220/2, 221 221 Saintonge, County of 92/1 Saipan 235/3 Saka 43/1 Sakai 141/3, 200/1, 252/1 Sakala 47/3 Sakas 46, 46/1, 46/2, 51, 51/4, 53/1 Sakata 141/2 Sakatchi–Alyan 50/2 Sakha 263 see also Yakutia Sakhalin 180/1, 200/3 Sahaan 100 Karafuto Sakuzi 23/3 Saladin 89, 94, 95/3 Salamanca, 102/1, 134/1, 231/3 Salamanca, Battle of (1706) 174/1 Salamanca, Battle of (1812) 166/2 Salamis 37/3 Salamis, Battle of (480 BC) 41, 41/3 Salayar 197/2 Salazar, António de Oliveira 231/4 Salerno 101/4, 103/2, 134/1, 172/2 Salghurids 88/3, 89 Salians 74, 74/1, 90, 90/1

Salinas la Blanca, Mesoamerica 24/3

Salmon, North America 108/1, 108/2 Salona 45/4 Salonae 54/1 Salonika see Thessalonica Salt Lake City 183/3 Salts Cave, North America 25/2 Saltukids of Erzerum 88/3 Saluzzo 147/3 Salvador, Brazil 227/1 Salzburg 500-1500 74/2, 75/3, 107/4 c.1770 *134/1* 1803–1914 *174/1*, *175/2* Samanids 69, 69/3 Samar 196/1, 197/2 Samari 148/2, 181/3, 222/1 Samaria 45/3 Samarqand Saniarqana 150 BC-AD 500 53/1 630-1500 69/1, 72, 72/1, 98/1, 99, 104/1 1928-39 223/3 Sambas 119/2, 196/1 Samnites 54 Samoa 26, 26/1 Samogitia 151/5 Samori 206/1 Samos 142/1 Samosata 67/1 Samoussy 74/2 Samoyeds 148/2 Samudra 62/1, 119/2 Samun Dukiya 23/3 Samurai 87, 140 San Candida 45/4 San Diego, Mexico 208/1 San Diego, Peru 34/1 San Francisco 187/3, 208/1, 210/1 San Jacinto, Battle of (1836) 182 San José, Costa Rica 227/1 San José Mogote, Mesoamerica 24/3, 32/1, 32/2 San Juan 208/1 San Lorenzo, Mesoamerica 32/1 San Luis Potosi, New Spain 122/1 San Marino 147/3 San Martín, José de 190/2, 191 San Pedro de Atacama, Peru 35/3 San Rafael, Central America 24/1 San Salvador 226/1 San Sebastian, Spain 152/1 Sancere 166/1 Sancere 166/1 Sanchi 44/2, 47/4 Sand Creek, Battle of (1864) 183/4 Sandakan Death March 234/2 Sandwich 75/4 Sang–I Chakmakh 50/1 Sanga 82 Sangihe Islands 196/1, 197/2 Sangiran 17/2 Sangju-mok 87/3 Sango 23/4 Sannai 18/1 Sanshui 199/2 Santa Cruz, Battle of (1942) 235/3 Santa Fe, USA 183/3 Santa Fe, USA 183/3 Santa Fe Trail 182, 183/3 Santa Maria Bogata 121/4 Santa Marta, Colombia 121/4 Santa Marta, Mesico 85/3 Santa Rosa, Peru 34/2 Santiago, Chile 1400–1780 110/1, 121/4, 122/2 1800–1900 190/2, 210/1 since 1914 237/4 since 1914 227/1, 281/4 Santiago, Cuba 122/1, 130/1 Santiago, Guatemala 122/1 Santiago de Compostela, Spain 134/1 Santo Domingo see also Dominican Republic 1500–1800 *122/1*, *127/2* 1800–1914 *190/1*, *191/3* 1914–45 227/1 São Paulo, Brazil 227/1, 274, 281/4 São Paulo de Loanda, Southwest Africa 1.30/1São Thomé, southeast India 145/3 São Tomé & Príncipe, Africa 204/1, 206/1, 256/1 Saone 94/2 Sapporo 200/1, 252/1 Saqqara 37/2 Saragossa see Zaragoza Sarai 104/1 Sarai Nahar Rai 18/1 Sarajevo 267/3 Sarandip see also Ceylon; Sri Lanka 89/4 Saratoga, Battle of (1777) 165, 165/3 Saratov 181/3, 222/1, 223/3

Sarawak 196/1, 197/2, 208/1, 211/1, 250/1 Sardinia 2000-1000 вс 36/1, 37/3 с. 800 вс 38/3 e.1560 146/1 c.1560 146/1 1815-70 172/1, 176/1, 176/2 Black Death 1347-52 105/2 crown of Aragon 1300 92/3 First World War 220/1 France 1793–1815 *166/1*, *167/3* Genoese territory 1015–1300 101, *101/4* Habsburg Empire 1556–1720 *152/1*, 174/1 Phoenician settlement c.800 BC 38/2 Pisan territory 1015–1300 101, 101/4 Reformation 1526–1765 154/1 Roman Empire 500 BC-AD 400 54, 54/1, 55/2.55/3 Second World War 232/1, 233/2 Triple Alliance 1882 216/2 urbanization 1500–1800 132/1, 132/2, 132/3, 133/4 Sardis 42/3 Sargon I, King of Akkad 28 Sargon II, King of Assyria 39 Sarkel 78/2 Sarmatians 51, 51/4, 53/1, 56/2, 57/3, 76/1 Sarmiento, Pedro de 116-17/1, 116/2, 117 Sarmizegetusa 55/1 Sarnath 44/2. 47/4 Sarnowo, northern Europe 20/1 Sarskii Fort 78/2 Sasanian Empire 44/1, 45, 50, 51/5, 68, 69/1 Sasebo 200/1 Saskatchewan 189, 189/3 Saskatoon, Canada 188/2 Satavahana kingdom 53/1 Satavahanas 46, 46/1, 46/2 Saudi Arabia democracy since 1914 268/1 economy since 1945 272/1 Human Development Index 1994 279/2 infant mortality rate 1990–95 277/3 migration 1918–98 275/3 oil crisis 1973–74 272/2 population since 1945 274/1 since 1945 260/1, 261 women in employment 1990s 270/2 Saul, King of Israel 38 Saumur 155/3 Saumur 135/3 Sauromates 51/4, 53/1 Savannah, USA 185/3 Savannah, Battle of (1779) 165/3 Savery, Thomas 135 Savona 101/4 Savov oy 950–1500 90/1, 103/2, 106/1 1500–1765 146/1, 147/2, 147/3, 152/1, 155/3 135/5 1789–94 166/1, 174/1, 176/2 Saxons 56, 56/2, 57/4, 74/1 Saxony 500-900 74/2, 75 c.1560 *146/1* economy 950–1300 100, *100/1* German unification 1815–71 *177/4* German unmeation 1515–171177/4 Habsburg Empire 1618–1700 153/3 Holy Roman Empire e.950–1360 90/1 Reformation 1526–1765 154/1, 155 religion 750–1450 62/1 Slavie states 800–1000 70/2, 71 Sayil, Mesoamerica 84/2 Seandinavia 8000-200 BC 21 800-1300 78-79, 100 Scapa Flow 208/1 Schaffhausen 90/2, 155/2 Schaum–Burguppe 177/4 Schemnitz 135/2 Schio 135/2 Schleswig 154/1, 177/4 Schleswig-Holstein 177/3 Schlieffen Plan 218, 219/2 Schweidnitz, Battle of (1642) 159/2 Schweigen 74/2 Schweinfurt 232/1 Schweinfurth, Georg August 205/3 Schwiebus 157/3 Schwyz 90/2, 155/2 Scoggin, North America 25/2 Scotland 900-1300 93. 93/4 e.1560 146/1 c.1500 1407 colonies in Canada 188–89, 188/1 Great Schism (1378–1417) 107/3 Hundred Years War (1337–1453) 106 industrial economy 1650–1750 129/2 Reformation 1526–1765 154/1 revolts 1618-80 156, 156/1

urbanization 1500-1800 132/1, 132/2, 132/3, 133/4 Vikings 800–1100 78, 78/1, 78/2 Seotti 57/4 Seythians 51, 51/4, 53/1 Sea Peoples 37, 37/3 Seattle 208/1 Seattle 208/1 Sebastea 67/1, 67/3 Sechin Alto, Peru 34/1 Second World War Africa 256 Asia 1931-45 234-35 effects 238-39, 238/1, 246, 272 Europe 232-33 India 248 Latin America 226/4, 227 Middle East 260 United States 227 Versailles Treaty 221 Sedalia Trail 183/3 Sedan 155/3 Segovia, Spain 156/1 Segu 130/1, 136/1, 204/1 Segusio 54/1 Seibal, Mesoamerica 32/1, 84/2 Seilles 74/2 Selestat 74/2 Seleucia 67/1, 67/3 Seleucids 43, 43/4 Seleucus 43, 43/4 Seleucus 43, 43/4 Selim I (the Grim), Ottoman sultan 142/1, 143 Selinus 40/2 Seljuk Sultanate, Great 88-89, 88/2, 94, 94/1 Seljuks 88/3, 94/1, 94/2, 95/3, 96, 98/1 Selkirk, Lord 188–89 Selwyn, G A 202/1 Semarang 251/3 Sembiran 53/1 Semipalatinsk 223/3 Sendai 141/2, 141/3, 200/1, 252/1 Senegal 750–1450 62/1 1800-80 204/1, 206/1 1939 246/2, 256/1, 256/2, 277/3, 279/2 Sennâr 204/1 Sens 79/3 Sentis 74/2 Senusret I 37/2 Senusret III 37/2 Seoul see also Hanyong to AD 600 44/2 1800-1911 198/1 1800–1911 1987 1960–1990s 274, 281/4 Sephardim 142 Septimania 74/1, 74/2 Sequeira, Diogo Lopes de 117/1 Serampore 119/2, 145/3 Sorbia Serbia c.1400 106/1 e.1560 146/1 c.1560 146/1 Byzantine Empire 1025–1360 96/1, 97/3 First World War 216/2, 217, 218, 220/1 Habsburg Empire 1718–39 174/1 industrialization 1830–1914 171/3 Ottoman Empire 1389–1878 97, 97/4, 142/1, 178/1, 178/2, 217/3 Second World War 233/2 since 1989 264/1, 265, 265/3 urban communities c.1300 102/1 rbs Serbs 200–1500 74/2, 96 1900–1914 175, 175/3 since 1989 265, 265/3, 267/3, 269/2 Serpent Mound, North America 25/2 Serres 67/1 Serrey 157/3 Seriey 1373 Sesklo, southeast Europe 20/1 Sevastopol 181/3, 222/1 Seven Day Battle (1862) 185/3 Seven Weeks War (1866) 177 Seven Years War (1756-63) 123, 125, 125/3, 128, 164, 188 Seville 1000-1500 102, 102/1, 107/4 centre of learning c.1770 134/1 colonial trade c.1770 130/1 population 1600–1800 128/1, 132/2, 132/3, 133/4 revolts 1618-80 156/1 silver trade 1650-1750 131/2 Sèvres, Treaty of (1920) 179, 179/4, 220/2, 221/3 Seychelles 208/1, 247/2, 247/4, 273/3 Shaanxi province 224 Shaftesbury 79/4 Shah Jahan, Mughal Emperor 145 Shah-Armanids 88/3 Shahdad 29/3, 50/1

Shahr-i Sohta 29/3 Shama 137/2 Shandong 225 Shang eivilization 30–31, *31/2*, *31/3* Shanghai 1368-1644 138/1 1800-1911 198/1, 199/2, 199/3, 199/4, 208/1, 211/1 since 1960 254/1, 255/2, 255/3, 274 Shanghai, Battle of (1949) 225/2 Shangqiu 31/3 Shangqiu 31/3 Shanidar 17/2, 18/1 Shantou 138/1, 199/2, 255/3 Shaoxing 138/1 Shashi 199/2 Shaffiel, England 133/4, 210/1, 232/1 Sheffield, England 133/4, 210/1, 232/1 Shekelesh 37/3 Shenandoah Valley, Battle of (1864) 185/3 Shenyang, 254/1, 255/2, 281/4 Shenyang, Battle of (1948) 225/2 Sher Shah 144 Sheadar 37/2 Sherden 37/3 Sherihum 29/3 Shetland Islands 78, 78/1, 78/2 Shevardnadze, Edward 263 Shi Huang Di 48, 49 Shiite Islam 750–1450 63, 88/1 1500–1680 143 since 1917 260–61, 260/1, 269/2 Shijiazhuang 254/1, 255/2, 255/3 Shillacoto 34/1 Shiloh, Battle of (1862) 185/3 Shilou 31/3 Shimoda 141/2 Shimonoseki 141/2 Shimosuwa 141/2 Shintoism 63, 63/3, 73/4, 269/2 Shirakawa 141/2 Shiraz 69/1, 104/1 Shitomir 223/3 Shizugadake, Battle of (1583) 87/4 Shizuoka 141/3, 200/1 Shizuoka 141/3, i Shoa 136/1 Shoebury 79/4 Shona 136/1 Shongweni 23/4 Shortugai 29/3 Shou Xian 199/4 Shrewsbury 93/4 Shu 53/1 Shuangduiji 225/2 Shum Laka 22/2 Shuzhou 199/4 Siak 196/1 Siam see also Thailand see also 4 nataria to 500 AD 19 750–1500 62/1, 63/3 1500–1790 118/1, 119/2, 119/3 1790–1914 196/1, 197, 197/2 since 1914 229/3 Siberia Siberia to AD 500 24/1 1500-1800 139, 149 1800-1914 180, 181, 199 since 1918 237, 275/3 Siberut 197/2 Sibir, Khanate of 148 Sican culture 84, 84/1 Sicilia 54/1 Sicilies, Kingdom of the Two 1130 96/1 1815-70 172/1, 172/2, 173/3, 176, 176/1, 176/2Sicily 1200–400 BC 37/3, 38/3, 40, 40/2 950–1300 100, 100/1, 101, 101/4, 102/1 1350–1500 106, 107/3 c.1560 146/1 Black Death 1347-52 105/2 Byzantine Empire 527–1025 67/1 civil unrest 1820–49 172/2, 173/3 Habsburg Empire 1490–1814 152, 152/1, 174/1Holy Roman Empire 1194-1268 90 Industrial economy 1650–1750 20/2 population c.1650 128/1 Roman Empire 500 BC-AD 400 55/2, 55/3 Second World War 233, 233/2 Triple Alliance (1882) 216/2 unification of Italy 1859–70 176/2 unification of Italy 1859–70 176/2 urbanization 1500-1800 132/1, 132/2, 132/3, 133/4 Sicuani, Peru 35/3 Side 67/3 Sidon 36/1, 38, 42/3 Siena 1500-59 147/3 Black Death 1347–52 104, 105/2 centre of learning c.1770 134/1

Habsburg Empire 1556–1618 152/1 population c.1300–1500 102/1, 103/2 Siena, Siege of (1556) 158/1 Sierra Leone 1450–1600 116 1700–1914 206/1, 208/1, 210/1 Commonwealth of Nations since 1945 247/4 democracy since 1939 256/2 Gross National Product 1995 278/1 independence 1961 246/2, 256/1 standard of living since 1945 278 United Nations operation from 1998 266/1 Sigeum 41/4 Sigirya 44/2 Siguenza 134/1 Sijilmasa 81/3 Sikhism 248, 248, 249/3, 269/2 Sikkim 194/2, 195/3, 248/1 Sikesia 950–1360 71/4, 90/1, 91/3, 98/2 1490–1700 146/1, 152/1, 153/3, 154/1, 157/3, 159/2 1700-1871 174/1, 177/4, 196/1 Silistria, Black Sea 158/1 Silistria, Black Sea 158/1 Silk Road 47, 47/4, 52, 52–53/1, 72 Silla kingdom 73, 73/3, 73/4 Simao 199/2 Simbirsk 181/3 Sinai 260, 261/3 Sind nd 630–1000 69/1 1526–1765 144/4 1843–1914 194/2, 195/3 1930s 248/1 Singapore 1500-1790 118/1, 119/2, 131/1 1792-1914 196, 196/1, 197/2, 208/1 air pollution 1990s 281/4 Commonwealth of Nations since 1945 247/4 241/4 computer ownership 283/3 democracy since 1914 268/1 economy since 1945 272/1 independence 1963 247/2, 250/1 Japan 1995 253/3 population 1990s 251/3 Second World War 234/2, 235 since 1920 251 trade 1980 273/3 Singhasari 65 Singidunum 76/2 see also Belgrade Singkil 196/1 Sinkiang 62/1 Sino-French War (1883–85) 198/1, 199 Sino-Japanese War (1894–95) 198, 198/1, 199, 201 Sinop 45/4 Sinope 40/2 Sioux 183/4 Sipan, Peru 34/2, 35, 35/4 Siraf 83/2 Siraj–ud–Daula, Nawab of Bengal 194 Sirba 81/3 Sirmium 67/1, 76/1 Sironj 144/2 Sistan 69/1, 69/2, 88/2 Sitagroi, southeast Europe 20/1 Sitka 208/1 Siwa 42/3, 81/3 Six Nations 164 Skara Brae, British Isles 20/1 Skipton 93/4 Skopie 67/1 Slave Coast 137/2 Slavonia 174/1, 267/3 Slavs 500-1356 66, 70-71, 76/2, 77/3, 91, 96 Slezanians 70/2 Slovakia c.1000 71/4 1921–39 230/2 since 1939 233/2, 264/1, 265, 265/2 Slovaks 175/3 Slovenes 175/3 Slovenia 264/1, 265, 265/2, 265/3 Sluys, Battle of (1340) 106/2 Smetona, Antanas 231/4 Smith, Adam 128 Smolensk c.1000 70, 71/4 1450–1795 149, *158/1* 1905–7 *181/3* since 1914 222/1 Smyrna 67/3, 97/3, 179/4, 210/1 Snaketown, USA 108, 108/1 Society Islands 26/1, 246/2 Socotra 118/1, 130/1

Soest 91/3 Sofala 83 Sofia 97/4, 102/1, 223/2, 264/1 Soha 9//4, 102/1, 223/2, 264/1 Sogdiana 53/1, 72/1 Sogyong 87/3 Sokhumi 263/2 Sokoto 81/3, 204/1 Solferino, Battle of (1859) 176/2 Solidarity trade union 264 Solis, Juan Diaz de 120/1 Solomon, King of Israel 38 Solomon Islands 10,000 BC-AD 1000 26/1 1450–1600 117 since 1914 234/2, 247/2, 247/4 Solothurn 90/2, 155/2 Somali 82, 136/1 Somali Republic 256/1, 256/2 Somalia 750-1450 62/1 since 1945 242/1, 246/2, 266/1, 267, 274/1, 277/4 Somaliland see British Somaliland; French Somaliland; Italian Somaliland Sombrerete, New Vizcaya 122/1 Somerset Levels, British Isles 20/1 Somme, Battles of the (1916, 1918) 218, 218/3, 219/2 Somme Bionne 21/4 Somme Donne 21/4 Somosierra Pass, Battle of (1808) 166/2 Song dynasty 86, 86/1, 87, 87/2, 98/1, 99 Songhay Empire 80/1, 81 Songjiang 138/1 Sonbooker 40 Sophoeles 40 Sopron 21/4 Sorbs 70/2, 71, 74/2 Sosan 44/2 Sotho 136/1 Sotka-koh 29/4 Soto, Hernando de 120/2, 121 South Africa British Empire 1880–1914 206/1, 208/1 Commonwealth of Nations since 1945 247/4 247/4 computer ownership 283/3 democracy since 1939 256/2 education 1995 279/3 female suffrage 270/1 First World War 219 mandates 1939 246/1 migration 1918-98 275/3 since 1939 257, 257/3, 257/4 South African (Boer) War (1899–1902) 189, 206, 206/2, 207, 217 South America see Latin America South Asia South Asia since 1920 248–49 South Australia 203/2 South Carolina admission to United States 182/1 American Civil War 184, 185, 185/3 slavery 126, 184/1, 184/2 South Dakota 182/1 South Georgia 246/2, 247/4 South Korea car ownership and production 1990s 282/1 282/1 computer ownership 283/3 distribution of wealth 278 Japan 1995 253/3 Korean War 242/1, 244, 244/2 migration 1918–98 275/3 trade 1980 273/3 South Ossetia 262, 263/2 South Ossetia 262, 263/2 South Prussia 151/5 South Sandwich Group 246/2, 247/4 South Tyrol 230/1 South Vietnam 250/2 Southampton, England 79/4, 101/3, 232/1 Southeast Asia 10,000 BC-AD 1000 26 150 BC-AD 500 52, 52/2, 53/1 500-1500 64-65 1790-1914 196-97 since 1920 250–51 immigration 1500–1914 211/2 population 1800–1900 211/1 trade 1200–1450 65/3 Southern Netherlands 1556–1618 152/1 Southern Rhodesia 206/1 Southwark 79/4 Soviet Union see also Russia; Russian Federation 1928–39 *223/3* 1945–89 236–37, *236/1*, *236/2* since 1989 262–63, 264 China since 1949 254, 255 Cold War 242–43, 244–45 COMECON 238/2 Cuban Missile Crisis 244, 245/3

economic development 1945-89 236-37, 237/3 European colonialism since 1945 247 female suffrage 270/1 First World War 220/2, 221, 221/3, 221/4 industrialization 1928–39 223, 223/3 interventions overseas 245/1 labour camps 223/3 occupation of Poland 1939 230/2 oil crisis 1973–74 272/2 Russian Revolution 1917–39 222, 223/3 Second World War 232–33, 232/1, 233/2, 233/3, 235/3 Sonaish Civil War 231 237/3 Spanish Civil War 231 Soweto 257/3 Spain 1500-1600 146, 146/1 1600-1785 156, 156/1, 157 since 1945 238/1, 238/2, 239, 273/3, 275/3, 282/1 Africa 1800–80 204, 204/1 Africa 1880–1939 206/1 American Revolution 165 American Revolution 165 Asia 1500–1790 *119/2* barbarian invasions 100–500 56, 57 Caribbean 1500–1780 120–21, 122–23, *122/1, 123/3,* 124–25, *124/1, 125/2* civil unrest 1820 172, *172/2* colonial empire c.1770 130, 130–31/1 colonial empire 1880–1914 208/1 colonial empire since 1945 246–47/2, *246/1* 246/1 Counter-Reformation 1526–1765 155 economy 1620–1790 128, *129/2* exploration 1450–1600 *116–17/1*, *116/2*, 117 117 fascism 1923-39 231, 231/3, 231/4 First World War 218/1 France 1793-1815 166, 166/1, 166/2, 167, 167/3 Great Depression 1929–33 228/2, 229/3 Habsburg Empire 1490–1700 152/1, Habsburg Empire 1700-1919 174, 174/1 industrialization 1830-1914 170/1, 171, 171/3Islamic dynasties 630–1300 68/1, 88, 92/2, 93 92/2, 93 Italian lands 1500-59 147/3 Judaism 1500 BC-AD 600 45 Latin America 1500-1780 120-21, 122-23, 122/1, 122/2, 123/3 Latin America 1770-1914 190-91, 190/1, 191/3, 192 191/3, 192 North America 1500–1780 120–21, 124–25, 124/1, 125/3 North America 1793–1910 182/1 Phoenician settlement, c.800 EC 38/2 population 1620–1790 128, 128/1 Reformation 1526–1765 154/1 religions 600–1500 63 Roman Empire 500 BC-AD 400 54 Second World War 232/1, 233/2 slave trade 1500-1880 126-27, 126/1 Southeast Asia 1792-1914 196-97, 196/1 urbanization 1500-1800 132/1, 132/2, 132/3, 133/4 Vikings 800–1100 78, 78/2 warfare 1450–1750 158–59, 158/1, 159/2 239/2 Spalato 67/3 Spanish Civil War (1936–39) 231, 231/3 Spanish Guinea 208/1, 210/1 Spanish March 74/2 Spanish Morocco 206/1, 210/1, 232/1, 233/2 Spanish Netherlands 1500–1765 154/1, 157/2, 159/2 Spanish Road 152/1, 153 Spanish Sahara 206/1 Spanish-American War (1898) 192, 226 Spanish Succession, War of the (1701–14) 174, 174/1 Sparta 40–41, 41/3, 41/4, 43/4 Speke, John Hanning 205/3 Speyer 74/2 Sphakteria, Battle of (425 BC) 41/4 Spice Islands see Moluccas Spina 40/2 Spirit Cave 18/1 Spiro, Mississippi 109/3 Split 105/2 Spoleto 74/2, 103/2 Spotsylvania, Battle of (1864) 185/3 Sravana Belgola 47/3 Sravasti 47/3 Srebrenica 267/3 Sri Lanka

Earlina see also Ceylon; Sarandip 600 BC-AD 600 44/1, 44/2, 46, 47 since 1948 247/2, 247/4, 249, 249/3, 269/2 Sriksetra 52/2 Srinagar 144/1 Srivijaya Empire 64/2, 65 Srubnaya culture 50/2, 51 Stalin, Joseph 222, 223, 233, 236, 242, 244 Stalingrad 223/3 see also Tsaritsyn Stalingrad, Battle of (1942–43) 233 Stalino 223/3 Stalinobad 223/3 Stalinsk 223/3 Stalinsk 223/3 Standards of living since 1945 278–79 Stanley, Falklands 208/1 Stanley, Henry Morton 205/3 Stanwick 21/4 Staraia Ladoga 70, 71/3, 71/4, 78/2 Starbard 91/3 Starčevo, southeast Europe 20/1 Stare Hradisko 21/4 Staufen dynasty 90, 90/1, 102 Staveren 75/4, 91/3 Stavropol 181/3 Sterkfontein 16/1 Stettin 91/3, 107/4, 150/1 Stiena 21/4 Stirling 93/4 Stockholm 1350–1500 91/3, 107/4 1500–1800 *129/2*, *132/3*, *133/4*, *134/1*, *156/1* 1800–1900 *210/1* 1990s 281/4 Stolypin Reforms 181 Stolpen Reforms 181 Stone Tower, Kushan Empire 53/1 Stornhenge 21/3 Stormherge, Battle of (1899) 206/2 Straits Settlements , 196, 197/2 Stralsund 1300–1500 91/3, 102/1, 107/4 1500–1500 91/3, 102/1, 107/4 1500–1700 150/1, 158/1, 159/2 Strasbourg (Strassburg) 1697–1770 133/4, 134/1, 154/1 1789–94 166/1 Strassburg (Strasbourg) 500–1500 75/3, 102/1, 107/4 Stroganovs 148 Stuart, John McDouall 202/1 Sturt, Charles 202/1 Stuttgart 173/3 Styria 90/1, 174/1 Su Site, North America 108/1 Subawa 197/2 Subiaco 107/4 Suceava 102/1 Sucre, Antonio José de 190 Sudan dan 1800–1914 205, 206/1, 208/1 droughts 1984–98 277/4 independence 1956 246/2, 256, 256/1 migration 1918–98 275/3 political system 256/2 since 1945 260/1 US intervention 242/1 Sudetenland 230/2, 231 Sueves 56–57, 57/3, 57/4, 76/1, 77 Suez 131/2 Suez Canal 208, 260/1, 261, 261/3 Suhar 69/1 Suharto, Raden, Indonesian president 251 Suide 31/3 Suifenhe 255/3 Sukadana 65/3, 119/2, 196/1 Sukas .37/3 Sukhothai 65/3 Sula Islands 119/2 Sulawesi 52/2, 65/3 Sulariya 98/1 Sulariya 98/1 Sulu Arch 119/2, 196/1, 197/2 Sulu Islands 65/3 Sulu, Sultanate of 65/3 Sumatra 150 BC-AD 500 52/2 800-1500 62/1, 63/3, 64/2 1500–1790 118/1, 119/2, 119/3, 131/1, 139, 139/2 109, 109/2 1792–1914 196/1, 197/2 1990s 251/3 Sumatrans 64/2 Sumba 197/2 Sumbawa 119/2 Sumer 28, 28/1, 29/3 Sumerians 53 Sun Yat-sen 199, 224, 225 Sundgau 153/2 Sungir 16/3 Sunni Islam 88/1, 260-61, 260/1, 269/2 Sura 144/2

Surabaya 251/3 Surakarta, Java 196/1, 251/3 Surat 118/1, 119/2, 145/3, 194, 210/1 Surinam 130/1 see also Dutch Guiana since 1914 227/1, 246/2 Surkotada 29/4 Surparaka 47/3, 47/4 Surparata 47/3, 47/4 Sürttemburg Baden 172/1 Susa 42/3 Sutkagen-dor 29/4 Sutter's Fort 183/3 Suvarnagiri 47/3 Suzhou 138/1, 199/2, 211/1, 254/1, 255/2 Svein Forkbeard 79 Svendborg 91/3 Sverdlovsk see also Yekaterinburg 223/3 Svodín, eastern Europe 20/1 Swabia 90/1, 153/3 Swahili settlement 82, 82/1, 83 Swartkrans 16/1 Swazi 204/1, 205 Swaziland 1880–1914 206/1 since 1914 246/2, 247/4, 256/1, 268/1, 279/3 279/3 Sweden 1350–1500 106, 106/1, 107/3 1500–1795 146/1, 147, 150–51, 150/3 colonial trade c.1770 130/1 First World War 218/1, 220/1, 220/2 Great Depression 1929–33 228, 228/2 industrial economy 1650–1750 129/2 industrial economy 1650–1750 158/2 Napoleonic Europe 1796–1815 167 Reformation 1526–1765 154/1 religion 750–1450 62/1 revolts 1618–80 156, 156/1 Russia 1462–1795 149, 149/3 Second World War 232/1, 233/2, 233/3 since 1945 238/1, 238/2, 272/1, 278/1 trade 950–1300 100 urbanization 1500–1800 133/4 Vikings 800–1100 78, 78/2, 79 warfare 1450–1750 158/1, 159/2 Swellendam 257/3 Swiss Confederation eco of Switzerland Sweden Swiss Confederation see also Switzerland 1291–1529 90/2 c.1400 106/1 1500–1600 146, 146/1, 147/3 industrial economy 1650–1750 129/2 urbanization 1500–1800 132/1, 132/2, 132/3, 133/4 Switzerland see also Swiss Confederation 1291–1529 90/2 1291-1327 90/2 1815 172/1 First World War 218/1, 220/1, 220/2 industrialization 1830-1914 171, 171/2, 171/3 Reformation 1526–1765 155, 155/2 revolts 1618–80 156/1 Second World War 232/1, 233/2, 233/3 since 1945 238/1, 238/2, 272/1, 278/1 Syagrius 74, 74/1 Sybaris 40/2 Sydney 202, 211/1, 281/4 Syracusae 54/1 Syracuse 40/2, 187/3 Syria 2000-30 вс 36, 37, 37/2, 42/1, 43, 43/4 2000–30 вс 36, 37, 37/2, 42/1, 43, 43/4 c.1560 146/1 crusades 1095–1291 94 European trade 1100–1300 101/4 First World War 221/3 Great Seljuk Empire 1092 88/2 Greek colonies 750–400 вс 40, 40/2 Islamic conquest 634–644 68, 68/1, 69 Outcomest Familia 1500 1690 142/1 Ottoman Empire 1500–1683 *143/1* Ottoman Empire 1683–1920 *179/1* Roman Empire 500 BC-AD 400 54, *55/1*, *55/3* Second World War 232/1, 233/2 since 1945 246/2, 260, 260/1, 261, 261/3, 269/2, 277/3 Syriam 118/1, 119/2 Syrian Limes 55/2 Syzrun 222/1

Tabaristan 69/1, 69/2

Tabuk 68/1 Taena 190/2

Tadmekka *81/3* Tagara 47/3 Taggenburg 155/2 Tagliacozzo, Battle of (1268) 90/1 Tahert 68/1, 81/3 Tahiti 26/1, 27, 246/2 Tai Shan 44/2 Taipei 254/1 Taiping Rebellion (1851-64) 199, 199/3 Taiwan see also Formosa to 1000 19, 19/4, 26, 26/1 1500–1790 119/2 1792–1914 196/1, 197/2, 198/1, 199/2 1792-1914 196/1, 197/2, 198/1, 199/2 1867-1937 200/3 China 1911-49 225, 225/2, 234/1 Ming period 1368-1644 138/1, 139, 139/3 religion c.1500 63/3 since 1945 242/1, 245/1, 254/1, 273/3, 283/3 Taiyuan 72/2, 199/4, 254/1, 255/2, 255/3 Taiyuan 72/2, 199/4, 254/1, 255/2, 255/3 Taiyuan 72/2, 199/4, 239/1, 235/2, 235/3 Taizu, Emperor of Japan 86, 138 Tajikistan 236/2, 262/1, 263, 266/1, 279/2 Takada 141/3 Takanatsu 141/3 Takamatsu, Battle of (1582) 87/4 Takedda 81/3 Takht-i-Bahi 44/2 Takrur 80, 80/1, 81/3 Taksasila 47/3, 47/4 Takua Pa 52/2 Talas River, Battle of the (751) 69/1, 72/1, 73 Talaud Islands 196/1, 197/2 Talavera, Battle of (1809) 166/2 Talca 190/2 Talcahuano, Battle of (1817) 190/2 Taliban 243, 261 Tallian 243, 261 Tall-i Qaleh 29/3 Tambo Colorado 110/1 Tambo Viejo, Peru 34/2 Tamboy 181/3, 222/1 Tambralinga 64/1 Tamerlane see Timur-leng Tamil Nadu 249/3 Tamils 46, 46/2, 249, 269/2 Tamil Tigers 269 Tampa 208/1 Tamralipti 600 BC-AD 500 47/3, 47/4, 53/1 500-1500 83/2, 104/1 Tamraparni 53/1 Tamtsag-Bulak 50/2 Tamuin 85/3 Tanais 40/2 Tanais 40/2 Tancah 85/3 Tanega Shima 118/1, 119/2 Tanfield Lea 135/2 Tang dynasty 62, 72–73, 72/1, 86 Tangier 68/1, 146/1, 158/1, 205/3 Tangku Truce (1933) 200/3 Tangshan 254/1 Tangut people 86, 86/1, 87 Tanimbar 119/2, 196/1, 197/2 Tanjore 119/3, 144/2 Tannenberg, Battle of (1914) 218/1, 219 Tanshui 13/8/1 7/8/1 Tantra 63 Tantra 63 Tanum 21/3 Tanzania see also German East Africa Commonwealth of Nations since 1945 247/4 democracy since 1939 256/2 Gross National Product 1995 278/1 independence 1961 246/2, 256/1, 257 migration 1918–98 275/3 Taoism see Daoism Tarascan Empire 85, 85/4, 111, 111/3 Tarawa 235/3 Tarraco 54/1 Tarraconensis 54/1 Tarsus 36/1, 37/3, 42/3, 55/1, 67/1 Tartaria, southeast Europe 20/1 Tartessus 38/3 Taruga 23/3 Taruma 53/1 Tarut 29/3 Tashkent 223/3 Tasman, Abel Janszoon 202, 202/1 Tasmania see also Van Dieman's Land 27/2, 202, 202/1, 203/2 Tatars 148, 148/1 Tatarstan 263 Tatta 144/2, 145/3 Taung 16/1 Taurida 149/3 Tauroggen 157/3 Taxila 42/3, 53/1 Tayma 68/1 Tbilisi 263/2

Tunis, Siege of (1535) 158/1

*see als*o Tiflis Tchissanga *23/3* Tecklenburg 157/3 Tegdaoust 81, 81/3 Tegernsee 75/3 Tegheida 1/3 Tegucigalpa, Honduras 226/1 Tehran 281/4 Teke 204/1 Telingana 89/4 Tell 37/3 Tell 37/3 Tell Abul Hureyra 18/2 Tell Arpachiyeh 19/3 Tell es-Sawwan 19/3 Tell es-Suleimen 29/3 Tell Halaf 19/3 Teil Halat 19/3 Teilicherry 145/3 Temujin see Chinggis Khan Tenasserim 19/2, 196/1 Tengchong 19/2, 199/4 Tennessee 182/1, 184, 184/1, 184/2, 185/3 Tenochtitlan 110, 111, 111/4, 120, 120/2, 120/3 Teopantecuanitlan, Mesoamerica 32/1 Teotihuacan, Mesoamerica 32/2, 33, 33/3 Teotihuacan Empire 32–33, 32/2 Teotitlan 111/3 Tepanecs 110 Tepe Sialk 29/3 Tepe Yahya 19/3, 29/3, 50/1 Tequixquiae 24/1 Teresh 37/3 Ternate 65/3, 118, 118/1, 196/1 Ternier 147/3 Ternifine 17/2 Terra Amata 17/2 terrorism 243, 243 Tet offensive (1968) 251 Tete 205/3 Teuchitlan 85, 85/4 Teusino, Treaty of (1595) 150 Teutonic Knights 91, 91/3, 106/1, 150, 154/1 Texas 1824–67 193/2 American Civil War 184, 185/3 Slavery 184/1, 184/2 United States acquisition of 182, 182/1 Texcoco 110, 111, 111/4 Thaba Nchu 257/3 Thailand see also Siam see also stam Japan 1995 253/3 migration 1918–98 275/3 Second World War 234/2, 235, 235/3 since 1920 250, 250/1, 251 trade 1980 273/3 trade 1980 2733 trade since 1920s 251/3 urban population 1990s 251/3 Vietnam War 250/2 Thapsacus 42/3 Thapsus 38/3 Thatta 144/1 The Hague 103/3, 135/2 Thebes, Egypt 30/1, 37/2, 39 Thebes, Greece 37/3, 43, 67/1 Themistocles 41 Theoderic the Amal, King of the Ostrogoths 57 Theodosiopolis 67/1 Thera 40/2 Theravada Buddhism 44/2, 63/3, 197 Therma 41/3 Thermopylae 76/1 Thermopylae, Battle of (480 BC) 41, 41/3 Thessalonica to AD 500 45/4, 54/1 500–1500 67/1, 67/3, 96, 96/2, 97/4, 102/1 Thessaly 41/3, 41/4, 42/2, 43, 217/3 Thetford 79/3 Thionville 74/2 Thionville, Battle of (1643) 159/2 Thíra 36 Thirteen Colonies c.1770 130/1, 164/1 American Revolution 164-65, 164/2 Canada 188 Thirty Years War (1618-48) 150, 153, 155, 156, *159/2* Thompson, David 188, 188/2 Thorn 91/3, 107/4 Thorney 79/4 Thrace 41/3, 42, 42/2, 43, 55 Thracia 54–55/1 Three Emperors' Alliance (1881) 216/1, 217 Three Mile Island 280 Thurgau 90/2, 155/2 Thuringia 70/2, 74/2, 75, 90/1, 177/4 Thuringians 57/4, 74, 74/1

Thutmose I 37 Thutmose III 37, *37/2* Ti-n-Torha *22/1* Tiananmen Square, Beijing 255 Tiandai Shan 44/2 Tianjin 1368–1644 *138/1* 1800–1911 199/2, 211/1 since 1945 254/1, 255/2, 255/3 Tibarene 42/1 Tiberias, Kingdom of Jerusalem 94/2 Tiberius, Roman emperor 55 Tibet (Xizang) 1000–1398 86/1, 87/2, 89/4, 98/1 Manchu Qing dynasty 1644–1840 139, 1.39/3 139/3 religion 750-1500 62/1, 63/3 since 1945 249, 255 Tang period 618-907 72/1, 73 trade with Ming period China 1368-1644 138/1 Tichitt 22/2, 81/3 Ticino 147/3, 155/2 Tidore 65/3, 118/1, 196/1 Tiel 75/4 Tienen 103/3 Tievebulliagh, Ireland 20/1 Tiflis 69/1, 181/3, 223/3 see also Tbilisi Tikal, Mesoamerica 33, 33/3, 33/4, 84/2 Tiku 119/2 Tilantongo 85/4 Tilcara 110/1 Tillia-Tepe 51/4 Timbuktu 81/3, 204, 204/1, 205/3 Timerevo 71/3, 78/2 Timisoara 264/1 Timisoara, Battle of (1849) 175/4 Timor е.3,000 вс 19/4 c.3,000 BC 19/4 1500-1790 118/1, 119/2, 119/3, 131/1 1792-1914 196/1, 197/2 since 1914 234/2, 250/1 Timurid dynasty 99 Timur-leng (Tamerlane) 89/4, 97, 99, 99/4, 105 105 Tingis 38/3, 66/1 Tipasa 45/4 Tippu Tip 206/1 Tiryns 37/3 Tirzah 45/3 Tito, Josip Broz 236, 265 Tiumen 148/2 Tiwanaku, Peru 35, 35/3 Tjeker 37/3 Tjeker 37/3 Tlacopan 110, 111, 111/4 Tlatilco, Mesoamerica 32/1 Tlaxeala 120, 120/2, 120/3 Tlaxeallan 111/3 Tlemcen 81/3 Toba 141/2 Tobago 247, 125/2, 193/3, 247/3 Tobolsk 148/2, 223/3 Tobruk 232/1 Togo 1700–1914 206/1, 210/1 since 1939 246/2, 256/1, 256/2, 277/3 Tokugawa leyasu 87, 140 Tokugawa Shogunate 87, 87/4, 118, 140-41, 200-1 Tokushima 141/2, 141/3 Tokyo see also Edo 1450-1600 117/1 1800-1930 200/1, 211/1 since 1939 235/3, 252/1, 274, 281/4 Toledo 68/1, 102/1, 152/1, 156/1, 187/3 Tollancingo 85/3 Tollocan 111/3 Tolluca 21/4 Toltees 85, 85/3 Tome Bamba 110/1 Tokvo Tome Bamba 110/1 Tomsk 148/2, 223/3 Tonga 26, 26/1, 246/2, 247/4 Tongeren 103/3 Tonggyong 87/3 Tongsamdong 18/1 Tonina, Mesoamerica 33/4, 84/2 Tonkin 197/2 Tönning 158/1 Tordesillas, Treaty of (1494) 117 Torfosa 94/2 Torksey 79/3 Toro 19/4, 204/1 Toronto 189/3 Torralba-Ambrona 17/2 Torres, Luis Vaez 202/1 Tortuguero, Mesoamerica 84/2 Tosali 47/3 Tototepec 111/3

Tottori 141/2

Toul 147, 147/2 Toulon 158/1, 166/1 Toulouse 102/1, 133/4, 134/1, 155/3 Toulouse, Battle of (1814) 167/2 Toulouse, County of 92/1, 93/5 Touraine, County of 92/1 Tournai 92/1, 103/3 Tours 500–1300 74/2, 75/3, 75/4, 102/1 1526–1800 155/3, 166/1 Trafalgar, Battle of (1805) 166/2, 167 Trail of Tears 183/4 Trajan 55 Trajanopolis 67/3 Tranquebar 119/2, 145/3 Trans-Jordan 179/1, 221/3, 232/1 Trans-Siberian Railway 180 Transkei 257/3 Transnistria 233/2 Transoxania 69/1 88/2 142/2 143 Transvaal 206/2 Transvlvania 1207–79 98/2 1500–1700 142/1, 146/1, 147, 153/3, 159/2 1700–1914 174/1, 175/2, 178/1, 178/2 Trapani 102/1 Trapezus 40/2, 55/2 Trastámara dynasty 106 Travancore 194/1, 1942, 195/3, 248/1 Travnik, southeast Europe 158/1 Trebizond bizond 500–1500 62/1, 67/1, 96, 97/4, 101/4 1500–1683 143/1 1683–1923 179/1 Trelleborg 79/5 Trelleborg 79/5 Trempeauleau 25/2 Treng-Ganu 62/1 Trent, Council of 154/1, 155 Trenton, Battle of (1776) 165/3 Tres Zapotes, Mesoamerica 32/1 Treviso 74/2, 103/2, 134/1 neviso 142, 1032, 134/1 Trianon, Treaty of (1920) 220/2 Triebel, Battle of (1647) 159/2 Triest 45/4, 90/1, 102/1, 134/1, 154/1 Trieste 23/1 Trieste 23/1 Trim 93/4 Trincomali 119/2, 145/3 Trinidad 120/1, 130/1, 193/3 Trinidad and Tobago since 1945 247, 247/3 Trinil 17/2 Tripartite Pact (1941) 232, 235 Triple Alliance (1882) 216/1, 216/2, 217 Triple Entente 216/2, 217, 218, 218–19/1 Tripoli, County of, Holy Land 94, 94/2, 95/3, 95/5 95/5 Tripoli, North Africa 1100–1300 101/4 1500–1683 142/1, 146/1 1683–1912 178/1, 204/1, 205/3, 210/1 Tripolis 38/3 Tripuri 47/3 Tristan da Cunha 246/2, 247/4 Trondheim 150/1 Trotsky, Leon 222, 223 Troy 37/3 Troves 400-1500 76/1, 100/1, 101, 102/1, 107/4 1526-1765 155/3 1789-94 166/1 Troyes, County of 92/1 Trujillo 190/2 Truk Islands 235, 235/3 Truman Doctrine 244 Truman, Harry S 242, 244 Trundholm 21/3 Tsaritsyn see also Stalingrad 1462–1795 148/2 1905–7 181/3 since 1914 222/1 Tskhinvali 263/2 Tsushima Strait, Battle of (1905) 201 Tswana 1.36/1 Tu people 31/3 Tuamotu 26/1 Tuamotu Arch 246/2 Tübingen 134/1 Tubuai Islands 246/2 Tula, Mexico 85, 85/3 Tula, Russia 158/1, 181/3, 222/1, 223/3 Tularosa Cave 25/2 Tulum 85/3 Tumbes 110/1, 121/4, 122/2 Tun-huang 47/4 Tungus 148/1, 148/2 Tunis 12th–13th century 101/4 1490–1700 142/1, 146/1, 152, 152/1 1683–1881 178/1, 204/1, 210/1

Tunisia 1880–1939 206/1 First World War 218/1 migration 1918–98 275/3 Second World War 232/1, 233, 233/2 since 1945 246/2, 256, 256/1, 256/2, 279/3 Tupae Amaru 190 Tupae Yupanqui 110 Tupián 122/2 Tupian 1222 Tupiza 110/1 Tureng Tepe 50/1 Turfan 44/2, 53/1, 104/1 Turin 1500–1770 103/2, 133/4, 134/1 1800–1770 103/2, 133/4, 134/1 1800–1900 172/2, 176/2, 210/1 Second World War 232/1 Turin, Battle of (1706) 174/1 Turkestan 104/1, 139, 139/3 Turkey see also Ottoman Empire See also Ortoman Empire 1920-24 179, 179/4 since 1945 244, 260/1, 261, 261/4 Cyprus since 1974 267/2 democracy since 1914 268/1 empire 1880–1914 208/1 First World War 218, 218–19/1, 220/2, 221, 221/3 Great Depression 1929–33 229/3 infant mortality rate 1990–95 277/3 Kurds 269/2 migration 1918–98 275/3 Second World War 232/1, 233/2 trade 1980 273/3 Turkish Beyliks 89/5 Turkmenia 50/1 Turkmenistan 236/2, 237/3, 262/1, 270/2 Turks and Caicos 247/3 Turuchansk 148/2 Tuscany 950–1350 90/1, 100/1 1737–1870 167/2, 174/1, 176/1, 176/2 Tusmore 104 Tustrup, northern Europe 20/1 Tutankhamun 37 Tuticorin 144/2 Tutishcainyo 25/4 Tutsis 269/2 Tuvalu 247/2, 247/4 Tuzigoot 108/1 Tuzla 267/3 Tver 148/1, 181/3, 222/1 Tyana 67/1 Tyras 40/2 Tyre 36/1, 38, 42/3, 67/3, 94/2 Tyrnau 134/1 Tyrol 950–1360 90/1, 91/3 1490–1765 *152/1*, 153, *154/1* 1700–1914 *174/1* Tzinacantlan 111/3 Tzintzuntzan 85/4



U-Thong 52/2 Uai Bobo 18/1, 52/2 Uan Muhugiag 22/2 Uaxactun 33, 33/4, 84/2 Ubidine 103/2 Ufai 181/3, 222/1, 223/3 Uganda 1700–1900 206/1, 208/1, 210/1 since 1914 246/2, 247/4, 256/1, 274/1, 275/3 Ugarit 36/1, 37/3 Ujghirs 62/1, 72/1, 98/1 Uitenhage 257/3 Ujjain 14/1, 210/1 Ujiayini 47/3, 47/4 Ujung Pandang 251/3 Uyidek 175/4 Ukraine 300–1000 76–77 1500–1795 146/1, 149/3, 151/5, 156/1 1948–89 236/2, 237/3, 238/2 migration 1918–98 275/3 Russian Revolution 222/1 Second World War 232/1, 233/2, 233/3 since 1991 262, 262/1, 263 Ulan–Ude 223/3 Ulm, Battle of (1805) 167, 167/2 Ulmanis, Karlis 231/4 Ulmali 257/3 Umayud dynasty 69, 88, 88/1 Umlazi 257/3 Umm Dabaghiyeh 19/3 Umm-an Nar 29/3 United Arab Emirates 260/1, 268/1, 274/1, 277/3 United Kingdom see also England; Great Britain; Northern Ireland; Scotland; Wales colonial empire 1870-1914 208, 209, 209 colonial empire since 1945 246–247, 246–47/2, 246/1, 247/3 Commonwealth of Nations since 1945 247/4 Cyprus since 1960 267/2 distribution of wealth 278 economy since 1945 272/1, 272/2, 273/3 European Free Trade Area 238/2, 239 European Union 238/2 female suffrage 270/1 First World War 217 Great Depression 1929-33 228, 228/2, 229 industrialization 1830-1914 170, 170/1, 171, 171/2, 171/3 1717, 1712, 17123 Ireland conflict since 1914 268–69, 269/2 Japan since 1945 253 migration 1918–98 275/3 population 1700–1900 210/1 Second World War 232/1, 233/2, 238/1 urbanization 1800–1914 211 War of the Spanish Succession 1701–14 174, 174/1 United Nations colonialism since 1945 247 Conference on Environment and Development (1992) 280 Decade for Women 270 education since 1945 278-79 Human Development Index 278 Iraqi invasion of Kuwait 1991 261 Kashmir 249 Korean War 244/2 Monetary and Financial Conference (1944) 272 Palestine Conflict (1947–49) 261/2 peacekeeping since 1945 266–67 Universal Declaration of Human Rights (1948) 268 United Provinces of Central America 127/2, 191/3 United Provinces, India 248/1 United Provinces of the Netherlands see Netherlands Netherlands United States of America American Revolution (War of Independence 1775–83) 164–65, 165/3, 188 Australia 202–3 Canada 1763–1914 188 car ownership and production 1990s 282/1 Z3Z/1 Caribbean colonies 1830–1910 *193/3* China 1800–1911 *199/2* Civil Rights movement 240, *241/3* Civil War 1861–65 184–85, *185/3*, 187, 189 Cold War 242-43, 244-45, 245/3 colonies 1870-1914 209, 209, 209/2 colonies 1945-98 246-47/2, 246/1, 247/3 computer ownership 283, 283/3 distribution of wealth 278 economy since 1945 272-73, 272/1 expansion of 1783-1910 182-83, 182/2, 182/2 189 183/3 183/3 female suffrage 270–71, 271/4 First World War 219, 220, 226/3 Great Depression 1929–33 228, 228, 228/1, 229, 241 Gross National Product 1995 278/1 Gulf War (1990–91) 261 human ridhts singo 1018 268 human rights since 1918 268 immigration 187, 187 industrial growth 1790-1900 186-87, 186/1, 186/2, 187 intervention overseas since 1945 242-43, 242/1, 244, 245/1 Japan since 1945 252, 253 Latin America 1830–1945 192, 193/2, 226–27, 227/2 Latin America since 1945 259/2 League of Nations 221 Marshall Plan 239

Marshall Plan 239 migration 1918–98 275/3 New Zealand 202–3 oil crisis 1973–74 272/2 population 1700–1900 210/1, 211 population since 1900 240, 240, 240/1, 241/2, 241/3 population and urbanization 1900 187/3 Russian Revolution 222/1

Second World War 226/4, 227, 232, 233, 234, 235, 235/3 since 1900 240–41 slavery 1500–1880 127, 127/2, 184/1, 184/2 Southeast Asia 1870–1914 197, 197/2 Southeast Asia since 1920 250, 250/1 standard of living since 1945 278 terrorism 243, 243 trade routes 1880–1914 208/1 trade since 1945 243, 243/2 Vietnam War 250/2, 251 Universal Declaration of Human Rights (1948) 268 Unterwalden 90/2, 155/2 Upington 257/3 Upper Alsace 153/2 Upper Burma 197/2 Upper Canada 188, 188/1, 189 Upper Doab 194/1 Upper Palatinate 152/1, 154/1 Upper Volta 206/1 Uppsala, eastern Sweden 134/1 Ur 19/3, 28, 28/1, 29/3 Uraga 141/2 Uraiyur 47/3 Urartu 38/1, 39/4 Urban II, Pope 94 Urbino 134/1, 147/3 Urdaneta, André de 116–17/1, 116/2, 117 Urdunn 69/2 Urewe 23/4 Urgench 104/1 Uri 90/2, 155/2 Uruguay 1830–1914 191/3, 192/1 1914–45 226/3, 226/4, 227/1 since 1945 258/1, 259/3, 272/1, 273/3 since 1945 258/1, 259 Uruk 19/3, 28, 28/1, 37/1 see also Warka Ushkovskaya 50/2 Ushkur 44/2 Usmal, Mesoamerica 33/4 USSR see Soviet Union USs Kie Soviet Union Ust-Khemchik 50/2 Utah 182, 182/1, 184/2 Utatlan 85/3, 111/3 Ute people 183/4 Utica 38/2 Utrecht 75/3, 75/4, 103/3, 134/1, 153/2 Utrecht, Peace of (1713-14) 174, 174/1 Utrecht, Treaty of (1713) 157 Uwajima 141/2 Uxmal, Mesoamerica 84/2 Uzbeks 142/2 Uzbekistan 236/2, 237/3, 260/1, 262/1



Vaca, Alvar Núnez de 120/2, 121 Vaisali 47/3 Val Camonica 21/3 Valabhi 47/3 Valabni 47/3 Valais 90/2, 92/1, 155/2 Valdivia 25/4, 121, 121/4, 122/2 Valence, southern France 134/1 Valencia 500-1500 92/2, 92/3, 102/1 1500-1770 128/1, 132/1, 132/2, 132/3, 134/1, 152/1, 156/1 1800-1900 172/2 1936-39 231/3 Valenciennes 74/2, 103/3 Valladolid 102/1, 132/2, 134/1 Valladolid, Battle of (1808) 166/2 Valley of the Kings 37/2 Valley, Battle of (1792) 166/1 Valois 92/1 Valencia Valois 92/1 Valois dynasty 106, 106/2 Valparaiso 122/2 Valtellina 90/2, 147/3, 154/1, 155/2 Van Diemen's Land see also Tasmania 202 Vanavisi 47/3 Vancouver 188/2, 189/3, 208/1 Vancouver Island 188/2, 189 Vandals 56–57, 56/2, 57/3, 57/4 Vanderbijlpark 257/3 Vanuatu 26/1, 247/2, 247/4 Varanasi see also Benares 47/3 Vasco de Gama see Gama, Vasco da Vasili III, Grand Duke 148, 148/1 Vasilsursk 158/1 Vaskovskoe 50/2 Vatsagulma 47/3 Vaud 147/3, 155/2

Vaud, County of 92/1 Vedrin–lez–Namur 135/2 Velchev, Colonel 231 Venda 257/3 Vendome, County of 92/1 Venetia see also Venice 1797–1870 174/1, 175/2, 176, 176/1, 176/2 Venezuela 1500-1780 122/2, 123, 126, 127/2 1800-1914 190/2, 191/3, 192/1, 193, 1000-1714 1902, 1913, 1921, 193, 1921, 193, 1933, 210/1 1914-45 226/3, 226/4, 227/1, 229/3 since 1945 258/1, 259/3, 272/1, 272/2, 274/1 Venice nice see also Venetia 1350–1500 106 1500–1600 146/1, 147/3 banking and trade 1350–1500 107/4 Black Death 1347–52 105, 105/2 Byzantine Empire 96 civil unrest 1848–49 176 crusades 1095–1291 95, 95/5 empire 1100–1300 101, 101/4 Habsburg Empire 1556–1618 152/1 industrial economy 1650–1750 129/2 Naxos, Duchy of 1340–60 97/3 Ottoman Empire 1683–1923 178, 178 Ottoman Empire 1683–1923 178, 178/2 population 1000–1500 102, 102/1 population 1500-1505 102, 102 1 population 1500-1800 128/1, 132/1, 132/2, 1323, 133/4 printing press 1450-70 107/4 rebellions 1848-49 173/3 Slavic trade 700–1000 71/3 urban communities c.1500 103/2 Ver 74/2 Ver 4722 Veracruz, Mexico 1500-1750 120, 120/3, 122/1, 131/2 since 1914 227/2 Verberie 74/2 Vercelli 134/1 Verden 74/2 Verdun 14/2 Verdun 147, 147/2, 218, 218/1 Verdun, Battle of (1916) 218, 219/2 Verdun, Treaty of (843) 74/2, 75 Verkhoyansk 148/2 Vermandois, County of 92/1, 93/5 Vermont 182/1 Vermont 182/1 Verneuil, Battle of (1424) 106/2 Verona 75/3, 103/2, 133/4 Verrazano, Giovanni da 116/1, 117 Versailles, Treaty of (1919) 220–21, 220/2, 228, 231 Verzenay 74/2 Vespasian 55 Vespucci, Amerigo 116/1, 117 Vexin 92/1 Viatka 148/1, 181/3 Viborg 79/5, 149 Vicenza 103/2, 134/1 Vicebra 100-2, 10-2 Vicky government 232, 233/2 Vicksburg, Battle of (1863) 184, 185/3 Victor Emmanuel II, King of Italy 176 Victoria, Canada 188/2 Vidisa 47/3 Vienna 950–1500 101/3, 102/1, 105/2 1800–1900 173/3, 174, 175/4, 178, 210/1 centre of learning c.1770 134/1 centre of learning c.1770 134/1 Newcomen engine 135/2 Ottoman Empire 1490-1700 142, 153 population 1600-1800 128/1, 132/2, 132/3, 133/4 Spanish Road 152/1 Vienna, Battle of (1683) 158/1, 159 Vienna, Congress of (1815) 167, 172, 172/1, 174, 176, 176/1 Vienna Siede of (1683) 158/1 114, 110, 110/1 Vienna, Siege of (1683) 158/1 Vientiane 251/3 Vietcong 250/2, 251 Vietcminh 250 Vietnam see also Annam 1790–1914 196/1, 197 First Indochinese War 245/1 First Indochinese War 245/1 Human Development Index 1994 279/2 independence 1954 247/2, 250/1 infant mortality rate 1990–95 277/3 migration 1918–98 275/3 trade since 1920s 251/3 urban population 1990s 251/3 Vietnam War 1959–75 243, 244, 245/1 women in employment 1990s 270/2 Vietnam War (1959–75) 242/1, 243, 244, 245/1, 250–51, 250/2 Vieja, Battle of (1702) 174/1 Vijaya, Prince 46, 46/2 Vijayangar 62/1, 89/4

Vijayanagar 62/1, 89/4 Vikings 66, 78–79, 93

Vilcas Huaman 110/1 Villa, "Pancho" 226 Villach 107/4 Villaggio Leopardi, Italy 20/1 Villaviciosa, Battle of (1710) 174/1 Vilna 134/1 Vilnius 181/3 Vilnius 181/3 Vimeiro, Battle of (1808) 166/2 Viminacium 54/1, 76/1 Vinca, southeast Europe 20/1 Viracochapampa, Peru 35/3 Virgin Islands Virgin Islands see also British Virgin Islands 1830-1910 193/3 US intervention 227/2 Virgin Lands territory, Russia 236, 237/3 Virginia admission to United States 182/1 American Civil War 184, 185, 185/3 British colonization 1600–1763 124 slavery 1500-1880 125, 126, 127, 184/1, 184/2 Virunum 54/1 Visby 107/4 Visby 107/4 Viscayas Islands 197/2 Visigoths 55, 57, 57/3, 57/4, 74/1 Visigoths, Kingdom of the 66/1 Vitebsk 181/3, 222/1, 223/3 Vitebsk, Battle of (1812) 167/2 Viterbo 103/2 Vitesk 223/3 Vitoria, Battle of (1813) 166/2 Vitry, County of 92/1 Vix 21/4 Vizcaya 156/1 Vladikavka 263/2 Vladikavka 263/2 Vladimir 222/1 Vladivostok 180, 208/1, 223/3 Vo-canh 52/2 Vohemar 83/2 Volga Bulgars 71/3, 71/4, 77/3, 78, 78/2 Volga Bulgars 71/3, 71/4, 77/3, 78, 7 Volga Germans 262/1 Volga steppe 76–77 Volgograd see Stalingrad; Tsaritsyn Volhynia 71/4, 146/1, 151/5 Vologda 181/3, 222/1 Vorkuta 223/3 Vorodino, Battle of (1812) 167/2 Voronezh 158/1, 181/3, 222/1, 223/3 Voturno, Battle of (1860) 176/2 Vratislavia 98/2 see also Breslau; Wroclaw



Watchet 79/4

Wadai 204/1 Wadan 81/3 Wagram, Battle of (1809) 167/2 Waiblingen 90/1 Waiblingen 90/1 Waitangi, Treaty of (1840) 202 Wakayama 141/2, 141/3, 200/1 Wake Island 234/2, 247/2 Walata 81/3 Walcheren 75/4 Waldeck 177/4 Wales 1000--1500 93, 93/4 1500–1800 128, *129/2*, 132, *133/4*, *146/1* Wall Street Crash 226, 228 Wallachia 1000-1500 97/4, 106/1 1500–1500 97/4, 19071 1500–1739 142/1, 146/1, 147, 178/2 Wallingford 79/4 Wan 49/4 Wang Mang, Emperor of China 49 Wang state 31/3 Wanxian 199/2 War of 1812 182, 187 Warberg 91/3 Warburton, Peter Egerton 202/1 Wareham 79/4 Wargala 81/3 Warka 28, 28/1, 28/2 see also Uruk "Warring States" 48, 48/1, 49 Warsaw 1350-1500 107/4 1450–1800 133/4, 158/1 1800–1914 172/2, 173/3, 181/3, 210/1 1990s 281/4 Warsaw, Grand Duchy of 167/2 Warsaw Pact (1955) 236, 236/1, 244, 245/1 Warwick 79/4 Washington state 182/1, 184/2 Washington DC 184/2, 185/3, 187/3, 210/1 Washukanni 36/1 Wasit 69/1 Wasserburg 21/3

Waterloo, Battle of (1815) 167, 167/2 Watt, James 135 Wei Hai Wei 208/1 Wei people *31/3* Wei state *31/3*, 49 Weihai 198/1 Welfesholz, Battle of (1115) 90/1 Welkom 257/3 Wellington, New Zealand 202/1, 208/1 Wenceslas, Prince 70 Wenden 158/1 wenden 158/1 Wendish Crusade (1147–1185) 91 Wends 74/2 Wenzhou 199/2, 255/3 Weshesh 37/3 Wessex 79, 79/3 West Aria West Asia 1200-600 BC 38-39 West Bank 260, 260/1, 261/2 West Florida 182/1 west Galicia 151/5, 174/1 West Germany 238/1, 238/2, 272/1, 272/2, 272 273 since 1945 239 West Indies 1450–1600 116/1, 117 1500–1880 126/1, 127, 127/2, 128 West Indies, Federation of the 247 West Kennet, British Isles 20/1 West New Guinea 266/1 West Pakistan 248/2, 249 see also Pakistan West Pomerania 157/3 West Prussia 151/5, 157/3, 177/4 West Rand 257/3 West Turkana 16/1 West Virginia 182/1, 185/3 Western Australia 203/2 Western Europe 1000–1500 1020–3 since 1945 238–39 Western India States Agency 248/1 Western Regions Protectorate, China 52, 53/1 Western Sahara 246/2, 256/1, 256/2, 266/1, 274/1 Western Samoa 247/4 Western Trail 183/3 Western Turks 76 Western 10rks 76 Westphalia 100, 177/4 Westphalia, Peace of (1648) 150–51, 153 Wetar 119/2, 196/1, 197/2 White Mountain, Battle of (1620) 153/3, 158/1, 159/2 White Russia SSR 233/3 White Russia SSN 233/3 Whitehaven, northwest England 135/2 Whittaker, Jeremiah 156 Whydah 137/2 Wielbark culture 56, 56/2 Wiener Neustadt 98/2 Wiener Neustadt 98/2 The Wilderness, Battle of (1864) 185/3 William I, Prince of Orange 156 William I, Kaiser of Germany 177, 177 William I (the Conqueror) 93 William I (the Conqueror) 93
William II, Prince of Orange 156
Willkawain, Peru 35/3
Willoughby, Sir Hugh 116–17/1
Willsu, William 202/1
Willam, North Carolina 185, 185/3
Wilson, Noodrow 220, 221, 221
Wilton, England 79/4
Wilton, South Africa 22/1, 23/4
Wilzi neopla 70/2 Wilton, South Africa 22/1, 23/4 Wilzi people 70/2 Wimpfen, Battle of (1622) 159/2 Winchester, England 79/4, 102/1 Winchester, Virginia 185/3 Windau 91/3 Winneba 137/2 Winnipeg 188/2, 189/3 Wisby 91/3 Wisconsin 184/2 wisconstit 104/2 Wiskiauten 70, 71/3, 78/2 Wislanians 70/2 Wismar 107/4, 150/1 Wissembourg 75/3 Witla 75/4 Wittelsbach dynasty 90/1, 106 Wittenberg 134/1, 154, 154/1 Wittmar, northern Europe 20/1 Wittnauer Horn 21/3, 21/4 Wittstock, Battle of (1636) 151/2 Wolfe, James 188 Wolfenbuttel, Battle of (1641) 159/2 Wolfenbuttel, Battle of (1641) 159/2 Wolgast, Battle of (1628) 159/2 Worcester, England 79/4 Worcester, Massachusetts 187/3 Worcester, South Africa 257/3 World Bank 272 World Health Organization (WHO) 276

World Trade Center 243 World War I see First World War World War II see Second World War Worms 74/2, 90/1, 102/1 Wounded Knee, Battle of (1890) 183/4 Wroclaw 102/1, 107/4 see also Breslau; Vratislavia Wu Ding 30, 31/3 Wudi, Emperor of China 52 Wuhan 1800–1911 199/3, 211/1 since 1945 254/1, 255/2, 255/3, 281/4 Wuhu 138/1, 199/2 Wun Rok 23/3 Wuppertal 210/1 Württemberg 1526–1765 146/1, 152/1, 154/1, 155 1815–71 177/4 Würzburg 134/1, 135/2, 154/1 Wusun nomads 51/4, 52, 53/1 Wutai Shan 44/2 Wuxtai Shan 44/2 Wuxtai Shan 44/2 Wuxtai 199/2 Wycliffe, John 106 Wyoming 182/1

## X

Xankändi 263/2 Xcalumkin, Mesoamerica 84/2 Xcalumkin, Mesoamerica 84/2 Xerxes, King of Persia 41, 41/3, 42–43/1, 43 Xhosa 136/1 Xhou dynasty 48 Xi Jiang 19/4 Xi-an 211/1 1800–1911 199/4 since 1930 224/1, 254/1, 255/2, 255/3 Xi-an Incident 225 Xiamen 198/1, 255/3 see also Amoy Xiang 31/3 Xiangtan 138/1 Xianrendomg 18/1 Xianrendomg 18/1 Xianrendomg 18/1 Xianrendomg 18/1 Xianrandomg 18/1 Xianrandomg 18/1 Xianrandomg 18/3 Xingtan 31/3 Xingtan 31/3 Xingtan 31/3 Xingta 31/3



Yakkhas 46/2 Yakutia 263 Yakutia 263 see also Sakha Yakuts 148/2, 180/1 Yakutsk 148/2, 223/3 Yamagata 141/2 Yamaguchi 200/1 Yamama 69/1, 69/2 Yamazaki, Battle of (1582) 87/4 Yan state 48/1 Yan-an 224, 224/1, 225 Yantai 1800–1911 198/1, 199/2, 199/4 1980s 255/2, 255/3 Yao 204/1 Yarim Tepe 19/3 Yarinococha 25/4 Yarmuk, Battle of (636) 68, 68/1 Yaroslavl 148/1, 181/3, 223/3 Yawata 200/1 Yaxchilan, Mesoamerica 33/4, 84/2 Yaxuna 33/4, 84/2 Yayoi-cho 19/4 Yeha 23/3 Yekaterinburg see also Svardlovsk 181/3 Yellow Turbans 49 Yeltsin, Boris 262–63 Yelwa 23/3 Yemen 1200 88/3

since 1945 246/2, 260/1, 266/1, 277/3 Yemen Arab Republic 260/1, 261 Yemen, Democratic Republic of 260/1 Yeniseisk 148/2 Yi dynasty 87 Yi Song-gye, General 87 Yi Sun-Sin 87 Yichang 199/2 Yidu 31/3 Yin 31, 31/3 Yinchuan 255/3 Yingkou 198/1 Yogyakarta 196/1 Yokkaichi 141/2 Yokohama 200/1, 208/1, 211/1, 252/1 Yokosuka 200/1 Yonezawa 141/3 Yonezawa 141/3 Yongzhou 138/1 Yopitzinco, Mexico 111/3 York, England 78, 78/2, 79/3, 93/4 Yorktown, Battle of (1781) 165, 165/3 Yorktown, Virginia 185/3 Yoruba 81, 137/2, 205 Young Turks 179 Ypres 91/3, 102, 103/3 Ypres, Battles of (1914, 1915, 1917) 219/2 Yuan Shikai 199, 224 Yuanmou 17/2 Yuanmou 17/2 Yucatán Peninsula 1000-1500 84, 84/2, 85/3 1492-1550 120, *120/2*, 121 1839–68 193/2 Yueyang 255/3 Yuezhi nomads 51, 51/4, 52, 53/1 Yugoslavia 1914-45 220/2, 221, 221/4, 228/2, 229/3, 1914-45 220/2, 221, 221/4, 228/2, 22 231/4, 232/1 1945-89 233/3, 236, 236/1, 237 since 1989 264/1, 265, 265/3, 267/3, 269/2, 282/1 Yugoslavia, Federal Republic of 1991-99 265/3 Yukagirs 180/1 Yukon Territory 189/3 Yunotsu period 141/2 Yuwu Rong people 31/3



Zaachila 85/4 Zacapu 85/4 Zacatecas 122/1 Zaculeu 85/3, 11/3 Zagreb see Agram Zaire 246/2, 266/1 see also Belgian Congo; Congo, Democratic Republic of Zakro *36/1* Zaman Baba 50/2 Zambia 246/2, 247/4, 256/1, 256/2, 257 see also Northern Rhodesia Zamose 158/1 Zanzibar 500–1500 *83/2* 1500–1790 *118/1*, *130/1* 1800–1914 204/1, 205/3, 206/1, 208/1 Zapata, Emiliano 226 Zapatistas 269/2 Zapolya, Jan 153 Zapolya, Jan 153 Zaporozhe 158/1 Zaporecs 32–33, 85, 85/4 Zara 105/2, 230/1 Zaragoza 500–1500 74/2, 102/1, 107/4 1500–1800 133/4, 134/1 1800–1914 172/2 Zaragoza, Battle of (1710) 174/1 Zaragoza, Battle of (1809) 166/2 Zarzi 18/1 Zavist 21/4 Zawi Chemi 18/1 Zawila 81/3 Zawina 81/3 Zeeland 103/3 Zeila 82, 83/2, 204/1, 205/3 Zengids 88/3, 89 Zengpiyan 18/1 Zepa 1993 267/3 Zhang Qian 52 Zhangjiako, Battle of (1948) 225/2 Zhanjiang, southern China 199/2 Zhao Kuangyin see Taizu, Emperor Zhao state 48/1 Zheng He 116, 139, 139/2 Zhengzhou 31/3, 254/1, 255/3 Zhengiang, eastern China 138/1, 199/2, 199/4 Zhitomir 222/1 Zhou dynasty 31, 31/3

Zhoukoudian 16, 16/3, 17/2 Zhu Qizhen, Emperor 139 Zhu Yiujian, Emperor 139 Zia-ul-Haq, Muhammad 249 Zibo 254/1, 255/2 Zijanids 89/5 Zimbabwe see also Rhodesia; Southern Rhodesia 900–1500 82/1 Commonwealth of Nations since 1945 247/4 democracy since 1939 256/2 education 1995 279/3 independence 1980 246/2, 247, 256/1, population growth since 1945 274/1 Zipangu see Japan Zirids 88/1 Ziwa 23/4 Zlatoust 181/3 Zogy, Albanian king/president 231/4 Zohapilco, Mesoamerica 24/3 Zollverein 177 Zoroaster 45 Zoroastrianism 44/1, 45, 62 Zufar 139, 139/2 Zufar 139, 139/2 Zug 90/2, 155/2 Zuhab, Peace of (1639) 142/2, 143 Zuilon 145/3 Zulus 204–5, 204/1, 206/1 Zung Pueblo 108/1 Zürich 90/2, 154/1, 155/2 Zürich, Battle of (1799) 167/2 Zürich, Battle of (1799) 167/2 Zusmarshausen, Battle of (1643) 159/2 Zutphen 153/2 Zwingli, Huldreich 155 Zwinglianism 154/1, 155 Zyuganov, Gennady 263

# BIBLIOGRAPHY

The books listed below are recommended by the contributors to this atlas as sources of further information on the topics covered by the maps and text.

## GENERAL WORLD HISTORY

- Bentley, J.H. and Zeigler, H.F. Traditions and Encounters: A Global Perspective on the Past McGraw-Hill 1999
- Bulliet, R. et al. The Earth and its Peoples: A Global History since 1500 Houghton Mifflin 1997
- Clark, R.P. The Global Imperative: An Interpretive History of the Spread of Humankind Westview Press, Oxford/Boulder 1997
- Crosby, A. W. Ecological Imperialism: The Biological Expansion of Europe Cambridge University Press, Cambridge 1993
- Curtin, P. Cross-Cultural Trade in World History Cambridge University Press, Cambridge 1984
- Frank, A.G. ReOrient: Global Economy in the Asian Age University of California Press, Berkeley, California 1998
- Goody, J. The East in the West Cambridge University Press, Cambridge 1996
- Heiser, C.B. From Seed to Civilization: The Story of Food Harvard University Press, Cambridge MA 1990
- Huff, T. The Rise of Early Modern Science: Islam, China and the West Cambridge University Press, Cambridge 1993
- Hugill, P.J. World Trade since 1431: Geography, Technology and Capitalism John Hopkins University Press, Baltimore/London 1993
- Jones, E.L. Growth Recurring: Economic Change in World History Clarendon Press, Oxford 1988
- Landes, D. The Wealth and Poverty of Nations Little, Brown and Co/W. W. Norton London/New York 1998 Livi-Bacci, M. Concise History of World Population: An
- Introduction to Population Processes Blackwell, Oxford/Cambridge, MA, 1992
- McNeill, W. The Human Condition: An Ecological and Historical View Princeton University Press, Princeton, NJ/Guildford 1980
- Mokyr, J. The Lever of Riches: Technological Creativity and Economic Progress Oxford University Press, Oxford/New York, 1992
- O'Brien, P.K. (ed.) Industrialisation: Critical Perspectives on the World Economy Routledge, London 1998
- Ponting, C. A Green History of the World: The Environment and the Collapse of Great Civilizations Penguin, London 1991
- Roberts J.M. Penguin History of the World, Penguin, Harmondsworth 1995
- Roberts, J.M. Shorter Illustrated History of the World Helicon, Oxford 1996



#### World

- Johanson, D. and Edgar, B. From Lucy to Language Weidenfeld and Nicolson, London 1996
- Sherratt, A. The Cambridge Encyclopedia of Archaeology Cambridge University Press, Cambridge 1980
- Smart, N. The World's Religions Cambridge University Press, Cambridge 1998

Asia and Australasia

- Adams, R.M. Heartland of Cities Chicago University Press, Chicago 1981
- Allchin, B. and Allchin, F.R. The Rise of Civilization in India and Pakistan Cambridge University Press, Cambridge 1982
- Allchin, F.R. The Archaeology of Early Historic South Asia: The Emergence of Cities and States Cambridge University Press, Cambridge 1995
- Aubet Semmler, M.E. The Phoenicians and the West Politics, Colonies and Trade Cambridge University Press, Cambridge 1993
- Barnes, G.L. China, Korea and Japan Thames and Hudson, London 1993
- Chang, K.C. Shang Civilization Yale University Press, New Haven/London 1980
- Dani, A.H. and Masson, V.M. (eds) History of Civilizations of Central Asia Vol. 1 The Dawn of Civilization; Earliest Times to 700 BC UNESCO, Paris 1992
- Ebrey, P.B. The Cambridge Illustrated History of China Cambridge University Press, Cambridge 1996
- Fa-hsien (trans. Giles, H.A.) The Travels of Fa-Hsien Cambridge University Press, Cambridge 1923
- Flood, J. The Archaeology of Dreamtime Collins, Sydney 1989
- Harmatta, J., Puri, B.N. and Etemadi, G.F. (eds) History of Civilizations of Central Asia Vol. 2 The Development of Sedentary and Nomadic Civilizations UNESCO, Paris 1994
- Jansen, M. and Urban, G. Mohenjo Daro Vol. 1 Brill, Leiden 1985
- Kohl, P.L. Central Asia. Palaeolithic Beginnings to the Iron Age Editions Recherche sur les Civilisations, Paris 1984
- Kozintsev et al. (eds) New Archaeological Discoveries in Asiatic Russia and Central Asia Russian Academy of Sciences, St Petersburg 1994
- Maisels, C.K. *The Emergence of Civilization* Routledge, London 1993
- Moorey, P. Biblical Lands Elsevier-Phaidon, London 1975 Nelson, S.M. The Archaeology of Korea Cambridge University Press, Cambridge 1993
- Phillips, E.D. The Royal Hordes: Nomad Peoples of the Steppes Thames and Hudson, London 1965
- Possehl, G.L. (ed.) Ancient Cities of the Indus Vikas, New Delhi 1979
- Possehl, G.L. (ed.) Harappan Civilization: A Recent Perspective American Institute of Indian Studies, New Delhi/IBH, Oxford 1993
- Postgate, J.N. Early Mesopotamia Routledge, London 1995
- Potts, T. Mesopotamia and the East Oxford University Committee for Archaeology, Oxford 1994
- Ratnagar, S. Encounters: The Westerly Trade of the Harappa Civilization Oxford University Press, Delhi/Oxford 1981
- Rawson, J. Ancient China British Museum Publications, London 1980
- Ray, H.P. The Winds of Change: Buddhism and the Maritime Links of Early South Asia Cambridge University Press, Cambridge 1994
- Rice, T.T. Ancient Arts of Central Asia Thames and Hudson, London 1965
- Stein, G. and Rothman, M.S. (eds) Chiefdoms and Early States in the Near East Madison Prehistory Press, Madison 1994
- Waldron, A. The Great Wall of China Cambridge University Press, Cambridge 1990
- Xinru, L. Ancient India and Ancient China Oxford University Press, Oxford 1988
- Zvelebil, M. "The Rise of Nomads in Central Asia", in Sherratt, A. (ed.) The Cambridge Encyclopedia of Archaeology Cambridge University Press, Cambridge 1982

#### Africa

- Ki-Zerbo, J. (ed.) General History of Africa Vol. 1 UNESCO/Heinemann, Edinburgh 1981
- Lhote, H. The Search for the Tassili Frescoes: The Story of the Pre-historic Rock Paintings of the Sahara Hutchinson, London 1973
- Phillipson, D. African Archaeology Cambridge University Press, Cambridge 1993


- Quirke, S. and Spencer, J. The British Museum Book of Ancient Egypt British Museum Press, London 1992 Shaw, T. et al. (ed.) The Archaeology of Africa: Food,
- Metal and Towns Routledge, London 1993 Shinnie, P. *The African Iron Age* Clarendon Press, Oxford 1971
- Tattersall, I. "Out of Africa Again ... and Again?", in Scientific American Vol. 276 No. 4, pp. 46-53 April 1997
- Vinnicombe, P. People of the Eland University of Natal Press, Pietermaritzburg 1976

#### Europe

- Boardman, J. The Greeks Overseas Thames and Hudson, London 1980
- Boardman, J., Griffin, J. and Murray, O. (eds) The Oxford History of the Classical Greece Oxford University Press, Oxford 1986
- Champion, T. et al. *Prehistoric Europe* Academic Press, London 1984
- Collis, J. *The European Iron Age* Batsford, London 1984 Culican, W. *The Medes and Persians* Thames and
- Hudson, London 1965 Cunliffe, B. (ed.) The Oxford Illustrated Prehistory of
- Europe Oxford University Press, Oxford 1994 Cunliffe, B. Rome and her Empire McGraw-Hill Book Company, Maidenhead 1994
- Garnsey, P. and Saller, R. The Roman Empire, Economy, Society and Culture Duckworth, London 1987
- Harding, D. Prehistoric Europe Elsevier-Phaidon, Oxford 1978
- Heather, P.J. The Goths Blackwell, Oxford 1996
- Hood, S. *The Minoans* Thames and Hudson, London 1971
- Isager, S. and Skydsgaard, J.E. Ancient Greek Agriculture Routledge, London/New York 1992
- James, S. Exploring the World of the Celts Thames and Hudson, London 1993
- Lane Fox, R. *The Search for Alexander* Allen Lane, London 1980
- Taylor, W. The Mycenaeans Thames and Hudson, London 1983
- Thompson, E.A. Romans and Barbarians: The Decline of the Western Empire Wisconsin, 1982
- Todd, M. The Early Germans Blackwell, Oxford 1992 Walbank, F.W. The Hellenistic World Fontana, London
- 1992 White A. Ferrens in the Neelithic Combridge Univer-
- Whittle, A. *Europe in the Neolithic* Cambridge University Press, Cambridge 1996

The Americas

- Bruhns, K.O. Ancient South America Cambridge University Press, Cambridge 1994
- Burger, R.L. Chavin and the Origins of Andean Civilization Thames and Hudson, London 1995
- Culbert, T.P. The Lost Civilization: The Story of the Classic Maya Harper and Row, New York/London 1974
- Fagan, B. Ancient North America Thames and Hudson, London 1995
- Fiedel, S.J. Prehistory of The Americas Cambridge University Press, Cambridge 1992
- Freidel, D., Schele, L. and Parker, J. Maya Cosmos: Three Thousand Years on the Shaman's Path William Morrow, New York 1993
- Hammond, N. Ancient Maya Civilization Cambridge University Press, Cambridge 1982
- Harrison, P. and Turner, B. Pre-Hispanic Maya
- Agriculture University of New Mexico, Albuquerque 1978
- Isbell, W.H. and McEwan, G.F. (eds) Huari Administrative Structure: Prehistoric Monumental Architecture and State Government Dumbarton Oaks Research Library and Collection, Washington DC 1991 Schele, L. and Freidel, D. A Forest of Kings William
- Morrow, New York 1990 Schele, L. and Miller, M. *The Blood of Kings* Thames and
- Hudson, London 1992



#### World

- Harvey, P. An Introduction to Buddhism. Teachings, History and Practices Cambridge University Press, Cambridge 1990
- McNeill, W.H. Plagues and Peoples Penguin, Harmondsworth 1979

#### Asia

- Boyle, J.A. (ed.) The Cambridge History of Iran Vol. 5 The Saljuq and Mongol Periods Cambridge University Press, Cambridge 1968
- Ebrey, P.B. The Cambridge Illustrated History of China Cambridge University Press, Cambridge 1996
- Goeper, R. and Whitfield, R. Treasures from Korea: Art through 5000 Years British Museum Publications, London 1984
- Golden, P.B. An Introduction to the History of the Turkic Peoples Otto Harrassowitz, Wiesbaden 1992
- Higham, C. The Archaeology of Mainland Southeast Asia Cambridge University Press, Cambridge 1989
- Holt, P.M., Lambton, A.K.S. and Lewis, B. The Cambridge History of Islam Vol. 1A The Central Islamic Lands from pre-Islamic Times to the First World War Cambridge University Press, Cambridge 1977
- Hourani, A. A History of the Arab Peoples Faber and Faber, London 1991
- Kennedy, H. The Prophet and the Age of the Caliphates, Longman, Harlow 1986
- Morris, I. The World of the Shining Prince: Court Life in Ancient Japan Penguin, Harmondsworth 1969
- Nahm, A.C. Korea: Tradition and Transformation. A History of the Korean People Hollym International, Elizabeth 1988
- Tampoe, M. Maritime Trade Between China and the West BAR International series 555, Oxford 1989
- Thapar R.A. History of India Vol. 1 Penguin, London 1990
- Vryonis, S.J.R. The Decline of Medieval Hellenism in Asia Minor and the Process of Islamization from the Eleventh through to the Fifteenth Century University of California Press, Berkeley/London 1986

#### Africa

- Connah, G. African Civilizations Cambridge University Press, Cambridge 1987
- Insoll, T.A. "The archaeology of Islam in sub-Saharan Africa: A review", in Journal of World Prehistory Vol. 10 No. 4, pp. 439-504 December 1996
- Levtzion, N. "The early states of the Western Sudan to 1500", in Ajayi, J.F.A. and Crowder, M. (eds) History of West Africa Vol. 1 Longman, Harlow 1985
- Levtzion, N. Ancient Ghana and Mali Methuen, London 1973
- Lovejoy, P.E. "The internal trade of West Africa before 1800", in Ajayi, J.F.A. and Crowder, M. (eds) History of West Africa Vol. 1 Longman, Harlow 1985
- Mabogunje, A.L. and Richards, P. "The land and peoples of West Africa", in Ajayi, J.F.A. and Crowder, M. (eds) History of West Africa Vol. 1 Longman, Harlow 1985
- Ryder, A.F.C. "From the Volta to Cameroon", in Niane, D.T. (ed.) General History of Africa Vol. 4 Africa from the Twelfth to the Sixteenth Century Heinemann Educational, London 1983

#### Europe

- Hay, D. Europe in the Fourteenth and Fifteenth Centuries Longman, London/New York 1989
- Amitai-Preiss, R. Mongols and Mamluks: The Mamluk-Ilkhanid War, 1260-1281 Cambridge University Press, Cambridge/New York 1995


- Arnold, B. Medieval Germany 500-1300 Macmillan, Basingstoke 1997
- Clanchy, M.T. England and its Rulers 1066-1272 Blackwell, Oxford 1998
- Crawford, B. Scandinavian Scotland Leicester University Press, Leicester 1993
- Ennen, E. The Medieval Town North Holland Publishing Company, Amsterdam 1979
- Fletcher, R.A. The Conversion of Europe Harper Collins, London 1998
- Franklin, S. and Shepard, J. The Emergence of Rus 750-1200 Longman, London 1996
- Gojda, M. The Ancient Slavs: Settlement and Society Edinburgh University Press, Edinburgh 1991 Graham-Campbell, J. and Kidd, D. The Vikings British
- Museum Publications, London 1980 Hallam, E.M. Capetian France 987-1328 Longman,
- London 1983 Holmes, G. Europe: Hierarchy and Revolt (1320-1450)
- Harvester Press, Hassocks 1975 James, E. The Franks Blackwell, Oxford 1988
- Kennedy, H. Muslim Spain and Portugal: A Political History of al-Andalus Longman, London 1996
- Khazanov, A.M. Nomads and the Outside World University of Wisconsin Press, Madison/ London 1994
- Lopez, R.S. and Raymond, I.W. Medieval Trade in the Mediterranean World Columbia University Press, New York 1990
- Mayer, H.E., The Crusades Oxford University Press, Oxford 1988
- Nelson, J.L. Charles the Bald Longman, London 1992 Nicholas, D. Medieval Flanders Longman, London/New
- York 1992
- Pryor, J.H. Geography, Technology and War: Studies in the Maritime History of the Mediterranean 649-1571 Cambridge University Press, Cambridge 1988
- Reilly, B.F. The Medieval Spains Cambridge University Press, Cambridge 1993
- Roesdahl, E. The Vikings Penguin, London 1998
- Sewter, E.R.A. (ed.) The Alexiad of Anna Comnena Penguin, Harmondsworth 1969
- Shaw, S.J. History of the Ottoman Empire and Modern Turkey Vol. 1 Empire of the Gazis Cambridge University Press, Cambridge 1976
- Spufford, P. Money and its Use in Medieval Europe Cambridge University Press, Cambridge 1989
- Tabacco, G. The Struggle for Power in Medieval Italy Cambridge University Press, Cambridge 1989
- Thompson, E.A. The Huns Blackwell, Oxford 1996 Waley, D. The Italian City Republics Longman, London 1988
- Wood, I.N. The Merovingian Kingdoms 450-751 Longman, London 1994

Ziegler, P. The Black Death Stroud, Sutton 1997

The Americas

- Berdan, F.F., Blanton, R.E., Boone, E.H., Hodge, MG., Smith, M.E., Umberger, E. Astec Imperial Strategies Dumbarton Oaks Research Library and Collection, Washington DC 1996
- Bruhns, K.O. Ancient South America Cambridge University Press, Cambridge 1994
- Carrasco, P. Estructura politico-territorial del Imperio tenochca, La Triple Alianza de Tenochtitlan, Tetzcoco y Tlacopan Fondo de Cultura Economica, Mexico 1996
- Coe, M.D. The Maya Thames and Hudson, London 1993 Collier, G.A., Rosaldo, R.I. and Wirth, J.D. The Inca and Aztec States, 1400-1800, Anthropology and History Academic Press, NewYork/London 1982
- Conrad, G.W. and Demarest, A.A. Religion and Empire: The Dynamics of Aztec and Inca Expansionism Cambridge University Press, Cambridge 1984
- Fagan, B. Ancient North America Thames and Hudson, London 1995
- Fiedel, S.J. Prehistory of the Americas Cambridge University Press, Cambridge 1992
- Isbell, W.H. and McEwan, G.F. (eds) Huari Administrative Structure: Prehistoric Monumental Architecture and State Government Dumbarton Oaks Research Library and Collection, Washington DC 1991
- Kolata, A. The Tiwanaku: Portrait of an Andean Civilization Blackwell, Oxford 1993

- Morris, C. and Thompson, D.E. Huanuco Pampa: An Inca City and its Hinterland Thames and Hudson. London 1985
- Moseley, M.E. and Cordy-Collins, A. (eds) The Northern Dynasties Kingship and Statecraft in Chimor Dumbarton Oaks Research Library and Collection, Washington DC 1990
- Moseley, M.E. The Incas and their Ancestors: The Archaeology of Peru Thames and Hudson, London 1992
- Scarre, C. ed. Timelines of the Ancient World Dorling
- Kindersley, London 1993 Weaver, M.P. The Aztecs, Maya and Their Predecessors Academic Press, New York 1993



#### Asia and Africa

- Alam, M. Crisis of Empire in Mughal North India Oxford University Press, Delhi 1986
- Chaudhuri, K.N. The Trading World of Asia and the English East India Company, 1650-1750 Cambridge University Press, Cambridge 1978
- Fairbank, J.K. (ed.) Chinese Thought and Institutions University of Chicago Press, Chicago 1957
- Fisher, S.N.L. and Ochsenwald, W. The Middle East: A History McGraw-Hill, New York/London
- Gascoigne, B. The Great Moghuls Jonathan Cape, London 1971
- Holt, P.M., Lambton, A.K.S. and Lewis, B. The Cambridge History of Islam Vol. 1A The Central Islamic Lands from pre-Islamic Times to the First World War Cambridge University Press, Cambridge 1977
- Middleton, J. (ed.) Encyclopedia of Africa South of the Sahara C. Scribner's Sons, New York/Simon & Schuster and Prentice Hall International, London 1997
- Morgan, D.O. Medieval Persia 1040-1797 Longman, London 1988
- Nakane, C. and Oishi, S. (eds) Tokugawa Japan: The Social and Economic Antecedents of Modern Japan University of Tokyo Press, Tokyo 1990
- Oliver, R. and Fage, J.D. (eds.) The Cambridge History of Africa Cambridge University Press, Cambridge 1985
- Rawski, T.G. and Li, L.M. (eds) Chinese History Economic Perspective University of California Press, Berkeley/Oxford 1992
- Richards, J.F. The Mughal Empire Cambridge University Press, Cambridge 1993
- Spence, J.D. and Wills, J.E. (eds) From Ming to Ch'ing: Conquest, Religion, and Continuity in Seventeenth-Century China Yale University Press, New Haven 1979 Subrahmanyam, S. The Portuguese Empire in Asia,
- 1500-1700 Longman, London 1993

#### Europe

- Aston, T. (ed.) Crisis in Europe, 1560-1660 Routledge & Kegan Paul, London 1974
- Berenger, J.A. History of the Habsburg Empire, 1243-1700 Longman, London 1994
- Black, J. A Military Revolution? Military Change in European Society 1550-1800 Macmillan Education, Basingstoke 1991
- Bonney, R. The European Dynastic States 1494-1660 Oxford University Press, Oxford 1991
- Boxer, C.R. The Portuguese Seaborne Empire Penguin, London 1973
- Brandi, K. The Emperor Charles V: The Growth and Destiny of a Man and of a World-Empire Harvester, Brighton 1980 Braudel, F. Civilisation and Capitalism, 15th-18th
- Centuries Vol. 3 The Perspective of the World Collins, London 1984
- Cameron, E. The European Reformation Clarendon Press, Oxford 1991

Clay, C.G.A. Economic Expansion and Social Change: England 1500–1700 Cambridge University Press 1984 Crummey, R.O. The Formation of Muscovy, 1304–1613

- Longman, London 1987
   Davidson, N.S. The Counter Reformation Blackwell,
- Oxford 1987
- Davies, N. God's Playground: A History of Poland Vol. 1 The Origins to 1795 Clarendon, Oxford 1982
- Delumeau, J. Catholicism from Luther to Voltaire: A New View of the Counter Reformation Burns & Oates, London 1977
- Dukes, P. The Making of Russian Absolutism 1613–1801 Longman, London 1990
- Elliott, J. The Old World and the New, 1492–1650 Cambridge University Press, Cambridge 1992
- Evans, R.J.W. The Making of the Habsburg Monarchy 1550–1700 Clarendon, Oxford 1979
- Fichtner, P.S. The Habsburg Empire: From Dynasticism to Multinationalism Krieger, Malabar 1997
- Greengrass, M. (ed.) Conquest and Coalescence: The Shaping of the State in Early Modern Europe Edward Arnold, London 1991
- Hall, A.R. The Revolution in Science, 1500–1750 Longman, Harlow 1983
- Hohenberg, P.M. and Hollen Lees, L. The Making of Urban Europe 1000–1994 Harvard University Press, Cambridge, Mass./London 1995
- Lantzeff, G.V. and Pierce, R.A. Eastward to Empire: Exploration and Conquest of the Russian Open Frontier, to 1750 McGill-Queen's University Press, Montreal/London 1973
- Mackenney, R. Sixteenth-century Europe: Expansion and Conflict Macmillan, Basingstoke 1993
- Pagden, A. Lords of all the World. Ideologies of Empire in Spain, Britain and France, 1500–1800 Cambridge University Press, Cambridge 1995
- Parker, G. and Smith, L.M. (eds) The General Crisis of the Seventeenth Century Routledge, London 1997
- Parker, G. The Military Revolution, Military Innovation and the Rise of the West 1500–1800 Cambridge University Press, Cambridge 1996

Parry, J.H. The Spanish Seaborne Empire Penguin, London 1973

- Pohl, H. (ed.) The European Discovery of the World and its Economic Effects on Pre-industrial Society, 1500–1800 Steiner, Stuttgart 1990
- Rabb, T.D. The Struggle for Stability in Early Modern Europe Oxford University Press, New York 1975
- Rich, E.E. and Wilson, C.H. (eds) The Cambridge Economic History of Europe Vol. 5 The Economic Organisation of Early Modern Europe Cambridge University Press, Cambridge 1977
- Roberts, M. Sweden as a Great Power, 1611-97 Edward Arnold, London 1968
- Roberts, M. The Early Vasas: A History of Sweden, 1523–1611 Cambridge University Press, Cambridge 1968
- Shapin, S. and Schaffer, S. Leviathan and the Air-Pump: Hobbes, Boyle, and the Experimental Life Princeton University Press, Princeton/Guildford 1985
- Shaw, S.J. and Shaw, E.K. History of the Ottoman Empire and Modern Turkey Vol. 1 Empire of the Gazis; The Rise and Decline of the Ottoman Empire Cambridge University Press, Cambridge 1977
- Stewart, L. The Rise of Public Science: Rhetoric, Technology and Natural Philosophy in Newtonian Britain Cambridge University Press, Cambridge 1992
- Tallett, F. War and Society in Early Modern Europe 1495–1715 Routledge, London/New York 1992
- Tilly, C. and Blockmans, W.P. (eds) *Cities and the Rise of States in Europe, AD 1000 to 1800* Westview Press, Boulder/Oxford 1994
- Tracy, J.D. (ed.) The Political Economy of Merchant Empires. State Power and World Trade, 1350–1750 Cambridge University Press, Cambridge 1991
- Tracy, J.D. (ed.) The Rise of Merchant Empires. Long Distance Trade in the Early Modern World, 1350–1750 Cambridge University Press, Cambridge 1990
- Vries, J. de and Woude, A. van der The First Modern Economy. Success, Failure and Perseverence of the Dutch Economy, 1500–1815 Cambridge University Press, Cambridge 1997

Vries, J. de European Urbanisation, 1500–1800 Methuen, London 1984

#### The Americas

- Bethell, L. (ed.) Colonial Brazil Cambridge University Press, Cambridge 1987
- Bethell, L. (ed.) Colonial Spanish America Cambridge University Press, Cambridge 1987
- Blackburn, R. The Making of New World Slavery: From the Baroque to the Modern 1492–1800 Verso, London 1997
- Curtin, P.D. The Atlantic Slave Trade: A Census University of Wisconsin Press, Madison/London 1969 Davies, K.G. The North Atlantic World in the Seventeenth
- Century University of Minnesota Press, Minneapolis/Oxford University Press, Oxford 1974
- Davis, R. The Rise of the Atlantic Economies Weidenfeld and Nicolson, London 1973
- Morrison, S.E. The European Discovery of America: The Southern Voyages, AD 1492–1616 Oxford University Press, New York 1974
- Rawley, J.A. The Transatlantic Slave Trade. A History Norton, London/New York 1981
- Savelle, M. Empires to Nations: Expansion in America, 1713–1824 University of Minnesota Press,
- Minneapolis/Oxford University Press, London 1974 Williamson, E. *The Penguin History of Latin America* Penguin, London 1992



#### World

- Chamberlain, M.E. The New Imperialism Historical Association, London 1984
- Cipolla, C.M. The Economic History of World Population Penguin, Harmondsworth 1970
- Fieldhouse, D.K. Economics and Empire 1830–1914 Macmillan, Basingstoke 1984
- Foreman-Peck, J. A History of the World Economy International Economic Relations since 1850 Wheatsheaf, Brighton 1983
- Livi-Bacci, M. A Concise History of World Population Blackwell, Oxford 1997
- World Bank World Development Report Oxford University Press for the World Bank, Washington 1980

#### Asia, Africa and Australasia

- Bayly, C.A. Indian Society and the Making of the British Empire Cambridge University Press, Cambridge 1988
- Beasley, W.G. *The Rise of Modern Japan* Weidenfeld and Nicolson, London 1995
- Bose, S. and Jalal, A. Modern South Asia: History, Culture, Political Economy Routledge, London 1998 Cameron, M.E The Reform Movement in China,
- 1898–1912 Stanford University Press, Stanford 1974 Clark, C.M.H. A History of Australia Melbourne
- University Press, Parkville/Cambridge University Press, Cambridge 1987
- Fay, P.W. The Opium War, 1840–1842 The University of North Carolina Press, Chapel Hill 1975 Fromkin, D.A. Peace to End all Peace: Creating the
- Modern Middle East 1914–1922 Penguin, London 1991
- Hall, D.G.E. A History of South-East Asia Macmillan Education, London 1987
- Jansen, M.B. The Emergence of Meiji Japan Cambridge University Press, Cambridge 1995
- Mazrui, A.A. The African Condition: A Political Diagnosis Heinemann Educational, London 1980
- Metcalf, T. Ideologies of the Raj Cambridge University Press, Cambridge 1994
- Ogot, B.A. (ed.) General History of Africa Heinemann, Oxford 1992

- Oliver, R.A. *The African Experience* Weidenfeld and Nicolson, London 1991
- Rice, G.W. (ed.) The Oxford History of New Zealand Oxford University Press, Auckland/Oxford 1993
- Scalapina, R.A. and Yu, G.T. Modern China and its Revolutionary Process: Recurrent Challenges to the Traditional Order 1850–1920 University of California Press, Berkeley 1985
- Steinberg, D.J. et al. In Search of Southeast Asia: A Modern History University of Hawaii Press, Honolulu 1987
- Tarling, N. (ed.) The Cambridge History of Southeast Asia Vol. 2 The Nineteenth and Twentieth Centuries Cambridge University Press, Cambridge 1992
   Yapp, M.E. The Making of the Modern Near East 1792--1923 Longman, London 1988

#### Europe

- Beales, D. The Risorgimento and the Unification of Italy Longman, London 1981
- Berg, M. The Age of Manufactures 1700–1820 Blackwell, London 1985
- Broers, M. Europe under Napoleon, 1799–1815 Arnold, London/New York 1996
- Carr, W. The Origins of the Wars of German Unification Longman, London 1991
- Chandler, D. The Campaigns of Napoleon Weidenfeld, London 1993
- Clerel de Tocqueville, A. de, The Ancient Regime and the French Revolution Collins, London 1966
- Duggan, C. A Concise History of Italy Cambridge University Press, Cambridge 1994
- Fichtner, P.S. The Habsburg Empire: From Dynasticism to Multinationalism Krieger, Malabar 1997
- Fromkin, D.A. Peace to End all Peace: Creating the Modern Middle East 1914–1922 Penguin, London 1991
- Fulbrook, M. A Concise History of Germany Cambridge University Press, Cambridge 1990
- Furet, F. La Revolution Hachette, Paris 1988
- Gooch, J. The Unification of Italy Methuen, London 1986 Hudson, P. The Industrial Revolution Edward Arnold, London 1992
- Jelavich B. A History of the Balkans Vol. 1 Eighteenth and Nineteenth Centuries Cambridge University Press, Cambridge 1983
- Jelavich, C. and Jelavich, B. *The Balkans* Prentice-Hall, Englewood Cliffs 1965
- Matthias, P. The First Industrial Nation Methuen, London 1983
- Milward, A.S. and Saul, S.B. The Economic Development of Continental Europe, 1780–1870 George Allen & Unwin, London 1979
- Mosse, W.E. An Economic History of Russia 1856–1914 I.B. Tauris, London 1996
- Palmer, A. The Decline and Fall of the Ottoman Empire John Murray, London 1992
- Pollard, S. Peaceful Conquest: the Industrialization of Europe, 1760–1970 Oxford University Press, Oxford 1981
- Porter, A.N. European Imperialism 1860–1914 Macmillan, Basingstoke 1994
- Seton-Watson, H. The Russian Empire 1801–1917 Clarendon Press, Oxford 1967
- Shaw, S.J. and Shaw, E.K. History of the Ottoman Empire and Modern Turkey Vol. 2 Reform, Revolution and Republic: The Rise of Modern Turkey Cambridge University Press 1977
- Soboul, A. Dictionnaire Historique de la Revolution
- Française Presses Universitaires de France, Paris 1989 Stavrianos, L.S. *The Balkans since 1453* Holt, Rinehart & Winston, New York 1961
- Sylla, R. and Toniolo, G. Patterns of European
- Industrialization: The Nineteenth Century, Routledge, London 1991
- Tunzelmann, G.N. von Technology and Industrial Progress: The Foundations of Economic Growth Edward Elgar, Aldershot 1995
- Waller, B. Bismarck Blackwell, Oxford 1985

#### The Americas

- Bailyn, B. The Ideological Origins of the American Revolution Cambridge University Press, Cambridge 1992
- Bell, D. and Tepperman, L. The Roots of Disunity: A Look at Canadian Political Culture McLelland and Stewart, Toronto, 1979
- Bethell, L. (ed.) Spanish America after Independence, c.1820–1870 Cambridge University Press, Cambridge/New York 1987
- Bethell, L. (ed.) The Independence of Latin America Cambridge University Press, Cambridge/New York 1987
- Billington, R.A. and Ridge, M. Westward Expansion: A History of the American Frontier Macmillan, New York 1982
- Bodnar, J. The Transplanted: A History of Immigrants in Urban America Indiana University Press, Bloomington 1985
- Bushnell, D. and Macaulay, N. *The Emergence of Latin America in the Nineteenth Century* Oxford University Press, New York/London 1988
- Conway, S. The War of American Independence 1775–1783 Edward Arnold, London 1995
- Cook, R., Ricker, J. and Saywell, J. Canada: A Modern Study Clarke, Irwin & Co., Toronto 1977
- Donald, D.H Lincoln Cape, London 1995Freehling, W.W. The Road to Disunion Oxford University Press, Oxford 1990
- Hafen, L.R. et al. Western America Prentice-Hall, New York 1970
- Halperin Donghi, T. The Aftermath of Revolution in Latin America Harper and Row, New York 1973
- Lynch, J. The Spanish American Revolutions 1808–1826 W.W. Norton, New York 1986
- Marr, W.L. and Paterson, D.G. Canada: An Economic History Clarke, Irwin, Gage, Toronto 1981
- Martin, A. Railroads Triumphant Oxford University Press, Oxford 1991
- McNaught, K. The Penguin History of Canada Penguin, London 1988
- McPherson, J.M. Battle Cry of Freedom: The Civil War Era Oxford University Press, Oxford 1988
- Porter, G. *The Rise of Big Business 1860–1920* Harlan Davidson, Arlington Heights 1992
- Utley, R.M. The Indian Frontier of the American West, 1846–1890 University of New Mexico Press, Albuquerque 1984
- Ward, H.M. The American Revolution: Nationhood Achieved 1763–1788 St Martin's Press, New York 1995
- 5 THE TWENTIETH CENTURY

#### World

- Benton, B. Soldiers of Peace: Fifty Years of U.N. Peacekeeping Facts on File, New York 1996
- Brown, L. Vital Signs: The Environmental Trends that are Shaping our Future W W Norton, New York/ Earthscan, London 1999
- Calvocoressi, P., Wint, G., Pritchard, J. Total War: The Causes and Courses of the Second World War Penguin, London 1995
- Foot, M.R.D. (ed.) The Oxford Companion to the Second World War Oxford University Press, Oxford 1995
- Gilbert, M. The First World War: A Complete History Harper Collins, London 1995
- Hauchler, I. and Kennedy, P.M. Global Trends: The World Almanac of Development and Peace Continuum Publishing, New York 1994
- Joll, J. The Origins of the First World War Longman, London/New York 1992

- Kennedy, P. The Rise and Fall of the Great Powers Fontana, London 1989
- Kenwood, A.G. and Lougheed, A.L. Growth of the International Economy, 1820–1990 Routledge, London 1992
- Kindleberger, C.P. The World in Depression Allen Lane, London 1973
- Luard, E. The United Nations: How it Works and What it Does Macmillan, London 1994
- Martel, G. The Origins of the First World War Longman, London/New York 1996
- Overy, R. Why the Allies Won Jonathan Cape, London 1995 Robbins, K. The First World War Oxford University
- Press, Oxford/New York 1984 United Nations The Blue Helmets: A Review of United
- Nations Peace-keeping United Nations Department of Public Information, New York 1996
- Weinberg, G.L. A World at Arms. A Global History of World War II Cambridge University Press, Cambridge 1994
- Weiss, T.G. The United Nations and Changing World Politics Westview Press, Boulder/Oxford 1997

Dockrill, M.L. and Douglas Goold, J. Peace Without Promise: Britain and the Peace Conferences 1919–23 Batsford Academic and Educational, London 1981

#### Asia, Africa and Australasia

- Beinart, W. Twentieth-Century South Africa Oxford University Press, Oxford 1994
- Bowring, R. and Kornicki, P. (eds) *The Cambridge* Encyclopedia of Japan Cambridge University Press, Cambridge 1993
- Brown, J.M. Modern India. The Origins of an Asian Democracy Oxford University Press, Oxford 1985
- Chen, Y. Making Revolution: The Communist Movement in Eastern and Central China, 1937–1945 University of California Press, Berkeley 1986
- Clark, C.M.H. A History of Australia Melbourne University Press, Parkville/Cambridge University Press, Cambridge 1987
- Fei, H. Peasant Life in China: A Field Study of Country Life in the Yangtze Valley Routledge and Kegan Paul, London 1980
- Freund, B. The Making of Contemporary Africa Longman, London 1998
- Iriye, A. The Origins of the Second World War in Asia and the Pacific Longman, London 1987
- Myers, R.H. (ed.) Two Societies in Opposition: The Republic of China and the People's Republic of China Hoover Institution Press, Stanford 1991
- Ovendale, R. *The Middle East since 1914* Longman, London/New York 1992
- Pannell, C.W. and Ma, L.J.C. China, the Geography of Development and Modernisation Edward Arnold, London 1983
- Rawski, T.G. Economic Growth in pre-War China University of California Press, Berkeley 1989

Rice, G.W. (ed.) The Oxford History of New Zealand Oxford University Press, Auckland/Oxford 1993

- Sargent, J. Perspectives on Japan: Towards the Twenty-First Century Curzon Press, London 1999 Sarkar, S. Modern India 1885–1947 Macmillan,
- Basingstoke 1989 Spence, J.D. The Search for Modern China W.W. Norton,
- New York 1990 Steinberg, D.J. et al. In Search of Southeast Asia: A Modern History University of Hawaii Press, Honolulu
- 1987 Tarling, N. (ed.) The Cambridge History of Southeast
- Asia Vol. 2 The Nineteenth and Twentieth Centuries Cambridge University Press, Cambridge 1992
- Witherick, M. and Carr, M. The Changing Face of Japan: A Geographical Perspective Hodder and Stoughton, Sevenoaks 1993
- Wolpert, S. A New History of India Oxford University Press, Oxford 1997
- Yapp, M.E. The Near East since the First World War. A History to 1995 Longman, Harlow 1996

#### Europe

- Chamberlain, M.E. Decolonisation. The Fall of the European Empires Blackwell, Oxford, 1985 Grockatt, R. The Fifty Year War Routledge, London 1995
- Dunbabin, J.P.D. The Cold War Longman, London 1994 Feinstein, C.H., Temin, P. and Toniolo, G. The European Economy between the Wars Oxford University Press,
- Oxford 1997
- Figes, O. A People's Tragedy. The Russian Revolution 1891–1924 Pimlico, London 1997
- Galeotti, M. Gorbachev and his Revolution Macmillan, Basingstoke 1997
- Grimal, H. Decolonization: The British, French, Dutch and Belgian Empires Routledge, London 1978 Holland, R.F. European Decolonization 1918-1981. An
- Introductory Survey Macmillan, Basingstoke 1985 Hosking, G. A History of the Soviet Union Fontana, London 1992
- Keep, J. Last of the Empires. A History of the Soviet Union 1945–1991 Oxford University Press, Oxford 1995
- Kitchen, M. Europe between the Wars. A Political History Longman, London/New York 1988
- Lee, S.J. The European Dictatorships 1918–1945 Routledge, London/New York 1987
- McCauley, M. Gorbachev Longman, London 1998 Nove, A. An Economic History of the USSR Penguin,
- London 1992
- Pryce Jones, D. The War that Never Was: The Fall of the Soviet Empire 1985–1991 Weidenfeld and Nicolson, London 1995
- Sakwa, R. Russian Politics and Society Routledge, London 1996
- Schulze, M.-S. (ed.) Western Europe. Economic and Social Change since 1945 Longman, London 1999
- Service, R. A History of the Twentieth Century Russia Allen Lane, London 1997
- Steele, J. Eternal Russia Faber, London 1994 Stewart, J.M. (ed.) The Soviet Environment: Problems, Policies and Politics Cambridge University Press,
- Cambridge 1992 Swain, G. and Swain, N. Eastern Europe Since 1945
- Macmillan, Basingstoke 1993
- Ward, C. Stalin's Russia Edward Arnold, London 1993 White, S. After Gorbachev Cambridge University Press, Cambridge 1993
- White, S., Pravda, A. and Gitelman, Z. Developments in Russian Politics Macmillan, Basingstoke 1997
- Williams, B. *The Russian Revolution* Blackwell, Oxford, 1995
- Woolf, S.J. (ed.) Fascism in Europe Methuen, London, 1981
- Young, J.W. The Longman Companion to the Cold War and Detente Longman, London 1993

#### The Americas

- Bethell, L. (ed.) Brazil: Empire and Republic 1922–30 Cambridge University Press Cambridge/New York 1989
- Bethell, L. (ed.) Cambridge History of Latin America Vol. 6 Parts 1 and 2, Cambridge University Press, Cambridge/New York 1994
- Bethell, L. (ed.) Latin America: Economy and Society 1870–1930 Cambridge University Press, Cambridge/New York 1989
- Calvert, P. and Calvert, S. Latin America in the Twentieth Century Macmillan, Basingstoke, 1993
- LaFeber, W. Inevitable Revolutions: The United States in Central America W.W. Norton, New York/London 1993
- LaFeber, W. The American Age, United States Foreign Policy at Home and Abroad Since 1750 W.W. Norton, London 1994
- Lukacs, J. Outgrowing Democracy: A History of the United States in the Twentieth Century University of America Press, Lanham, MD 1986
- Williamson, E. The Penguin History of Latin America Part 3 Penguin, London 1992
- Wright, R.O. A Twentieth-century History of United States Population Scarecrow Press, London/Lanham, MD 1996

# ACKNOWLEDGEMENTS

### MAP ACKNOWLEGEMENTS

The map of trench warfare on page 218 is based on a map in the *Atlas of the First World War* by Martin Gilbert (Weidenfeld and Nicolson, 1970), by permission of Routledge. The maps of European urbanization on pages 132–33 are based on statistics supplied in *European Urbanization 1500–1800* by J. de Vries (Methuen, 1984), by permission of Routledge.

Among the atlases consulted by authors and editors in preparing the maps in this atlas are the following: Ajayi, J.F.A and Crowder, M. (eds) Historical Atlas of Africa Longman, Harlow 1985 Baines, J. and Malek, J. Atlas of Ancient Egypt Phaidon, Oxford 1980 Banks, A. A World Atlas of Military History Seeley, London 1978 Blunden, C. and Elvin, M. Cultural Atlas of China Phaidon, Oxford 1983 Coe, M., Snow, D. and Benson, E. Atlas of Ancient America Facts on File, New York 1986 Collcutt, M., Jansen, M. and Isao, K. Cultural Atlas of Japan Phaidon, Oxford 1988 Cornell, T. and Matthews, J. Atlas of the Roman World Phaidon, Oxford 1982 Darby, H.C. and Fullard, H. (eds) The New Cambridge Modern History Atlas Cambridge University Press, Cambridge 1978 Castello-Cortes, I. (ed.) The Economist Atlas Economist Books, London 1991 Engel, J. (ed.) Großer Historischer Weltatlas Vols 1-4 Bayerischer Schulbuch-Verlag, Munich 1953-96 Fage, J.D. An Atlas of African History Edward Arnold, London 1978 Flon, C. (ed.) The World Atlas of Archaeology Mitchell Beazley, London 1985/Portland House, New York 1988 Gardner, J.L. (ed.) Reader's Digest Atlas of the Bible: An Illustrated Guide to the Holy Land Reader's Digest Association, Pleasantville 1981 Gilbert, M. Atlas of the First World War Routledge, London 1970 Gilbert, M. The Dent Atlas of Russian History Dent, London 1993 Hall, D.G.E. Atlas of South-East Asia Djambatan, Amsterdam 1964 Johnson, G. Cultural Atlas of India Facts on File, New York 1996 Kinder, H. and Hilgemann, W. The Penguin Atlas of World History Vols 1-2 Penguin, Harmondsworth 1995 Levi, P. Atlas of the Greek World Phaidon, Oxford 1970 Manley, B. The Penguin Historical Atlas of Ancient Egypt Penguin, London 1996 Moore, R.I. (ed.) Philip's Atlas of World History Philip's, London 1994 Morkot, R. The Penguin Historical Atlas of Ancient Greece Penguin, London 1996 Muir, R. Muir's Historical Atlas: Ancient, Medieval and Modern Philip's, London 1963 Parker, G.I. (ed.) The Times Atlas of World History Times Books, London 1993 Pluvier, J.M. Historical Atlas of South-East Asia E.J. Brill, New York 1995 Pritchard, J. Times Atlas of the Bible Times Books, London 1996 Riley Smith, J. (ed.) The Atlas of the Crusades Times Books, London 1991 Roaf, M. Cultural Atlas of Mesopotamia and The Ancient Near East Facts on File, New York 1990 Scarre, C. (ed.) Past Worlds - The Times Atlas of Archaeology Times Books, London 1995 Schwartzberg, J.E. A Historical Atlas of South Asia Oxford University Press, New York 1993 Segal, A. An Atlas of International Migration Hans Zell, London 1993 Stier, H.-E. et al. (eds) Westermann großer Atlas zur Weltgeschichte, Westermann, Braunschweig 1976

Thomas, A. et al. *The Third World Atlas* Open University Press, Buckingham 1994 Unwin, T. Atlas of World Development Wiley, Chichester 1994

### PHOTOGRAPH ACKNOWLEDGEMENTS

AKG London 60, 179, /Erich Lessing 40; Bridgeman Art Library 30, 49, 143, /Artephot, Private Collection 165, /Bibliotheque Nationale, Paris 95, /Bode-Museum, Berlin 36, /British Museum, London 20, 26, 111, 114, /Chester Beatty Library and Gallery of Oriental Art, Dublin 69, /Christie's Images 112, /Christie's, London 58, 174, /Gavin Graham Gallery, London 156, /Giraudon, Civico Museo Correr, Venice 131, /Guildhall Art Gallery, Corporation of London 132, /Guildhall Library, Corporation of London 160, /Heini Schneebeli 82, /Heini Schneebeli, National Commission for Museums and Monuments, Ife, Nigeria 81, /Johnny Van Haeften Gallery, London 129, /Kunsthistorisches Museum, Vienna 114, /Lauros-Giraudon, Bibliotheque Nationale, Paris 161, /Lauros-Giraudon, Galerie Nationale, Palermo, Sicily 104, /Lauros-Giraudon, Louvre, Paris 56, /National Museum of India, New Delhi (detail) 14, /National Museum of Iceland, Reykjavik 78, /Nationalmuseet, Copenhagen 137, /Novosti 99, /Peter Willi/Louvre, Paris 54, /Private Collection 135, 140, 162, 165, 170, 177, 211, 254, /Roger-Viollet/Museo E Gallerie Nazionale Di Capodimonte, Naples 43, /Roudnice Lobkowica Collection, Nelahozeves Castle, Czech Republic 70, /Victoria & Albert Museum, London 59, 61, 73, 113, 163, 198, /Wallace Collection, London 156; Peter Carey 197; Corbis 241, 243; E.T. Archive 15, 79, 86, 96, 113, 150, 201, 204, /Amano Museum, Lima 35, /Arteaga Collection Peru 110, /British Museum, London 31, /Canning House Library 191, /Imperial War Museum, London 243, /Mjolnir 233, /Museo Amano, Lima 35; Robert Harding 13, 15, 62, 244, 270, /Gavin Hellier 61, /M.J. Howell 215; Michael Holford /Musee Guimet, Paris 145; Hulton Getty Picture Collection /Hulton Getty 225, 230. /Hulton-Deutsch Collection 222: Peter Newark's American Pictures 84, 121, 182, 188, 226, 259; Panos Pictures /Peter Barker, 274, /Caroline Penn 279, /Paul Smith 273, /Chris Stowers 214, /Liba Taylor 276; Popperfoto /Mike Segar/Reuters 267; Rex Features 213, 221, 236, 249, 257, 263, 282, /Sipa-Press, Paris 212, /Markus Zeffler 214; Werner Forman Archive 41, /Anthropology Museum, Veracruz University, Jalapa 32, /Beijing Museum 59, /Dallas Museum of Art, USA 12.